# MANUAÑ... MANUAÑ... 1893.

B. T. A. BERLAU.


# The Canadian Rand Drill Co.



Duplex 12



CANADA





Air Compressor, Valves.

Strai





The SLUGGER and \*\*



LITTLE GIANT ROCK DRILLS



\* FOR MINING AND SMELTING \*

The Commissioner of 6. Ids.

Advertisements. 6 April / 9 3

# THE JENCKES MACHINE COMPANY.

HEAD OFFICE AND WORKS:

SHERBROOKE, QUEBEC.

Branch Offices: 196 St. James St., Montreal; and 632 Cordova Street, Vancouver.



The Nichols Chemical Co., Capelton, (Seven Engines.)
The Bell's Asbestos Co., Thetford Mines, (Four Engines.)
American Asbestos Co., Black Lake, (Two Engines.)
United Asbestos Co., Black Lake, (Two Engines.)
W. H. Jeffery, Danville, (Four Engines.)
Dawson, Symmes & Ussher, Amherst, N.S., (Nine Eng'es.)
J. A. Munford, Hantsport, N.S., (Four Engines.)
West Waverley Gold Co., Waverley, N.S., (One Engine.)
The International Coal Co., Westville, N.S., (One Engine.)
The Caledonia Coal & Ry. Co., Glace Bay, C.B., do
The International Coal Co., Ltd., Sydney, C.B., do

Note: Others furnished on application.

Note: Our Mining Machinery is built from the design of the well-known firm of Copeland & Bacon, Mining Engineers, 85 Liberty St., New York, and is directly under their supervision in construction.

# N'F'G CO

### 96 LIBERTY STREET, NEW YORK, U.S.A.

34-36 W. Monroe St., Chicago,

197 to 203 Congress St. Boston, 5 and 7 N. First St., Portland, Orc , 610 N. Fourth Street, St. Louis,

99 First Avenue, Pittsburg, 15 N. 17th Street, Philadelphia,

505 Main Street, Louisville, Ky.

### LARCEST MANUFACTURERS

---IN THE-

### UNITED STATES

HOISTING **※ MACHINERY** 

EVERY DESCRIPTION

Mines, Tunnel Work, CONTRACTORS,

General Hoisting Purposes.

300 Styles and Sizes. Over 9,000 in use.


Hoisting Engines for Mining Purposes a Specialty

WIRE ROPE DRUMS

-AND-

Safety Brakes.

SEND FOR CATALOGUE.




SALES AGENTS ( HENDRIE & BOLTHOFF M'F'G CO., Denver, Col. FRASER & CHALMERS, Salt Lake City, Utah, Helena, Montana

# H. H. FULLER & CO.,


41 to 45 UPPER WATER ST., HALIFAX, N. S.,

Wholesale and Retail Dealers in


# MINING & MILL SUPPLIES



MODEL BRAND
2 and 3-ply Felt Roofing, with
Patent Wire Edge.



SOLE AGENTS
For Nova Scotia for
the Reeves Wood
Pulley.



SOLE AGENTS for Nova Scotia for Boston Belting Co.'s Rubber Goods. Belting and Hose a Specialty.

WE CARRY A FULL LINE OF GOODS IN STOCK.

Please Write for Prices.

# MINING \*\* PUMPS.

GUARANTEED FOR ALL DUTIES


SIMPLE, COMPOUND, CON-DENSING OR NON-CONDENSING.

SINGLE - AND - DUPLEX.

WRITE US FOR QUOTATIONS.

Northey M'f'g Co., Ltd., TORONTO, ONTARIO.


### ROBB ENGINEERING CO., Limited.



THE MONARCH ECONOMIC BOILER.

Strongest and most portable boiler in use. Contractors for High-Grade Power Plants, Heating and Ventilating Apparatus, etc.

Office and Works : AMHERST, N. S.



ROBB-ARMSTRONG ENGINE, Simple and Compound.

Containing all the best points of Standard American high-speed engines and several improvements

# MACDONALD & CO.,

LIMITED.

HALIFAX, - - - N.S.

- - MANUFACTTRERS AND DEALERS IN-

# Pumping Machinery, Iron Pipes,

FITTINGS, &c., &c.,

### CALL OR WRITE US FOR PRICES.

THE CANADA IRON FURNACE CO., LTD.,

NEW YORK LIFE INSURANCE BLDC., MONTREAL, P.Q.,

MAKERS OF CHARCOAL PIG IRON.

BRAND "C.I.F." THREE RIVERS.

GEO. E. DRUMMOND, Managing Director and Treasurer.

Plants at Radnor Forges, Que.; Three Rivers, Que.; Lac-a-la-Fortune,

Grandes Piles, Que.



# I.MATHESONE ENGINES, SE ENGINEERS ※ BOILERS, PUMPING M'CHY THE BEST PLACE IN CANADA FOR \*\* GOLD MINING MACHINERY

# Wm. Stairs, Son & Morrow,

LOWER WATER STREET, HALIFAX, N.S.

-IMPORTERS OF AND DEALERS IN-

### HEAVY HARDWARE, MINING SUPPLIES,

MINING WIRE ROPES, CAST STEEL, SHOVELS.

### CAST and WROUGHT IRON PIPE and FITTINGS

BRATTICE WORK. RAILWAY SPIKES.

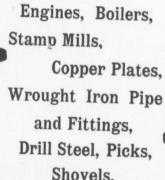
Waste, Lubricating Oils, Etc., Etc.

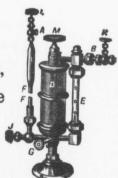
CORRESPONDENCE SOLICITED.

# AUSTEN BROTHERS,

Railway, Colliery, Gold Miners', Quarrymen and Contractors' Supplies.

### HALIFAX, N.S.





### MINERS' CANDLES.

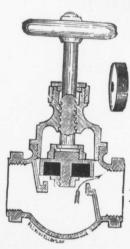
RUBBER AND LEATHER BELTING,
CYLINDER AND
MACHINERY OILS.



Pit Tub and Axle Grease.
Water White and Prime White

### KEROSENE,

Everything at Manufacturers Prices.









# HAMILTON POWDER CO.

Manufactures Mining, Blasting. Military and Sporting

**GUNPOWDER, DYNAMITE, DUALINE,** 

AND THE NEW

### Eclipse Mining Powder.

**Dominion Agents for** 

Safety Fuse, Electric Blasting Apparatus, &c.

OFFICE:

310 ST. FRANCOIS XAVIER STREET, MONTREAL.

##Branch Offices and Magazines at all Chief Distributing Points in Canada.







### OTTAWA POWDER CO., LIMITED.

ESTABLISHED 1891.

MANUFACTURERS OF

# Dynamite and Trioline.

DEALERS IN

Safety Fuse, Platinum Fuses, Detonators, and all blasting supplies.

PRINCIPAL OFFICE:


BUCKINGHAM, QUEBEC.

ATAII Orders Promptly Attended to under Guarantee of Excellence.



# M. Beatty & Sons,

MANUFACTURERS OF





### Dredges, Ditchers, Derricks & Steam Shovels

Hoisting Engines and Horse Power Hoisters.

For Earth or Rock Work, Quarrying and laying Stones, Mining, Pile Driving, Unloading Coal, Iron Ore, &c.,

GANG STONE SAWS, STONE DERRICK IRONS.





#### CENTRIFUGAL PUMPS.

For Contractors, Quarries, Dry Docks, Wrecking and Fire Purposes, Brewers, Distillers, Tanners, Paper Makers, &c., &c.

-ALSO-

Other Machinery for Contractors' and Builders' Use. WELLAND, ONTARIO, CANADA.

JAS. G. STEWART, Agent, Montreal.

# ROYAL ELECTRIC CO..

### MONTREAL

Sole Proprietors for the Dominion of Canada of the THOMSON-HOUSTON SYSTEMS OF

ARC - AND - INCANDESCENT - ELECTRIC - LIGHTING.

Thomson-Houston Arc Dynamos and Lamps,

Thomson and Thomson-Houston

Incandescent Dynamos,

Thomson Alternating Dynamos

and Transformers.

Thomson Generators and Motors,

All of the Latest and Most Efficient Types.

Estimates furnished on all sorts of lighting, power, mining and railway electric plants.

CORRESPONDENCE SOLICITED.

HON. J. R. THIBAUDEAU, CHAS. W. HAGAR,

President.

Gen. Manager.

F. THOMSON, Chief Electrician.

## RICE, LEWIS & SON,

LIMITED.

# GENERAL HARDWARE MERCHANTS.

TOOLS, MACHINERY AND MINING SUPPLIES.

Bar Iron, Steel, Pipe, Fittings and Valves, Rope, Chain, Blocks and Tackle, Light Steel Rails, &c., &c.

RICE, LEWIS & SON, TORONTO, ONT.

M. & L. Samuel, Benjamin & Co., HARDWARE, METALS AND CHEMICALS.

No. 30 Front Street West, - - - Toronto.

Special Attention Given to Enquiries for General Manufacturing and Mining Supplies.

ENGLISH HOUSE:

SAMUEL, SONS, & BENJAMIN,

164 Fenchurch Street, London, E.C.

Correspondence in Connection with either Import or Export
Business Solicited.

Shipping Office: No. 1 RUMFORD PLACE, LIVERPOOL.

## F. REDDAWAY & CO.



Breaking Strain 6-inch Camel Hair Belt, 14,181 lbs. Double Leather, Oak Tanned, 7,522 lbs.

Specially Adapted for Heavy Drives in Damp or Exposed Places, in Mines, Saw Mills, Paper and Pulp Mills, Etc., Etc.



4-PLY

6-PLY

8-PLY

GOOD, STRONG, CHEAP. We also Manufacture all Grades

LINEN FIRE HOSE,

The Only Frost and Mildew-Proof Fire Hose in the Market.

MANCHESTER, ENG.,

PATTERSO A, N. J., U.S.A.,

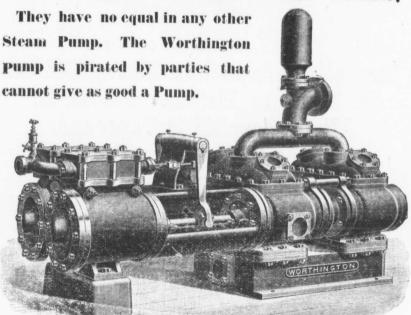
57 ST. FRANCOIS XAVIER ST., MONTREAL,

# R.H. BUCHANAN & CO.


684 CRAIG STREET MONTREAL

Canadian Agents for the Genuine.

### WORTHINGTON DUPLEX STEAM PUMPS.



### GET OUR PRICES BEFORE YOU PURCHASE.



We keep in Stock all sizes and for all purposes. We are Canadian Agents for the Aermotors Wind Mill, Chapman Valves and Hydrants. Sturtevant's Fans and Blowers and Hydrants for ventilating purposes, Hose Cast and Wrought Iron Pipe, and General Machinery Dealers.

[ESTABLISHED 1809.]

# FROTHINGHAM & WORKMAN,

IMPORTERS, MANUFACTURERS AND DEALERS IN

Mines, Quarries, Railway, Steamship and

-- MANUFACTURERS OF----

Shovels, Spades, Scoops, Picks, Mattocks, Grub Hoes, Crow Bars, Claw and Tamping Bars and Railway Tools generally; Sledge, Striking and Stone Hammers, Iron Washers, &c.

GENERAL HARDWARE MERCHANTS.

-WHOLESALE DEALERS IN-

Bar, Hoop and Sheet Iron, Boiler Plates, Steel and Iron,
Cast, Machinery Spring and Sheet Steels, Chains,
Anchors, Wire Ropes, Ingot Tin and Copper, Pig
Lead, Spelter and Metals generally,
Cut Nails, Spikes, Bolts, Nuts, Washers,
Wire, Axes, Anvils, Vices,
and other Heavy Goods, etc.

—ALSO A FULL ASSORTMENT OF—

English, German, American and Domestic Shelf Hardware.

Warehouse, Offices and Sample Rooms:

395 to 399 and 405 to 407 St. Paul Street,

MONTREAL, CANADA.

Manufactories: COTE ST. PAUL, (near Montreal.)

Agents in Canada for the following Firms:

The LOW MOOR COMPANY Ltd., (Iron), Bradford, England.

TANGYES Ltd., England, Pulley Blocks and other Hoisting Gear,
Hydraulic and Screw Jacks, Rail Benders, Punching Bars, etc.

EDGE & SONS, Crane Chains, Wire Hoisting Ropes, etc., etc.
THOMAS JOWITT & SONS, Steel Files, Hammers, etc.

KEYSTONE PORTABLE FORGES, Blowers, etc.

# IF YOU BAGS WANT

—FOR —

### PACKING ASBESTOS, PHOSPHATES, ORES, Etc.

SEND TO US FOR SAMPLES AND PRICES.

Specially Strong Sewing for Heavy Materials.

Lowest Prices compatible with Good Work.

Every Quality and Size in Stock.

We now supply most of the Mining Companies, and those who have not bought from us would find it to their advantage to do so.

# THE CANADA JUTE CO. Ltd.

17, 19 and 21 St. Martin Street, MONTREAL.

ESTABLISHED 1882.



# BAGS



FOR

ASBESTOS, ORES, PHOSPHATES, FEBTILIZERS, &c.

### DOUBLE BAGS

AND ALL KINDS OF SPECIALTIES

MADE TO ORDER.

## DICK, RIDOUT & CO.

TORONTO.

# WRIGHT & CO.

376 WELLINGTON STREET, OTTAWA, ONT.

Manufacturers and Dealers in all Kinds of



PLAIN and FANCY HARNESS
COLLARS, SADDLES,
HORSE BOOTS.

Etc., Etc.

HORSE CLOTHING WHIPS, SPONGES, CHAMOIS, Etc.

MINING HARNESS A SPECIALTY.

# F. G. BECKETT ENGINE CO.

HAMILTON, ONTARIO.

-- MANUFACTURERS OF ---

### MINING MACHINERY

Engines and Boilers,

Hoisting Engines,

Pumping Machinery,

Stamp Mill Machinery,

Amalgamating Pans & Settlers

Rock Breakers,

Cornish Rolls,

Concentration Mills,

Smelting Furnaces,


Revolving, Roasting and
Drying Furnaces,
Safety Cages,
Mining Cars

SMALL LOCOMOTIVES FOR TRAMWAYS.

\* MARINE ENGINES \*

PROPELLORS, SIDE-WHEEL and STERN-WHEEL BOATS.

# A. R. WILLIAMS,



Hoisting Engines, Rock Drills, Mining Pumps,
Power Pumps, Steam Pumps, Air
Compressors and Receivers,
Wire Rope, Diamond
Drills, Wood and
Iron Working
Machinery.

ENCINES AND BOILERS OF ALL DESCRIPTIONS,
AND A FULL LINE OF MACHINERY SUPPLIES.

ARCHIBALD W. STEVENSON, CHARTERED ACCOUNTANT AND AUDITOR, MINING AND INVESTMENT AGENT.

### HAMILTON CHAMBERS,

MONTREAL

C. GORDON RICHARDSON, F.G.S. Amalytical and Consulting Chemist.

REPORTS ON MINES.

Specialties: NICKEL AND COPPER.

Laboratories: 57-59 COLBORNE STREET, TORONTO.

### DR. WALTER SCHEELE.

Assayer and Metallurgist, 76 William Street, New York.

Assays of Ores, Metals and Metallurgical products of every description. Analyses of Waters, Ores, Metals, Minerals, Fuel, etc. Test by working processes all classes of Ores, and determine the best method of treatment. Expert evidence in chemical questions before the courts. Assays of Gold and Silver Ores a Specialty.

PRICE LIST ON APPLICATION.

STEPHEN H. EMMENS,

Consulting Engineer and Chemist, Youngwood, Westmoreland, Pennsylvania, U.S.A. Examines and Reports on Mines. Advises as to Treatment of Refractory Ores.

SPECIALTIES-Nickel, Tin, Zinc, Lead, Sulphides, Tellurium, Arsenic, Antimony, Bismuth

### HANSON BROTHERS,

BOND DEALERS, FINANCIAL AGENTS, Etc.

THE TEMPLE, MONTREAL

EDWARD HANSON,

WILLIAM HANSON.

### KELLY'S SECTIONAL BOILER

(Patent applied for in Canada and United States.)

Heaviest Section 160 lbs. Total Weight of 10 h.p. 2,600 lbs. Removable Tubes. No Rivets Used. Plates Bolted Together.

Can be set up by two men in 10 hours, and taken to pieces in about 4 hours. The only Sectional Boiler in the Market that can be packed over mule trails.

Every Boiler tested before leaving shops, and packed in strong cases, ready for shipment.

The first boiler in the Slocan (B.C.) District at "Wellington" mine.

For Prices, etc., apply to-

# HECTOR McRAE,

16 METCALFE STREET, OTTAWA, CANADA.



### CHEMICAL AND ASSAY APPARATUS



----AGENTS FOR THE DOMINION FOR THE-

MORGAN CRUCIBLE COMPANY, BATTERSEA, ENGLAND

-AND FOR THE-

Analytical and Assay Balances and Weights of Becker Sons, Rotterdam.

Microscopes of E. Leitz, Wetzlar. Kavalier's Bohemian Glassware. Royal Berlin and Meissen Porcelain. Platinum Wire, Foil, Crucibles and Dishes. Swedish Filter Paper. Chemically Pure Reagents and Volumetric Solutions.

ক্রি An Illustrated Priced Catalogue on Application. তি

LYMAN, SONS & CO., 380, 382, 384 & 386 St. Paul St., Montreal.

# CARRIER, LANE & CO.



# Machinists and Boiler Makers,

LEVIS, QUE.

Engines, Boilers, Steam Pumps,
Hoisting Gear and all
Machinery

—FOR—


### MINERS, CONTRACTORS AND QUARRYMEN

Builders' Castings, Stoves, Stove Fittings,

Hollow-ware,

Flour and Saw Mill Machinery,
Marine Engines and Boilers, &c.

WRITE FOR OUR PRICES.



PARK BROTHER & Co., Limited

BLACK DIAMOND STEEL WORKS.

----MANUFACTURERS OF THE CELEBRATED-

### BLACK DIAMOND STEEL

The Best Steel for Mining and General Purposes.

Canadian Branch and Warehouse:

377 ST. PAUL STREET,

MONTREAL

NOTE-A Large and Well-Assorted Stock is always kept on hand.

#### JOHN C. F. RANDOLPH, A.M., E.M.

CONSULTING MINING ENGINEER,

EQUITABLE BUILDING (4th Floor, South Side), 120 BROADWAY.

NEW YORK.

Mines Managed; Mines, Mills, Furnaces Examined and Reported on; Exploration of Mineral Zones undertaken; Properties in work gone over at intervals for Directors; Acts as Consulting Engineer for Corporations at an annual rate; Methods of treating ores determined, &c., &c.

#### EXPERIENCE:

Graduated: Princeton, 1866, and School of Mines, New York, 1869; Service U.S. Govt., 1871; Service Japanese Govt., 1874; In Central China for a Chinese Syndicate, 1884; Resident Manager of La Plata Mines, Republic of Colombia, South America, 1887; National Commissioner of Mines for Tolima, Republic of Colombia, So. America, 1887; Resident Manager in Borneo of Borneo Diamond Exploration Syndicate, Ltd., 1890; For 23 years actively engaged in professional work in the United States, Mexico, etc.; At different times Member of Council, and Vice-President of the American Institute of Mining Engineers.

CABLE ADDRESS "RHOSGOG," NEW YORK.

CODES USED : A B C, 4TH EDITION.

CHAS. L. CONSTANT,

Mining · Engineer, · Assayer · and · Chemist.

ORES AND MINERALS TESTED—TERMS REASONABLE.

Correspondence Solicited on Mining and Smelting Propositions. Manufacturer of Constant's Ore Sampling Devices.

Send for Pamphlet.

Address 93 Cliff Street, New York.

### EBEN E. OLCOTT,

Consulting Mining Engineer, 18 Broadway, New York.

CABLE ADDRESS: KRAMOLENA.

Examinations Made and Reports Rendered on Mines and Mineral Properties, Metallurgical Works and Processes.

Will act as permanent or special advising engineer of mining companies. Represents Mr. M. P. Boss, of San Francisco, and his system of continuous milling for the amalgamation of gold and silver ores.

### JOHNSON'S COMPANY, Ltd.

A. S. JOHNSON, Managing Director. LAWRENCE LYNCH, Sec.-Treasurer

### MINERS OF CRUDE ASBESTOS.

Head Office, - - - 125 St. Peter Street, Quebec.

The output per annum of Asbestos from these mines, in addition to being the largest not only in Canada, but in any part of the world, is unsurpassed both in quality and length of fibre. The facilities for shipping the crude ore are most advantageous, the properties being situated alongside the railway, thereby enabling all orders to be filled promptly.

Mines at Thetford Station, Quebec Central Railway.

# MINERS OF CRUDE ASBESTOS—ALL GRADES.

HEAD OFFICE: 15 BELL'S LANE, QUEBEC.

Mines at Thetford Station, (Quebec Central Railway,) Que.

W. KING, SUPERINTENDENT.

### AMERICAN ASBESTOS COMPANY.

MINERS OF CRUDE ASBESTOS.

MINES AT BLACK LAKE, QUEBEC.

L. A. KLEIN, Manager.

GLASCOW AND MONTREAL ASBESTOS CO., LTD.

MINERS OF CRUDE ASBESTOS.

MINES AT BLACK LAKE STATION, (QUE. CENTRAL RY.)

CAPT. MATTHEW PENHALE, Manager.

### The Anglo-Canadian Asbestos Company, Ltd.

#### MANAGING DIRECTORS:

IRWIN, HOPPER & CO., 30 St. Francois Xavier St.,

Miners . and . Shippers . of . Crude . Asbestos.

### ASBESTOS FOR SALE.

Crude Asbestos of Nos. 1, 2 and 3 Qualities,

From the well-known Jeffery Asbestos Mines at Danville, P.Q., is offered for sale in lots to suit purchasers.

The quality of the Asbestos produced from these mines is the best in the market; the system of grading pursued being superior to that in vogue elsewhere. As the supply is practically unlimited, contracts will be entered into for a large or small quantity as desired. For prices and other particulars apply to

W. H. JEFFERY,

Windsor Hotel Montreal, Sole Owner and Manager,

### IRWIN, HOPPER & CO.

Miners and Shippers of Minerals, 30 St. FRANCOIS XAVIER STREET, MONTREAL, CAN.

ASBESTOS, CRUDE and MANUFACTURED.

PHOSPHATE, MICA, PLUMBACO, SOAPSTONE, ETC.

BEAVER ASBESTOS CO., LTD. MINERS OF CRUDE ASBESTOS.

Head Office: SHERBROOKE, QUE.
Mines at THETFORD, QUE.

President:

Vice-President :

R. H. MARTIN, New York,

Col. LUCKE, Sherbrooke, Que.,

Secretary:

J. W. WOODSIDE, Sherbrooke, Que.

### J. T. DONALD, M.A.,

Arnalytical Chemist and Arssayer,

156 ST. JAMES STREET, MONTREAL.

Analyses and Assays of Ores, Fuels, Furnace Products, Waters, etc. Mines and Mining Properties examined and valued.

### JOHN E. HARDMAN, S.B.

MINING ENGINEER,

OLDHAM, NOVA SCOTIA.

Can be Consulted on all Matters pertaining to the Profession.

The Development and Management of Gold Properties a Specialty.

## WM. SCLATER & CO.,

42 and 44 Foundling Street, Montreal.

LARGEST STOCK OF GENERAL SUPPLIES IN THE DOMINION.

SPECIALTIES:—Roburite, the New Safety Explosive, Blocks, Sheaves, Wire and Manilla Ropes, Plastic and Removable Pipe and Boiler Coverings, Files, Oils, Waste, Steam Packings, Hair Felt, &c., &c.

### JOHN J. GARTSHORE,

Railway and Tramway Equipment.

NEW AND SECOND-HAND RAILS, CARS, ETC.

49 FRONT STREET, WEST, TORONTO.



# MICA



### GIRARD SYSTEM

Lake Girard Mine Nellie and Blanche Mine The Horseshoe Mine.

### Controlling 2,500 Acres Choicest Mica Land.

There are now in active operation under the above system three separate mines. Each of these deposits of Amber Mica exceeds in size any known deposit of this mineral on the American Continent to-day.

The combined monthly output equals 100 tons of rough merchantable Mica, em-

ploying only our present force of miners. The largest users in the United States are among our earliest customers, and can

testify to the excellence of our material as well as to our promptness of delivery. All Mica shipped by express, and sales made at prices including all charges to

point of destination. We guarantee to make delivery more quickly than you can obtain the same

quantity from New York.

Why buy through middlemen and pay commission, when you can deal direct with the mines, and receive your Mica at first hands?

We are prepared to supply the requirements of small users, on advantageous terms,

looking to the future growth of their business.

At the same time we are making no idle boast when we assert our ability to furnish the entire electrical trade of the United States with all the Amber Mica they require.

We have the mineral and the facilities to do it.

Our present stock of Mica actually mined exceeds 300 tons, and this, too, after a

year's steady operations.

All sizes available, and we sell either cut to size or in rough split sheets, with edges trimmed or untrimmed, as may be desired. We will cut discs or segments of circles when required.

Send us a Sample order,—we only ask a fair trial; once we receive that, we are not afraid of not being able to hold your business.

ADDRESS ALL COMMUNICATIONS TO

# DON C. WATTERS,

240 Daly Avenue, Ottawa, Canada.

Telegraphic | "OSMINT,"
Address: | MONTREAL.

Codes used : \ "A. B. C." WATKINS."

# O. M. HARRIS,

Shipping Agent and General Broker, 209-211 COMMISSIONERS STREET, MONTREAL.

Bell Telephone 1199.

0

e

of re P. O. Box 1095.

-DEALER IN-

Asbestos, Phosphate, Mica, Plumbago, Soapstone, Pyrites, Feldspar, Fluorspar, Flint and Minerals Generally.

### FERTILIZING MATERIALS.

Mining Machinery, Boilers, Drills, Hoisting Engines, etc., New and Second-hand.

SOLE AGENT IN CANADA FOR -

### W, B, BROWN & CO,

LIVERPOOL, ENGLAND,

PATENTEES,

Steel Wire Ropes and Cables for Mining, Railways, Ærial and Traction Tramways, Engineering Purposes, Canal Towage, Suspension Bridges, etc.

Submarine and Land Telegraph
Cables, Lightning Conductors, etc.

Chains of Special Make and Strength for Cranes, Mines, &c.

# The Dominion Wire Rope Co. Ltd.

MONTREAL,

MANUFACTURERS OF

### 'LANG'S' PATENT WIRE ROPE

Transmission of Power, Colliery and Underground Haulage.



Also Pliable Hoisting, Elevator, Mining & Guy Ropes, &c.

Agents for the HARRIS-MILLAR INCLINE CABLEWAY.

Send for Catalogue.

P. O. Box 1942

CHAS. CAMMELL & CO., Limited SHEFFIELD, ENGLAND.

JOHN H. ANDREW & CO. SHEFFIELD, ENGLAND.

### STEEL RAILS

ALL SECTIONS and WEIGHTS.

Fishplates, Bolts & Spikes. ROCK DRILLS, Etc., Etc.

Mining Steel

Specially adapted for all Classes

Lowest Prices and Terms given on Application to our Agent.

JAMES COOPER, 203 St. James Street, Montreal.

THE

# Canadian Mining Manual

AND

### COMPANIES DIRECTORY.

### 1893.

A CAREFUL DIGEST OF INFORMATION RELATING TO THE HISTORY, ORGANIZATION, AND OPERATIONS OF ALL CANADIAN MINING, METALLURGICAL AND QUARRYING COMPANIES,

COMPILED FROM THE MOST AUTHENTIC SOURCES,

BY

### B. T. A. BELL,

Editor of the Canadian Mining Review, Secretary, General Mining Association of the Province of Quebec, Honorary Secretary, Mining Society of Nova Scotia, etc.

TOGETHER WITH

A SERIES OF ARTICLES ON THE LEADING MINERAL INDUSTRIES OF CANADA, AND A RESUMÉ OF THE FEDERAL AND PROVINCIAL JOINT STOCK COMPANIES' ACTS.

### THIRD YEAR.

OTTAWA:

VICTORIA CHAMBERS, 140 WLLLINGTON STREET. 1893.

PRICE THREE DOLLARS,

TN 26 A2 C2 fol. 1893

SECHANGE

30895

Entered according to Act of the Parliament of Canada, in the year 1891, by B. T. A. Bell, at the Department of Agriculture.

### PREFACE.

WITH the object of making the Manual as complete a reference as possible to mining men and investors, the publisher has incorporated in the present volume the Laws in force throughout the Dominion governing the disposal of mineral lands and the operation of mines. These are published complete under one cover for the first time in the history of Canadian mining.

A number of new articles on the mineral resources and mining industries of the country have been included, while those that appeared in former issues have been carefully revised and the information brought down to date. The publisher hopes they may continue to direct attention to the importance of our mining industry and the excellent field it offers for the judicious investment of capital.

The notices of the organization, history and operations of the mineral producing companies and operators will be found greatly extended, and, thanks to the kind co-operation of the managers and other officials, as authentic as it is possible to make it.

Care has been taken to add to the resumé of the Joint Stock Companies Acts such changes to the statutes as have been made since the last issue of the Manual was published.

OTTAWA, 31st March, 1893.

# LEDOUX & COMPANY

9 CLIFF STREET, NEW YORK.

# Engineers, Metallurgists & Assayers

PUBLIC ORE SAMPLING AND STORAGE WORKS.

All the principal buyers of furnace materials in the world purchase and pay cash against our certificates of assay, through New York Banks.

By special permission of the Secretary of the Treasury of the United States, cars of Ore or Copper Matte passing through in bond can be opened and sampled at our works.

Consignments received and sold to highest bidder. Send for circular giving full particulars.

Mines examined and sampled. Assays and Analyses of all kinds.

### ORFORD COPPER COMPANY

ROBERT M. THOMPSON, President.

37 WALL STREET, NEW YORK.

## COPPER SMELTERS.

Works at Constable's Hook, N.J., opposite New Brighton, Staten Island.

### COPPER ORE, MATTES OR BULLION PURCHASED.

ADVANCES MADE ON CONSIGNMENTS FOR REFINING AND SALE.

Specialty Made of Silver-Bearing Ores and Mattes—Copper Ingots, Wire Bars and Cakes—Ferro-Nickel and Ferro-Nickel Oxides for use in Preparing Nickel Steel for Armour Plates.

NICKEL AND NICKEL OXIDES.

# CONTENTS.

INDICES:	
General Index to Companies	PAG
Classified Index to Companies by Industries.  Classified Index to Manufactures of Manufactures	XXXV
Classified Index to Manufacturers of Mining Machinery and Mine supplies	xlvi
MINING LAWS:	52
Province of Nova Scotia	
Province of Nova Scotia Province of New Brunswick	
Province of New Brunswick.  Province of Quebec.  Province of Ontario	3
Province of Ontario  Dominion Lands:	7
Dominion Lands:	103
(a) Regulations for the disposal of Coal Lands	
(b) Regulations for the disposal of Mineral Lands other than Coal	128
Columbia:	132
(a) Gold and other Minerals.	
(b) Relating to Placer Mines.	147
MINERAL RESOURCES AND MINING INDUSTRIES:	181
History and Progress of Coal Mining of Nova Scotia.	
as all industry in Nova Scotia	215
- Jesum and Other iniperal industries of M.	226
	231
Trobotices of New Bringwick	235
III QUEDEC.	236
and the state of t	245
	250
	255
	263
	270
o didinola.	279 298
COMPANIES AND OPERATORS.	290
Their organization, history, and operations in Canada	
COMPANIES ACTS.	305
Dominion of Canada	
- muiton in the same and the sa	500
	508
	509
	511
Province of Manitoba	511
North-West Territories  Province of British Columbia	514
	515

ash

full

# INDEX TO COMPANIES.

	AGE
Acadia Coal Co., Ltd305, 306,	1
Acadia Coal Co., Ltd	307
Adamant Manufacturing Co. of America	308
Alabama Hyuraulic Gold Mining Co	308
Alabastine Co., Ltd	-
Alberta Railway and Coal Co308, 309,	310
Algoma Mines Co	310
Alice and Emma Consolidated Gold Quartz Mining Co	310
American Asbestos Co	310
Amherst Red Stone Quarry Co., Ltd	311
Anderson Gold Mines	311
Anglo-American Iron Co	311
Anglo-American Mining Co	312
Anglo-Canadiam Asbestos Co., Ltd	312
Anglo-Canadian Phosphate Co., Ltd312,	313
Anthracite and Bituminous Coal Co., Ltd	313
Asbestos Club	313
Atikokan Mining Company	314
Badger Silver Mining Co. of Gillies, Ont	314
Bancroft Iron Co314,	315
Battye Freestone Co., Ltd	315
Beamsville Pressed Brick Co	315
Beaver Ashestos Co., Ltd	315
Beaver Mining and Milling Co	316
Beaver Oil Company	316
Bedford Mining Co	317
Bell's Asbestos Co., Ltd	319
Belmont Bessemer Ore Co	319
Belmont Gold Mines	320
Bertie Natural Gas Co	320
Black Bay Mine and Quarry Co	320
Black Jack Mining Co	321
Black Jack Quartz Mining Co., Ltd	321
Blue Lead Hydraulic Co., Ltd	321
Bonanza Mining Co	322
Boston Gold Mining Co	322
Bras d'Or Lime Co., Ltd	323

Æ

Bras d'Or Marble Co., Ltd.	PAGE
Bristol Iron Co., Ltd.	. 323
British Columbia Coal, Petroleum and Mineral Co., Ltd.	. 323
British Columbia Milling and Mining Co., Ltd.	. 324
British Columbia Pottery and Terra Cotta Co	. 324
British Phosphate Co., Ltd	. 324
British Phosphate Co., Ltd Brompton Lake Asbestos Co.	. 325
Brompton Lake Asbestos Co Bruce Land and Mining Co. Ltd	. 325
Bruce Land and Mining Co., Ltd	
Calabogie Mining Co., Ltd.	
Caledonia Coal and Rallway Co., Ltd	
Caledonia Mining Co.	326
Cambrian Coal Co., Ltd.	328
Canada Coar and Kanway Co., Ltd	328
Cunada Co	329
Canada Industrial Co., Ltd	335
Canada Iron Furnace Co., Ltd	335
Canada North-West Coal and Lumber Syndicate, Ltd	335
Canada Paint Co	337
Canadian Anthracite Coal Co., Ltd	337
Canadian Copper Co	338
Canadian Hamestaka Mining Co	338
Canadian Homestake Mining Co. of Ontario, Ltd.	341
Canadian Phosphate Co., Ltd	342
Carbonate Mountain Mining Co., Ltd.	342
Cariboo Creek Mining Co. Led	346
Cariboo Creek Mining Co., Ltd.	346
Cayuga Natural Gas Co., Ltd.	347
Central Lake Mining Co.	347
Central Rawdon Mining Co., Ltd.	347
Coal Hill Kamloops Mineral and Mining Co., Ltd	348
Columbia American Mining Co., Ltd.	348
Columbia American Mining Co	348
Timing Co., Lid	349
Commercial Mining Co., of Algoma, Ltd.	349
on remining Co	349
Co. Lin	350
Cowan Gold Mining Co Creighton Gold Mining Co.	350
Creighton Gold Mining Co  Crescent Gold Mining Co. of Marray I. I.	351
Crescent Gold Mining Co. of Marmora, Ltd.	351
	351
	352
Crowfoot Coal Co	352
Crown Point Mining Co	353

Crow's Nest Coal and Mineral Co., Ltd	PAGI
Cumberland Railway and Coal Co., Ltd	000
, and Soul Co., Ett	35
Deadwood Mining Co	. 35
De Nederlandsche Phosphaat Maatschappij	25
Ditton Gold Mining Co	251
Dominion Coal, Coke and Transportation Co.	
Dominion Coal Co., Ltd	246
Dominion Line Co	251
Dominion Marble Co	26.
Dominion Mineral Co	260
Dominion Phosphate and Mining Co., Ltd	261
Donald Gold Mining Co., Ltd	261
Don Valley Pressed Brick Works	260
Douglas Mining Co	260
Drury Nickel Co	
Dufferin Gold Mining Co	
Du Lievre Milling and Manufacturing Co	265
Duluth and St. Faul Mining Co	26 4
Dunnville Natural Gas Co	365
and the cold mining co. of Officiario	-00
Eastern Development Co., Ltd	-11
East River Coal Co	- 60
East Templeton District Phosphate Mining Syndicate Ltd	
East Wellington Coal Co	
Elarton Sait Works Co., Ltd	
El. Divir Gold Mine	369
Electric Willing Co	369
Emeraid Phosphate Co	370
Empire Consolidated Gold Mining Co	370
English Fortland Cement Co	371
Limis G.O	371
Essex Modifing Sand Co	371
Eustis Mining Co	372
Fairbanks Consolidated Mining Co. of Ontario, Ltd	
Forest Rose and St. George Hydraulic Gold Mining Co.	372
Toxton Thosphate Mining Co., Ltd	373
Fraser River Gold Gravels Syndicate	373
Cardener Coal Co. Test	374
Gardener Coal Co., Ltd	374
defeat Willing Association, Ltd., of London, Eng	375
2 2 3 Sociation of the Province of Onebec	
General Phosphate Corporation, Ltd	- 280

GE

2 3

	Gibson Stone Quarries	PAGE
	Glace Bay Mining Co	383
	Glasgow and Montreal Ashestes Co	383
	Glasgow and Montreal Asbestos Co	385
	Glen Iron Mining Co	386
	Gold Owen Mining Co. July	386
	Gold Queen Mining Co., Ltd	387
	Gold Rock Mining and Milling Co. of Algoma and Nipissing.	387
	Gorden Hydraulic Mining Co	387
	downe coal wining co	388
	Grand Lake Coal Co	390
	Grand River Plaster Co	390
	Graver bay Mining Co. of Ontario, Ltd	390
	Grinisby Quarry and Transport Co	
	Guaranty Silver Mining Co	391
		391
	H. H. Vivian & Co.	20.
	Trainax Aspestos Co., Ltd	391
	Hastings Mining and Reduction Co., Ltd.	392
	Heron Bay Mining Co	392
	Heywood Hydraulic Gold Mining Co.	393
	Hidden Treasure Mining Co., Ltd.	393
	Hidden Treasure Silver Mining Co.	393
	Highland Mining Co.	394
	Highland Mining Co	394
	Hungerford Marble Co., Ltd.	394
	H. W. McNeil & Co., Ltd	395
	Hynes Terra Cotta and Brick Co., Ltd	395
	Intercolonial Coal Mining Co. T. 1	
	Intercolonial Coal Mining Co., Ltd	395
	International Coal Co., Ltd	397
	and Milling Co. of British Columbia	399
	Invincible Mining Co., Ltd	399
		0,,
	Jeffrey Asbestos Mine	400
	Johnsons' Co., Ltd	400
	Kanloops Coal Co. Ltd.	400
		401
		401
	5	402
	Barrier and Temploke Holl Milling Co	102
	B and and On Co., Ltd	
		103
	and Mining Co	103
1	Kootenay Lake Reduction Co	104

	Kootenay Lumber and Mining Co		PAGE	
	Kootenay Mining and Smelting Company	٠.	404	ļ.
	Kootenay Smelting and Trading Syndicate	٠.	405	,
	Kootenay Smelting and Trading Syndicate	. :	405	
	Lake Girard Mica Mining System			
	Transe Hessell Brick and Terra Cotta Co		406	
	The Local Mining Co		406	
	Tamagoning Honcer Co		406	
	Zake view Willing Co., Ltd		407	
	Estatik Consolidated Willing and Smelting Co., Ltd.		407	
	Laurier Mining Co., Ltd.	٠	408	
			408	
	Le Roi Mining and Smelting Co	٠.	408	
	Little Copper Co., Litt		409	
	Little Rapids Mining Co., Ltd.		409	
	Little Rapids Mining Co I.		410	
	donating from Co., Ltd		410	
	Thospholas Oles Properties Co. of Ont		410	
]	Low Point, Barrasois and Lingan Mining Co., Ltd.		414	
]	Lyndhurst Lead Mining Co. of Ontario.	1	414	
			416	
I	Mabou Gypsum Co			
7,	racLaurin Phosphate Mining Syndicate, Ltd.		416	
4,	dactivalighten Gold Mining Co		417	
4,	rataspina Red Grante Quarry Co		417	
7.4	rattawa willing and Smelling Co		417	
4.7	reoregor Lake Phosphate and Mining Co		418	
T.A.	resiman, Kittledge & Co		118	
M	Iemphremagog Mining Co	4	119	
747	mile, Courts & Co	4	119	
M	Gilton Pressed Brick and Sewer Pipe Co., Ltd	4	19	
	merva wining Co	4	12.	
VI	indeapolis Mineral Land Co	4	21	
M	innesota and Lake Manitou Gold and Silver Mining Co	4	21	
M	oir Granite Co	4	22	
M	oncton Freestone Co., Ltd	4	22	
I	ontawa Gold Mining Co	4	22	
1	ontreal and Kootenay Mining Co.	42	23	
10	poseland Gold Mining Co., Ltd.	42	23	
10	oulton Hill and Howard Mines.	42	24	
Iı	itual Natural Gas Co. of Port Colborne.	42	24	
		42	4	
a	panee Cement Works, Ltd			
a	tional Oil Co	42	5	

Napier Mining Co., Ltd	PAG
Neebish Mining Co	42
Nelson Island Granite Co., Ltd	420
Neosho Mining Co.	42
Neosho Mining Co  New Brunswick Mineral Developing Co  New Brunswick Silver and Gold Mining Co	426
New Brunswick Silver and Gold Mining G	427
Con Did	-
Trining Co	
Nova Scotia Syndicate, Ltd.	. 442
Ogema Mining and Smelting Co. of the District of Thunder Bay, Ltd	
Owen Sound Portland Cement Co., Ltd	445
Owen Sound Stone Co.	446
Oxford Gold Mining Co	447
Pacific Bullion Mining Co., Ltd	117
Palgrave Gold Mining Co	447
Peninsula Gold Mining Co., Ltd.	-
etit Rocher Silver Mining Co	448
eto Company	449

Petrolia Crude Oil and Tanking Co.	PAGE
Petrolia Crude Oil and Tanking Co	449
Petrolia Oil Co	450
Philadelphia Gold Mining Co	451
Phosphate of Lime Co., Ltd	450
Pictou Charcoal Iron Co	451
Pope Manganese Co	453
Premier Oil Co	454
Producers' Tanking Co	454
Provincial Natural Cas and Fuel Co. of Ontario, Ltd	454
Queenston Cement Quarries.	455
Queenston Stone Quarries	456
Quesnelle Quartz Mining Co., Ltd	456
Rabbit Mountain Mining Co	456
Rathbun Company, Ltd	456
Rawdon Antimony Mining Co., Ltd	457
Reed Asbestos Mine	457
Revelstoke Mining Co., Ltd	457
Rhode Island Mining Co	458
Richardson Gold Mining Co	458
Richmond Slate Quarrying and Manufacturing and Asbestos Co., Ltd	458
River Gilbert Gold Mines	459
River Herbert Mining Co	
R. J. Doyle Manufacturing Co. of Ontario, Ltd	459
Rockland Gold Mining and Milling Co	459
Rosedale Pressed Brick and Terra Cotta Co	460
Royal Gold Mining Co	460
	460
Saanich Lime Co., Ltd	.6.
Saint Nicholas Nickel Mining Co., of Ont	461
Salisbury Gold Mining Co	461
Salt Spring Island Mining Co., Ltd	461
Sarnia Salt Co., Ltd	462
Saulte Ste. Marie Nickel Mining and Contract Co	462
Shafer Gold and Silver Mining Co	462
Shebandowan Mining Co	463
Silver Centre Mining Co. of Ontario, Ltd	463
Silver Chief Mining Co.	463
Silver Chief Mining Co	464
Silver Cueen Mining Co.	464
Silver Queen Mining Co , Ltd.	465
Siwash Creek Bedrock Flume Co., Ltd	465
Slough Creek Mining Co	465
outh Forks Hydraulic Mining Co	466

GE 

I

Sou	th Unjacke Gold Mining Co.	PAGE
Spo	th Uniacke Gold Mining Co	466
Stac	okane and Great Northern Mining Co	467
Star	dacona Silver-Copper Mining Co	467
Star	ndard Abestos Co., Ltd	468
Star	ndard Gold Co	468
Star	aley Gold Mining Co., Ltd	469
Stea	Gold Minesdman Quartz Mining Co., Ltd	469
Stev	reston Natural Gas and Development Co	469
Strai	ight Lake Mining Co	470
Strat	thyre Mining Co.	470
Style	es Mining Co., Ltd	471
Sudb	oury Mining Co., Ltd	471
Sudb	oury Nickel Co	472
Syde	enham Mica and Mining Co	472
Sydn	ey and Louisburg Coal and Railway Co., Ltd	472
Symo	on-Kaye Syndicate, Ltd	473
	, -,,, 2.44	474
Tach	é Gold Mining Co. of Ontario.	
Temp	pleton Asbestos Mining Co.	475
Temp	oleton and North Ottawa Mining Co., Ltd.	475
Tenn	ycape Manganese Co.	476
Texac	da Gold and Silver Mining Co., Ltd	476
Texac	la Lime Co	476
Thetfe	ord Asbestos Mining Co	477
Thom	pson & Quirk Gold Co	477
Thos.	Nightingale Pressed Brick Co. of Toronto	477
Thund	der Bay Land & Mining Co	478
Thund	der Hill Mining Co	478
Tilt C	ove Copper Co., Ltd.	478
Toad !	Mountain Mining Co	479
	2.011 00,,,,,,,,,,,,,,,,,,,,,,,,,,,,,,,,,	480
	and the control of th	180
		181
		.81
	Treased Blick and Terra Cotta Co	.82
	and Stone Oparry ( o	82
		82
	The Co	83
		83
	The straining Co	83
		84
Tumbo	The coal Milling Co	
	4	35

	PAGE
United Asbestos Co., Ltd	486
Union Colliery Co. of British Columbia, Ltd	486
Vancouver Brick and Tile Co. Ltd	487
Vancouver Enterprise Mining Co., Ltd	488
Vancouver San Juan Lime Co., Ltd	488
Vancouver Smelting and Mining Co., Ltd	488
Vancouver Stone Quarrying, Mining and Transportation Co	489
Van Winkle Consolidated Hydraulic Mining Co	489
Vermillion Mining Co., Ltd	489
Victoria Gypsum Mining and Manufacturing Co	490
Victoria Hydraulic Mining Co., Ltd	491
Villeneuve Mica Mine	491
	47-
Walker Mining Co	491
Walton Gold Mining Co	492
Waverley Hydraulic Mining Co., Ltd	492
Wearts Plumbago Mine	492
Wellington Colliery Co	493
Wentworth Gypsum Co	493
West End Mining Co. of Ontario, Ltd	494
Western Consolidated Mining Co	494
West Isles Mining Co	494
West Kootenay Mining Co	495
West Kootenay Mining Development Syndicate, Ltd	495
Westminster Slate Go	496
West York Natural Gas and Mining Co	496
West Waverley Gold Co	496
Whiteburn Mining Co	
Whitewater Mining Co	497
Windsor Gold Co	497
V.One Mining Co	497





# CANADIAN RUBBER Co.

OF MONTREAL AND TORONTO.

A. ALLAN, President.

J. O. GRAVEL, Sec.-Treas.

3E 86

37

38 38

10

1

2

3

3

4

4

6

6

б

F. SCHOLES, Man. Director.

CAPITAL, - - \$2,000,000.

# Rubber Goods for Mining a Specialty

Sole Agents and Manufacturers for the FORSYTH PATENT SEAMLESS RUBBER BELTING FOR THE DOMINION OF CANADA.

# SUPERIOR QUALITY RUBBER GOODS. OUR RUBBER BELTING IS UNEQUALLED IN AMERICA.

All kinds of Rubber Packings, Rubber Engine, Hydrant, Suction, Steam, Brewers' and Fire Hose, Rubber Valves, Car Springs, Wringer Rolls, Carriage Cloths, Blankets, Etc., Etc.

# MOULD GOODS OF EVERY DESCRIPTION

Head Offices and Factory: MONTREAL.

J. J. McGILL, Manager.

Western Branch: Cor. YONGE & FRONT STS., TORONTO.

J. H. WALKER, Manager.

### **CLASSIFIED INDEX**

TO

## CANADIAN COMPANIES.

---%----

#### ASBESTOS COMPANIES

Name of Company.	District and Province.	Authorized Capital.	Page
American Asbestos Co	Black Lake, Q	£50,000 stg.	310
Beaver Asbestos Co	Thetford, Q	\$ 100,000	312
*Bell's Asbestos Co	do	£,200,000 stg	317
Brompton Lake Asbestos Co	Brompton Tp., Q	\$ 60,000	325
Coleraine Mining Co	Coleraine Tp., Q	\$ 120,000	348
Glasgow and Montreal Asbestos Co	Black Lake, Q	£70,000 stg.	385
Halifax Asbestos Co		\$ 15,000	392
effrey Asbestos Mine	Danville, Q	Private.	400
ohnson's Co	Thetford, Q	\$ 250,000	400
King Bros			402
Laurier Mining Co		\$ 25,000	408
Reed Asbestos Mine	_ do	Private.	457
Templeton Asbestos Mining Co	Templeton, Q	£25,390	475
Thetford Asbestos Mining Co		\$ 200,000	477
*United Asbestos Co	Black Lake, Q	See page 230	486

#### COAL COMPANIES.

Acadia Coal Co Pictou Co., N.	
Alberta Railway and Coal Co Alberta, N.W.	T 1,750,000 308
Anthracite and Bituminous Coal Co do do	
B. C. Coal, Petroleum and Oil Co British Columb	
Caledonia Coal and Railway Co Cape Breton, I	
Cambrian Coal Co Vancouver Is.,	
Canada Coal and Railway Co Cumberland Co	
Canada N. W. Coal and Lumber Syn. Alberta, N.W.	
Canadian Anthracite Coal Co do do	\$1,000,000 338
Coal Hill Kamloops Mineral and Mining	
Co East Kootenay	
Crowfoot Coal Co	
Crow's Nest Coal and Mineral Co E. Kootenay,	
Cumberland Railway and Coal Co Springhill, N.S.	2,000,000 354
Dominion Coal, Coke and Transporta-	
tion Co Manitoba	
†Dominion Coal Co	N.S   18,000,000   358

<sup>\*</sup> Owns and operates properties in Europe.

<sup>†</sup>This syndicate now embraces the collieries of the Caledonia Coal and Railway Co., International Coal Co., Gardener Coal Co., Glace Bay Mining Co., Sydney and and Louisburg Coal and Railway Co., Gowrie Coal Co., etc.

#### COAL COMPANIES.—Continued.

Name of Company.	District and Province.	Authorized Capital.	Page
East River Coal Co East Wellington Coal Co. Gardener Coal Co. General Mining Ass'n. of London, Eng. Glace Bay Mining Co Gowrie Coal Mining Co. Grand Lake Coal Co. H. W. McNeill Co., Ltd. Intercolonial Coal Mining Co. International Coal Co. Kamloops Coal Co Low Point, Barrasois and Lingan Mining Co.	Nanaimo, B.C.  Cape Breton, N.S.  do d	1,500,000 200,000 £219,752stg \$1,000,000 400,000 200,000 50,000	368 368 374 375 383 388 390 395 395 397 401
Mabou Gypsum Co New Glasgow Iron, Coal and Ry. Co F	do do	600,000 25,000 1,000,000	414 416 431
Co	ast Kootenay, B.C. ape Breton, N.S. olchester Co., N.S. umbo Is., B.C	£215,000,000 £50,000stg \$ 49,000 Private. 1,000,000	433 473 483 485 486
COPPER NICKEL AND	do do	Private.	493

# COPPER, NICKEL AND PYRITES COMPANIES.

Part of Tikites Compan	IES.
Bruce Land and Mining Co.	
Canadian Copper Co	326
Canadian Copper Co	338
Crescent Nickel Mining Co. Sant do 100,000	349
Dominion Mineral Co do 200,000 Drury Nickel Co do 100,000	
Drury Nickel Co do 100,000	352
Drury Nickel Cododo	360
Eastern Development Co. Cape Breton, N.S. 500,000 5,000,000	362
Eustis Mining Co Cape Breton, N.S 5,000,000 Fairbanks Con. Mining Co. of Ontario. Alexander Private.	366
Fairbanks Con. Mining Co. of Ontario  *H. H. Vivian & Co.  Capelton, Q.  Private. Algoma  500,000	372
H. H. Vivian & Co	372
*H. H. Vivian & Co. Sudbury, O	391
Mcmphremagog Mining C	409
Moulton Hill and Howard M. Brome Co., O \$50,000	419
TNIchols Chemical Co. Private	
North Shore Nickel Mining C \$2,000,000	424
Untario Nickel Co	437
Sault Ste Marie N. 1 do	441
Sault Ste. Marie Nickel Mining and Contract Co. 50,000	445
Contract Co Drury Tp., O 45,000	
St. Nicholas Nickel Mining Co. of Ont. Stadacona Silver Copper Mining Co. 500,000	462
Stadacona Silver Copper Mining Co	461
Straight Lake Mining Co Kootenay, B.C 100,000 Sudbury Mining Co Moncrieff Tp., O 300,000	467
Sudbury Mining Co. Moncrieff Tp., O. 300,000 Sudbury Nickel Co. Sudbury, O. 100,000	470
Sudbury Nickel Co	472
Tilt Cove Copper Co	
Tilt Cove Copper Co	472
Crocker Colborne	479
* Owns and operator	481

<sup>\*</sup> Owns and operates properties in Great Britain and Europe.

<sup>†</sup>Also operates chemical works at Trenton, N.J.

### GOLD MINING COMPANIES.

Name of Company.	District and Province.	Authorized Capital.	Page
Alabama Hydraulic Gold Mining Co	Carillana B. C.		
Alice and Enima Consolidated Gold Co.	Vala B.C	Private.	308
Anderson Gold Mines	rale, B.C	\$ 300,000	310
Belmont Gold Mines.	Causty II	10,000	311
Mack rack William Co	I also of the III - 1 O	50,000	320
Black Jack Quartz Mining Co	Barkenilla D.C.	100,000	321
Blue Lead Hydraulic Co	Caribas B.C	120,000	321
Bonanza Mining Co.	Lillest B.C.	100,000	321
oston Gold Mining Co	Ougon's Co. N. C.	Private.	322
music Columbia Willing and Wining Co.	Not etated DC	300,000	322
aledonia Mining Co.	Ougen's Ca N.C.	1,250,000	324
anadian Homestake World of Interior	I also of the Wassle O	500,000	328
anadian Smelting and Refining Co	Varmouth Co. N. C.	1,250,000	342
arroot Creek Milling Co	West Kestener P.C.	100,000	346
		10,000	347
owan Gold Mining Co.	Varmouth C. M.C.	£10,000 stg.	350
		\$ 50,000	351
Coccui Gold Milling Co. of Marmora	Ounty Hastings O	1,000,000	351
tton Gold Milling Co	Chandiana Our	100,000	351
onaid Gold Willing Co	Kootenay RC	500,000	357
		10,000	361
unerin Gold Wining Co.	Darre Hill D C	100,000	362
Sie a riest cloud willing Co. of Uniario	Ninissing Out	500,000	363
Divir Gold Wine	Lake of the Woods, O	200,000	366
mpire Consolidated Gold Mining Co. N	West Kootenay, B.C.	Private.	369
orrest Rose and St. George Hydraulic	cor reoriemay, D.C.	500,000	370
Gold Mining Co.	Cariboo, B.C	Private.	
aser River Gold Gravels Syndicate	Fraser River, B.C	£7,000	373
old Queen Mining Co.	Yale, B.C	\$ 400,000	374
old Kock Mining and Milling Co. of		φ 400,000	387
Algoma and Nipissing	Algoma, Ont	100,000	387
	Leach River, B.C	50,000	387
eywood Hydraulic Cold Mining Co	Hastings Co., Ont	100,000	392
eywood Hydraulic Gold Mining Codden Treasure Mining Co	ariboo, B.C	Private.	393
ernational Mining and Milling Co	Okanagan, B. C	100,000	393
	Tale, B.C	500,000	399
mpt Gold Mining Co	Texada Island, BC.	50,000	399
	armouth Co., N.S.	30,000	401
	Cariboo, N.S	75,000	406
looet Hydraulic Mining CoY	Vaverley, N.S	500,000	407
	ale, B.C	20,000	410
nnesota and Lake Manitou Gold and	eal Harbor, N.S	16,000	417
Silver Co L ontawa Gold Mine Co	ake of Woods, Ont.	200,000	422
oseland Gold Mining Co	p. of Tracey, Que.	24,000	423
oseland Gold Mining Co	angier, N.S	100,000	424
pier wining CoO	Idham, N.S	120,000	425
va Scotia Mines Syndicate	Mile Stream, N.S	Private.	428
ema Mining and Smelting Co., of	Iontagu, N.S	£100,000	442
hunder Bay, Ont.	hunder Bay, Ont	\$ 150,000	112
tham Gold Co	ldham N S	Private.	443
tario Mining Co La ford Gold Mining Co La	ake of the Woods O	20,000	443 444

### GOLD MINING COMPANIES.—Continued.

GOLD MINING	G COMPANIES.—Conti	nued.	
Name of Company.	District and Province.	Authorized Capital.	Page
Palgrave Gold Mining Co	Guyshoro Co. N.C.		
Peninsula Gold Mining Co	Cochran Hill N.S.		448
Philadelphia Gold Mining Co Quesnelle Quartz Mining Co	Queen's Co. N.S.		448
Quesnelle Quartz Mining Co	Cariboo R C	Private.	451
Rhode Island Mining Co	. Oldham, N S	600,000	456
Richardson Gold Co River Gilbert Gold Mines	Stormont dist. N S	Private.	458
River Gilbert Gold Mines. Rockland Gold Mining and Milling Gold	Chaudiere, Que	66	458
Rockland Gold Mining and Milling Co Royal Gold Mining Co.	J. Stormont, N.S.	66	459
Royal Gold Mining Co	. whiteburn, N.S.		460
			460
Shafer Gold and Silver Mining Co Siwash Creek Bedrock Flume Co. Ltd	. Kootenay, B.C.	10,000	461
Siwash Creek Bedrock Flume Co., Ltd Slough Creek Mining Co.	, raie, B.C.	50,000	463
Slough Creek Mining Co	. Cariboo, B.C	500,000	465
South Forks Hydraulic and Mining Co South Uniacke Gold Co.	Cariboo, B.C.	150,000	465
Spokane and Great Northern Mill	. South Uniacke, N.S.	Private.	466 467
Spokane and Great Northern Mining Costandard Gold Co.	. Yale, B C	\$2,000,000	467
Stanley Gold Mining Co.	. Oldnam, N.S		468
star Gold Mines	. 15 Mile Stream, N.S.	\$ 40,000	469
steadman Quartz Mining Co	. Kiv. du Loup, Que.		469
	not stated—B.C	\$ 200,000	470
		125,000	471
ymon-Kaye Syndicate, Ltd ache Gold Mining Co., of Ontario exada Gold and Silver Mining Co.	Montagu, N.S	(12,000 stg.	474
exada Gold and Silver Mini	Truly Miver, Ont	500,000	475
exada Gold and Silver Mining Co hompson & Quirk Gold Co ruro Gold Mining Co	South United B.C.		476
ruro Gold Mining Co.	C " CHIACKE, N.S.		477
"" WHIRE CONSOLIDATED LINE I'	Cariboo, N.S	\$ 100,000	484
ictoria Hydraulic Gold Mining Co	Cariboo R C	500,000	489
Valton Gold Mining Co Vaverley Hydraulic Gold Co	-Nova Scotia	100,000	491
averley Hydraulic Gold Coest Waverley Gold Co	Cariboo, B.C	20,000	492
est Waverley Gold Cohiteburn Mining Co	Waverley, N.S	100,000	492
hiteburn Mining Co. hitewater Mining Co.	Whiteburn, N.S.	60,000	496
hitewater Mining Co	West Kootenay, B.C.		497
indsor Gold Co	Ardoise, N.S	100,000	497
		100,000	497
TRON CC	MPANIES.		
nglo-American Iron Coikokan Mining Co	Dennison To Ont	h '	
ikokan Mining Co	Rainy River, Ont	5,000,000	311
ncroft Iron Codford Mining Co	Haliburton, Ont	250,000	314
dford Mining Co	Frontenac Co., Ont	1,000,000	314
lmont Bessemer Ore Co	Peterborough, C. Ont	250,000	317
istol Iron Co	Pontiac Co., Que.	100,000	319
labogie Mining Co nada Iron Furnace Co	Γp. of Bagot, Ont.	2,500,000	323
anada Paint Co	Champlain Co., O.	300,000	326

Anglo-American Iron Co Atikokan Mining Co Bancroft Iron Co. Bedford Mining Co Belmont Bessemer Ore Co. Bristol Iron Co. Calabogie Mining Co. *Canada Iron Furnace Co. Ennis & Co. Glen Iron Mining Co. Elous Phosphorus Ores Co. of Ontario New Glasgow Iron Coal & Ry. Co. Nova Scotia Midland Ry. & Iron Co. Pictou Charcoal Iron Co. *Also engaged extensively in the manufacture of paints.	\$5,000,000 250,000 1,000,000 250,000 600,000 100,000 300,000 Private. 50,000 5,000,000 1,000,000 1,000,000 1,000,000 1,000,000	311 314 314 317 319 323 326 335 337 371 386 402 410 414 431 442 451
---	---	---

#### MICA AND GRAPHITE COMPANIES.

Name of Company.	District and Province.	Authorized Capital.	Page.
*Anglo-Canadian Phosphate Co  *Electric Mining Co Lake Girard Mica Mining System.  *Little Rapids Mining Co  *Sydenham Mica and Mining Co  Villeneuve Mica Mine Walker Mining Co  Wearts Plumbago Mine	Templeton, Que Ottawa Co., Que Ottawa Co., Que Kingston district Ottawa County Ottawa County	\$ 60,000 250,000† 250,000	312 369 406 410  491 491

<sup>\*</sup>Also engaged in the production of phosphates. +Invested capital.

#### PHOSPHATE COMPANIES.

Anglo-Canadian Phosphate Co	N d D		
Anglo-Canadian Phosphate Co	North Burgess, Ont.	£ 100,000stg	312
Diffish Phosphate Co	Ottawa Co., Que	20,000stg	325
Canada Industrial Co	do	\$ 50,000	335
Canadian Phosphate Co	do	£110,000 stg	342
Central Lake Mining Co	do	Private.	
DeNederlandsche Phosphaat Maatschapij	do	4	347
Dominion Phosphate and Mining Co	do	\$ 200,000	357
Du Lieure Milling and Mining Co	do	125,000	361
Du Lievre Milling and Mining Co	CO	Private.	365
East Templeton Dist. Phos. Mining Syn	do	£ 6,000 stg.	367
Electric Mining Co	do	\$ 60,000	369
Emerald Phosphate Co	do	30,000	370
Foxton Phosphate Mining Co	Sydenham Ont	£,12,000 stg.	
General Phosphate Corporation	Ottowa Co Oue	. 0	373
Liltle Rapids Mining Co	Ottawa Co., Que	1,000,000stg	380
MacLaurin Phas Mining Co	do	Private.	410
MacLaurin Phos. Mining Syn	do	£20,000 stg.	417
McGregor Lake Phos. and Mining Co	do	\$ 60,000	418
North American Phosphate Co	do	18,000	440
Phosphate of Lime Co	do	1 50,000	450
Sydenham Mica and Mining Co	Sydenham Ont	\$ 250,000	
	ojacimani, Olit	Ψ 250,000	472

### NATURAL GAS, OIL AND SALT COMPANIES.

Beaver Oil Co. ——Ontario	\$ 250,000	316
Cayuga Natural Cas Co	8,000	320
Cayuga Natural Gas Co	20,000	347
Consumers Oil Refining Co Petrolia, Ont	30,000	350
Dunnville Natural Gas Co Dunnville, Ont.	20,000	365
Elarton Salt Works Co Warwick, Ont	10,000	369
Kingsville Natural Gas and Oil Co Kingsville, Ont.	40,000	403
McMillan, Kitridge & Co Petrolia, Ont	36,000	419
Mutual Natural Gas Co. of Pt. Colborne Port Colborne, Ont.	20,000	424
National Oil Co Petrolia, Ont	150,000	425
Ontario Natural Gas Co Essex, Ont	500,000	444
Petrolia Crude Oil and Tanking Co Petrolia, Ont	50,000	449
Petrolia Oil Co Petrolia, Ont	40,000	
Premier Oil Co Petrolia, Ont	, ,	450
Producers Tanking Co Petrolia, Ont	150,000	454
Descriptional Net Cas & Fred Co. Co. W. W.	50,000	454
Provincial Nat. Gas & Fuel Co. of Ont. Welland, Ont	600,000	454
Sarnia Salt Co Sarnia, Ont	20,000	462
Steveston Nat. Gas & Development Co. Steveston, B.C	50,000	470

## SILVER AND LEAD COMPANIES.

ge.

Name of Company.	District and Province.	Authorized Capital.	Page
Algoma Mines Co Badger Silver Mining Co	Plank D. O		
Badger Silver Mining Co. Beaver Mining and Milling Co.	Port Anth	\$ 100,000	310
Beaver Mining and Milling Co	oft Arthur	250,000	314
		Private.	316
Columbia American Mining Co	W. Kootenay, B.C.		346
Columbia Mining Co.	do.	500,000	349
		500,000	349
Crown Point Mining Co Duluth & St. Paul Mining Co	Port Arthur ()		352
Duluth & St. Paul Mining Co	Coffee Creek B.C		353
Golden Mining and Smelting Co	Golden, B.C.	200,000	365
Guaranty Silver Mining Co.  Hidden Treasure Silver Mining Co.	Thunder Bay Ont	400,000	386
Hidden Treasure Silver Mining Co	do,	500,000	391
	W. Kootenay RC	100,000	394
Kootenay Lake Reduction Co.	do	40,000	404
	do	250,000	404
	1	30,000	405
		£ 40,000 stg	405
	Trail Creek, B.C.	200,000	408
Lyndhurst Lead Mining Co	Lansdowne O.	150,000	409
Minneapolie Min-17	L. I emiscamingue ()	100,000	416
Minneapolis Mineral Land Co.	Thunder Bay, Ont.	300,000	418
Silver Mining Co.		50,000	421
Silver Mining Co	Keewatin, Ont	200,000	
Neosho Mining Co	Nootenay, B.C.	20,000	422
New Brunswick Silver and Call M.	do	50,000	423
New Brunswick Silver and Gold Min. Co New Eureka Silver Mining Co. Newfoundland Col. and Mining Co.	ling's County, N.B.	280	426
Newfoundland Col and Minima	Tope, B.C	150,000	427
Vicola Mining Co	ewioundland	130,000 stg	428 429
TORTHWESTERN LIOID and Cil Mr.		50,000 stg.	438
Juliano Silver and Antimore	The state of the state of	\$ 1,000,000	
acific Bullion Mining C	romenac Co., Ont	300,000	441
etit Rocher Silver Mining C	. Rootenay, B.C.	1,000,000	445 447
eto Company	V. Wocher, N.B.	250,000	449
Levelstoke Mining Co	October P. C.		449
hafer Gold and Silver Min. Co Bi	ootenay, B.C£	40,000stg.	457
debaildown Mining Co		\$ 400,000	463
liver Centre Mining Co. of Ontario The		1,000,000	463
	hunder Bay, Ont.	300,000	463
lver Lake Mining Co	nunder Bay, Ont.	500,000	464
lver Queen Mining Co	potenay, B.C	2,000,000	464
ookane and Great Northern Min. Co. Yaadacona Silver-Copper Mining Co.	le dist RC	500,000	465
adacona Silver-Copper Mining Co Ko exada Gold and Silver Co Te	ootenay R.C.	2,000,000	467
exada Gold and Silver Co	xada Island P.C.	100,000	467
nunder Hill Mining Co Te pad Mountain Mining Co We	st Kootenay B.C.		476
pad Mountain Mining Co	est Kootenay, B.C.	500,000	478
Incouver Smelting and Mining Co. Easestern Consolidated Mining Co.	st Kootenay B.C.	1,500,000	480
estern Consolidated Mining Co Ko est End Mining Co. of Ontario	otenay, B.C.	250,000	488
SI Kootenay Mining	Carthur, Ont	1,000,000	494
est Kootenay Mining Co	Kootenay, B. C	2,000,000	194
est Kootenay Mining Co	st Kootenay, B.C.	1,000,000	195
One Mining Co Por	t Arthur, O	10,000	195
	, 0		196

# STONE, SLATE, BRICK, CEMENT AND OTHER COMPANIES PRODUCING STRUCTURAL MATERIAL.

Name of Company.	District and Province.	Authorized Capital.	Page
mherst Red Stone Quarry Co	Cumberland, C. N.S	\$ 6,000	311
attye Freestone Co	Cumberland, C. N.S	25,000	319
Beamsville Pressed Brick Co	Tp. of Clinton, Ont.	30,000+	315
Black Bay Mine and Quarry Co			320
ras D'Or Lime Co	Cape Breton, N.S.	50,000	323
gras D'Or Marble Co	do	200,000	323
ritish Columbia Pottery & Terra Cotta Co	Victoria, B.C	60,000	324
anadian Granite Co	Ottawa, Ont	50,000	34
Dominion Lime Co	Tp. Dudswell, Que.	400,000	359
Cominion Marble Co	do	100,000	360
on Valley Pressed Brick Works	Tp. of York, Ont	100,000	36:
nglish Portland Cement Co	Hastings Co., Ont		37
ssex Moulding Sand Co	London, Ont	\$25,000	37
	Tp of Clinton, Ont.		38
rimsby Quarry and Transport Co		20,000	39
ungerford Marble Co		100,000	39
ynes Terra Cotta and Brick Co		200,000	39
oksilah Quarry Co		100,000	40
a Prairie Pressed Brick & Terra Cotta Co		150,000	40
alaspina Red Granite Quarry Co		10,000	41
lilne, Coutts & Co	St. George, N.B		41
ilton Pressed Brick & Sewer Pipe Co.		50,000	42
Toir Granite Co	Stanstead, Que	100,000	42
Ioncton Freestone Co	Kent County, N.B	10,000	42
apanee Cement Works		20,000	42
elson Island Granite Co	Nelson Island, B.C.	30,000	42
ew Rockland Slate Co	New Rockland, Que.	150,000	43
neida Quarry Co	Tp. of Oneida, Ont.	50,000	44
rmstown Brick and Terra Cotta Co	Ormstown, Que	50,000	44
wen Sound Portland Cement Co	Co. Grey, Ont	100,000	44
wen Sound Stone Co	Owen Sound, Ont	30,000	44
ueenston Cement Quarries	Co. Lincoln, Ont	20,000	45
ueenston Stone Quarries	Tp. of Niagara, Ont.	11,000	45
Rathbun Coichmond Slate Quarry and M'n'fg. and	Deseronto, Ont	2,000,000	45
Asbestos Co	Tp. of Cleveland, R.	150,000	45
. I. Doyle Manufacturing Co of Ont	Tp. of Keppel, Ont.	100,000	45
osedale Pressed Brick & Terra Cotta Co.		30,000	46
anich Lime Co	Tod Creek, B.C	50,000	46
exada Lime Co	Texada Is'd. B.C	20,000	47
oronto Granite Co	Tp. East Whitby, O.	45,000	48
oronto Lime Co	Co. Halton, Ont	70,500	48
oronto Pressed Brick & Terra Cotta Co.	Milton, Ont		48
oronto and Orillia Stone Quarry Co	Tp. Ramas, Ont		48
ancouver Brick and Tile Co	Vancouver, B C	25,000	48
ancouver San Juan Lime Co	Burrard Islet, B.C.	30,000	48
'ancouver Stone Quarrying, Mining and Transport Co	Burrard Islet, B.C.	25,000	48
Vestminster Slate Co			49

<sup>\*</sup> Engaged in other enterprises.

<sup>†</sup>Capital invested.

### LAW

M-

ge.

.58 .59 .60 .61 .77

.82 .82 .87 .88

 RELATING TO

# MINES AND MINERALS

IN

NOVA SCOTIA.

Passed 30th April, 1892.

## INDEX TO CONTENTS.

	Secti	ons		Sections
General Interpretation		8	Quarterly Returns	116
Gold and Silver Mines	9 to	60	Royalties	117
Requirements of Lessees and			Renewals	107
Licensees	61 to	77	Surrender	700
Unlawful Entry and Working.	78 to	90	Forfeiture	1 22 to 120
Mines other than Gold Mines.	91 to	107	Miscellaneous	130 to 156
Leases	108 to	TIC		3-1-30

# An Act to Amend and Consolidate the Acts relating to Mines and Minerals in the Province of Nova Scotia.

1. The word "mine" in this Chapter shall mean any locality in which any vein, stratum, or natural bed of coal, or of metalliferous ore or rock exists, or shall or may be worked. The verb "to mine" in this Chapter shall include any mode or method of working whatsoever whereby the ore, earth, or soil, or any rock, may be disturbed, removed, washed, shifted, smelted, refined, crushed or otherwise dealt with for the purpose of obtaining gold, coal, iron, copper or any other ore or metallic substance, and whether the same may have been previously disturbed or not. The term "goldbearing quartz" shall be held to mean all gold-bearing auriferous rock in situ. "Alluvial mine" shall be held to mean gold-bearing earth or rock elsewhere than in situ. The term "Commissioner" and "Commissioner of Mines" shall be held to mean the Commissioner of Public Works and Mines, and the term "Deputy" shall be held to mean the Deputy Commissioner of Public Works and Mines, and the term "Deputy Commissioner" shall be held to mean Deputy Commissioner of Mines. "Lessee" shall include and mean sub-lessee or any person deriving title to a mine through a lessee of the Crown, unless such interpretation is repugnant to the context or to the spirit of this Chapter. The words "licensed mills," when used in this Chapter, shall signify mills and machinery licensed under this Chapter, and the words "licensed mill owner" the person or persons to whom such license shall be granted. The words "prospecting license," when used in this Chapter, shall signify a license to search for mines of gold or gold and silver. The words "license to search," when used in this Chapter, shall signify a license to prospect or search for mines other than gold or gold and silver.

ons

116

117

122

120

156

2. The office of the Commissioner shall be opened at ten of the clock in the forenoon and closed at four of the clock in the afternoon, except on Saturdays, when it shall be closed at one of the clock in the afternoon; public holidays, and such days as the Governor-in-Council may direct; and all applications for licenses or lease shall be made during such office hours, and all such applications made at other times shall be void, save that applications received by post at said office out of office hours shall be deemed to have been received immediately after the commencement of the next office hours.

3. The Governor-in-Council shall continue to be authorized to select and appoint, when and as often as occasion may require, a suitable person to act as Commissioner of Public Works and Mines for the Province, who shall be a member of the Executive Council of the Province, and suitable persons to act as Deputy Commissioners of Mines in the several gold districts hereinafter provided for, and to define the limits of the jurisdictions of such Deputy Commissioners respectively; and by virtue of

and during the continuance of such appointment such Commissioner of Public Works and Mines within the Province, and such Deputy Commissioners within the gold districts for which they are respectively appointed, shall exercise the powers of Justice of the Peace. Provided always, that no such Commissioner or Deputy shall act as a Justice of the Peace at any court of special or general sessions, or in any matter out of session, except for the administering of oaths, the preservation of the peace, the prevention of crimes, the detection and commitment of offenders, and the carrying out of the provisions of this Chapter.

- 4. The Governor-in-Council is authorized to select and appoint, when and as often as occasion may require, a suitable person to act as Deputy Commissioner of Public Works and Mines for the Province, and to define the limits of his authority and jurisdiction; and by virtue of and during the continuance of such appointment, such Deputy Commissioner of Public Works and Mines shall within the Province exercise the powers of a Justice of the Peace in the same manner and with the same limitations as in the next preceding section contained as to the Commissioner.
- 5. The Governor-in-Council is authorized to select and appoint, when and as often as occasion may require, a suitable person to act as Inspector of Mines, who shall be a competent, scientific, practical Mining Engineer, whose duty it shall be to visit and inspect at such times as may be deemed necessary the various mines belonging to or under lease from the Crown, to ascertain if the laws, stipulations and agreements relative to the working and management of such mines, and to the payment of rents and royalties accruing therefrom, are complied with, and if the said mines are being worked in a scientific, workmanlike and effective manner, due regard being had to maintain the value of such mines, and providing for the safety and protection of the persons employed therein, and any further duties that may be assigned to him under the provisions of this Chapter, or of any other Act of the Province now in force or hereafter to be passed by the legislature; and he shall from time to time report in accordance with the facts to the Commissioner. The Governor-in-Council may appoint one or more Deputy Inspectors, who shall be competent, practical men, and who shall have the same duties as the Inspector, but shall be under his direction. The Governor-in-Council may appoint one or more Mining Surveyors, whose duties shall be performed under the direction of the Inspector of Mines. The salaries of the Inspector and Deputy Inspectors of Mines shall be fixed by the Governor-in-Council.
- 6. The Commissioner of Public Works and Mines, the Deputy Commissioners of Public Works and Mines, the Deputy Commissioners of Mines, the Inspector and Deputy Inspectors of Mines, shall each hold office during pleasure, and shall give bonds to Her Majesty the Queen for the faithful discharge of their duties in such sums and with such sureties as may be fixed by the Governor-in-Council, and neither they nor any employee of the Mines Department shall be directly or indirectly interested in any mine or mining operations, or in the proceeds or profits thereof, nor shall any of them act as the agent or attorney of any person interested therein, under penalty of one thousand dollars for every offence against this section, to be recovered in the Supreme Court by action in the name of the Queen, instituted by the Attorney-General.

Works

ld dis-

tice of

t as a

out of

e pre-

out of

nd as

ner of

y and

, such

ercise

ations

nd as

who

be to

long-

gree-

nt of

s are g had

of the

inder

ce or ort in

may

and

tion.

uties

f the

ncil.

ners

and

give

such

ther

nor

der

ered

ey-

7. The Deputy Commissioner of Public Works and Mines, the Deputy Commissioner of Mines, and the Inspector of Mines and Deputy Inspectors, shall be incapable of being elected to or of sitting or voting in the House of Assembly, and any or either of them who shall so sit or vote shall forfeit two hundred dollars for every day on which he shall so sit or vote, to be recovered in the Supreme Court by any person suing therefor. None of such officers shall take any part, or use any influence, directly or indirectly, in the election of any representative to sit in the Assembly, under a penalty of two hundred dollars for every such offence, to be recovered in the Supreme Court, by action in the name of the Queen, instituted by the Attorney-General.

8. The Governor-in-Council is authorized to select and appoint a Board of Examiners, to be composed of the Inspector of Mines and nine persons conversant with coal mines, such persons to be appointed biennially by the Governor-in-Council. Three of them shall be mine managers, three working miners, and three experienced mining engineers, or men of practical ability, not in connection with any coal mine in operation. The Deputy Inspectors of Mines may be put on the Board in lieu of mining engineers. It shall be the duty of the Board to examine colliery officials. Province, for the purpose of this section, shall be divided into three districts, called respectively Cumberland, Pictou, and Cape Breton districts, as defined from time to time by the Commissioner, and the Board for the purpose of examination shall be divided into divisions, one division for each district. Each division shall examine all candidates in its respective district. The papers of the candidates shall, for the purpose of examination, be referred to a general meeting of the Board, at which there must be present at least one member of the Board from each district, and the successful candidate shall be recommended for certificates under this Act, or under Chapter 8, Revised Statutes, "Of the Regulation of Mines."

#### Of Gold and Gold and Silver Mines.

9. The Governor-in-Council, on being satisfied of the discovery of gold or gold and silver in any locality, may, by proclamation in the *Royal Gazette* of this Province, declare such locality to be a gold district, and assign limits and boundaries to such district, and from time to time enlarge, contract or otherwise alter such limits.

(a.) The Governor-in-Council may at any time, by proclamation in the *Royal Gazette* aforesaid, declare that any locality previously proclaimed a gold district has ceased to be a gold district.

10. All mines of gold or of gold and silver shall hereafter be laid off in areas or two hundred and fifty feet length true meridian, north and south, and one hundred and fifty feet east and west. These areas shall be known and described as Class Number One.

II. Mining areas, which, before the passing of this Chapter, have been laid out in the manner heretofore in force, shall not be affected by the provisions of the next preceding section. Should such areas for any cause revert to the Crown, the Commissioner may direct the same, when applied for, to be laid out in such manner as he may deem advisable.

- 12 Areas shall be laid out as far as possible uniformly and in quadrilateral and rectangular shapes. Surface measurements of areas shall be horizontal, and each area shall be bounded by vertical planes passing through the horizontal surface lines.
- 13 Surveys of property held under lease may be ordered by the Commissioner, and shall be made by persons duly authorized by the Commissioner. Lessees of the property to be surveyed shall be notified by the surveyor to be present on the ground on the day and hour named for the survey, and the surveyor shall as far as practicable notify the holders of leases of adjoining properties.
- (a) At the time appointed, the surveyor shall proceed to make the survey as accurately as possible, and define and mark each corner of the property or properties surveyed. If no objection be taken at the time by any of the parties interested, the corners so marked by the surveyor shall be held to be fixed and determined, save as in the next subsection provided.
- (b) If the lessee or lessees interested in the survey, or his or their representatives, on account of unavoidable circumstances fail to appear at the time appointed for the survey to be made, or if he or they feel dissatisfied with the corners marked by the surveyor, he or they must state their objections to the Commissioner, in writing within two months from the date of the survey, otherwise the survey that has been made shall be held to be valid, and the boundaries indicated by such corners to be true and fixed.
- (c) The Commissioner, on receiving a statement of objections, as provided in the preceding subsection, and a sum of money equal to double the cost of the first survey, may order a second survey, which shall in all cases be held to be valid and binding on all parties interested. If the first survey is found to be correct, the expense of the second survey shall be paid out of such sum, and the balance of such sum, if any, shall be repaid to the party or parties objecting, otherwise the expenses shall be borne by the Department, and the sum of money deposited by the applicant refunded to him.
- (d) Surveyors shall have power and are hereby required to administer oaths to the chainmen and others employed by them to assist in making the survey, binding them to the due and faithful performance of the duties they may be called upon to perform,—the form of oath to be similar to that in Schedule H to this Chapter.
- 14. The Commissioner shall also cause to be established, within three months after application for the same by any lessee or licensee, in any proclaimed district, and also in any unproclaimed district where at least one hundred areas have been applied for, a base line of not less than four hundred and fifty feet in length, to be laid off true meridian east and west. Such base line shall be marked at its two ends or termini by substantial, permanent, and accessible monuments, with proper inscriptions marked thereon; and all areas shall be laid off from this base-line by lines parallel to the same or at right angles to it, or its course prolonged; and any person removing, altering, obliterating or defacing such monument or monuments, or any mark thereon, shall forfeit a sum of not less than one hundred nor more than five hundred dollars for each offence, to be recovered by the Commissioner or any person suing therefor in the same manner as an ordinary debt.

ind

rea

er,

the

ind

ble

as

ties

the

as

res,

the

the

ith-

ade be

in

rey,

on

the

hall

by

im.

s to

ling

n to

nths

peen

o be

ends

rip-

allel

ing,

shall

each

the

15. There shall be kept at the office of the Commissioner a book of record for proclaimed gold districts, and for unproclaimed districts or places, in which applications for leases of areas shall be entered, and another book in which applications for prospecting licenses shall be entered. All applications for areas shall be entered in the proper book with the precise time of their being made, with the description of the areas applied for, the amounts paid, and the names of the applicants in full, with their address; and each Deputy Commissioner shall keep a book of record, wherein shall be entered all applications for areas, with the precise times of their being made, showing the descriptions of the areas applied for, the amounts paid, the names of the applicants in full, with the names of the parties paying, the amounts of royalty received from the licensed mill owners, the names of the licensed mill owners, the amounts of royalty received from others than mill owners, the names of parties paying such royalty, the distinguishing numbers of the areas, or the numbers of the leases covering the areas from which the gold, or gold and silver, was obtained, in respect of which such royalty was paid; and each Deputy shall each week forward a return to the office of the Commissioner, which return shall be a true transcript of the entries made in such book of record during the week previous to the making of such return, and shall then remit to the Commissioner the several sums so paid. Such book of record shall be open at all reasonable times to the inspection of all persons desiring to see the same on payment of a fee of twenty-five cents.

16. The Commissioner shall cause to be prepared, and shall keep in his office, plans of all gold districts, with the areas numbered thereon, and on which all areas applied for shall be distinctly designated by numbers. Each Deputy Commissioner shall prepare and keep a duplicate of a plan of the district under his jurisdiction, on which all areas applied for in such district shall be distinctly designated; and shall in his weekly returns report the distinguishing numbers of the areas applied for, as indicated on such plan.

17. All applications for leases of areas shall be made to the Deputy Commissioners for the districts in which the areas are situated, if there be Deputies for such districts, and where there are no Deputies for such districts, or where the areas applied for are not within any proclaimed district, the applications shall be made to the Commissioner or Deputy; and no such applications shall be received for areas already applied for or under license or lease.

18. Every application shall be in writing, defining the area or areas applied for, and shall be accompanied by a payment of two dollars for each and every of such areas; which shall be considered to be the annual payment in advance for the first year that the lease is outstanding, and the Commissioner or Deputy, or Deputy Commissioner, as the case may be, receiving such application shall endorse thereon the precise time of such receipt.

(a) And whenever any area shall have been leased as herein provided, the lessee thereof shall on or before the expiration of the first year that the lease is in force pay in advance to the Commissioner, Deputy, or Deputy Commissioner, as the case may be, the sum of fifty cents for each and every of such areas or portion of every area

contained in his lease, and shall thereafter continue to make the same payments annually in advance, and in the same manner for the remaining number of years that the lease is in force. Should any such annual payment in advance not be made, the lease shall become, and is hereby declared to be, forfeited at the expiration of the twelve months for which the last annual payment was made, the payment made at the time of application being considered the annual payment in advance for the first twelve months, and applications for licenses or leases of the areas so forfeited may be made at the Mines Office at ten o'clock of the morning of the next day after the last day of the twelve months for which the last annual payment was made, and the Commissioner, Deputy, or Deputy Commissioner, as the case may be, may receive the same.

- (b) Whenever, during any year, the lessee of any area shall have performed thereon the labor required under section 32 of this Act, and shall have made return thereof to the Commissioner, he shall be entitled, upon application, to a refund of the payment in advance for that year.
- (c) It shall be lawful for the lessee of any area, by duplicate agreement in writing with the Commissioner, to avail himself of the provisions of this Chapter so far as relates to the annual payment in advance and the refund thereof, and such advance payments shall be construed to commence from the nearest anniversary of the date of the lease. So long as the rental is paid as provided in this subsection and subsection (a), the area so held under lease shall not be liable to forfeiture for non-working.
- (d) The provisions of this section and subsections shall apply only to mines of gold and gold and silver.
- on the part of the Crown by the Commissioner of Public Works and Mines under his hand and seal of office, and on the part of the lessee under his hand and seal, signed and affixed thereto by the lessee or his duly authorized attorney; and when a lease is executed by an attorney, the instrument conferring such power of executing shall be filed in the office of the Commissioner before such lease is executed by such attorney; and such lease shall be in the form in Schedule A, hereto annexed, and shall contain all the grants, demises, reservations, covenants, promises, provisions, conditions and agreements mentioned or intended in or by such schedule; and shall be subject to and contain the reservations of the rights of the owners of the soil, their heirs and assigns; and such lessee, his executors, administrators, or assigns, where such lease is granted on private lands, shall, before making entry on such lands, obtain from the owners thereof permission to enter, either by special agreement or in accordance with the provisions of this Chapter.
- 20. When the holder of a lease of areas on private lands cannot make an agreement with the owner thereof for leave to enter and for easements, and for damage to such lands, and for the other purposes mentioned in section 22 of this Chapter, it shall be lawful for such holder to give notice to the owner or tenant to appoint an arbitrator to act with another arbitrator named by the lessee of the areas, in order to award the amount of damages to which the owner or tenant shall be entitled, by reason of the

ents

that

, the

the

t the

first

nade

y of

ner,

med

turn

f the

t in

er so

such ry of

ction

iture

es of

uted

r his

gned

se is

ll be

ney;

itain

and

t to

and

ease

from

ance

ree-

e to

shall

ator

the

the

opening and working of a mine in such lands and the doing the acts or things contemplated by this section and said section; and if any lessee shall enter and work upon the land leased before he shall have agreed with the owner of the land, or have his damages appraised in accordance with this section, he shall be liable to the owner for trespass as in ordinary cases.

21. The notice mentioned in the last preceding section shall, when practicable, be personally served on such owner or his agent, if known, or tenant; and after reasonable efforts have been made to effect personal service without success then such notice shall be served by leaving it at the last place of abode of the owner, agent or tenant. Such notice shall be served, if the owner resides in the county in which the land is situate, ten days, if out of the county, twenty days. If the proprietor refuses, declines or omits to appoint an arbitrator, or when for any other reason no arbitrator is appointed by the proprietor in the time limited therefor in the notice provided for in the next preceding section, the warden of the municipality wherein the lands lie shall, on being satisfied by affidavit that such notice has come to the knowledge of such owner, agent or tenant, or that such owner, agent, or tenant, wilfully evades the service of such notice, or cannot be found, and that reasonable efforts have been made to effect such service, and that the notice was left at the last place of abode of such owner, agent, or tenant, appoint an arbitrator on his behalf.

22. All arbitrators appointed under the authority of this Chapter, shall be sworn to the impartial discharge of the duties assigned to them; and they shall forthwith proceed to estimate the reasonable damages which the owners and tenants of such lands, according to their several interests therein, shall sustain by reason of the opening of necessary shafts and other excavations, the construction of roads and drains, the erection of necessary works and buildings thereon, and of the occupation of so much thereof (to be determined by the Inspector of Mines, in the event of any dispute arising in respect thereof) as the lessee may require for all purposes connected with the opening and working of a mine to the most advantage thereon, including therein all such spaces as may be necessary from time to time for a dumping ground or grounds, for depositing the mineral mined, as well as slate, stone, shale, screenings, waste coal, refuse, rubbish, and all other material mined or excavated by such lessee, and those claiming under him. In estimating such damages, the arbitrators shall determine the value of the land irrespectively of any enhancement thereof from the existence of gold or other mineral ores or metallic substances therein. 
In case such arbitrators cannot agree, they may select a third arbitrator; and when the two arbitrators cannot agree upon a third arbitrator, the warden of the municipality in which the lands lie shall select such third arbitrator. The award of any two of such arbitrators, made in writing, shall be final.

23. When the person or persons entitled to such damages shall be unknown or uncertain, the lessee shall, by advertisement published in the *Royal Gazette* at Halifax, and in a newspaper, if any, published in the county where the lands lie, for at least thirty days, in which the lands shall be particularly described, call upon all persons having a right to such damages to appear before the warden of the municipality

in which the lands lie on or before a certain day therein named, to be not less than thirty days after the first publication of such advertisement, to appoint an arbitrator; and if an arbitrator is not so appointed on or before such day, and notice of his appointment given to said lessee, the warden and lessees shall each appoint an arbitrator, and all further proceedings shall be in accordance with the provisions of this Chapter; and the warden shall receive all moneys awarded in such case, and pay the same over to the treasurer of the municipality, and when the right of the ownership of the land shall be in dispute, the payment for damages awarded shall in like manner be made to the warden, who shall pay the same to the treasurer of the municipality.

- 24. The payment of such damages by the party liable therefor to the persons designated by the award as entitled thereto, or, if the award shall not designate the persons entitled, to such persons as in the absence of any dispute shall be ostensibly entitled thereto, shall exonerate the party making payment; but any persons subsequently claiming to have been entitled to the damages so paid may prosecute their claims by action for money had and received against the persons to whom the payment shall have been made. In case the award shall not designate to whom the money is to be paid, or in case the party designated shall decline to receive it, the party liable to the payment of the amount so awarded may exonerate himself from all further liability by paying the amount so awarded to the Prothonotary of the Supreme Court for the county. When such appraisement has taken place, such Prothonotary shall, upon receipt thereof, deposit the same, less a commission of one per cent. thereon, at interest in a Government savings' bank, or in a chartered bank nearest to his office. Such Prothonotary shall not be entitled under any circumstances to make any charge beyond such commission.
- 25. In case of dispute or unknown title, the Supreme Court or a judge thereof, on application of the claimant, shall order the damages paid to the treasurer of the municipality to be paid to the persons who, on due investigation by such court or judge, shall have established their right thereto, but no order shall be made until it shall be shown that notice has been given, sufficient in the judgment of the court or judge to protect the rights of all persons who may be or may claim to be interested.
- 26. The lessee or licensee shall not be implicated in controversies between persons contesting title to the damages. Upon payment of the amount of damages determined by the arbitrators, the lessee shall be entitled to the use of the lands so acquired during the term of his lease for the purpose specified in Section 22 of this Chapter, and at the end of said lease all rights of the lessee in such lands by virtue of such lease will cease.
- 27. In no case in which the award shall find the amount of damages with sufficient certainty shall such award be set aside because the persons entitled to damages are not designated by name or sufficiently designated, or by reason of irregularity as to the persons entitled, or of any matter of form; but the Supreme Court or Judge shall rectify any error or informality, or shall adopt such proceedings as may be necessary for determining to whom the damages may be paid, or for otherwise carrying into effect the provisions and intent of this Chapter.

nan

or;

his

bi-

his

the

of

be

ons the

bly

se-

eir

ent

is

ble

ia-

for

on

at

ce.

rge

of,

the

or

it

or

er-

er-

red

er,

ase

uf-

ges

as

lge

es-

ing

28. The parties obtaining licenses and leases under this Chapter, and those deriving title under them, shall be answerable for damages that may ensue from the falling in of land, or for other injury which may be sustained by the owners or tenants of such lands subsequent to the agreement for or award of damages required by the foregoing sections, by reason of the works of the parties holding licenses or leases, or of those under them. Where an agreement cannot be made with the owner of the land for any such subsequent damages, the holder of the leases, or the owners or tenants of such lands, may proceed to have them referred to arbitration in the manner provided and set forth in this and preceding sections with reference to the assessment of damages to lands and for entry.

29. All leases hereafter granted shall be for the term of forty years; but the holder of any lease may at any time surrender the same by notice in writing signed by him, and filed, together with his counterpart of lease, in the office of the Commissioner; but in case the counterpart of the lease has been lost or cannot be obtained, an affidavit to that effect made by the lessee shall be received in place of such counterpart; but nothing herein contained shall be construed to discharge him from liability in respect of any covenants in the lease for or in respect of any act, matter or thing, for which at the date of such surrender he was liable under the terms of such lease.

30. Such leases may be forfeited on failure to pay the stipulated royalties other than those arising from gold, or gold and silver-bearing material, crushed or otherwise treated at a licensed mill, or to keep employed annually on the demised premises the number of days' labor hereinafter specified, or to comply with any other of the provisions and stipulations in the leases contained.

31. The holder of any mining lease shall not use any part of the lands so demised for any other purposes whatsoever, except such as shall be necessary for making roads, opening drains, erecting necessary works, buildings, and all other purposes connected with the opening and working such mines to the most advantage; and all necessary ways and watercourses over the demised premises, whether expressly reserved in such lease or not, shall be considered as reserved to the Crown, and in respect to the making, alteration and use thereof shall be subject to such orders and regulations as the Governor-in-Council may from time to time consider expedient; and all licensees lessees and other persons employed about the mines on such demised premises, shall use the lands in such manner as will be the least injurious to the owners and occupants of such lands, or any other lands lying contiguous thereto.

32. There shall be employed each year on the demised premises a number of days' labor equivalent to 40 days for every number one area comprised therein. The year for this purpose shall be computed from the first day of January, April, July, or October, which shall first ensue after the date of the lease, unless the lease shall be dated on one of such days, in which case the year shall be computed from the date of the lease; but any lessee holding ten or more, but less than twenty areas of class number one in any gold district, shall not be required during the first year of his holding to keep employed more than three-fourths of the number of days' labor above required to be performed per area; in like manner, if holding twenty or more, but

less than thirty of such areas in the same district, he shall be required to keep employed only one-half, and if holding thirty or more, only one-fourth, the above required number of days' labor during such first year.

- 33. Where a lessee shall have employed in any one year a part only of the amount of labour required to be performed by him annually on the premises demised to him in any one district, or under any one lease, the whole of the areas held by him in such district or under such lease shall not necessarily become forfeited therefor, but only a part of such demised premises, proportioned to the number of days' labor which such lessee has failed to perform, shall become forfeited; and such lessee shall make selection of that part of the demised premises which he will retain. To avail himself of the provisions of this section, a lessee must make known his selection by notice in writing to the Commissioner, within ten days after the termination of the year for the non-performance of labor during which a portion of the premises demised to him becomes forfeited; and the areas selected by him to be retained shall, so far as possible, be in a compact block, and not detached from each other, and no number one area shall be divided in making such selection. Should any one lease contain areas thus retained and also areas which are forfeited, such lease shall be surrendered by the lessee, who shall receive a new lease of the areas so retained.
- 34. When from any cause whatever a leased mine shall become forfeited to the Crown under the proceedings hereinafter by this Chapter directed, all the right, title and interest which the holder of such forfeited lease had therein immediately previous to such forfeiture become thereby vested in the Crown; but the lessee of any mine may during his lawful occupancy thereof, or within thirty days from the date of such forfeiture, take down and remove any houses, buildings, machines or other erections, built or placed by him thereon, notwithstanding that the same may be considered in law as attached to the freehold.
- 35. Any person occupying and staking off any areas, or taking possession of by staking off any areas, on lands not lying within any proclaimed gold district, not exceeding one hundred areas of class number one, shall be entitled to a license or lease, as the case may be, in preference to any other applicant. Every such person shall be entitled to one week and thereafter to twenty-four hours' time for making his application for every fifteen miles distance of the mine so occupied and staked off from the office of the Commissioner at Halifax, by the shortest mail route.
- 36. The Commissioner of Public Works and Mines may issue licenses to search for gold and silver, to be called "Prospecting Licenses," which shall be subject to the rules prescribed by this Chapter.
- 37. Any such license may include any area not exceeding one hundred areas of class number one in extent, so as the same shall be laid off in quadrilateral and rectangular figures, and shall not in length exceed double the breadth thereof.
- 38. Such license shall be in force for any period not exceeding twelve months from the date of the application therefor.

39. All applications for prospecting licenses shall define by metes and bounds with reasonable certainty the lands applied for, and shall be accompanied by a payment at the rate of fifty cents per area.

em-

ove

the

sed

him

but

nich

ake

self

in

the

be-

ole,

rea

hus

the

the

itle

ous

nay

for-

ns,

in

by

ex-

be

ca-

the

rch the

of

ec-

ths

40. Before such license shall be issued the applicant shall enter into a bond with Her Majesty the Queen with two sureties to the satisfaction of the Commissioner, to recompense the proprietor of the soil, in the event of entry being made on private lands, for damage done to his lands, to make the returns at the expiration of the license, and to pay the royalties hereinafter required.

41. If the proprietor of private lands so entered upon shall seek damages, he shall before the end of three months after the expiration of the license make his claim in writing against the holder of such license, detailing the particulars and amount of claim; and if the claim is not adjusted by agreement between the parties within one month after notice thereof as aforesaid, either of said parties may give notice to the other to appoint an arbitrator to act with another arbitrator to be named by the party giving the notice. Such notice shall when practicable be personally served on the proprietor or holder, as the case may be, or his agent, or tenant; and after reasonable efforts have been made to effect personal service without success then such notice shall be served by leaving it at the last place of abode of the proprietor, holder, agent or Such notice shall be served, if the proprietor or holder resides in the county prietor or holder refuses, declines, or omits to appoint an arbitrator, or when for any other reason no arbitrator is appointed by the proprietor or holder in the time limited therefor in the notice provided by this section, the warden of the municipality wherein the lands lie, shall, on being satisfied by affidavit that such notice has come to the knowledge of such proprietor, holder, agent or tenant, or that such proprietor, holder, agent or tenant wilfully evades the service of such notice, or cannot be found, and that reasonable efforts have been made to effect such service, that the notice was left at the last place of abode of such proprietor, holder, agent or tenant, appoint an arbitrator on his behalf.

42. All the provisions of Sections 20, 21, 22, 23, 24, 25, 26, and 27, shall be applicable to and shall govern so far as practicable the proceedings of the arbitrators in the last section mentioned, and their award.

43. Within the period for which the license is granted, the party holding the same shall be entitled to select any area or areas comprised therein of the size and form described in this Chapter; and shall be entitled to a lease of the areas selected upon the terms imposed herein.

44. No lease nor any prospecting license shall authorize entry upon any buildings or the curtilage appertaining to any house, store, barn or building, or upon any garden, orchard, or grounds reserved for ornament, or under cultivation by growing crops, or enclosed, except with the consent of the occupier, or by license from the Governor-in-Council authorizing such entry, to be granted on special application, setting forth the circumstances under which the same is applied for, and on such terms as the Governor-in-Council may impose.

45. On all leases of gold, and gold and silver mines, and prospecting licenses to search for gold, there shall be reserved a royalty of two per cent. upon the gross amount of gold and silver mined.

#### Licensed Mills.

- 46. The Commissioner may issue a license to any person or persons (to be called "licensed mill owners,") to run or use any mill or machinery (to be called a "licensed mill,") for the purpose of reduction or concentration of quartz or other gold or gold and silver bearing material, or the obtaining of the gold and silver therefrom by crushing, stamping, amalgamating or otherwise, and to retain out of such gold and silver a sufficient amount to pay the royalties prescribed by this Chapter, and no person or persons shall run or use such mill or machinery without such license therefor first had and obtained, except in the case of mills or machinery worked by hand.
- 47. Before any such license shall be granted, the party applying therefor shall enter into a bond to Her Majesty in the penalty of two thousand dollars, to comply with the requirements of this Chapter in respect to licensed mill owners.
- 48. Every licensed mill owner shall keep on the demised premises, a book or books of account, to be supplied by the Commissioner, which shall at all times be open to the inspection and examination of the Commissioner, or the Deputy, or the Inspector of Mines, or any other person thereto authorized by the Commissioner, in which book or books shall be entered a clear and distinct statement of all quartz or other material reduced, concentrated, crushed, stamped or amalgamated at such licensed mill, and the following particulars in respect of the same:—
- The name of the owner or owners of each distinct parcel or lot of quartz, or other material crushed.
  - II. The weight of each such parcel or lot.
  - III. The date of the crushing of the same.
- IV. The actual yield in weight of gold or gold and silver from each such parcel or lot.
  - V. The royalty thereon, calculated at two per cent.
- VI. The number of the lease of the mine or area (so far as the same is known or can be ascertained) from which each such parcel or lot was raised, and if he fail to keep such book or books of account his license shall be revoked.
- 49. Each licensed mill owner shall pay or cause to be paid, in money, in weekly or other payments, as the Commissioner shall order, to the Commissioner or to the Deputy Commissioner for the district, a royalty of two per cent. on the gross amount of gold obtained by amalgamation or otherwise in the mill of such licensed mill owner, at the rate of nineteen dollars an ounce troy for smelted gold, and eighteen dollars an ounce troy for unsmelted gold, and of two per cent. on the silver at the rate of one dollar per ounce troy.
- 50. In case any licensed mill owner shall fail to pay such royalty in the mode and at the time prescribed by or in accordance with this Chapter, he shall be liable to an action at the suit of the Commissioner as for money had and received to

the use of such Commissioner; and such action may be brought according to the amount of the claim, in the same court which would have jurisdiction in case the amount claimed were an ordinary private debt, and his license may be revoked.

- 51. Every licensed mill owner shall file in the office of the Deputy Commissioner for the district, on the first day of the month, or if there be no Deputy Commissioner for the district, then the office of the Commissioner on or before the tenth day of each month, a return being a copy of the entries in such book or books of account for the last preceding month, as prescribed by the forty-ninth section of this Chapter, which return shall be verified by the affidavit of the person principally employed in keeping such account, and on failure to make such return, or to verify the same as aforesaid, the license of any mill owner may be revoked.
- 52. If during any month no quartz or other material be reduced, concentrated crushed, stamped, or amalgamated on such premises, the mill owner shall make a return to that effect, which return shall be verified by the affidavit of the owner or of the person in charge of the premises, and on failure to make such return or to verify the same as aforesaid, the license of any mill owner may be revoked.
- 53. Any owner or part owner of any mill or machinery for the crushing or reduction of quartz, or for the obtaining of gold or gold and silver therefrom (other than mills or machinery worked by hand) which shall be engaged, used or employed for the crushing or reduction of quartz or other gold or gold and silver bearing material, or the obtaining of gold or gold and silver therefrom, without a license therefor first had and obtained as prescribed by this Chapter, and any person engaged as agent, servant, workman, clerk, or otherwise, in any such mill, shall forfeit and pay the sum of four hundred dollars for each such offence, and for every day in which such offence shall be committed the same shall be considered a new offence.
- 54. When the account books prescribed by this Chapter, or any of the accounts hereby required, shall be fraudulently or falsely kept, or the affidavits hereby prescribed or any of them shall be false or fraudulent, the license to the mill in respect of which the offence has been committed may be revoked, and the "licensed mill owner" shall be liable for each offence to a penalty of not more than two thousand dollars, to be recovered in the Supreme Court in the name of the Commissioner.
- 55. In case a "licensed mill owner" is not the owner of the mill or machinery so licensed, the owner thereof may apply to the Commissioner to have said license revoked; and upon proof having first been given that the "licensed mill owner" has received fourteen days' notice that such application would be made, with the date thereof, and that the applicant is the legal owner of said mill and machinery, said license may be revoked.
- 56. The Commissioner shall have authority to enquire into any legal violation of the sections whereby such mill license may be revoked, and if in his judgment such violation has been committed he may revoke the same, but his judgment shall be subject on appeal to the revision of a Judge at Chambers, who shall make such order in respect to the same as shall be agreeable to law and justice, and if he think fit may order any question of fact to be tried by a jury.

nses

be ed a gold from gold I no ense

hall aply

l by

the ner, artz

ırtz,

such

own I to

r or cross nsed and

ode be

d to

lver

- 57. Every licensed mill owner who shall in all respects have complied with this Chapter shall be entitled to receive from the Commissioner at the end or expiration of every three months from the date of his license, a sum equal to five per cent. upon the amount paid over by him as royalty during such period; but no such percentage shall be paid in the case of free leases.
- 58. A licensed mill owner may at any time surrender his license by delivering the same into the office of the Commissioner with a written surrender endorsed thereon, but no such surrender shall take effect till after the lapse of ten days from the filing at the office of the Commissioner of a notice in writing of the intention of such mill owner to surrender the same.
- 59. Upon such surrender taking effect as aforesaid such mill shall cease to be a "licensed mill" until again licensed under the provisions of this Chapter. The death of a licensed mill owner shall terminate the license, except that his executors or administrators shall be bound to close up the outstanding business with the department, and the Commissioner may grant a license to any other applicant after such death.
- 60. The licensed mill owner so surrendering his license and his sureties shall remain liable under their bond for all obligations accruing thereunder up to the time when the surrender takes effect as aforesaid, but shall not be liable for obligations accruing thereafter.

#### Requirements of Lessees and Licensees.

- 61. Lessees of mines shall be bound to make to the office of the Commissioner or to the Deputy Commissioner for the district, within ten days after the first days of January, April, July and October in each year, true and correct returns to the best of their knowledge and belief, on forms to be supplied by the Commissioner, in which shall be comprised the following particulars:
- I. The number of days' labor performed on the demised premises during the preceding quarter.
- II. The number of tons of quartz or other gold or gold and silver bearing material raised from the demised premises during the preceding year.
- III. The person or persons to whom the same has been sold or disposed of, and the different lots or parcels in which the same has been sold or disposed of, with dates.
- IV. The weight of all quartz or other gold or gold and silver bearing material sent by him during the quarter to any licensed mill, and the name and description of the mill to which the same has been sent, and, when the same has been sent and kept in distinct parcels, the weight of each separate parcel.
- V. The yield of each separate parcel or lot, as returned and allotted by the mill owner, with the date of allotment.
- VI. The total quantity of gold or silver obtained from the mine in any manner during the quarter, distinguishing that resulting from the quartz or other gold or gold and silver bearing material crushed at licensed mills, from the gold or gold and silver otherwise obtained. Such returns shall be verified by affidavits, to be made before the Commissioner, or one of the Deputies, or a Justice of the Peace.

this

tion

pon

age

ing sed

the

uch

bе Гhе

s or

art-

uch

hall

ime

ons

om-

the

irns om-

the

ring

and

tes.

rial

of

and

the

or and

ade

62. The lessee and licensee of each mine shall be liable for royalty upon all gold or gold and silver obtained from his mine in any other way than from quartz or other gold or gold and silver bearing material crushed by licensed mills; but he shall be exempt from any claim in respect of gold or gold and silver obtained from quartz or other gold or gold and silver bearing material so crushed, the liability of the mill owner for such royalty being substituted for that of the lessee.

63. When any parcel of quartz or other gold or gold and silver bearing material from a free mine shall have been crushed at a licensed mill, the owner of the quartz or other gold or gold and silver bearing material, on proof of the facts to the satisfaction of the Commissioner, shall be entitled to receive from the Commissioner the amount deducted by the licensed mill owner and paid as royalty under the provisions of this Chapter.

64. In case any holder of a lease granted under this Chapter shall fail to make payment of any royalty accruing under the terms of Section 62 of this Chapter, within ten days after the time prescribed by this Chapter for making his return to the Commissioner, or the Deputy Commissioner for the district, he shall be liable to an action at the suit of the Commissioner of Mines, as for money had and received to his use for the value of the royalty so accruing.

65. Such action may be brought, according to the amount claimed, before the same court which would have jurisdiction in case the amount claimed were an ordinary private debt; and on a change of Commissioner, actions prosecuted by him shall be continued and prosecuted by his successor in such manner as the court shall direct; and a Commissioner may prosecute in his own name as for money had and received to his use, although the same may become due to a previous Commissioner.

66. In any case of liability to forfeiture of any gold or gold and silver mining lease for non-compliance by the lessee with the terms, stipulations, and conditions therein contained or by this Chapter required, the Commissioner shall cause a notice in the form in Schedule E to be personally served upon the lessee (or some or one of the lessees, where more than one are included in the lease), or his agent or person principally employed on the premises, or shall cause such notice to be posted upon the premises leased where no person can be found in the gold district where such premises lie, or (in case the leased premises are not within a proclaimed gold district) in the polling district in which such premises are situated, upon whom to make service thereof, informing him of such charge, and appointing a time (not less than thirty days after the service or posting of such notice) and place for the investigation of the same; and a duplicate of such notice shall also be posted up in the office of the Commissioner for at least thirty days next previous to the time so appointed; and such duplicate shall be kept so posted for at least thirty days after the investigation and decision of the case, with the decision and the date of such decision briefly noted thereon.

67. At the time and place appointed the Commissioner shall proceed to investigate such case, and the service or the posting of the notice shall be proved, either orally at the investigation or by affidavit sworn before a Justice of the Peace

or a Commissioner of the Supreme Court. Upon proof of such notice and upon hearing the evidence relating to the case, which shall be taken in writing and signed by the witnesses, the Commissioner, on being satisfied of the non-fulfilment of the conditions of the lease or of the provisions of this Chapter, shall give judgment forfeiting the lease and revesting the premises in the Crown; and such judgment shall be in the form of Schedule F, and shall be signed by the Commissioner.

- 68. From the judgment of the Commissioner he party interested may appeal to a Judge at Chambers, provided that notice of such appeal be given to the Commissioner within thirty days from the date of his decision; provided also that the party appealing shall, on applying for such appeal, make and file with the Commissioner an affidavit that he is dissatisfied with such judgment, and that he verily believes the lease has not been forfeited, and that the conditions in respect of which the forfeiture has been declared have really and truly been performed and fulfilled, and shall within the time limited for appeal enter into a bond to Her Majesty the Queen with two sufficient sureties in the penalty of fifty dollars to enter and prosecute his appeal according to provisions hereof, and pay all costs which may be adjudged against him by the court of appeal.
- 69. On such appeal being perfected the Commissioner shall transmit to the Prothonotary at Halifax the notice of testimony taken before him, and all exhibits put in evidence.
- 70. Applications, transfers or other original papers in the Mines office, or any appeal under this Chapter, shall not be transmitted unless the Commissioner so orders, but copies thereof, to be prepared at the expense of the party appealing, and certified by the Commissioner or Deputy, shall be transmitted instead of the originals. Providing that the judge hearing the case may grant an order requiring some officer of the department to attend with the original applications, transfers and other papers for the purpose of inspection.
- 71. The Judge at Chambers shall confirm or set aside the judgment, or make such order thereon as is agreeable to justice and in conformity with law.
- 72. If a judge shall consider that the case involves questions of controverted fact on which he is of opinion that the verdict of a jury should pass, he may make an order for the trial of the questions of fact in the county where the land lies, in which case all the papers shall be transmitted to the prothonotary of that county, and the cause shall come on for trial in its place in the same way as ordinary jury cases.
- 73. Upon the finding of a jury on the fact, the judge shall pronounce judgment on the whole case. So soon as judgment declaring forfeiture of the lease shall be given, either by the Commissioner without appeal or by the court of appeal when the Commissioner's judgment is appealed from, the lessee and all persons holding under him shall thereafter cease to have any interest in the mine leased, and a minute of the judgment declaring forfeiture shall be registered in the office of the Commissioner on the expiration of the time limited for appeal in the same manner as prescribed by this Chapter for leases and transfers; and the leased premises shall then be open to

be leased to any other applicant in the same way as if no lease thereof had ever passed, and pending the proceedings between the delivery of the first judgment and any subsequent judgment from appeal therefrom such lessee shall suspend all mining operations on the area alleged to be forfeited, otherwise he may at the discretion of the Commissioner be liable to be treated as a trespasser as hereinafter directed.

74. The Commissioner shall have power to declare forfeited all leases granted for mining gold or gold and silver that are liable to forfeiture that have not been worked or have only been colorably worked for the space of five years next preceding, notice of such intended declaration first having been given to the lessee or lessees for at least three weeks, such notice to be served personally or forwarded by registered letter to the post office address of such lessee or lessees, said notice to state the names of the lessees, the number of the leases, and the date at which such declaration will be made.

75. On the day so named in such notice the Commissioner shall hear any party interested in any such lease, and his judgment shall be final, unless appealed from within thirty days thereafter, such appeal to be made and perfected as provided in section 68 of this Chapter.

76. No application for leases or prospecting licenses for forfeited areas shall be received until the time limited for appeal has expired, or all appeals are finally determined.

77. Whenever after investigation by the Commissioner he is unable to decide who was the first applicant for a prospecting license or lease of gold areas or gold and silver areas, or who was the first applicant for license to search for mines other than gold or gold and silver, or for lease of such mines, the said Commissioner may, after notice to be given in such manner and for such length of time as may seem to him to be proper, cause the right to such prospecting license or lease, or license to search or lease, to be sold, offered for sale at an auction to the conflicting applicants in whole or in part as he shall deem best for the public interest, and the applicant who offers and pays the highest premium above the price fixed by law shall be entitled to be considered the first applicant for such prospecting license or lease for gold or gold and silver, or license to search or lease of minerals other than gold or gold and silver, provided that in case such conflicting applicant or applicants do not offer any premium above the price fixed by law, the Commissioner may offer the prospecting license, license to search, lease for gold or gold and silver, or for minerals other than gold or gold and silver, so applied for, at public auction, in such manner as he may think fit.

## Unlawful Entry and Working.

78. The Commissioner of Mines shall have power by warrant under his hand and seal, addressed to the sheriff or a constable of the county wherein the gold district lies, to cause any person unlawfully in possession of a mine so judged to be forfeited to be removed from the possession and occupation thereof; and upon receipt of such warrant the sheriff or constable to whom it is directed shall immediately execute the same.

two opeal him

apon

and

ment

give

such Com-

al to

Com-

the

ioner

the iture ithin

o the nibits

er so and inals. officer apers

make erted

which cause

ment all be in the under

of the sioner ed by en to

79. Any person found mining gold or gold and silver, or any mineral other than gold or gold and silver, in any land belonging to the Crown or to a private proprietor, the minerals in which belong to the Crown or have been leased or licensed to any licensee, lessee or corporation for the purpose of mining, shall be liable to a penalty for each offence of not less than ten dollars nor more than fifty dollars; but this section shall not extend to parties prospecting or searching for mines.

80. The Inspector or his Deputy, or any person appointed by the Inspector, is hereby authorized to enter on any person's property and premises where he may believe or be informed that such mining of coal or other mineral is being carried on, and make search over such property and premises, and if it be found that such mining referred to in this section has been carried on, it shall be deemed *prima facie* evidence of the guilt of the proprietor or tenant of such property or premises, and the party found guilty shall be compelled to fill up any slope or pit made for the purpose of such mining at his own expense, and to make good any further damages caused by such mining, within a time to be named by the court referred to in section 82 of this Chapter. If the party found guilty does not, within the time so named, fill up such pit or slope, and make good such other damages, he shall be considered guilty of a distinct offence under this section for every day thereafter. This section and sections 81, 82, 83, 84 and 85 of this Chapter shall apply to mines other than gold or gold and silver, as well as to mines of gold and gold and silver.

81. Parties violating the provisions of the preceding sections 79 and 80, shall be considered guilty of a distinct offence for every day they shall unlawfully mine.

82. On complaint in writing made to any Justice of the Peace of the County in respect of such unlawful mining or entry to mine, the justice shall issue his warrant to apprehend the offender and bring him before such justice or any other justice to answer the complaint; such justice shall thereupon forthwith enter upon the investigation of the complaint; and in case he shall find the party guilty, impose such fines or penalties as the party may have incurred under the provisions of this Chapter. In case the defendant requires time for the production of witnesses for the defence, the justice shall adjourn the investigation for any period not exceeding six days, on being satisfied by affidavit that such time is required for that purpose; and in such case the defendant shall be committed to gaol, unless he gives security to the satisfaction of the justice to appear at the time and place appointed for such adjourned investigation.

83. The decision of such justice shall be subject to appeal to the Supreme Court or a Judge thereof; but before such appeal shall be allowed, the appealant shall give a bond, with sufficient sureties in double the amount of the penalties and costs, to appear in the Supreme Court and obey the judgment thereof, and pay such costs as the court may award.

84. Gold or gold and silver in quartz or otherwise unlawfully mined on the property of any lessee of the Crown shall be considered in law the personal property of the owner of the mine; and a search warrant may be issued for the same by any Justice of the Peace for the County in the same manner as for stolen goods;

and upon the recovery of any gold or gold and silver under such warrant, the justice shall make such order for the restoration thereof to the proper owner as he shall consider right.

85. Nothing in this Chapter contained shall prevent Her Majesty from having or using any other remedy now available to recover possession of any mine forfeited from causes cognizable before the Commissioner of mines, or from any other causes from which the same may be liable to forfeiture.

86. No lessee shall mine within ten feet of the boundary line of property held by him under lease, but he shall leave a barrier of unwrought strata of at least ten feet in thickness between his workings and his boundary; and no opening shall be made in this barrier without the consent in writing of the lessee of the adjoining land or areas; and the party injured by such unlawful mining shall have an action at law, in addition to the penalty, against the offender for all damages incurred by or consequent upon such unlawful working or mining. Provided however that if the lessee shall deem the above restriction to be a hardship he may apply to the Commissioner to have the case examined by the Inspector of Mines, and the Commissioner, upon receiving the report of the Inspector in such case, shall have it in his discretion to release the lessee from the foregoing restriction.

87. Any party aggrieved by a decision of the Commissioner of Mines respecting any application for a prospecting license, or a lease of a gold area or gold and silver area, or a license to search, or lease of any area other than a gold or gold and silver area, may appeal from such decision to the Supreme Court *in banco*.

88. Any party desiring to appeal from such decision shall give notice in writing to the Commissioner of his intention to appeal within twenty days after such decision, or within twenty days after such decision being made known to the party dissatisfied therewith, but always within one year from the date of such decision, and shall make and file with such notice an affidavit that he is dissatisfied with such judgment or decision, and that he verily believes he is entitled to the license or lease applied for, and shall also set forth therein the grounds of his appeal, and shall within ten days thereafter enter into a bond to Her Majesty the Queen with two sureties in the penalty of two hundred dollars to enter and prosecute his appeal, and pay all costs which may be adjudged against him by the court of appeal; and thereupon the Commissioner shall file such notice and affidavit, together with all papers and documents connected with such appeal, with the Prothonotary at Halifax on or before the first day of such term.

89. Order LVII., Rules 2 and 9, and Order LVIII., Rules 5, 6 and 7, of Chapter 104 of the Revised Statutes, Fifth Series, shall apply to every such appeal.

90. The provisions of the foregoing sections from nine to eighty-nine, both included, shall apply exclusively to gold and gold and silver mines, except where any of such sections are expressly mentioned to apply to mines other than gold and gold and silver mines or where the provisions of such sections are extended to mines other than gold and gold and silver by the subsequent sections of this Chapter.

such ered tion than

ther

vate

ised to a

but

r, is

may

on.

ning

ence

arty

e of

by

this

l be

the pose this

and the such

llant and such

the onal ame ods;

### Of Mines Other Than Gold Mines.

- 91. The Commissioner may upon application grant license to search, to be in force for one year and six months from the date of application therefor. Any such license shall entitle the holder to enter upon any land covered thereby, and dig and explore for such minerals therein, other than gold or gold and silver, as the Crown hold for the benefit of the Province of Nova Scotia, that is to say, for tin, lead, copper, coal, iron and precious stones, and any other minerals hereafter reserved by the legislature of this Province.
- 92. No application for a license to search shall be valid or of any effect unless made in writing, and accompanied by a payment of thirty dollars. This section shall also apply to applications for licenses to search, called second rights.
- 93. Before the Commissioner shall grant a license to search, he shall require and receive from the applicant for such license a bond in the penal sum of eight hundred dollars, with sufficient sureties to the satisfaction of the Commissioner, conditioned that in the event of entry being made upon private lands, recompense shall be made for damages in the manner hereinafter provided.
- 94. A license to search may cover any single tract of ground not exceeding five square miles in extent, and not exceeding two and one-half miles in length.
- 95. No license to search or lease shall be granted over land for which a license to search or a lease has already been applied for or granted, save as hereinafter provided.
- 96. Upon application for a license to search being made, the Commissioner, where necessary, shall cause the lands applied for to be surveyed and laid off, and a full description thereof shall be embodied in the license to search, but no such license shall authorize entry upon any lands which, in accordance with section 44 of this Chapter, are forbidden to be entered upon, except as in that section provided.
- 97. The cost of such survey shall be defrayed by the licensee, and the search for minerals under such license shall be made free of all expense to the Government; and the holder of the license shall within the time that the same shall be in force, and with all convenient speed make a full and correct report of the result of his exploration to the Commissioner.
- 98. When a license to search for mines other than gold or gold and silver has been applied for or granted it shall be lawful for the Commissioner to receive applications for other licenses to search (called second rights) over the same tract.
- 99. On the expiration of the license to search granted upon the first application, or on the selection of an area for lease by the holder thereof, a license to search over such tract, or the remainder thereof, as the case may be, may be granted to the first of the applicants for license to search (called second rights). Upon expiration of this license or selection of an area by the holder, the second of such applicants may be granted a license over such tract, or the remainder thereof, as the case may be, and so on until all such applications for areas in the tract have been exhausted.

100. If the proprietor of private lands, entered under such license, shall seek damages, the proceedings for ascertaining the amount of such damages and making payment of the same shall be the same as provided for by this Chapter in the case of prospecting licenses for gold.

in

ch

nd

wn

id,

by

ess

all

ind

red

ned

ade

five

nse

fter

ner,

da

ense

this

for

and

with

1 to

has

lica-

ion,

over

st of

this

be be

d so

101. The holder of a license to search may at any time before the expiration thereof select from the tract covered by such license an area of which he may upon application to the Commissioner obtain a lease for the purpose of mining any mineral he may name.

102. Upon such application being made, the Commissioner shall cause the portion so selected to be surveyed and laid off, and the applicant shall defray the expense of such survey, and the persons making such survey shall make a full and accurate plan thereof, and transmit the same to the Commissioner.

103. Any person may apply for a lease without having previously obtained or applied for a license to search, and in such case his application shall embody a description of the area applied for.

104. Every application for a lease, whether made by the holder of a license to search or any other party, shall be made in writing to the Commissioner, and shall state the mineral for the purpose of mining which a lease is sought, and shall be accompanied by a payment of fifty dollars. An application failing to comply with each and all the requirements of this section shall be invalid and of no effect.

arbitration with the owner of the soil, where the same is private land, for damages done to his land, and to payment therefor as set forth in sections 20 to 27 inclusive, and to the occupation of such lands as set forth in section 31, and to the exemption of certain descriptions thereof from liability to be entered, as specified in section 44, and to the vesting of interests forfeited under this Chapter, as specified in section 34, shall be applicable and in force in the case of mines other than gold or gold and silver mines, equally as in gold or gold and silver mines.

106. A lease for the purpose of mining coal or iron may cover any single tract of ground not exceeding one square mile in extent, and not exceeding two miles in length. For the purpose of mining copper or lead a lease may cover any single tract of ground not exceeding one half square mile in extent and one mile in length; and for the purpose of mining tin or precious stones may cover any single tract of ground not exceeding one quarter of a square mile in extent and one half mile in length.

107. Where a lease of a tract of land for the purpose of mining a particular mineral has been applied for or granted, the Commissioner may, at his discretion, and upon such further terms and conditions, not at variance with this Chapter, as he may deem just and proper, issue licenses to search over the same tract, or any part thereof, for the purpose of mining other minerals, and may also receive applications, and upon like terms and conditions refuse leases of the same tract, or any part thereof, for the purpose of mining other minerals.

#### Leases.

108. Leases of mines other than gold mines or gold and silver mines, granted under the provisions of this Chapter, shall be executed by the Commissioner and the lessee, in the same manner as provided in section 19 of this Chapter for leases of gold mines.

- (a.) Leases of mines other than gold or gold and silver mines, shall be for the term of twenty years, and shall contain all the conditions, provisions, and reservations generally contained in such leases, or that may be required for the safe and proper working of the mines, or that may be required by an order of the Governor-in-Council, or by this Chapter or any Act hereafter passed by the Legislature of this Province; and such leases may be renewed on the same terms and conditions as are hereinafter provided, but such renewals shall not extend or be construed to extend to a period beyond eighty years from the date of the lease.
- (b) In the granting of leases hereafter there shall be reserved as a barrier a space of ten yards in width running all round the area leased, which barrier shall not be opened or mined except by the consent of the owner of the adjoining area and by the order of the Governor-in-Council, and in case of a mine in lands covered with water, the barrier of reservation as above shall be twenty-five yards in width, and shall not be opened or mined unless by the consent of the owner of the adjoining area, and by the order of the Governor-in-Council. Provided that the Governor-in-Council shall have power at any time upon the production of satisfactory evidence that the opening or working of any barrier would tend to the safety of a mine or of the workmen employed therein, or to prevent the waste of coal, to order that such barrier be opened or worked in such manner as may be deemed advisable. The cost of making such opening, working, etc., shall be borne by the party to be benefited, and he shall pay to the other party any necessary annual rental for drainage, ventilation, damages or other loss or damage that may arise. The party to be benefited shall also give bonds to the Queen, in twice the amount estimated by the Governor-in-Council as necessary to make such opening or working, to ensure the proper execution and completion of such opening or working. Should any question arise as to the cost of making such opening or working, or in respect of the manner of making such opening or working, or in respect of any annual rental for drainage or ventilation, or any repairs or damages to such opening, or in respect to any point in connection with the opening or working of such barrier not herein provided for, the question shall be referred to three arbitrators, the award of a majority of whom shall be final. Two of these arbitrators shall be appointed, one by each lessee and the third by the two arbitrators conjointly, or if they do not agree, by the Governor-in-Council. These arbitrators shall also direct that satisfactory security be given to the Queen with proper securities for the payment of any annual rental for water or air leave, or for repairs or damages that may arise out of such opening or working by the party to be benefited. Provided that the provisions of this subsection shall not be construed to permit of any opening being made that may tend to the injury of the property of either lessee unless with the consent in writing of both lessees. Any lessee having occasion to believe that the barrier of an adjoining area has been encroached upon shall upon application to the Commis-

sioner receive permission to enter such area personally or by his agent with the Inspector or his Deputy, and to make such survey as may be required to define the relations of such workings to the barrier.

ed

ne

d

1e

ıs

er

1,

d

0 -

ce

)e

ie

ot

y

11

g

11-

ed

ch

ıy

or

ds

ry

of

ch

g,

n-

or

ee

rs

SO

he

ay

he

ng

n-

is-

- (c.) A lessee of any mine other than of gold or gold and silver, granted under this Chapter or any Act passed by the Legislature of this Province, shall not at any time during the term of his lease or any renewal thereof, assign, transfer, set over, mortgage or otherwise part with the premises granted or any part thereof, or such term or any portion thereof, to any person whomsoever, without the license, consent or approbation of the Governor-in-Council first had and obtained for the purpose, and signified under the hand and seal of the Commissioner of Mines.
- (d.) The ratification by the Governor-in Council, signified under the hand and seal of the Commissioner of Mines, shall be equivalent in all cases to the license, consent and approbation of the Governor-in-Council first had and obtained for the purpose under sub-section (c), and any assignment or transfer which has been so ratified or may hereafter be ratified is and shall be of the same force and effect as if such license and consent and approbation had been given before such transfer.
- (c.) Any lease may at any time be surrendered by the lessee in the same manner and upon terms similar to those hereinbefore prescribed for the surrender of a gold or gold and silver mining lease.
- (f.) Whenever an area shall have been leased for working minerals other than gold or gold and silver, the owner thereof shall pay annually in advance to the Commissioner of Public Works and Mines, the sum of thirty dollars for each square mile or part of a square mile contained therein. Should such annual payment in advance not be made, the lease shall become, and is hereby declared to be, forfeited at the expiration of the twelve months for which the last annual payment was made, provided that notice must be forthwith sent by the Commissioner or Deputy by registered letter to the post office address of the lessee or lessees of such default, and if such rental be not paid within thirty days after the posting of such notice, then such area shall become and be forfeited, the payment made at the time of application being considered the first annual payment in advance, and application for leases or licenses of the areas so forfeited may be made at the Mines office, at ten o'clock of the morning of the next day after the last day of the twelve months for which the last annual payment was made and the Commissioner or Deputy Commissioner, as the case may be, may receive the same; as long, however, as said payment is made annually in advance, the lease shall not be forfeitable for non-working. It is declared that this summary declaration of forfeiture shall apply to all leases already issued, containing the conditions of an annual rental, and to all leases brought under the conditions of said annual rental by written agreement. Should the payment of royalty from any lease exceed the annual rental in any one year, such annual rental may be credited to the lessee as the annual rental for the following year.
- (g.) Whenever any lease shall become forfeited under the preceding sub-section, it shall be held to be subject to the conditions of sections 130 and 131 of this Chapter.

- (h.) Whenever the lessee of an area other than gold or gold and silver, shall in any one year pay royalty on minerals mined out of such area amounting to a sum greater than that due as the annual payment herein provided from the area leased by him, he shall be entitled, on application, to a refund of the annual payment due for that year.
- (i.) It shall be lawful for any person at present holding a lease under the provisions of this Chapter for minerals other than gold or gold and silver, by duplicate agreement in writing with the Commissioner to avail himself of the provisions of this Chapter, so far as it relates to the annual payment and its refund as in preceding subsections (f), (g), (h), such payments and refunds to be construed to commence from the nearest anniversary of the date of the lease, and the payments to be at the rate of thirty dollars for each square mile or portion of a square mile contained therein, and as long as said payment is made annually in advance the lease shall not be forfeitable for non-working.
- 109. All leases of mines of gold and of gold and silver, and of mines other than mines of gold and gold and silver, shall contain the provisions respecting the payment of rental and its refund under certain conditions as provided herein.
- lease of a larger area than one square mile if, on investigation of the special circumstances of the case, it is shown that by reason of a deficiency of mineral or other natural causes an area of one square mile was insufficient to make a profitable mine (but in no case to exceed two square miles), and in such case may impose such further conditions, not at variance with the spirit of this Chapter, as may be deemed just, and in like manner and on the same conditions two leases of one square mile each may be held and treated as one lease. And the Governor-in-Council may in a similar manner and for similar reasons increase in the same proportion any leased areas of one half or one quarter of a square mile.
- III. All leases of copper and lead mines which have been or may be issued under this Chapter or any Act passed by the Legislature of this Province, shall be held and construed to convey to the lessee or lessees therein named and his or their assigns all ores and metals held in composition, associated with or contained in the copper or lead ores therein conveyed, and the same shall be subject to the same royalties as are hereinafter provided for such ores and metals.
- 112. Parties having renewal of coal leases under subsection (b), section 124, of this Chapter, for a period not exceeding five years, shall be entitled, upon the passage of this Act, to have the same extended by endorsement of the Commissioner for a period of twenty years, subject to the provisions of sub-section (i) of section 108 of this Chapter, in respect to rentals and refunds.
- 113. Leases of minerals other than of gold or gold and silver may be renewed in accordance with the provisions of this Chapter; provided, however, that the legislature shall have power to increase the amount of annual rental to such an extent as may be deemed proper and necessary.

in

ım

by

for

ro-

ate

his

ıb-

om of

nd

ole

an ent

a

m-

er

ne

nd be

er

or

ed

eld

ns

er

as

of

ge

a of

ed

isas shall within six months after the issuing of such leases, place or cause to be placed at each and every corner of the areas contained in their respective leases a post or monument of stone or other durable material, of such size, nature and character as the Commissioner may determine.

- (a.) Each post or monument shall have distinguishing letters or a suitable inscription cut or marked thereon, designating the corner where placed. Provided always that in cases of areas any corners of which are covered with water, or where the placing of such posts or monuments at such corners would cause private or public inconvenience, it shall be lawful and requisite for the lessees, with the consent of the Commissioner, to place such posts or monuments on the land adjoining such corners, in such positions as shall be approved by the Commissioner.
- (b.) The area of each lease shall be defined as herein required according to the priority of the granting of such lease, and the lessee of the area first leased shall give to the lessees of the adjoining areas or their agents a written notice that on a day named—to be not less than ten days after the service of such notice—a survey will be made for the purpose of establishing the boundaries of the area and placing the posts or monuments required by this Chapter. Such survey shall be made by a sworn surveyor, whose appointment shall be sanctioned by the Commissioner; and such surveyor shall make a return of such survey with an accurate plan thereof to the Commissioner.
- (c.) If within forty days after such return has been made by the surveyor to the Commissioner no complaint be made to the Commissioner that the boundary lines of the area as so defined are not in accordance with the lines as originally defined, the boundary lines of the area as so defined by the surveyor shall, as between the lessees, be held to be the true and correct boundary lines of the area.
- (d.) If within the year above mentioned, from disagreement or otherwise, such boundary lines are not established and defined as required by this Chapter, the Commissioner may cause a survey to be made and the area to be defined as hereinbefore required, and the Loundaries so established shall be held to be finally determined.
- (e.) The expenses of all such surveys and of the placing or erection of all such posts or monuments as required by this Chapter, shall be paid by the lessees of the areas defined, and where such surveys are made and such posts or monuments are established by virtue of the next preceding section, such expenses may be sued for and recovered from the lessees in the name of the Commissioner, as an ordinary debt of like amount.
- (f.) Each monument or post as often as it shall be destroyed or removed, shall be replaced by the lessee at his own expense within one month; and the proceedings therefor shall be the same as hereinbefore required for the original definition of the area.
- (g.) Where the lessee is not the owner of the land included in the area leased, and on which the boundary posts or monuments are required to be placed, he shall be

at liberty to set them up on such land, but shall pay the proprietor for the damages caused thereby.

- (h.) If the proprietor and the lessee cannot agree on the amount of such damages, the lessee may call on any three disinterested Justices of the Peace for the county in which the area is to appraise the same; the justices so called upon shall forthwith appraise such damages; and their award or that of any two of them shall be final.
- (i.) Each of such Justices of the Peace shall be entitled to one dollar a day for the time actually and necessarily employed in making such appraisement, besides travelling fees at the rate of ten cents per mile, to be computed from the residence of the justice to the place where the appraisement is made; such pay and travelling fees to be paid by the lessee.
- (j.) Any lessee neglecting to set up such posts or monuments, or to renew or replace the same when removed or destroyed, as required by this Chapter, shall forfeit a sum not exceeding one hundred dollars for every such post or monument he shall neglect to set up or replace.
- (k.) Any person wilfully destroying, defacing, injuring or removing any such post or monument, or attempting so to do, shall forfeit a sum not exceeding one hundred dollars for each offence.
- (1.) Any penalty under this Chapter shall be recovered in the name of the Commissioner, before two Justices of the Peace for the county wherein the offence is committed, in the same manner as an ordinary debt.
- 115. It is hereby declared and enacted that chapter 23 of the Acts of 1889 shall not be deemed to have taken and did not take from any holder of a license to search in force at the time of passing of said chapter, the right to select an area and apply for and obtain a license to work the same in the same manner as such holder could have had said chapter not been enacted, and said chapter shall not be deemed to have taken and did not take from any holder of a license to work at the time of the passing of said chapter the right to obtain an extension of such license to work to three years upon the additional payment being made as provided in Section 95, of chapter 7 of 1. Revised Statutes, Fifth Series, but all holders of licenses to search at the said time shall deemed and are hereby declared to have had the same right to select, apply for and obtain licenses to work, and all holders of licenses to work at the said time, shall be deemed, and are he eby declared to have had the same right to such extension as aforesaid, as they would have had if said chapter had not been enacted, and all licenses to work and all such extensions of such licenses to work as aforesaid, shall be held to have been and to be as valid and good as they would have been had said chapter 23 not been enacted.

## Quarterly Returns.

116. On or before the tenth day of each of the months of January, April, July and October in each and every year, the owner, agent or manager of every mine (other than a gold or gold and silver mine) leased from the Crown, shall send to the Commissioner a correct return specifying the quantity of coal, iron ore, or other mineral

es

n-

ty th

or

es

of

es

or

eit

111

st

ed

n-

n-

all ch

or

ve

en

of

rs

of

ne ly

e,

on

ıll

be id

ly

er n-

al

wrought or gotten in such mine, the probable use and destination of the same, and the amount of royalty which has accrued upon such material extracted during the last previous quarter, and on or before the last days of January, April, July and October in each year, a correct return specifying the number of days' labor and the number of persons ordinarily employed in or about such mine below ground and above ground, and the different classes of the persons so employed, and the cost and description of all the shafts, quarries, slopes, levels, planes, works, machinery, tramways and railways sunk, driven, opened or constructed during the preceding quarter. Such returns shall be sworn to by the agent or manager and by one or more credible persons principally employed in or about the working and management of such mine, before the Commissioner or a justice of the peace.

## Royalties.

- 117. All ores and minerals (other than gold or gold and silver) mined, wrought, or gotten under authority of licenses or leases granted under the provisions of said chapter 7 of the Revised Statutes, Fifth Series, or of any Act heretofore passed by the Legislature of this Province, shall be subject to the following royalties to the Crown for the use of the Province, that is to say,—
- (a.) Coal.—Ten cents on every ton of two thousand two hundred and forty pounds of coal sold or removed from the mine, or used in the manufacture of coke or other form of manufactured fuel. The words "removed from the mine" in this subsection, shall not be held to apply to coal used for domestic purposes by the workmen employed in and about such mine; nor to coal used in mining operations in and about the mine from which such coal has been gotten; but coal so used shall not be liable to pay royalty.
- (b.) COPPER—Four cents upon every unit, that is, upon every one per cent. of copper contained in each and every ton of two thousand three hundred and fifty-two pounds of copper ore sold or smelted.
- (c.) LEAD.—Two cents upon every unit, that is, upon every one per cent. of lead contained in each and every ton of two thousand two hundred and forty pounds of lead ore sold or smelted.
- (d.) Iron.—Five cents on every ton of two thousand two hundred and forty pounds of ore sold or smelted.
- (e.) Tin and Precious Stones and any other Minerals that may be Reserved.—Five per cent on their values.
- (f.) Provided that in respect to the payment of royalties on copper, lead, iron, tin, precious stones and any other minerals that may be reserved as provided for in sub-sections (b), (c), (d), (e) of this section, the Governor-in-Council shall have power to lower the rates of royalty thereby prescribed for any term up to the first day of May, 1897, on being satisfied that the owners of such leased minerals have commenced effective mining operations for the extraction of such minerals or any of them.

118. All leases of coal mines issued after the passing of this Act shall contain a provision that the royalties may be increased, diminished, or otherwise changed by the Legislature.

119. All royalties now or hereafter due to the Province shall bear interest at the rate of five per centum per annum.

#### Renewals.

- 120. All lessees of mines other than gold or gold and silver mines in this Province, their executors, administrators and assigns, shall, upon giving notice in writing to the Commissioner of Mines at least six months previous to the expiration of their leases, respectively, of their intention to renew such leases, respectively, for a further period of twenty years from the expiration thereof, be entitled to a renewal thereof for such extended term upon the same terms, conditions and covenants as contained in the original lease, or as prescribed by this Chapter or by any Act that may be passed by the Legislature of this Province, and in like manner upon giving a notice before the expiration of such renewal term to a second renewal and extension of term of twenty years from and after the expiration of such renewal term, and in like manner upon giving like notice before the expiration of such second renewal term, to a third renewal and extension of twenty years from and after the expiration of such second renewed term, provided that at the time of giving such notices and the expiration of such terms, respectively, the said lessees, their executors, administrators and assigns, are and shall continue to be bona fide working the areas comprised within their respective leases, and complying with the terms, covenants and stipulations in their respective leases contained within the true intent and meaning of section 126 of this Chapter; and provided that the lessees have paid all rentals due on leases not actually being worked; and provided that in no case shall such renewal or renewals extend, or be construed to extend, to a period beyond eighty years from the date of the original lease, but the renewed lease shall not include in respect of each mine worked a larger area than five square miles.
- (a.) In case the workings of a colliery extend under ground covered by two or more leases, the Commissioner may renew such leases on it being satisfactorily proven to the Commissioner that the ground covered by said leases is necessary to the satisfactory and profitable working of said mine.
- (b.) In case the workings of one area have been extended into an adjoining area, even if there is now no coal being mined in the first area, both leases may be renewed in whole or in part as may be decided by the Commissioner on the special circumstances of the case.
- (c.) In the case of works being prosecuted outside of an area for the purpose of winning the coal in said area, the lease of said area may be renewed on it being satisfactorily shown to the Commissioner that said works are being continuously and effectively prosecuted.
- (d.) In the case of an unworked area adjoining a mine being worked, the works of which would be a natural outlet of said unworked area, and that it was necessary to the profitable working of the mine, the lease of said area may be

a

renewed on it being shown to the Commissioner that the said workings would be a natural outlet for the product of said unworked area, and that said unworked area was necessary to the profitable working of the mine.

he

he

0-

ng

eir er

or

in

ed

he

ty

on

al

ed

ıs,

all

es,

ses

d;

ed

he

ve

or

en

is-

ea.

ed

m-

of

is-

nd

he

vas

be

(e.) Subject to the approval of the Governor-in-Council, the Commissioner or Public Works and Mines may renew any lease, notwithstanding that the full sum due for royalties shall not have been paid, if the holder of such lease shall produce evidence satisfactory to the Governor-in-Council that such non-payment is due to the depression in the trade, or other exceptional circumstances, and that there is reasonable prospects of payment being made if an extension of time be allowed.

## Surrender.

121. The holder of any lease may at any time surrender the same by notice in writing, signed by him and filed, together with his counterpart of lease, in the office of the Commissioner; but in case the counterpart of the lease has been lost, or cannot be obtained, an affidavit to that effect, made by the lessee, will be received in place of such counterpart; but nothing herein contained shall be construed to discharge him from liability in respect of any convenants in the lease, for or in respect of any act, matter or thing, for which at the date of such surrender he was liable under the terms of such lease. Provided that the Commissioner of Mines has not served a notice for forfeiture on the lessee or lessees, as provided for in this Chapter of the Revised Statutes; in such case the area or areas leased cannot be surrendered without the consent of the Government, but must await the decision of the Commissioner of Mines as to forfeiture.

## Forfeiture.

122. Where it shall be represented to or come to the knowledge of the Commissioner of Mines that any mines or minerals claimed under a lease from the Crown, or under a lease granted pursuant to this Chapter, have been abandoned for the space of one year, have not been effectively and continuously worked, or have been worked only colorably, or to prevent a forfeiture under the terms of such lease, the Commissioner of Mines shall cause a notice, to the effect of the form of Schedule E, to be personally served upon the lessee, or some one of the lessees where more than one of them are included in the same lease, or his or their agent, or person principally employed on the premises, or shall cause such notice to be posted up upon the premises leased, where no person can be found upon whom to make service thereof, informing him of such charge, and appointing a time, to be not less than six months after the service or posting up of such notice, and also a place, for the investigation thereof. At the time and place appointed, the Commissioner of Mines shall proceed to investigate such case, and decide thereon, and shall thereupon give notice of his decision to the lessee or his agent, by causing such notice to be served or posted up, as in this section above directed; and if within such term of six months, the lessee or his assignee shall do and commence and prosecute effective mining operations, to the satisfaction of the Commissioner of Public Works and Mines, according to the true intent and meaning of the terms, covenants and stipulations in the lease contained, and of this section, or within the period of six months shall avail himself of the

provisions of subsection (i) of section 108 of this Chapter in respect to rentals, such mining areas so leased shall not be forfeited.

123. No mere colorable working shall prevent a forfeiture; and the Commissioner aforesaid shall have power to examine witnesses on oath, and to receive all other necessary testimony, in respect of the mining operations; and if the decision shall be that such operations are not effective, but merely colorable, the mine or mines shall be declared forfeited, and notice of the decision shall be given in accordance with the provisions in section 126.

and the lessee or assignee may appeal to the Supreme Court, or a Judge thereof at Chambers, against such decision; any party desiring to appeal from such decision, shall give notice in writing to the Commisssoner of his intention to appeal within twenty days after such decision being made known to the party dissatisfied therewith, but always within one year from the date of such decision; and shall make and file with such notice an affidavit, sworn to before a Commissioner of the Supreme Court, that he is dissatisfied with such judgment or decision, and that he verily believes the lease should not have been forfeited, and shall also set forth therein the grounds of his appeal, and shall, within ten days thereafter enter into a bond, with two sureties, in the penalty of six hundred dollars, to enter and prosecute his appeal according to the provisions of this Chapter, and pay all costs which may be adjudged against him by the court of appeal, and thereupon the Commissioner shall file such notice and affidavit, together with all papers and documents connected with such appeal, with the Prothonotary at Halifax, on or before the first day of such term.

125. Where notices are to be posted on the premises under this Chapter, or any of the sections thereof, and the areas in respect of which the notices are to be posted shall be covered with water, the notices may be posted on the land as near as conveniently may be to the areas so covered with water.

126. Whenever a lease of a mine other than of gold or gold and silver shall become forfeited, by the terms of the lease, the Governor-in-Council may direct such additional terms to those prescribed hereby on which such mine shall be re-let or re-granted by the Commissioner.

127. And whenever royalties are due from a mine so forfeited, the Governor-in-Council may make regulations for the payment of royalties then due by any applicant for a new lease or license.

aı

se

or

is

su

de

128. There shall be kept in the office of the Commissioner of Mines, maps of the different mining districts in the Province, on which shall be delineated as accurately as may be, all the areas under license or lease as mines other than gold or gold and silver mines; and also a book or books of registry, in which shall be registered all the licenses and leases of such areas, and such maps and book or books shall be open to the inspection of the public upon payment of a fee of twenty-five cents.

129. The provisions of the foregoing sections, from 91 to 132 both inclusive, shall apply only to mines other than gold and gold and silver mines,

## Miscellaneous.

such

com-

ceive

the

e or

in

F;

f at

hall

enty

but

vith

hat

ease

his

, in

the

by

ind

ith

ny

be

ect

or

n-

nt

or

130. No lease granted under the provisions of this Chapter shall be void against any subsequent purchaser, mortgagee for valuable consideration, or judgment creditor, by reason of such lease not having been previously registered in accordance with the provisions of the Chapter of the Revised Statutes, "Of the Registry of Deeds and Encumbrances Affecting Lands."

131. The Governor-in-Council may at any time, by proclamation, as in this Chapter provided, declare any district which shall contain an area or areas under license or lease, for the purpose of searching for or working mines and minerals other than gold or gold and silver, to be a gold district; and in such case the area or areas under such license or lease shall, notwithstanding such license or lease, become subject to all the provisions of this Chapter which relate specially to all gold districts, and gold and gold and silver mines, under such regulations as the Governor-in-Council shall make.

132. The Governor-in-Council is authorized to make rules and regulations relative to gold districts and gold or gold and silver mines, and mines other than gold or gold and silver mines, and licensing and leasing the same, and to the pumping, draining, ventilation, working, management, care, possession and disposal of the same, and to all other matters connected with the same; and to make such rules and regulations general or applicable only to particular districts or localities, as may be deemed best; and all such rules and regulations, when published in the *Royal Gazette*, shall have the force of law until annulled by the Governor-in-Council; provided such rules and regulations shall not be repugnant to the laws of the Province or provisions of this Chapter; and such rules and regulations may in like manner be altered, modified or cancelled, as circumstances shall require.

133. The forms to be used under this Chapter shall be substantially the same as those heretofore in use, subject, however, to such amendments and alterations as the Commissioner may from time to time make or direct.

134. Any lessee or licensee of mining areas lying beneath the waters of the sea may make or cause to be made tunnels from the adjacent land above high-water mark, under the waters to such mining areas, doing as little damage as possible to the owners or tenants and lessees of the minerals of the land in which such tunnels shall be made, and the intervening land covered with water, and the mines therein contained. The damages of such tunnelling shall be agreed for, determined, settled and paid, as directed in this Chapter from section 20 to section 27 inclusive, and also section 105.

135. If the lessee or licensee of such mining areas cannot agree with the owner or owners of the land, or the lessee or licensee of the mining areas through which it is necessary to drive such tunnels, the Commissioner of Public Works and Mines, subject to the approval of the Governor-in-Council, shall determine where such tunnels shall be made or commenced, the number of such tunnels, the size, width and depth thereof, the quantity of land to be taken and occupied for the same, and the course and direction which such tunnels are to take through the intervening land

covered with water and the mines therein contained; and he shall cause a plan thereof to be made and filed in the office of the Registrar of Deeds for the County where the land so taken for the commencement of the tunnels shall be situated.

- 136. Leases of mining areas shall be issued in duplicate; and such leases shall be registered in the office of the Commissioner of mines by the Commissioner or some person by him thereto authorized.
- 137. A certificate of such registry, with the day and year thereof, shall be endorsed on the duplicate delivered to the lessee.
- 138. All leases which have been passed prior to the passing of this Chapter that are not void or forfeited, shall be registered and certified as above if not already so registered.
- 139. In the case of a lease or a license where there are more than one lessee, declaration in duplicate may be made and signed under seal by all the lessees or their heirs and assigns, stating the proportion owned by each lessee. Such declaration shall be duly proved on oath before any Justice of the Peace or a Commissioner of Mines, and registered as hereinbefore mentioned.
- 140. All transfers of any interest in mining leases hereafter to be made shall be registered as aforesaid; and a certificate of such registry shall be endorsed on every such transfer, as in the case of mining leases; and such registry and certificate shall be conclusive evidence of the transfer of such mining interests.
- 141. The forms of declaration and transfer for the purposes of this Chapter shall be as in Schedules B and C, respectively.
- 142. Every company now or hereafter incorporated under any Act of this Legislature, or by any other competent authority, holding or working mines under this Chapter, shall file a copy of their charter or Act of incorporation and by-laws or regulations in the office of the Commissioner of Mines, before any such company shall commence work, together with a list of the officers of such company; and all changes of officers made shall also be certified to the office of the Commissioner of Mines; and until such certificate is filed no such new official need be recognized by the Commissioner of Mines as an official of any such company. Any corporation neglecting or refusing to comply with this section shall be liable to a penalty of not exceeding one hundred dollars, to be recovered in the name of the Commissioner as an ordinary debt.
- 143. A description of all mortgages, bills of sale, attachments, judgments, transfers and documents of title, of any kind relating to or in any way affecting the title of gold, or gold and silver, coal or other mines, shall be recorded according to Schedule D in the office of the Commissioner of Mines; and all licenses and a description of all mortgages, bills of sale, attachments, judgments, transfers and documents of title of any kind affecting such licenses, shall be registered in the book of application for mining rights in the office of the Commissioner in the same manner as such licenses and descriptions are now registered; provided that such mortgages, bills of sale, attachments, judgments, transfers or documents of title, shall proceed from or be charged against the parties who may appear upon the registry to be the

ar

pı

lessees or licensees of such gold and silver, coal or other mines, so to be transferred or to be encumbered; and any such mortgages, bill of sale, attachment, judgment, transfer or document of title shall be void as against any subsequent bona fide mortgage, bill of sale, attachment, judgment, transfer or document of title which shall be previously registered. A duplicate or true copy, certified by a notary under his seal, of every transfer, mortgage, or other conveyance, registered as above, shall be filed in the office of the Commissioner of Mines before a certificate of registry is given. The fee to be paid to the Commissioner for the registration of any document of title under this Chapter shall be fifty cents.

144. If the applicant for a mining lease shall not execute such lease and file it in the office of the Commissioner for execution and registry by the Commissioner within one year from the time of his application, the areas shall be considered vacant, and applications for a lease or license may be received.

145. The Commissioner shall have power to cause witnesses brought before him in all contested cases or matters which he has power to investigate and decide to be examined under oath, which oath the Commissioner is hereby empowered to administer, and the Commissioner shall have the power to compel the attendance before him of all witnesses in such cases or matters by subpœna under his hand and seal, and said witnesses upon being served with a copy of said subpœna, and paid the conduct money allowed to witnesses for travel and attendance in the Supreme Court, shall be subject to the same penalties for disobeying said subpoena as they are liable to for disobedience to subpœna in the Supreme Court. Application for proceedings in contempt under this section may be made to the Supreme Court or any judge thereof, who may treat failure to obey a subpœna duly issued by the Commissioner in the same manner as disobedience to a subpoena issued in the Supreme Court; and like powers are hereby conferred on Deputy Commissioners in all contested cases and matters before them which they have power to investigate and decide, and the Commissioner and Deputy Commissioners shall have power to take affidavits under oath and administer the oath in all such cases, and to administer oaths in all such cases where affidavits are required by this Chapter, except where such oath is required to be administered by a Commissioner of the Supreme Court. The Chief Commissioner or any Deputy Commissioner shall not receive any application for license or lease of any mines or mining areas the right to a license or lease of which is at the time of such application in dispute before the Commissioner or Deputy or any

shall have power to order the Commissioner of Mines to issue a warrant under his hand and seal of office directed to the Sheriff of the County where the mine in respect of which such royalties are due is situated, requiring such sheriff immediately on receipt thereof to levy on the goods and chattels used in working and operating such mine; and if within the space of twenty days next after such levy such royalties so due are not paid to said Sheriff to proceed to sell the same or so much of such goods and chattels as shall be sufficient to pay such royalties and his fees, first having publicly advertised the same for the space of not less than ten days before such sale

shall er or

ill be

plan

ounty

apter ready

essee, es or clarasioner

all be every shall

f this under -laws

apter

ner of ed by ration of not

nents,

ig the

ng to

ner as

and a book anner gages,

oceed be the and to make return of such warrant, and pay over the sum due for such royalties, to the Commissioner of Mines within thirty days from the issuing thereof. Upon the receipt of such order the Commissioner shall issue such warrant and deliver the same to such Sheriff, who shall immediately execute the same according to the exigencies thereof, and the Sheriff's fees on such execution shall be the same as for executing a writ of execution out of the Supreme Court in a civil suit.

- 147. Leases and licenses shall terminate on the recurrence of the day on which they bear date in the year of their termination, and after ten of the clock of the ference of the following day the areas may be leased or licensed anew; but nothing contained in this section shall prevent the renewal and extending of licenses and leases as hereinbefore provided.
- 148. If any lease, or any share or interest therein, becomes transmitted or transferred, in consequence of the death, bankruptcy or insolvency of any lessee, or in consequence of the marriage of any female lessee, or by any means other than a transfer according to the provisions of this Chapter, such transmission or transfer shall be authenticated by a declaration of the person to whom such lease or share or interest therein has been transmitted or transferred, stating the circumstances of such transmission or transfer, and describing the manner in which and the person to whom such property has been transmitted or transferred; and such declaration shall be made before the Commissioner, Deputy Commissioner of Public Works and Mines, or a justice of the peace.
- 149. If such transmission or transfer shall have taken place by virtue of the bankruptcy or insolvency of any lessee, such declaration shall be accompanied by such evidence that may for the time being be receivable in courts of justice as proof of the title of persons claiming under any bankruptcy or insolvency; and if such transmission has taken place by virtue of the marriage of a f male lessee, such declaration shall be accompanied by a copy of the register of such marriage, or other legal evidence of the celebration thereof, and shall declare the identity of such female lessee; and if such transmission shall have taken place by virtue of any testamentary instrument or by intestacy, then such declaration shall be accompanied by the probate of the will or the letters of administration, or any copy thereof that may be legal evidence, or would be received in courts of justice as proof of such transmission.
- 150. The Commissioner of Mines, upon receipt of such declaration, so accompanied as aforesaid, shall enter the name of the person entitled to the lease, or any share or interest therein under such transmission or transfer, in the books of registry, as so entitled thereto.
- 151. Any affidavit required by any section of this Chapter may be sworn before the Commissioner or Deputy Commissioner, or before a Commissioner of the Supreme Court, or a justice of the peace.
- 152. All applicants for leases or licenses under this Chapter shall furnish their address, which shall be registered with their leases and licenses, and may at any time be changed by written application of the lessee or licensee. All summons, notices or other documents, required to be served under this Act, shall be considered as served

if sent by registered letter to such address, or left at such address. In the case of a summons or notice or other document sent by registered letter, the date of such service shall be assumed to be the date at which such letter would have been received in the ordinary course of mail. Where there are more than one applicant for leases or licenses, such service upon any one of the lessees or licensees shall be deemed service upon all.

153. Chapter 7, Revised Statutes, firth series, "Of Mines and Minerals." and all Acts and parts of Acts in amendment thereof, are hereby repealed.

154. This Chapter may be legally known and cited as "The Mines and Minerals Act, 1892."

155. The Governor-in-Council may, at any time within one year from the passing of this Act, authorize the Commissioner of Public Works and Mines to accept the surrender of any lease of a coal mine, and may issue in lieu thereof a new lease on the same terms and conditions as such surrendered lease, except as respects the royalty to be paid to the Crown for the use of the Province. Such new lease may omit the provisions required by section 4 of chapter 4, of the Acts of 1885, and substitute for such provision the following or words to the like effect, that is to say: "That the royalty of ten cents per ton on all coal, as fixed by the 117th section of this Chapter, shall not be increased prior to the 25th day of August in the year of our Lord one thousand nine hundred and six; that the royalty shall not exceed twelve and one half cents per ton prior to the 25th day of August in the year of our Lord one thousand nine hundred and twenty-six, and that in the case of any renewal of a lease to which the holder may be entitled on the 25th day of August in the year of our Lord one thousand nine hundred and twenty-six, under the provisions of the law now existing, the Governor-in-Council shall fix a rate of royalty which shall be specified in such renewed lease, and shall not be increased prior to the twenty-sixth day of August in the year of our Lord one thousand nine hundred and forty-six."

156. Notwithstanding anything contained in the 117th, 118th or 120th section, or in any other part of this chapter, whenever it shall appear to the satisfaction of the Governor-inCouncil that any company or person working or proposing to work any coal mine or mines, is willing to pay to the Province a greater royalty per ton than that fixed by the said 117th section, or is prepared to prosecute coal mining operations on such an extensive scale as would, without a higher rate of royalty, largely increase Provincial revenue derivable from royalties, the Governor-in-Council may authorize the Commissioner of Public Works and Mines to accept the surrender of any \*coal lease or leases held by such company or person under the law now existing, or any lease or leases that may be issued under the provisions of the 155th section of this Chapter, and may issue in lieu thereof a new lease or leases, containing such terms and conditions as may be deemed expedient as respects the area of any such lease, the period for which the lease shall run, the rate of royalty to be imposed during the whole or any part of such period, and the taxation that may be levied on the property of such company or person; provided, however, that in no case shall any such new lease fix the rate of royalty lower than that fixed by the 117th section of this Chapter.

## An Act Respecting the Royalties on Coal.

(Passed the 30th day of April, A.D. 1892.)

Whereas, by section 117 of an Act of the present session, entitled "an Act to amend and consolidate the Acts relating to Mines and Minerals," it is provided that the royalty on coal payable to the province shall be ten cents per ton; and wherea, it is expedient to fix the date at which such royalty shall take effect, and to make certain provisions respecting the payment of royalties during the present year.

Be it therefore enacted by the Governor, Council and Assembly, as follows:

- 1. The royalty of ten cents per ton on coal, as fixed by the said section, shall be held to have taken effect on the twenty-third day of February, 1892.
- 2. The owner, agent or manager of any coal mine in making his quarterly return to the Commissioner of Public Works and Mines as provided by law, may attach to such return an affidavit in the following form, which may be sworn to before the Commissioner of Public Works and Mines, or his Deputy, or any Judge of the Supreme or County Court:

- 3. Upon the receipt of a return and affidavit in proper form as provided by the foregoing section, the Commissioner of Public Works and Mines shall not impose upon the coal mentioned in the said affidavit the royalty of ten cents per ton, but shall receive payment of royalty on such coal at the rate established by law prior to to the passing of this Act.
- 4. Whereas, it has been represented that certain coal companies which had not accurately entered into written contracts for the sale of coal prior to the twenty-third day of February, 1892, had made certain bona fide offers of their coal to certain railway companies, which offers were outstanding on the twenty-third day of February, and which was subsequently accepted by such railway companies, it is hereby enacted that the Commissioner of Public Works and Mines may enquire into any such case that may be brought to his notice, and if satisfied by affidavit, which may be sworn to before him or the Deputy Commissioner, that such representations are correct, and that the sales were bona fide made by reason of such offers, he may receive payment of the royalty on such coal at the rate existing before the passing of this Act,

## AN ACT

RELATING TO

# MINES AND MINERALS

IN

NEW BRUNSWICK.

Passed 16th April, 1891. Amended 7th April, 1892.

## INDEX TO CONTENTS.

Sec.

- I Short Title.
- 2 Interpretation of words.
- 3 Aliens may enjoy the benefit of.
- 4 Mining rights on granted lands.
- 5 Certain coal deposits excepted on granted lands.
- 6 Administration of this Act to devolve on Department of Crown Lands.
- 7 Officers of Department not to be interested in any Mine.
- 8 Governor in Council may proclaim Gold Districts.
- 9 Areas of Class No. 1 in Quartz Mines.
- 10 Areas, how laid out and measured.
- II Alluvial Mines.
- 12 Record of application for areas.
- 13 Plans of Gold Districts to be kept.
- 14 Application for areas to be made to Surveyor-General.
- 15 Application, how made.
- 16 Mining leases, how executed; form of.
- 17 Assessment of damages in case of dispute between land owner and Mining lessee, &c.
- 18 Notice of arbitration, how served.
- 19 Mode of assessing damage by arbitrators.
- 20 Proceedings in case of unknown or disputed ownership of lands.
- 21 Party paying money under award not further liable.
- 22 Disputed and unknown titles settled by a Judge of the Supreme Court.
- 23 Lessee or Licensee not implicated.
- 24 When amount of award is certain it shall not be set aside.
- 25 Amount of award to be paid by lessee before entering on lands included in lease.
- 26 Lessee liable for subsequent damages and how ascertained in case of dispute.

Sec

- 27 Terms and surrender of lease.
- 28 Leases, how forfeited.
- 29 How lessees shall use demised lands.
- 30 Governor in Council to prescribe amount of labor on mining areas.
- 31 Forfeited mine vested in Crown.
- 32 Person occupying and staking off areas, &c., entitled to lease in preference to any other applicant.
- 33 Prospecting licenses.
- 34 Shape and size of prospecting areas.
- 35 Duration of license.
- 36 Applications for prospecting licenses.
- 37 Bond to be given by applicant.
- 38 Damage against licensee, how assessed.
- 39 Renewal of license.
- 40 Licensee may select areas for lease.
- 41 Licensee not to enter upon buildings, gardens, &c.; exceptions.
- 42 Royalty.
- 43 Surveyor-General may issue a license to run or use a "licensed mill."
- 44 Bond to be given by mill owner.
- 45 Licensed mill owners to keep books of account.
- 46 Mill owner to pay Royalty.
- 47 Mill owner not paying Royalty liable to action.
- 48 Mill owner to make monthly returns under oath.
- 49 Penalty for unlicensed milling.
- 50 Books when falsely kept; license may be revoked.
- 51 When licensed mill owner is not the owner, license may be revoked.
- 52 Surveyor-General may in his judgment revoke mill licenses in certain cases.
- 53 Commision to licensed mill owner.
- 54 Mill license, how surrendered.
- 55 Effect of a surrender.

#### Sec

56 Construction of mill owner's bond.

## Requirements of Lessees and Licensees.

- 57 Lessees of mines to make quarterly returns.
- 58 Lessee liable for Royalty.
- 59 Royalty repaid to owner of free Mines.
- 60 Lessee not paying Royalty liable to action.
- 61 Action may be brought in name of Surveyor General, as for private debt.
- 62 Lessee to receive notice of intended forfeiture and lease, &c.
- 63 Proceedings antecedent to forfeiture, judgment and form of.
- 64 Appeal, how made.
- 65 Decision of Judge.
- 66 Judge may refer questions of fact to a jury
- 67 Final judgment, effect of.
- 68 Surveyor-General may forfeit leases not worked or colorably worked for five years; notice to be given.
- 69 Application for forfeited areas, when received.
- 70 Sale of forfeited areas.

## Unlawful Entry and Working.

- 71 Judgment of forfeiture, how enforced.
- 72 Penalty for unauthorized mining.
- 73 Each day a distinct offence.
- 74 Mode of prosecuting for such mining.
- 75 Appeal.
- 76 Gold unlawfully mined to be personal property of the owner of mine.
- 77 Nothing herein to effect existing remedies on part of Crown.
- 78 Appeal from Surveyor-General's decision as to application for license.
- 79 Manner and condition of appeal.
- 80 Provisions of Sections 9 to 79 to apply only to Gold and Silver Mines.
  - Of Mines other than Gold Mines. Licenses to Search and Work.
- 81 License to search, how granted.

#### Sec.

- 82 Fee. Area of license.
- 83 Survey and description of lands &c.
- 84 Costs of Survey, &c., to be paid by Licensee, who shall report to Surveyor-General.
- 85 License, how renewed.
- 86 Applications for second rights.
- 87 Damages, how ascertained.
- 88 Application for license to work area.
- 89 Survey to be at cost of Licensee.
- 90 Certain provisions as to private lands and forfeited areas applicable as in case of Gold Mines.
- 91 Granting license to work.
- 92 Term of license, &c.
- 93 License to work in first instance, how granted.
- 94 Lease, how grantable to holder of license to work.

#### Leases.

- 95 Certain conditions to be complied with before issue of lease.
- 96 To be executed in same manner as Gold leases; renewals, terms of, &c.
- 97 When and how larger area may be granted 98 Leases of Copper and Lead Mines,

#### Corner Posts.

how construed.

99 Placing of corner posts or monuments by lessee.

## Quarterly Returns.

- 100 When and how made, and how verified.
- 101 Royalties, &c.

## Renewals.

102 Coal leases, how renewable; limitation, &c.

## Surrender.

103 Surrender to be by notice in writing.

Sec.

## Forfeiture.

- 104 Proceedings in case mine is not worked.
- 105 Evidence as to mining operations, and decision as to forfeiture.
- 106 Form of decision; manner and conditions of appeal.
- 107 Notices, how posted when areas under water.
- 108 Forfeited mines may be re-let on conditions determined by Surveyor General.
- 109 Mining maps and register to be kept in Surveyor-General's Office.
- 110 Sections 81 to 109, to what Mines applicable.

#### Miscellaneous.

- III Surveyor-General may lease Crown Lands in mining districts, &c., reserving rights of mining leases under certain conditions, &c.
- 112 No mining lease void because not recorded in Registry of Deeds.
- 113 Governor in Council may proclaim
  Gold Districts.
- 114 Governor in Council may make mining regulations not inconsistent with law.
- Governor in Council.
- 116 Lessee of submarine areas may tunnel from adjacent lands.
- 117 Damages, how assessed.
- II8 In case of disagreement, Surveyor-General to determine location, size, &c., of tunnels.
- 119 Mining areas in duplicate and registered in Crown Land Office.
- 120 Certificate of Registry.

Sec.

- 121 Declaration of interest in case of several lessees; proof and registration thereof.
- 122 Transfers of interest in Mines to be registered and certified.
- 123 Forms of declaration.
- 124 Incorporated Company to file copy of Charter, &c.
- 125 Description of mortgages, &c., to be registered in Crown Land Office.
- 126 Duplicate or certified copy to be filed.
- 127 Areas deemed vacant if lease not executed and filed within a year.
- swear witnesses. No application to be received for mining rights in dispute.
- 129 Royalties, how collected when unpaid.
- 130 When leases shall terminate. New leases grantable next day.
- 131 Change of ownership of leases in certain cases to be authenticated by declaration.
- 132 Evidence to accompany such declaration.
- 133 Surveyor-General to register name of new owner.
- 134 In case of absence or vacancy in Office of Surveyor-General, Governor in Council to appoint any other head of Department to act.
- 135 In emergency cases Deputy Surveyor-General may act.
- 136 Provisions of Act to apply to all mining leases, and lessees, &c.
- 137 When Warden of Municipality is interested, who shall act.
- 138 When owner of granted lands has purchased mining rights, he shall have notice of any other application, &c.
- 139 Acts repealed. (Schedule.)

# An Act Relating to Mines and Minerals in New Brunswick.

- 1. This Act may be cited as the "General Mining Act."
- 2. Where the following words occur in this Act, and in Orders in Council or Regulations under the Act, they shall be construed in the manner hereinafter mentioned, unless a contrary intention appears:—
- (1) The word "Mine" shall mean any locality in which any vein, stratum or natural bed of coal or metalliferous ore or rock exists, or shall or may be worked;
- (2) The verb "To Mine" and participle "Mining" shall mean and include any mode or method of working whatsoever, whereby the soil or earth or any rock, stone or quartz may be disturbed, removed, carried, carried, washed, sifted, smelted, refined, crushed, or otherwise dealt with for the purpose of obtaining any metal or metals therefrom whether the same may have been previously disturbed or not;
- (3) "Mining Division" shall mean and include any tract of country declared to be a mining division within this Act;
- (4) "Gold bearing quartz" shall be held to mean all auriferous rock in situ;
- (5) "Alluvial Mine" shall be held to mean gold-bearing earth or rock elsewhere than in situ;
- (6) "Party Wall" shall mean a bank of earth or rock left between two excavations;
- (7) "Lessee" shall include and mean sub-lessee, or any person deriving title to a mine through a lessee of the Crown.
- (8) "Licensed Mills" shall signify mills and machinery licensed;
- (9) Mill Owners," a person or persons to whom such licenses shall be granted;
- (10) "Licensee" is held to mean any person holding a license under this Act;
- (11) "Prospecting License" shall signify license to search for mines of gold, or gold and silver;
- (12) "License to search" shall mean a license to prospect or search for mines other than gold, or gold and silver.
- 3. Aliens as well as British subjects may enjoy the benefit of this Act by complying with its provisions and submitting thereto.
- 4. It is hereby declared to be the law that in all grants in which mines and minerals have been excepted and reserved to the Crown, such mining rights are property separate from the soil covering such mines and minerals, and constitute

- a property under the soil which is public property independent from that of the soil which is above it.
- 5. All veins or deposits of coal, on granted lands, known as surface veins, and not exceeding two feet in thickness, are excepted from the operations of this Act. They may be mined and worked, and said coal removed, shipped and disposed of without the payment of any Royalty whatever.
- 6. The administration of this Act shall devolve upon and be attached to the Department of Crown Lands, and the Surveyor General will be charged with the duty of carrying out and enforcing the provisions hereof.
- 7. Neither the Surveyor General, Deputy Surveyor General, nor any officer appointed under the authority of this Act, shall be directly or indirectly interested in any mine or mining operations, or in the proceeds or profits thereof, nor shall any of them act as agent or attorney of any person interested therein, under a penalty of one thousand dollars for each offence, to be recovered in the Supreme Court.

## OF GOLD, AND GOLD AND SILVER MINES.

The Governor in Council on being satisfied of the discovery of gold, or gold and silver in any locality, may by proclamation in the Royal Gazette, declare such locality to be a gold district, and assign limits and boundaries to such district, and from time to time enlarge, contract or otherwise alter such limits.

- 9. Quartz mines shall, so far as local peculiarities or other circumstances may permit, be laid off in areas of one hundred and fifty feet lengthwise of the general course of the strata, so far as can be determined at the time of making the first survey authorized by the Surveyor General, and two hundred and fifty feet across, which shall hereafter be known and described as Class Number One.
- 10. Areas shall be laid out as far as possible uniformly and in quadrilateral and rectangular shapes. Measurements of areas shall be horizontal, and each area shall be bounded by land vertical with the horizon.
- II. Alluvial mines shall be laid out, as far as local peculiarities will allow, as directed in the case of quartz mines. The course of the respective boundary lines of such mines to be decided by the Surveyor General or of icer appointed by him, and advance payment or rents and royalties shall be the same as those of quartz mines.
- 12. There shall be kept at the Department of Crown Lands a book of record for proclaimed gold districts and for unproclaimed districts or places in which applications for leases of areas are made, and another for prospecting licenses, wherein shall be entered all applications for areas, with the precise times of their being made, showing the descriptions of the areas applied for, the amounts paid, and the names of the applicants in full, the names of the licensed mill owners, and the amounts of royalty received from them, and from others. Such book of record shall be open at all reasonable times to the inspection of all persons desiring to see the same.

- 13. The Surveyor General shall cause to be prepared, and shall keep in his department, plans of all gold districts with the areas entered thereon, and on which all areas applied for shall be distinctly designated by numbers.
- 14. All applications for leases of areas shall be made to the Surveyor General but no application shall be received for areas already applied for, or under license or lease.
- 15. Every application shall be in writing, defining the area or areas applied for, and shall be accompanied by a payment of two dollars for each and every of such areas, which shall be considered to be the annual payment in advance for the first year that the lease is outstanding, and the Surveyor General receiving such application shall endorse thereon the precise time of such receipt.
  - (1) Whenever any area shall have been leased as herein provided, the owner thereof shall on or before the expiration of the first year that the lease is outstanding, pay in advance to the Surveyor General the sum of fifty cents for each and every such area or portion thereof contained in his lease, and shall thereafter continue to make the same payments annually in advance, and in the same manner for the remaining years for which the lease shall continue. Upon failure in the payment of such sum in advance, the lease will become, and is hereby declared to be forfeited at the expiration of the then current twelve months in which default was made, the first payment in advance being considered the annual payment for the first twelve months; and applications for licenses or leases in respect of the areas hereby declared forfeited, may be made at the Office of the Department on the day after such twelve months shall expire.
- 16. Every lease granted under this Act shall be executed on the part of the Crown by the Surveyor General under his hand and seal, and on the part of the lessee under his hand and seal, or that of his duly authorized attorney or agent, and when such lease is executed by such attorney or agent, the instrument conferring such power shall be filed in the Office of the Department before such execution takes place, and such lease shall be in the form in the Schedule (A) hereto annexed, and such lessee, his executors, administrators or assigns, where such lease is granted on private lands, shall, before making entry on such lands, obtain from the owner thereof permission to enter, either by agreement with such owner or otherwise in accordance with the provisions of this Act.
- 17. When the holder of a lease of areas on private lands cannot make an agreement with the owner thereof, and with the tenant where a tenant is occupping, for leave to enter and for easements and for any damage which may be done such lands, and for other purposes mentioned in the 19th Section of this Act, it shall be lawful for such holder to give notice to the owner and tenant to appoint an arbitrator to act with another arbitrator named by the lessee of areas in order to award the amount of damages to which the owner and tenant shall be entitled by reason of the opening and working of a Mine in such lands, and the doing of the acts or things authorized and contemplated by this Act, and if any lessee shall enter and work upon land leased

before he may have agreed with the owner and tenant of the land, or have proceeded to have his damages appraised in accordance with this Act, the owner and tenant may complain to a Judge in the Supreme Court, who shall, in a summary way, investigate the complaint, and if the same is substantiated, shall declare the lease forfeited.

18. The notice mentioned in the last preceding Section shall, when practicable, be personally served on such owner, or his agent and tenant, of such lands (if any), but if after reasonable efforts have been made to effect such personal service such service cannot be effected, then such notice may be served by leaving it at the last known place of abode of the owner, or his agent and tenant. If the owner resides in the County in which the land is situate, such notice shall be served ten days before the expiration of the time limited therein; if out of the County and within the Province, twenty days, and if out of the Province thirty days before such expiration. If the owner and tenant both refuse, omit or decline to appoint an arbitrator, or when for any other reason no arbitrator is appointed by the owner or tenant in the time limited therefor in the notice, the Warden of the Municipality wherein the lands lie shall, on being satisfied by affidavit that such notice has come to the knowledge of such owner, agent or tenant, or that such owner or agent or tenant wilfully evades service of such notice, or cannot be found, and that reasonable efforts have been made to effect such service, and that notice was left at the last known place of abode of such owner or agent or tenant, appoint an arbitrator on his behalf. One arbitrator only shall be appointed by the owner and tenant, and if they do not agree in the choice of an arbitrator, the one chosen by the owner shall be entitled to act.

19. All arbitrators appointed under the authority of this Act shall be sworn before a Justice of the Peace to the faithful discharge of the duties assigned them, and they shall forthwith proceed to estimate the reasonable damages which the owners and tenants of such lands according to their several interests therein shall respectively sustain by reason of the opening of necessary shafts and other excavations, the construction of roads and drains, the erection of necessary works and buildings thereon, and of the occupation of so much thereof (how much to be determined by an officer appointed by the Surveyor General in the event of any dispute arising in respect thereof) as the lessee may require for all purposes connected with the opening and working of the mine to the most advantage thereof, including therein all such spaces as may be necessary from time to time for dumping ground or grounds, for depositing the mineral mined as well as the refuse, rubbish, waste and other material mined or excavated by such lessee. In estimating such damages the arbitrators shall determine the value of the land irrespective of any enhancement thereof from the existence of minerals therein. In case such arbitrators cannot agree, they may select a third arbitrator, and when the two arbitrators cannot agree upon a ti ird arbitrator, the Warden of the Municipality in which the lands lie shall select such third arbitrator. The award of any two arbitrators made in writing shall be final.

20. When the owner of such lands shall be unknown or uncertain the lessee shall by advertisement published in the Royal Gazette and in a newspaper (if any) published in the County where the lands lie, for at least thirty days, and in which advertisement the lands shall be particularly described, call upon all persons having a

right to such damages to appear before the Warden of the Municipality in which such lands lie, on or before a certain day therein named, to be not less than thirty days after the publication of such advertisement, to appoint an arbitrator, and if an arbitrator is not so appointed on or before such day, the Warden and lessee shall each appoint an arbitrator, and all further proceedings shall be in accordance with the provisions of this Act, and the Warden shall receive all moneys awarded in such case, and pay the same over to the Treasurer of the Municipality; and when the right to ownership of the land shall be in dispute the payment for damages awarded shall in like manner be made by them to the Warden, who shall pay the same to the Treasurer of the Municipality.

- 21. Payment of such damages by the party liable therefor to the person designated by the award as entitled thereto, or if the award shall not designate the persons entitled, to such persons as in the absence of any dispute shall be ostensibly entitled thereto, shall exonerate the party making payment, but any person subsequently claiming to have been entitled to the damages so paid, may prosecute his claim by action for money had and received against persons to whom payment shall have been made. In case the award shall not designate to whom the money is to be paid, or in case the party designated shall decline to receive it, the party liable to the payment of the amount so ordered may exonerate himself from all further liability by paying the money so ordered to the Clerk of the Pleas of the Supreme Court. The Clerk of the Pleas, upon receipt thereof, shall deposit the same, less a commission of two and a half per cent. thereon, at interest in the Government Savings Bank or in a Chartered Bank. Such Clerk of the Pleas shall not be entitled, under any circumstances, to make any charge beyond the said commission.
- 22. In case of dispute or unknown title, a Judge of the Supreme Court, on application of claimant, may order the damages paid to the Treasurer of the Municipality or Clerk of the Pleas to be paid to the persons who shall establish their right thereto to the satisfaction of such Judge, but no order shall be made until sufficient notice has been given in the judgment of the Judge to protect the rights of all persons who may be, or who may claim to be interested.
- 23. The lessee or licensee shall not be implicated, nor shall he be made a party in any contestation between the parties, respecting such right to such damages.
- 24. In no case in which he award shall find the amount of damages with sufficient certainty, shall such award be set aside because persons entitled to damages are not designated by name, or otherwise insufficiently designated, or by reason of error or irregularity as to the persons entitled, or on account of any matter of form, but the Supreme Court, or any Judge thereof, may rectify any error or informality, and may adopt such proceedings as may be demed advisable for determining to whom the damages may be paid, or for otherwise carrying into effect the provisions and intent of this Act.
- 25. The payment of all damages awarded in accordance with the preceding Sections shall be made by the lessee or licensee before entry on the lands included in his lease or license, in the manner hereinbefore provided.

26. All persons obtaining licenses and leases under this Act, and those deriving title under them, shall be answerable for all damages that may ensue from the falling in of lands, or for other injury which may have been sustained by the owners or tenants of such lands for which damages have not been awarded, by reason of the work of the parties obtaining licenses or leases or those under them or deriving title from or through them. Where an agreement cannot be made with the owner and tenant (if any) of the lands for any such subsequent damages, the holder of the lease may proceed to have them referred to arbitration in the manner hereinbefore provided for, and relating to the assessment of damages before entry.

27. All leases shall be for the term of twenty years, but the holder of any such lease may at any time surrender the same by notice in writing, signed by him and filed, together with his counterpart of the lease, in the Office of the Surveyor General. In case the counterpart of the lease has been lost or cannot be obtained, an affidavit to that effect made by the lessee shall be received in place of such counterpart, but nothing herein contained shall be construed to discharge him from liability in respect of any covenants in the lease or in respect of any act, matter or thing for which at the time of such surrender he was liable under the terms of such lease.

28. Such leases may be forfeited on failure to pay the stipulated Royalties other than those arising from gold or gold and silver bearing material, crushed or otherwise, treated at the licensed mill, or to keep employed annually on the demised premises the number of days' labor hereinafter specified, or to comply with any other of the provisions and stipulations in the leases contained.

29. The holder of any such mining lease shall not use any part of the lands so demised for any other purpose whatsoever, except such as shall be necessary for making roads, opening drains, erecting necessary works, buildings and all other purposes connected with the opening and working of such mines to the most advantage; and all necessary ways and water courses, whether expressly reserved in such leases or not, shall be considered as reserved to the Crown, and in respect to the making, alteration and use thereof, shall be subject to such Orders and Regulations as the Governor in Council may from time to time consider expedient; and all licensees and lessees and other persons employed about the mines on such demised premises shall use the lands in such manner as will be least injurious to the owners and occupants of such lands, or any other lands lying contiguous thereto.

30. The Governor in Council may, by Order and Regulation, prescribe the number of days' labor which any lessee shall be required to perform in respect of the areas which may be included in his lease, and may fix and determine the conditions of such labor and the evidence, whether by affidavit or otherwise, the lessee shall be required to furnish of the compliance on his part with such conditions, and may determine and prescribe the circumstances under which compliance with these conditions may be dispensed with.

31. When from any cause whatever, a leased mine shall become forfeited to the Crown, under the proceedings herein provided, all the right, title and interest which the holder of such forfeited lease had therein previous to such forfeiture shall become

thereby vested in the Crown, and the lessee of any mine, may, during his lawful occupancy thereof, take down and remove any house, buildings, machines, or other erections built or placed by him thereon, notwithstanding that the same may be considered in law as attached to the freehold.

32. Any person occupying and staking off any areas, or taking possession of by staking off any areas from the lands not lying within any proclaimed gold district, not exceeding one hundred acres of Class No. 1, shall be entitled to a license of lease, as the case may be, in preference to any other applicant; every such person shall be entitled to one week, and thereafter to twenty-four hours' time for every fifteen miles distance of the mine so staked off from the office of the Surveyor-General at Fredericton, for making his application.

33. The Surveyor General may issue licenses to search for gold and silver, to be called prospecting licenses, which shall be subject to the Rules prescribed by this Act, or by the Governor in Council under the authority of this Act.

34. Any such license may include an area not exceeding 100 acres of Class No. 1, in extent, so as the same shall be laid off in quadrilateral and rectangular figures, and shall not in length exceed double the breadth thereof.

35. Such license shall be in force for any period not exceeding twelve months from the date of application therefor, in the discretion of the Surveyor General.

36. All applications for prospecting shall accurately define by metes and bounds the lands applied for, and shall be accompanied by a payment at the rate of fifty cents per area for every area up to ten areas in extent, and of twenty-five cents for every area in addition to that extent.

37. Before such license shall be issued the applicant shall enter into a bond with two sureties to the satisfaction of the Surveyor General to recompense the proprietor of the soil, in the event of entry being made on private lands, for damages done to his lands, to make the returns at the expiration of the license, and of the renewal, and to pay the royalties hereinafter required.

38. If the proprietor of private lands so entered upon shall seek damages, he shall, before the end of three months after the expiration of the license, make his claim in writing against the holder of such license, declaring the particulars and amount of claim, and if the claim is not adjusted by agreement between the parties within one month after notice thereof, as aforesaid, it may be settled by arbitration in accordance with the provisions of Section 17 and subsequent Sections of this Act, but in such case either of the parties may give the required notice to appoint an arbitrator, and the Warden of a Municipality may appoint an arbitrator on behalf of either of such parties neglecting or refusing to make such appointment.

39 The holder of a prospecting license, who shall have fulfilled all the terms and conditions thereof, shall be entitled to a renewal thereof for a second period of not exceeding twelve months, upon like terms and conditions, except that the price of the same space shall only be half that paid on the previous application,

- 40. Within the period for which license or renewed license is granted the party holding the same shall be entitled to select any area or areas comprised therein, of size and form described in this Act, and shall be entitled to a lease of areas selected, upon the terms imposed herein.
- 41. No lease nor any prospecting license or license to search shall authorise entry upon any buildings or the curtilage appertaining to any house, store, barn or building, or upon any garden, orchard, or ground reserved for ornament or under cultivation for growing crops, or enclosed, except with the consent of the occupier or by license of the Governor in Council authorizing such entry to be granted on special application setting forth the circumstances under which the same is applied for, and on such terms as the case may require.
- 42. On all leases of gold and gold and silver mines, or prospecting licenses to search for gold or silver, there shall be reserved a royalty of two and one-half per cent. upon the gross amount of gold and silver mined.
- 43. The Surveyor General may issue a license to any person or persons (to be called "licensed mill owners") to run or use any mill or machinery (to be called a "licensed mill"), for the purpose of the reduction or concentration of quartz or other gold or silver bearing material, or the obtaining of the gold and silver therefrom by crushing, stamping, amalgamating, or otherwise, and to retain out of such gold and silver a sufficient amount to pay the royalties prescribed by this Act, and no person or persons shall run or use such mill or machinery without such license therefor first had and obtained, except in the case of mills or machinery worked by hand.
- 44. Before any such license shall be granted, the party applying therefor shall enter into a bond to Her Majesty in the penalty of two thousand dollars, to comply with the requirements of this Act in respect of licensed mill owners.
- 45. Every licensed mill owner shall keep on the demised premises a book or books of account, to be supplied by the Surveyor General, which shall at all times be open to the inspection and examination of the Surveyor General or deputy, or any other person thereto authorised by the Surveyor General, in which book or books shall be entered a clear and distinct statement of all quartz or other material reduced, concentrated, crushed, stamped or amalgamated at such licensed mill, and the following particulars in respect of the same:—
  - The name of the owner or owners of each distinct parcel or lot of quartz or other material crushed.
- II. The weight of each such parcel or lot.
- III. The date of the crushing the same.
- IV. The actual yield in weight of gold, or gold and silver, from each parcel or lot.
- V. The royalty thereon, calculated at two and one-half per cent.
- VI. The number of the lease of the mine or area (so far as the same is known or can be ascertained), from which each such parcel or lot was raised.

And if he fail to keep such book or books of account, his license may be revoked.

- 46. Each licensed mill owner shall pay, or cause to be paid, in money, in weekly or other payments, as the Surveyor General shall order, to the Surveyor General or his deputy, a royalty of two and one-half per cent. on the gross amount of gold obtained by amalgamation or otherwise in the mill of such licensed mill owner, at the rate of nineteen dollars an ounce troy for smelted gold, and eighteen dollars an ounce troy for unsmelted gold, and of two and one-half per cent. on the silver at the rate of one dollar per ounce troy.
- 47. In case any licensed mill owner shall fail to pay such royalty in the mode or at the times prescribed by or in accordance with this Act, he shall be liable to an action at the suit of the Surveyor General for money had and received to the use of such Surveyor General, and such action may be brought according to the amount of the claim, in the same Court which would have jurisdiction in case the amount claimed were an ordinary private debt, and his license may be revoked.
- 48. Every licensed mill owner shall file in the Office of the Surveyor General on or before the tenth day of each month, a return, being a copy of the entries in such book or books of account, for the last preceding month as prescribed by the 45th Section, which return shall be verified by the affidavit of the person principally employed in keeping such account; and on failure to make such return, or to verify the same as aforesaid, the license of any mill owner may be revoked.
- 49. Any owner or part owner of any mill or machinery for the crushing or reduction of quartz, or for the obtaining of gold or gold and silver therefrom (other than mills or machinery worked by hand), which shall be engaged, used or employed for the crushing or reduction of quartz or other gold or gold and silver bearing material, or the obtaining of gold or gold and silver therefrom, without a license therefor first had and obtained, as prescribed by this Act; and any person engaged as agent, servant, workman, clerk or otherwise in any such mill, shall forfeit and pay the sum of four hundred dollars for each such offence; and for every day in which such offence shall be committed, the same shall be considered a new offence.
- 50. When the account books prescribed by this Act, or any of the account hereby required shall be fraudulently or falsely kept, or the affidavits hereby prescribed or any of them, shall be false or fraudulent, the license to the mill in respect of which the offence has been committed may be revoked and the "licensed mill owner" shall be liable for each offence to a penalty of not more than two thousand dollars, to be recovered in the Supreme Court in the name of the Surveyor General.
- 51. In case a "licensed mill owner" is not the owner of the mill or machinery so licensed, the owner thereof may apply to the Surveyor General to have said license revoked, and upon proof having first been given that the "licensed mill owner" has received reasonable notice that such application would be made, with the date thereof, and that the applicant is the legal owner of said mill and machinery, said license may be revoked.
- 52. The Surveyor General shall have authority to enquire into any alleged violation of the Sections whereby such mill license may be revoked, and if in his judgment such violation has been committed, he may revoke the same, but his judg-

ment shall be subject on appeal to a revision of a Judge of the Supreme Court at Chambers, who shall make such Order in respect to the same as shall be agreeable to law and justice, and if he think fit, may order any question of fact to be tried by a jury.

- 53. Every licensed mill owner who shall, in all respects, have complied with this Act, shall be entitled to receive from the Surveyor General at the end or expiration of every three months from the date of his license, a sum equal to five per cent, upon the amount paid over by him as royalty during such period; but no such percentage shall be paid in the case of free leases.
- 54. A licensed mill owner may at any time surrender his license by delivering the same into the Office of the Surveyor General with a written surrender endorsed thereon; but no such surrender shall take effect till after the lapse of ten days from the filing at the Office of the Surveyor General of a notice in writing of the intention of such mill owner to surrender the same.
- 55. Upon such surrender taking effect as aforesaid, such mill shall cease to be a "licensed mill" until again licensed under the provisions of this Act.
- 56. The licensed mill owner so surrendering his license, and his sureties, shall remain liable under their bond for all obligations accruing thereunder up to the time when the surrender takes effect as aforesaid, but shall not be liable for obligations accruing thereafter.

## Requirements of Lessees and Licensees

- 57. Lessees of mines shall be bound to make to the Crown Land Office within ten days after the first days of January, April, July and October in each year, true and correct returns to the best of their knowledge and belief, on forms to be supplied by the department, in which shall be comprised the following particulars:—
  - The number of days' labor performed on the demised premises during the preceding quarter;
- II. The number of tons of quartz or other gold or gold and silver bearing material raised from the demised premises during the preceding quarter;
- III. The person or persons to whom the same has been sold or disposed of, and the different lots or parcels in which the same has been sold or disposed of, with the dates;
- IV. The weight of all quartz or other gold or gold and silver bearing material, sent by him during the quarter to any licensed mill, and the name and description of the mill to which the same has been sent; and when the same has been sent; and kept in distinct parcels, the weight of each separate parcel;
- V. The yield of each separate parcel or lot, as returned and allotted by the mill owner, with the date of allotment;
- VI. The total quantity of gold or silver obtained from the mine in any manner during the quarter, distinguishing that resulting from the quartz or other gold or gold and silver bearing material crushed at licensed mills from the gold or gold and silver otherwise obtained.

And such returns shall be verified on oath.

- 58. The lessee and licensee of each mine shall be liable for royalty upon all gold or gold and silver obtained from his mine in any other way than from quartz or other gold or gold and silver bearing material crushed by licensed mills; but he shall be exempt from any claim in respect of gold or gold and silver obtained from quartz or other gold or gold and silver bearing material so crushed, the liability of the mill owner for such royalty being substituted for that of the lessee.
- 59. When any parcel of quartz or other gold or gold and silver bearing material from a free mine shall have been crushed at a licensed mill, the owner of the quartz or other gold or gold and silver bearing material, on proof of the facts to the satisfaction of the Surveyor General, shall be entitled to receive from the Surveyor General the amount deducted by the licensed mill owner and paid as royalty under the provisions of this Act.
- 60. In case any holder of a lease granted under this Act shall fail to make payment of any royalty accruing under the terms of Section 58 within ten days after the time prescribed by this Act for making his return to the Surveyor General, he shall be liable to an action at the suit of the Surveyor General, as for money had and received to his use for the value of the royalty so accruing.
- 61. Such action may be brought, according to the amount claimed, before the same Court which would have jurisdiction in case the amount claimed were an ordinary private debt; and on a change in the Office of the Surveyor General, actions prosecuted by him shall be continued and prosecuted by his successor in such manner as the Court shall direct, and the Surveyor General may prosecute in his own name as for money had and received to his use, although the same shall have become due to a previous Surveyor General.
- 62. In any case of liability to forfeiture of any gold, or gold and silver mining leases, for non-complance by the lessee with the terms, stipulations and conditions therein contained, or by this Act required, the Surveyor General shall cause a notice in the form in Schedule (E) to be personally served upon the lessee (or some or one of the lessees, where more than one are included in the lease), or his agent or person principally employed on the premises, or shall cause such notice to be posted upon the premises leased, where no person can be found in the gold district where such premises lie, or (in case the leased premises are not within a proclaimed gold district), in the Parish, or in one of the Parishes in which such premises are situated, upon whom to make service thereof, informing him of such charge, and appointing a time (not less than thirty days after the service or posting of such notice) and place for the investigation of the same; and a duplicate of such notice shall also be posted up in the Office of the Crown Land Department at least thirty days next previous to the time so appointed; and such duplicate shall be kept so posted for at least thirty days after the investigation and decision of the case, with the decision and the date of such decision briefly noted thereon.
- 63. At the time and place appointed, the Surveyor General shall proceed to investigate such case, and the service or posting of the notice shall be proved, either orally at the investigation or by affidavit. Upon proof of such notice, and upon

hearing the evidence relating to the case, which shall be taken in writing and signed by the witness, the Surveyor General, on being satisfied of the non-fulfilment of the conditions of the lease or of the provisions of this Act, shall give judgment forfeiting the lease and revesting the premises in the Crown; and such judgment shall be in the form of Schedule (F) and shall be signed by the Surveyor General.

- 64. From the judgment of the Surveyor General, the party interested may appeal to the Judge of the Supreme Court at Chambers, provided that notice of such appeal be given to the Surveyor General within thirty days from the date of his decision; provided, also, that the party appealing shall, on applying for such appeal, make and file with the Surveyor General an affidavit that he is dissatisfied with such judgment, and that he verily believes the lease has not been forfeited, and that the conditions in respect of which forfeiture has been declared have really and truly been performed and fulfilled, and shall within the time limited for appeal enter into a bond with two sufficient sureties in the penalty of fifty dollars to enter and prosecute his appeal according to the provisions hereof, and pay all costs which may be ajudged against him by the Court of Appeal.
- 65. On such appeal being perfected, the Surveyor General shall transmit to the Clerk of the Pleas at Fredericton the notes of testimony taken before him, and the Judge at Chambers shall confirm or set aside the judgment or make such Order thereon as is agreeable to justice and in conformity with law.
- 66. If the Judge shall consider that the case involves questions of controverted fact on which he is of opinion that the verdict of a jury should pass, he may make an Order for the trial of the questions of fact in the County where the land lies, in which case all the papers shall be transmitted to the Clerk of the Circuits of that County; and the cause shall come on for trial in its place in the same way as ordinary appeals ordered to be tried by a jury.
- 67. Upon the finding of a jury on the fact, the Judge shall pronounce judgment on the whole case. So soon as judgment declaring forfeiture of the lease shall be given either by the Surveyor General without appeal, or by the Court of Appeal when the Surveyor General's judgment is appealed from, the lessee, and all persons holding under him, shall thereafter cease to have any interest in the mine leased, and a minute of the judgment declaring forfeiture shall be registered in the Crown Land Office on the expiration of the time limited for appeal, in the same manner as prescribed by this Act for leases and transfers; and the leased premises shall then be open to be leased to any other applicant in the same way as if no lease thereof had ever passed; and pending the proceedings between the delivery of the first judgment and any subsequent judgment upon appeal therefrom, such lessees shall suspend all mining operations on the area alleged to be forfeited; otherwise he may, at the discretion of the Surveyor General, be liable to be treated as a trespasser as hereinafter directed.
- 68. The Surveyor General shall have power to declare forfeited all leases granted for mining gold or gold and silver that are liable to forfeiture that have not been worked or have only been colorably worked for the space of five years next preceding, notice of such intended declaration first having been advertised for three weeks in the

Royal Gazette, and in a newspaper, if any there be, in the County in which the areas contained in such lease or leases lie, said advertisement to show the names of the lessees, the number of the leases, and the date at which such declaration will be made. On the day so named in such notice the Surveyor General shall hear any party interested in any such lease, and his judgment shall be final, unless appealed from within thirty days thereafter, such appeal to be made and perfected as provided in Section 64 of this Act.

69. No applications for leases or prospecting licenses for forfeited areas shall be received until the time limited for appeal has expired, and all appeals are finally determined.

70. Whenever any areas which are or shall be under lease for gold mining or for gold and silver mining shall be forfeited under the provisions of this Act, and whenever after the investigation by the Surveyor General he is unable to decide who was the first applicant for a lease of said areas, the said Surveyor General may, after public notice to be given in such manner and for such length of time as may seem to him to be proper, cause the right to the lease of the said areas to be sold at auction, in whole or in part, as he shall deem best for the public interest, and the person or persons who shall offer and pay the highest premium therefor at such sale shall be entitled to receive from the Surveyor General a lease or leases of such area or areas as he or they may have purchased as aforesaid, in preference to any other applicant or applicants.

## Unlawful Entry and Working.

71. The Surveyor General shall have power by Warrant under his hand and seal, addressed to the sheriff or a constable of the County wherein the gold district lies, to cause any person unlawfully in possession of a mine so judged to be forfeited, to be removed from the possession and occupation thereof, and upon receipt of such Warrant, the sheriff or constable to whom it is directed shall immediately execute the same.

72. Any person found mining in any land belonging to the Crown or to a private proprietor, the minerals in which belong to the Crown, or entering thereon for the purpose of mining, shall be liable to a penalty for each offence of not less than ten dollars nor more than fifty dollars; but this Section shall not extend to parties prospecting or searching for mines.

73. Parties violating the provisions of the preceding Section shall be considered guilty of a distinct offence for every day they shall unlawfully mine.

74. On complaint in writing made to any Justice of the Peace of the County in respect of such unlawful mining or entry to mine, the Justice shall issue his Warrant to apprehend the offender and bring him before the Justice to answer the complaint, such Justice shall thereupon forthwith enter upon the investigation of the complaint; and in case he shall find the party guilty impose such fines or penalties as the party may have incurred under the provisions of this Act. In case the defendant requires time for the production of witnesses for the defence, the Justice shall adjourn the investigation for any period not exceeding six days, on being satisficial by affidavit that such time is required for that purpose; and in such case the defendant shall be com-

mitted to jail, unless he gives security to the satisfaction of the Justice to appear at the time and place appointed for such adjourned investigation.

- 75. The decision of such Justice shall be subject to appeal, as in ordinary cases; but before such appeal shall be allowed, the appellant shall give a Bond, with sufficient sureties, to the satisfaction of the Clerk of the Peace of the County where the lands lie, in double the amount of the penalty and costs, to appear in the Supreme or County Court and obey the judgment thereof, and pay such costs as the Court may award.
- 76. Gold or gold and silver, in quartz or otherwise, unlawfully mined on the property of any lessee of the Crown, shall be considered in law the personal property of the owner of the mine and a Search Warrant may be issued for the same by any Justice of the Peace for the County, in the same manner as for stolen goods; and upon the recovery of any gold or gold and silver under such Warrant, the Justice shall make such Order for the restoration thereof to the proper owner as he shall consider right.
- 77. Nothing in this Act contained shall prevent Her Majesty from having or using any other remedy now available to recover possession of any mine forfeited from causes cognizable before the Surveyor General, or from any other causes from which the same may be liable to forfeiture.
- 78. Any party aggrieved by a decision of the Surveyor General respecting any application for a prospecting license or a lease of a gold area or a gold and silver area, or a license to search, or a license to work, of any area other than a gold or gold and silver area, may appeal from such decision to the Supreme Court at the next term or the following term by leave of the Court.
- 79. Any party desiring to appeal from such decision shall give notice in writing to the Surveyor General of his intention to appeal within twenty days after such decision, or within twenty days after such decision being made known to the party dissatisfied therewith, but always within one year from the date of such decision; and shall make and file with such notice an affidavit that he is dissatisfied with such judgment or decision, and that he verily believes he is entitled to the license or lease applied for, and shall also set forth therein the grounds of his appeal, and shall within ten days thereafter enter into a bond with two sureties in the penalty of two hundred dollars to enter and prosecute his appeal according to the provisions of this Act, and pay all costs which may be adjudged against him by the Court of Appeal; and thereupon the Surveyor General shall file such notice and affidavit, together with all papers and documents connected with such appeal with the Clerk of the Pleas at Fredericton, on or before the first day of such term.
- 80. The provisions of the foregoing Sections from 9 to 79, both included, shall apply exclusively to gold and to gold and silver mining, except where any such Sections are expressly mentioned to apply to mines other than gold and gold and silver mines by the subsequent Sections of this Act.

## Of Mines Other Than Gold Mines.

LICENSES TO SEARCH AND WORK.

81. The Surveyor General may upon application grant licenses to search, to be in force for one year from the date of application therefor, to enter upon any lands in this Province not already applied for or under license or lease for mining purposes, and to dig and explore for such minerals other than gold or gold and silver as the Crown holds for the benefit of the Province, a bond being first given to the Surveyor General with sufficient surieties to his satisfaction that in the event of entry being made upon private lands, recompense shall be made for damages in the manner hereinafter provided.

82. No such application shall be valid unless accompanied by a payment of twenty dollars, and the license to search may cover any single tract of ground not exceeding five square miles in extent, but not more than two and a half miles in length,

83. Upon such application and payment being made, the Surveyor General. where necessary, shall cause the lands applied for to be surveyed and laid off, and a full description thereof shall be embodied in the license to search, but no such license shall authorise entry upon any lands which in accordance with Section 41 of this Act are forbidden to be entered upon except as in that Section excepted.

84. The cost of such survey shall be defrayed by the licensees or lessees, and the search for minerals under such licenses shall be made free of all expense to the Government; and the holder of the license shall, within the time that the same shall be in force, and with all convenient speed, make a full and correct report of the results of his exploration to the Surveyor General.

85. The said license to search may be renewed for a further period of twelve months, on application therefor to the Surveyor General, setting forth the special circumstances of the case, not less than thirty days before the expiration thereof, and on payment of the further sum of twenty dollars; subject, however, to the approval of the Governor in Council, upon consideration of the special circumstances submitted.

86. When a license to search for mines, other than gold and silver, has been applied for, it shall be lawful for the Surveyor General to receive applications for other licenses to search, (called second rights) over the same area; provided that he shall receive no more applications than there are areas of one square mile each contained within the area so first applied for, and on the expiration of the license to search granted under the first application, or on the selection of the one square mile thereunder, the license to search can be granted under the second application, and so on, until the whole area is disposed of.

87. If the proprietor of private lands entered under such license shall seek damages, the proceedings for ascertaining the amount of such damages and making payment of the same, shall be the same as provided for by this Act in the case of prospecting licenses for gold.

88. The holder of a license to search may, at any time before the expiration thereof, select from the land covered by such license an area of one square mile for the purpose of working the mines and minerals therein, and may make an application in writing to the Surveyor General for a license to work the same, which application shall be accompanied by a payment of fifty dollars.

89. Upon such application and payment being made, the Surveyor General shall cause the portion so selected to be surveyed and laid off, and the applicant shall defray the expense of such survey, which said portion shall be in one block, the length of which shall not exceed two and a half miles; and the person making such survey shall make a full and accurate plan thereof, and transmit the same to the Surveyor General.

90. All the provisions herein contained relative to settlement by agreement or arbitration with the owner of the soil, where the same is private land, for damages done to his land, and to payment therefor as set forth in Sections 17 to 25 inclusive, and to the occupation of such lands as set forth in Section 29, and to the exemption of certain descriptions thereof from liability to be entered as specified in Section 41, and to the vesting of interests forfeited under this Act as specified in Section 31, shall be applicable and in force in the case of mines other than gold or gold and silver mines, equally as in gold or gold and silver mines.

91. Upon complying with the requirements of this Act, the applicant shall be entitled to a license to work the one square mile applied for; the bond given for the license to search, under which the license to work was obtained, remaining in full force and virtue.

92. Every license to work shall be for a term of two years from the date of application, and shall be extended to three years upon the additional payment by the holder of the license of one half of the amount originally paid for such license; and within such term the holder of the license shall commence effective and not colorable mining operations, and shall continue the same in good faith until the termination of such term; and in case the same person shall hold licenses to work over several adjoining areas, and shall have commenced effective mining operations on one of these areas, the Surveyor General may, if it be shown to his satisfaction that the area so opened is by reason of a deficiency of mineral or other natural cause insufficient for effective working, allow one of the adjoining areas to be combined with it, and the two so combined to be considered as one area with respect to the commencement and continuation of effective mining operations.

93. Any party may apply for a license to work without having previously obtained or applied for a license to search, and in such case his application shall embody a description of the area applied for, and upon complying with all the antecedent conditions hereinbefore set forth, except those which relate solely to licenses to search, and a bond being given to the Surveyor General as for a license to search, he shall be entitled to such license to work.

94. The holder of a license to work, or those representing him, having complied with the terms of the preceding Section, shall on or before the termination of his

license be entitled to a lease of the premises described therein, which lease shall contain all the ordinary provisions of mining leases, with such conditions as the Governor in Council may think necessary to ensure the effective and safe working of the mines on such premises.

#### Leases.

- 95. No lease shall be issued unless it shall have been shown to the satisfaction of the Surveyor General that the conditions relative to commencement and continuance of effective mining operations in the license to work have been fully complied with.
- 96. Leases of mines, other than gold mines, or gold and silver mines, granted under the provisions of this Act, shall be executed by the Surveyor General and the lessee in the same manner as provided in Section 16 of this Act for leases of gold mines.
  - (a) Leases of mines, other than gold, or gold and silver mines, shall be for the term of twenty years, and shall contain all the conditions, provisions, provisos, and reservations usually contained in such leases, or that may be required for the safe and proper working of the mines, or that may be required by an Order of the Governor in Council, or by this Act or any Act hereafter passed by the Legislature of this Province; and such leases may be renewed on the same terms and conditions as are hereafter provided, but such renewals shall not extend or be construed to extend to a period beyond eighty years from the date of the lease;
  - (b) In the granting of leases hereafter, there shall be reserved as a barrier, a space of ten yards in width, running all around the area leased, which barrier shall not be opened or mined, except by the consent of the owner of the adjoining area, or by the Order of the Governor in Council; and in case of a mine in lands covered with water, the barrier of reservation as above, shall be twenty-five yards in width, and shall not be opened or mined, unless by the consent of the owner of the adjoining area, or by the order of the Governor in Council;
  - (c) A lessee of a coal mine granted under this Act or any Act passed by the Legislature of this Province, shall not at any time during the term of his lease, or any renewal thereof, assign, transfer, set over or otherwise part with the premises granted or any part thereof, for such term or any portion thereof, to any person whomsoever without the license, consent or approbation of the Governor in Council first had and obtained for the purpose, and signified under the hand and seal of the Surveyor General;
  - (d) The ratification by the Governor in Council signified under the hand and seal of the Surveyor General shall be equivalent in all cases to the license, consent and approbation of the Governor in Council first had and obtained for the purpose under sub-Section (c), and any assignment or transfer which has been so ratified, or may hereafter be ratified, is and shall be of the same force and effect as if such license and consent and approbation had been given before such transfer;

- (e) Any lease may at any time be surrendered by the lessee in the same manner and upon terms similar to those hereinbefore prescribed for the surrender of a gold or gold and silver mining lease;
- 97. The Governor in Council may by special Order authorise the granting a lease of a larger area than one square mile, if on investigation of the special circumstances of the case it is shown that by reason of a deficiency of mineral or other natural causes an area of one square mile was insufficient to make a profitable mine, (but in no case to exceed two square miles), and in such case may impose such further conditions, not at variance with the spirit of this Act, as may be deemed just, and in like manner and on the same conditions two leases of one square mile each may be held and treated as one lease.
- 98. All leases of copper and lead mines which have been or may be issued under this Act or any Act passed by the Legislature of this Province, shall be held and construed to convey to the lessee or lessees therein named, and his or their assigns, all ores and metals held in composition, associated with or contained in the copper or lead ores therein conveyed, and the same shall be subject to the same Royalties as are hereinafter provided for such ores and metals.

#### Corner Posts.

- 99. All lessees of mining areas other than gold or gold and silver mining areas shall, within six months after the issuing of such leases, place or cause to be placed at each and every corner of the areas contained in their respective leases, a post or monument of stone or other durable material, of such size, nature and character as the Surveyor General may determine.
  - (a) Each post or monument shall have distinguishing letters or a suitable inscription cut or marked thereon, designating the corner where placed; provided always, that in cases of areas, any corners of which are covered with water, or where the placing of such posts or monuments at such corners would cause private or public inconvenience, it shall be lawful and requisite for the lessees, with the consent of the Surveyor General to place such posts or monuments on the land adjoining such corners, in such position as shall be approved by the Surveyor General.
  - (b) The area of each lease shall be defined as herein required, according to the priority of the granting of such lease, and the lessee of the area first leased shall give to the lessees of the adjoining areas, or their agents, a written notice that on a day named, to be not less than ten days after the service of such notice, a survey will be made for the purpose of establishing the boundaries of the area and placing the posts or monuments required by this Act. Such survey shall be made by a sworn surveyor, whose appointment shall be sanctioned by the Surveyor General, and such surveyor shall make a return of such survey with an accurate plan thereof to the Surveyor General;
  - (c) If within forty days after such return has been made by the surveyor to the Surveyor General, no complaint be made to the Surveyor General that the boundary lines of the area as so defined are not in accordance with the lines

as originally defined, the boundary lines of the area as so defined by the surveyor shall as between the lessees be held to be the true and correct boundary lines of the area;

- (d) If within the year above mentioned, from disagreement or otherwise, such boundary lines are not established and defined as required by this Act, the Surveyor General may cause a survey to be made and the area to be defined as hereinbefore required, and the boundaries so established shall be held to be finally determined;
- (e)\* The expenses of all surveys and of the placing or erection of all such posts or monuments as required by this Act shall be paid by the lessees of the areas defined; and where such surveys are made and such posts or monuments are established by virtue of the next preceding Section, such expenses may be sued for and recovered from the lessees in the name of the Surveyor General as an ordinary debt of like amount;
- (f) Each monument or post, as often as it shall be destroyed or removed, shall be replaced by the lessee at his own expense within one month; and the proceedings therefor shall be the same as hereinbefore required for the original definition of the area;
- (g) Where the lessee is not the owner of the land included in the area leased, and on which the boundary posts or monuments are required to be placed, he shall be at liberty to set them up on such land, but shall pay the proprietor for the damage caused thereby;
- (h) If the proprietor and the lessee cannot agree on the amount of such damages, the lessee may call on any three disinterested Justices of the Peace for the County in which the area is, to appraise the same. The Justices so called upon shall forthwith appraise such damages, and their award, or that of any two of them, shall be final;
- (i) Each of such Justices of the Peace shall be entitled to one dollar a day for the time actually and necessarily employed in making such appraisement; besides travelling fees at the rate of two cents per mile, to be computed from the residence of the Justice to the place where the appraisement is made, such pay and travelling fees to be paid by the lessee;
- (j) Any lessee neglecting to set up such post or monument or to renew or replace the same when removed or destroyed, as required by this Act, shall forfeit a sum not exceeding one hundred dollars for every such post or monument he shall neglect to set up or replace;
- (k) Any person wilfully destroying, defacing, injuring or removing any such post or monument, or attempting so to do, shall forfeit a sum not exceeding one hundred dollars for each offence;
- (1) Any penalty under this Act shall be recovered in the name of the Surveyor General, before two Justices of the Peace for the County wherein the offence is committed, in the same manner as an ordinary debt,

#### Quarterly Returns.

100. On or before the 10th day of each of the months of January, April, July and October in each and every year, the owner, agent or manager of every mine, (other than a gold or gold and silver mine) leased from the Crown, shall send to the Surveyor General a correct return, specifying the quantity of coal, iron ore or other mineral wrought or gotten in such mine, the probable use and destination of the same, and the amount of Royalty which has accrued upon such material extracted during the last previous quarter; and on or before the last days of January, April, July and October in each year, a correct return specifying the number of days' labor and the number of persons ordinarily employed in or about such mine below ground and above ground, and the different classes of the persons so employed, and the costs and description of all the shafts, quarries, slopes, levels, planes, works, machinery, tramways, and railways, sunk, driven, opened or constructed during the preceding quarter. Such return shall be sworn to by the agent or manager and by one or more credible persons principally employed in or about the working and management of such mine.

#### Royalties.

101. All ores and minerals (other than gold or gold and silver) mined, wrought, or gotten under authority of licenses or leases granted under the provisions of this Act or of any Act heretofore passed by the Legislature of this Province, shall be subject to the following Royalties to the Crown, for the use of the Province, that is to say:—

COAL.—(1) Ten cents on every ton of two thousand two hundred and forty pounds of coal sold or removed from the mines or used in the manufacture of coke or other form of manufactured fuel.

- (2) The words "removed from the mines" in the preceding Section shall not be held to be applied to coal used for domestic purposes by the workmen employed in and about each mine; nor to coal used in mining operations in and about the mine from which such coal has been gotten; but coal so used shall not be liable to pay Royalty.
- (3) Nothing in this Act shall compel lessees of coal mines in this Province to pay Royalties on coal other than on the terms prescribed in the leases now outstanding until said leases expire; but any such lessee may take advantage of the provisions of this Act from the date of its passage, if so disposed.

COPPER.—Four cents upon every unit, that is, upon every one per cent. of copper contained in each and every ton of two thousand three hundred and fifty two pounds of copper ore sold or smelted.

Lead. -- Two cents upon every unit, that is, upon every one per cent. of lead contained in each and every ton of two thousand two hundred and forty pounds of lead ore sold or smelted.

IRON.—Five cents on every ton of two thousand two hundred and forty pounds of ore sold or smelted.

TIN AND PRECIOUS STONES. - Five per cent on their value.

- (4) All leases of coal mines issued after the passing of this Act shall contain a provision that the Royalties may be increased, diminished or otherwise changed by the Legislature.
- (5) From and after the passing of this Act, all Royalties due to the Province shall bear interest at the rate of five per cent. per annum.

#### Renewals.

102. The lessees of mines other than gold or gold and silver mines in this Province, their executors, administrators and assigns, and mining companies, shall, upon giving notice in writing to the Surveyor General at least six months previous to the expiration of their leases respectively of their intention to renew such leases respectively, for a further period of twenty years from the expiration thereof, be entitled to a renewal thereof for such extended term, upon the same terms, conditions and covenants as contained in the original lease, or as prescribed by this Act, or by any Act that may be passed by the Legislature of this Province; and in like manner upon giving a like notice before the expiration of such renewal term to a second renewal and extension of term of twenty years from and after the expiration of such renewal term, and in like manner upon giving like notice before the expiration of such second renewal term, to a third renewal and extension of twenty years from and after the expiration of such second renewal term, provided that at the time of giving such notices and the expiration of such terms respectively, the said lessees, their executors, administrators and assigns, are and shall continue to be bona fide working the areas comprised within their respective leases, and complying with the terms, covenants and stipulations in their respective leases contained, within the true intent and meaning of Section 104 of this Act; and provided that in no case shall such renewal or renewals extend, or be construed to extend to a period beyond eighty years from the date of the original lease, but the renewed lease shall not include in respect of each mine worked a larger area than five square miles.

- (a) In case the workings of a colliery extend under ground covered by two or more leases, the Surveyor General may renew such leases on it being satisfactorily proven to him that the ground covered by said leases is necessary to the satisfactory and profitable working of said nine;
- (b) In case the workings of one area have been extended into an adjoining area, even if there is now no coal being mined in the first area, both leases may be renewed in whole or in part, as may be decided by the Surveyor General on the special circumstances of the case;
- (c) In the case of works being prosecuted outside of an area for the purpose of mining the coal in said area, the lease of said area may be renewed on it being satisfactorily shown to the Surveyor General that said works are being continuously and effectively prosecuted;
- (d) In the case of an unworked area adjoining a mine being worked, the works of which would be a natural outlet of said unworked area, and that it was necessary to the profitable working of the mine, the lease of said area may be renewed on it being shown to the Surveyor General that said workings would be a natural outlet for the product of said unworked area, and that said unworked area was necessary to the profitable working of the mine.

#### Surrender.

103. The holder of any lease may at any time surrender the same by notice in writing, signed by him and filed together with his counterpart of lease in the Crown

Land Office; but in case the counterpart of the lease has been lost or cannot be obtained, an affidavit to that effect made by the lessee will be received in place of such counterpart; but nothing herein contained shall be construed to discharge him from liability in respect of any covenants in the lease for, or in respect of any Act, matter or thing for which at the date of such surrender he was liable under the terms of such lease.

#### Forfeiture.

104. Where it shall be represented to or come to the knowledge of the Surveyor General, that any mines or minerals claimed under a lease from the Crown, or under a lease granted pursuant to this Act, have been abandoned for the space of one year, have not been effectively and continuously worked, or have been worked only colorably, or to prevent a forfeiture under the terms of such lease, the Surveyor General shall cause a notice, to the effect of the form of Schedule (E), to be personally served upon the lessee, or some or one of the lessees, where more than one of them are included in the same lease, or his or their agent or person principally employed on the premises, or shall cause such notice to be posted upon the premises leased, where no person can be found upon whom to make service thereof, informing him of such charge, and appointing a time to be not less than twelve months after the service or posting up of such notice, and also a place for the investigation thereof. At the time and place appointed, the Surveyor General shall proceed to investigate such case and decide thereon, and shall thereupon give notice of his decision to the lessee or his agent, by causing such notice to be served or posted up, as in this Section above directed; and if within such term of twelve months the lessee or his assignee shall and do commence and prosecute effective mining operations to the satisfaction of the Surveyor General, according to the true intent and meaning of the terms, covenants and stipulations in the lease contained, and of this Section, such mining areas so leased shall not be forfeited.

105. No mere colorable working shall prevent a forfeiture; and the Surveyor General shall have power to examine witnesses on oath, and receive all other necessary testimony in respect of the mining operations; and if the decision shall be, that such operations are not effective, but merely colorable, the mine or mines shall be declared forfeited, and notice of the decision shall be given in accordance with the provisions in Section 104.

106. The decision of such Surveyor General shall be in the form in Schedule (F), and the lessee or assignee may appeal to the Supreme Court or a Judge thereof at Chambers against such decision; any party desiring to appeal from such decision shall give notice in writing to the Surveyor General of his intention to appeal within twenty days after such decision, or within twenty days after such decision being made known to the party dissatisfied therewith, but always within one year from the date of such decision, and shall make and file with such notice an affidavit that he is dissatisfied with such judgment or decision, and that he verily believes the lease should not have been forfeited, and shall also set forth therein the grounds of his appeal, and shall within ten days thereafter enter into a bond with two sureties, in the penalty of six hundred dollars, to enter and prosecute his appeal according to the provisions of this

Act, and pay all costs which may be adjudged against him by the Court of Appeal; and thereupon the Surveyor General shall file such notice and affidavit, together with all papers and documents connected with such appeal, with the Clerk of the Pleas at Fredericton, on or before the first day of such term.

the Sections thereof, and the areas in respect of which the notices are to be posted shall be covered with water, the notices may be posted on the land as near as conveniently may be to the areas so covered with water.

108. Whenever a lease of a mine other than of gold or gold and silver shall become forfeited under this Act, the Governor in Council may direct such additional terms to those prescribed thereby on which such mine shall be relet or regranted by the Surveyor General.

109. There shall be kept in the Office of the Surveyor General maps of the different mining districts in the Province, on which shall be delineated as accurately as may be, all the areas under license or lease as mines other than gold or gold and silver mines, and also a book or books of registry in which shall be registered all the licenses and leases of such areas, and such maps and book or books shall be open to the inspection of the public.

110. The provisions of the foregoing Sections from 81 to 109, both inclusive, shall apply only to mines other than gold and gold and silver mines.

#### Miscellaneous.

any proclaimed gold district, or comprising any tract within which the mines and minerals other than gold or gold and silver are under license or lease, for purposes other than mining, reserving always the right of present or future lessees of mining areas therein, and subject to such other reservations, and for such time and upon such conditions as the Governor in Council may direct; and may also sell any timber not previously disposed of growing or being upon any part of the Crown domain included within such gold district, or other tract under license or lease for mines or minerals other than gold or gold and silver, upon such terms as the Governor in Council shall authorize and direct.

112. No lease granted under the provisions of this Act shall be void against any subsequent purchaser, mortgagee for valuable consideration, or judgment creditor, by reason of such lease not having been previously registered in accordance with the provisions of the Chapter of the Consolidated Statutes, of the 'Registry of Deeds and Wills.'

113. The Governor in Council may at any time by proclamation as in this Act provided, declare a gold district, which shall contain an area or areas under license or lease, for the purpose of searching for or working mines and minerals other than gold or gold and silver; and in such case the areas under such license or lease shall, notwithstanding such license or lease, become subject to all the provisions of this Act which relate specially to all gold districts and gold and silver mines, under such regulations as the Governor in Council shall make.

- relative to gold districts and gold or gold and silver mines, and mines other than gold or gold and silver mines and licensing and leasing the same, and to the pumping, draining, ventilation, working, management, care, possession and disposal of the same, and to all other matters connected with the same; and to make such rules and regulations general or applicable only to particular districts or localities, as may be deemed best; and all such rules and regulations when published in the *Royal Gazette* shall have the force of law until annulled by the Governor in Council; provided such rules and regulations shall not be repugnant to the laws of the Province or the provisions of this Act; and such rules and regulations may in like manner be altered, modified or cancelled as circumstances shall require.
- 115. The forms to be used under this Act shall be prescribed by the Governor in Council from time to time.
- may make, or cause to be made, tunnels from the adjacent land above high water mark under the water to such mining areas, doing as little damage as possible to the owners or lessees of the land in which such tunnel shall be made, and the intervening land covered with water, and the mines therein contained.
- 117. The damages of such tunnelling shall be agreed for, determined, settled and paid, as directed in this Act from Section 17 to Section 27 inclusive, and also Section 90.
- or owners of the land, or the lessee or licensee of the mining areas through which it is necessary to drive such tunnel, the Surveyor General, subject to the approval of the Governor in Council, shall determine where such tunnels shall be made or commenced, the number of such tunnels, the size, width and depth thereof, the quantity of land to be taken and occupied for the same, and the course and direction which such tunnels are to take through the intervening lands covered with water, and the mines therein contained, and he shall cause a plan thereof to be made and filed in the office of the Registrar of Deeds for the County where the lands so taken for the commencement of the tunnels shall be situated.
- 119. Leases of mining areas shall be issued in duplicate; and such leases shall be registered in the Crown Land Office.
- 120. A certificate of such registry, with the day and year thereof, shall be endorsed on the duplicate delivered to the lessee.
- 121. In case of a lease or license where there are more than one lessee, a declaration in duplicate may be made and signed under seal by all the lessees, or their heirs and assigns, stating the proportion owned by each lessee, and such declaration shall be duly proved on oath and registered as hereinbefore mentioned.
- 122. All transfers of any interest in mining leases hereafter to be made, shall be registered as aforesaid, and a certificate of such registry shall be endorsed on every transfer, as in the case of mining leases; and such registry and certificate shall be conclusive evidence of the transfer of such mining interests.

123. The forms of declaration and transfer for the purposes of this Act shall be as in Schedules (B) and (C) respectively.

124. Every Company now or hereafter incorporated under any Act of this Legislature, or by any other competent authority, holding or working mines under this Act, shall file a copy of their Charter or Act of incorporation and by-laws or regulations in the Crown Land Office, before any such Company shall commence work, together with a list of the officers of such Company, and all changes of officers made shall also be certified to the Crown Land Office; and until such certificate is filed no such new official need be recognized by the Surveyor General as an official of any such Company.

125. A description of all mortgages, bills of sale, attachments, judgments, transfers and documents of title of any kind (except licenses) relating to or in any way affecting the title of gold or gold and silver, coal or other mines, shall be recorded according to Schedule (D) in the Crown Land Office; and all licenses and a description of all mortgages, bills of sale, attachments, judgments, transfers, and documents of title of any kind affecting such licenses, shall be registered in the book of application for mining rights in the Crown Land Office, in the same manner as such licenses and descriptions are now registered; provided that such mortgages, bills of sale, attachments, judgments, transfers, or documents of title, shall proceed from or be charged against the parties who may appear upon the Registry, to be the lessees or licensees of such gold or gold and silver, coal or other mines, so to be transferred or to be encumbered; and any such mortgage, bill of sale, attachment, judgment, transfer or document of title shall be void as against any subsequent bona fide mortgage, bill of sale, attachment, judgment, transfer or document of title which shall be previously registered.

126. A duplicate or true copy certified by a Notary under his seal, of every transfer, mortgage or other conveyance registered as above, shall be filed in the Crown Land Office before a certificate of registry is given.

127. If the applicant for a mining lease shall not execute such lease and file it in the Crown Land Office for execution and registry by the Surveyor General within one year from the time of his application, the areas shall be considered vacant, and applications for a lease or license may be received.

128. The Surveyor General shall have power to cause witnesses to be brought before him in all contested cases or matters which he has power to investigate and decide, to be examined under oath, which oath the Surveyor General is hereby empowered to administer, and like powers are hereby conferred on his Deputy in all contested cases and matters before them which they have power to investigate and decide; and the Surveyor General and Deputy shall have power to take affidavits under oath, and to administer the oath in all such cases, and to administer oaths in all cases where affidavits are required by this Act, except where such oath is required to be administered by a Commissioner of the Supreme Court. The Surveyor General, or any Deputy Surveyor General, shall not receive any application for license or lease of any mines or mining areas, the right to a license or lease of which is at the time of such application in dispute before the Surveyor General or Deputy, or any Court of Appeal.

shall have power to order the Surveyor General to issue a Warrant under his hand and seal of office, directed to the Sheriff of the County where the mine ir respect of which such royalties are due is situated, requiring such Sheriff, immediately on receipt thereof, to levy on the goods and chattels used in working and operating such mine; and if within the space of twenty days next after such levy, such royalties so due are not paid to such Sheriff, to proceed to sell the same, or so much of such goods and chattels as shall be sufficient to pay such royalties and his fees, first having publicly advertised the same for the space of not less than ten days before such sale, and to make return of such Warrant, and pay over the sum due for such royalties to the Surveyor General within thirty days from the issuing thereof. Upon the receipt of such Order, the Surveyor General shall issue such Warrant and deliver the same to such Sheriff, who shall immediately execute the same, according to the exigencies thereof, and the Sheriff's fees on such execution shall be the same as for executing a writ of execution out of the Supreme Court in a civil suit.

130. Leases and licenses shall terminate on the recurrence of the day on which they bear date in the year of their termination, and after ten of the clock of the forenoon of the following day the areas may be leased or licensed anew; but nothing contained in this Section shall prevent the renewal and extending of licenses and leases as hereinbefore provided.

131. If any lease or any share or interest therein become transmitted or transferred in consequence of the death, bankruptcy or insolvency of any lessee, or in consequence of the marriage of any female lessee, or by any means other than a transfer according to the provisions of this Act, such transmission or transfer shall be authenticated by a declaration of the person to whom such lease or share or interest therein has been transmitted or transferred, stating the circumstances of such transmission or transfer, and describing the manner in which and the person to whom such property has been transmitted or transferred; and such declaration shall be made before the Surveyor General or Deputy Surveyor General, or a Justice of the Peace.

132. If such transmission or transfer shall have taken place by virtue of the bankruptcy or insolvency of any lessee, such declaration shall be accompanied by such evidence as may for the time being be receivable in Courts of Justice, as proof of the title of persons claiming under any bankruptcy or insolvency; and if such transmission has taken place by virtue of the marriage of a female lessee, such declaration shall be accompanied by a copy of the register of such marriage, or other legal evidence of the celebration thereof, and shall declare the identity of such female lessee, and if such transmission shall have taken place by virtue of any testamentary instrument or by intestacy, then such declaration shall be accompanied by the probate of the will, or the letters of administration, or any copy thereof that may be legal evidence, or would be received in Courts of Justice as proof of such transmission.

133. The Surveyor General upon the receipt of such declaration so accompanied as aforesaid, shall enter the name of the person entitled to the lease, or any share or interest therein under such transmission or transfer, in the books of registry as so entitled thereto.

134. The Lieutenant Governor in Council is hereby authorized and empowered to name any head of department in the Government to perform the duties and exercise the powers by this Act conferred upon the Surveyor General, in case of the absence of the Surveyor General, or of vacancy in the office, or for any other cause deemed by him sufficient therefor, and such other head of department shall in performing any of the duties or exercising any of the powers conferred by this Act, be styled "Acting Surveyor General."

135. The Deputy Surveyor General may act for and instead of the Surveyor General, or for and instead of the Acting Surveyor General in any emergency, and the Governor in Council is also hereby authorized to appoint a Chief Inspector, or County Inspectors of mines, or such other officers as he may deem necessary for the due carrying out of the provisions of this Act, and such officers shall be paid such compensation for their services as may be fixed by the Governor in Council. Payment to be made by Warrant in the usual manner out of the moneys received under this Act.

136. The provisions of this Act shall become applicable to all mining leases and the lessees under all mining leases and their representatives and assigns, which have been issued prior to the going into operation of this Act, so far as such provisions are capable of being applied thereto, but this Section shall not be operative until the expiration of one year after the passing of this Act.

137. Any of the powers by this Act conferred upon the Warden of a Municipality may, in case the Warden is an interested party, or there be no Warden at the time, be exercised by a Judge of the County Court of the County in which the lands lie, or a Judge of the Supreme Court.

of such owner who has gone to expense in the purchase, as he believed, of mining rights or interests) has made explorations, or actually commenced mining operations before the passing of this Act, no lease or license shall be made under this Act to any person, other than such owner or assignee, until such owner or assignee has had notice of application having been made therefor, which notice may be sufficiently given by publication thereof by the Surveyor-General for thirty days in the *Royal Gazette*, or in such manner as the Surveyor-General shall direct, and thereupon the Governor in Council shall examine into the matter, and take such action as in his discretion shall seem just, taking into account the circumstances of each case; provided, however that any such owner or assignee shall be subject to the payment of all royalties, and to the other provisions of this Act, so far as the same are applicable to his case.

139. Chapter 18 of the Consolidated Statutes of "Mines and Minerals," is hereby repealed, and so much of Chapter nineteen of the Consolidated Statutes, of "The Escheat of Mining Leases and Mill Reserves," which is inconsistent with any of the provisions of this Act, is also hereby repealed.

## An Act to Amend "The General Mining Act."

(Passed the 7th day of April, A.D , 1892).

Sec.
1. Section 101 of the General Mining Act amended

by adding only Section 6

Section 101 of the General Mining Act amended

for and mine Manganese only.

by adding sub-Section 6.

How leases of mines, &c., exempt from royalty may be granted.

for and mine Manganese only.

This Act to be read as part of The General Mining Act.

Be it enacted by the Lieutenant-Governor, Legislative Council and Assembly, as follows:—

- I. Section one hundred and one of the said Act is hereby amended by adding the following as sub-Section 6: "All other ore shall be subject to such Royalty as shall be from time to time imposed by Order in Council. Notwithstanding anything in this Act contained, the Governor in Council may, by Order in Council, whenever it shall be deemed necessary to assure speedy development, provide that the Royalty reserved under this Act shall not be imposed or collected upon any ores mined, wrought or taken, until after five years from the date of the mining lease; and whenever concentrating, smelting, reducing or other works are established within the Province, the Governor in Council may, by Order in Council, make a reservation of a sufficient tract of woodland in the vicinity of such works as may be deemed necessary to provide fuel and timber for mining purposes, in connection with the successful operation of said works.
- 2. A lease of Mines and Minerals, which by Statute or otherwise have been exempt from Royalty to the Crown, covering an area not exceeding one square mile in one block, may be granted by order of the Governor in Council after a license to Search or Work has been granted upon application of the Licensee or his executors, administrators or assigns, subject to the provisions contained in Section 138,
- 3. Notwithstanding anything in this Act contained, the Surveyor General shall have the power, whenever he may deem it advisable so to do, upon the application of any person interested, to grant upon such terms and for such period as he may see fit a license to the owner of any land to search for and mine therein Manganese only.
- 4. This Act shall be taken, read and construed as part of The General Mining Act.

## LAW

RELATING TO

# MINES AND MINERALS

IN

QUEBEC.

Assented to 24th June, 1892.

### INDEX TO CONTENTS.

Acquired rights-See 1424 and fol. and Citation of law, 1421. sec. 3 of this Act.

Acquisition of mining lands, 1440. Mode of acquisition, 1440 and 1441. Price of acquisition, 1444, 1446, 1461 and 1580.

Advertisement of sale of mining concessions, 1554.

Affidavit for obtaining mining concessions, 1447.

Aliens-privileges and rights of, 1422. Allegations in prosecutions, 1569.

Appeal does not lie from conviction or judgment of inspectors, 1570.

Application of dues, fees and fines, 1571 and fol.

Applications for permits for mining explorations, 1453.

Applicant to furnish security, 1454.

Applicant to make return, 1455. Miscellaneous provisions respecting, 1491 and fol.

Arbitration—cost of, 1483.

Distribution of moneys, 1488.

When private person refuses to mine on his own land, 1466 and fol.

Arbitrators-Appointment of, 1473 and fol.

Duties, 1477 and fol.

Meetings of, 1475 and 1477.

Oath, 1477.

Powers, 1477 and fol.

Their award, 1477 and 1486.

Third arbitrator—appointment of, 1475 and 1476.

Area of mining concessions, 1443.

Arrests-penalty for preventing, 1543.

Attachments -writs of, issued by inspectors, 1559.

Boundaries of mining concessions, by order of Commissioner, 1576.

Cierks to inspectors-appointment and fees, 1562.

Commissioner—employed alone, interpretation, 1421 § 14.

Commissioner of Crown Lands.

Approves appointment and dismissal of constables, 1521.

Approves regulations made by inspectors, 1522.

Decides exterior lines of mining concessions, 1437.

Granting of exploration permits, 1457.

May give authority to enter upon mines being worked, 1524.

May have mining concessions put up at auction, 1445.

Reports made to him, 1455 and fol. Suits for royalties are taken in his name,

Constables.

1555.

Appointed by inspector, 1521.

Controlled by inspector, 1521.

Penalty for refusing to allow them to visit lands, 1539.

Regulations governing them, 1522.

Suspension, 1522.

Conviction on view by inspector, 1561.

Crown Lands-meaning of, 1421 § 4.

Declaratory and interpretative provisions, 1421

Defendants-summons, appearance, conviction, 1561 and fol.

Difficulties settled by inspectors, 1560.

Direction of exterior lines of mining concessions, 1437.

Distribution of fines by inspectors, 1574. Distribution of moneys in arbitrations by

inspectors, 1488.

Dwellings--mining near, prohibited except with consent of owners, 1489.

English measure to be used for measurements, 1421 § 15.

Evidence before inspectors may be taken in writing, 1561.

Excavations to be fenced in, 1509.

Exceptional provisions relating to acquired rights, 1424 and fol.

Execution of inspectors' judgments, 1559.

Exploration licenses, 1452 and fol.
Application for, 1453 and fol.

Duration of the licenses, 1453. Price of the licenses, 1453.

Exterior lines of mining concessions—direction of, 1437.

Fees of advocates, 1566.

Of bailiffs, 1566.

Of clerks to inspectors, 1562.

On application for license for mining explorations, 1453.

Fences, boundary, mining near, prohibited except with consent of owners, 1499.

Penalty for not fencing pit when discontinuing mining work, 1537.

Fields, mining in, prohibited except with consent of miners, 1499.

Fines and their recovery, 1571 and fol.

Application of fines and penalties, 1571,
1572 and 1573.

Distribution by inspectors, 1575. Suits before whom brought, 1556.

Floatable waters—rights of public in, preserved, 1438.

Gardens—mining in, prohibited, except with consent of owners, 1499.

Geological exploration, 1575 and 1576. Hand mills may be used without license, 1535.

Holders of license-miscellaneous respecting, 1491 and fol.

Imprisonment—power of inspector, 1569. When to count, 1544.

Inferior metals, meaning of, 1421 § 11. Inspectors.

Accountability of, 1519 and 1520. Appointment of, 1512 and 1514.

Appoint third arbitrator in certain cases, 1476.

Inspectors.—(Continued.)

Cannot take share or interest in mines in their divisions without permission of Lieutenant-Governor in Council, 1525.

Clerks of, 1562.

Decisions are summary, 1561.

Decisions-no appeals from, 1444.

Distribution of fines by, 1574.

Distribution of moneys in arbitrations, 1488.

Duties, 1513, 1517 and 1519.

Duties may be temporarily performed by officers of Department, 1515.

General powers, 1521.

Judicial jurisdiction, 1559 and 1560.

Monthly statement of mill owners to them, 1505.

Name, 1514.

No appeal from their convictions or judgments, 1570.

Penalty for taking share or interest in mines in their divisions without permission, 1540.

For refusing to allow them to visit lands, 1539.

Persons working mines—miscellaneous respecting, 1491 and fol.

Powers as justices of the peace, 1557.

Powers as to imprisonment of defendants, 1569.

Powers in giving decisions, 1559.

Power to appoint constables and with respect to them, 1521 and fol.

Power to enter upon mines being worked.

Power with respect to sale of liquors at mines, 1552 and 1553

Proceedings before, 1559 and fol.

Property qualification not required, 1558.

Registers to be kept, 1463.

Settle all difficulties, 1561.

Interpretative and declaratory provisions, 1421.

Commissioner—meaning of, 1421 § 14. Concession—meaning of, 1421 §§ 12, 13. Crown lands, 1421 § 4. Interpretative and declaratory provisions.
—(Continued.)

Inferior metals—meaning of, 1421 § 11. Licensed mill or machines, 1421 § 10. Licensed mill or machine owner, 1421 § 9.

Licenses-meaning of, 1421 § 7.

Mill license, 1421 § 10.

Mine, 1421 § 1.

Minerals, 1421 § 2.

Mines, 1421 § 2.

Mining, 1421 § 1.

Mining concessions—meaning of, 1421 § 12.

Mining division, 1421 § 3.

Mining license, 1421 § 7.

Party wall, 1421 § 8.

Private lands, 1421 § 5.

Private persons, 1421 § 6.

Public lands, 1421 § 4.

Superior metals—meaning of, 1421 § 11. Underground mining concessions, 1421

§ 13.

To mines, 1421 § 1.

Intoxicating liquors at mines.

Powers of inspectors, 1553.

Sale forbidden except under license of inspectors, 1552.

Judgments of inspectors—execution of, 1560.

Judicial jurisdiction of inspectors, 1559 and 1560.

Justices of the Peace—are inspectors ex officio, 1557.

Labourers in mines-protection of, 1548.

Letters-patent for Crown lands sold as mining concessions, 1449.

Clause reserving pine and spruce, in favor of the Crown, 1449.

Exception in favor of the price charter.

Exception in favor of the price charter, 1450.

Licensed mill—meaning of, 1421 § 10.

Licensed mill or machine owner—meaning of, 1421 § 9.

Licenses for explorations, 1453.

Duration of the license, 1453. Purchase of mine by holder of, 1526.

Price of the license, 1453.

Licenses for explorations.— (Continued.)
Report by applicant, 1455.

Security by applicant, 1456.

Licenses for mining, 1460.

Duration of the license, 1461.

Form of license, 1460.

Price of license, 1461.

Licenses for quartz mills, 1503.

Lines of mining concessions, 1437.

Lieutenant-Governor in Council.

May by proclamation enforce law relating to riots in vicinity of public works, 1545 and fol.

May grant permission to inspectors to takes shares or interest in mines in their divisions, 1525.

May make regulations, 1580.

Power to appoint officers, 1512.

Liquors-sale of, in mines, 1552.

Measure to be used for measurements, 1421 § 15.

Mill or machine license—meaning of, 1421 § 10.

Mill or machine-owners—duties, 1504 and fol.

Monthly statement to inspectors, 1505. Penalty for not reporting to inspectors, 1536.

Mills—penalty for using without license, 1555.

Mine-meaning of, 1421 § 1.

Minerals—indications of must exist or no sale of mining concessions, 1447.

Meaning of, 1421 § 2.

Mining exploration license.

Duration of the license, 1453.

Price of the license, 1453.

Mining license.

Duration of the license, 1461.

Price of the license, 1461.

Mining lands reserved in certain cases, 1577, 1578 and 1580.

Mining-meaning of, 1421 § 1.

Mining concessions.

Area of, 1443.

Boundaries, 1576.

Damages to be paid to owner of surface, 1532.

Mining concessions. -(Continued.)

Direction of exterior lines, 1437.

Meaning of, 1421 § 13.

Owners of limits may cut timber on concessions for certain time, 1448.

Owners not to make use of surface except for certain purposes, 1438.

Price of, 1444.

Rights of public in navigable and floatable waters preserved, 1438.

Sale, 1440.

Sale by auction, 1445.

Sale granted on certain conditions, 1447. Unsurveyed to be surveyed, 1439.

Mining divisions.

Erection of, 1580.

Liquors--sale of in, 1552.

Meaning of, 1421 § 3.

Officers in, 1522 and fol.

Riots in, 1535.

Roads through, 1580.

Mining explorations, 1452.

License to that effect, 1453.

Mining in fields, gardens, &c.—prohibited except with consent of owner, 1499.

Mining license—meaning of, 1421 § 7.

Mining license.

Duration of the license, 1461.

Form of the license, 1460.

Price of the license, 1461.

Mining rights are property separate from soil, 1423.

Mining rights-reserve of, 1423.

Mining without license forbidden, 1458.

Municipal valuators — duties respecting valuation of mining lands, 1579.

Name of law, 1421.

Navigable waters—rights of public in, preserved, 1438.

New mines-discoverer of, 1494 and fol.

Notice in case of a private person refusing to mine on his own land, 1466.

Notice of 30 days to be given in case of transfer of the mining rights. 1442.

Officers in mining divisions.

Appointment and control of, 1512 and 1518.

Duties, 1513.

Officers in mining divisions. — (Continued.)

Penalty for refusing to allow them to visit lands, 1539.

Power to enter upon mines being worked, 1524.

Party walls or passages between holdings, 1506.

Forbidden to obstruct them, 1508.

Meaning of, 1421 § 8.

Penalties in connection with, 1530, 1531, 1506, 1507.

Removal allowed but to be replaced when required, 1507.

Penalties.

Damaging other concessions, 1532.

Inspector taking interest in mines without permission, 1540.

Mill owners not reporting to inspectors, 1586.

Obstructing party wall or passage, 1530 Obstruction or removal of party walls

or passages, 1506 and 1507. Pits, shafts, &c., not fenced in, 1509.

Not complying with decision of inspectors as to streams, &c, 1533.

Not fencing in pit, &c., when discontinuing work, 1537.

Preventing arrest, 1543.

Refusing to allow officers to visit land, 1539.

Removing party walls or passages, 1531. Removing stakes, 1534.

Unprovided cases, 1542.

Using other than hand mills without license, 1535.

Witnesses refusing to appear, 1541.

Working without giving full decription of concessions, 1528.

Permits for mining explorations.

Duration of, 1453.

Petitioners wishing to mine on private lands, 1467 and fol.

Pits to be fenced in, 1509.

Power of arbitrators to have them made. 1481.

Police force.

Appointment of officers, 1512 and fol. Control of Commissioner, 1518.

Police force.—(Continued.)

Control of inspectors, 1518.

Duties, 1516 and 1517.

Powers, 1516 and 1517.

Regulations for, 1516.

Salary, 1512.

Posts—fixing of, on mining lands, 1491 and fol.

Penalty for removal, 1532.

To be set on corners of lands, 1491 and fol.

Precautions respecting excavations, 1509.

Price of mining concessions, 1443, 1444 and 1580.

Price of mill license, 1503.

Price of mining license, 1461.

Price of mining exploration, 1453.

Private lands—meaning, 1421 § 5.

Private person-meaning, 1421 § 6.

Privilege of limit holders of cutting certain trees, 1448.

Ending of such privilege, 1448.

Privileges of aliens, 1422.

Proceedings before arbitrators, 1478 and fol.

Proceedings before inspectors, 1559 and fol.

Procedure to obtain exploration permits and the sale of mining concessions, 1455 and fol.

Proprietors selling their mining rights—their duties, 1442.

Prosecutions.

Allegations in, 1569.

Clerks of inspectors and their fees, 1562. Fees of advocates, bailiffs, &c., 1566.

Law respecting indictable offences and summary convictions to apply, 1554.

No appeal from convictions or judgments of inspectors, 1570.

Power of inspector to imprison defendant and sell his effects, 1569.

Suits for contraventions brought by a complainant, 1555.

Suits for recovery of fines before whom brought, 1556.

Suits for royalties in whose name brought, 1555.

Prospecting allowed on lands not occupied as mining concessions or otherwise, 1452.

Prospecting licenses, 1452 and fol.

Duration of the license, 1453. Price of the license, 1453.

Protection of workmen in mines, 1548.

Public lands—meaning of, 1421 § 4.

Purchase of mine by holder of license, 1456.

Quartz mill owners—duties, 1504.

Quartz mills—license for, 1502.

Reports by owner, 1505.

Recovery of fines — suits before whom brought, 1556.

Registers to be kept by inspectors, and open to public on payment of fee, 1463.

Registers to be kept by mill-owners, 1504. Regulations by Lieutenant-Governor in Council, 1580.

Report to be made by applicant for exploration or mining permit, 1455.

Report to be sent monthly by mill-owners, 1505.

Reserve of mining rights, 1423.

Reserve of right of cutting timber on mining concessions, 1448.

Right of way-how acquired, 1489.

Rights of aliens, 1422.

Riots in vicinity of public works, 1545 and fol.

Royalty.

Amount of, 1435.

In favor of crown, 1435.

In what it consists on certain minerals, 1435.

Suits for, in whose name brought, 1555. Sale of mining concessions.

By auction after advertisement, 1445.

Conditions of, 1440.

Not to be granted unless real indications of minerals and specimens produced with affidavit, 1447.

Price of, 1444.

Upset price, 1445.

Security to be furnished by applicant for permit for mining exploration, 1454. Shafts to be fenced in, 1509.

Specimens to be produced with affidavit, 1447.

Stakes—penalty for removing, 1534. Streams, 1533.

Suits, see Prosecutions.

Summoning of defendants and witnesses before inspector, 1561.

Superior metals, meaning of, 1421 § 11. Survey of unsurveyed concessions, 1439.

Timber limits—owners of, may cut timber for certain time on mining concessions sold, 1448.

Transfer of mining rights—notice of 30 days to be given to the commissioner, 1442.

Underground mining concessions—meaning of, 1421 § 13.

Unsurveyed mining concessions to be surveyed, 1439.

Upset price at sale of mining concessions, 1445.

Valuation of mining lands, 1579.

Water courses on mining concessions, 1475.

Penalty for not complying with decision of inspectors as to, 1533.

Witnesses—penalty for refusing to appear, 1544.

Summoning and examination of, 1545 and fol.

Workmen in mines—protection of, 1548. Women or girls not to be employed in the working of mines, 1548.

## Quebec Mining Act.

#### § 1. - Declaratory and Interpretative.

- 1421. In the construction and application of this section, which may be cited as the "Quebec Mining Law," and of all Orders in Council or Regulations under it, if not inconsistent with the context or subject matter, the following terms have the respective meanings hereby assigned to them, that is to say:
- 1. The words "to mine" and "mining" mean and designate any mode or method of working whatsoever, whereby the soil or earth, or any rock or stone may be disturbed, removed, carted, carried, washed, sifted, smelted, refined, crushed, or otherwise dealt with, for the purpose of obtaining any minerals;
- 2. The words "mines" and "minerals" mean and include all quarries of stone of whatever kind, and all stones or rocks, earth or which are found gold, silver, copper, phosphate of the, asbestos, or any mineral substance having an appreciable value;
- 3. The words "mining division" mean and designate any tract of country erected into a "mining division" under this law;
- 4. The words "public lands" or "Crown Lands" mean and designate all Crown Lands or Ordnance Lands transferred to the Province, Clergy lands or lands of the Jesuits' Estates, Crown Domain or Seigniory of Lauzon, which have not been alienated by the Crown;
- 5. The words "private lands" designate all lands conceded or otherwise alienated by the Crown, other than mining concessions or lands conceded by the Crown as such, or which shall be hereafter conceded;
- 6. The words "private person" mean any person who possesses a lot of land, as proprietor or usufructuary, upon which mines or minerals exist or are supposed to exist:
- 7. The word "licensee" designates any person, firm or company, who may have obtained a license under the present law;
- 8. The words "party wall or passage" designate a bank of earth or rock left between two excavations;
- 9. The words "mill or machine license" mean a permit to use machinery for the purpose of extracting or preparing minerals;
- 10. The words "licensed mills or machines" designate the mills or machines so licensed for extracting gold or silver from stone or quartz; and the words: "licensed mill or machine owner" designate the person to whom any such license has been granted;

- 11. The words "superior metals" include the ores of gold, silver, lead, copper, nickel, and also graphite, asbestos, mica, and phosphate of lime; and the words: "inferior metals," mean and include all the minerals and ores which are not included in the preceding definition and which are of appreciable value;
- 12. The words "mining concession" mean any tract of country sold for the purpose of mining;
- 13. The words "underground mining concession" mean any underground mining property sold for the purpose of mining under the present law;
- 14. The word "Commissioner" when used alone, means the Commissioner of Crown Lands;
- 15. All measurements and distances under this section are made and taken to be according to English measurement. 43-44 V., c. 12, ss. 1 and 164; 51-52 V., c. 15, s. 9, and R. S. Q., 1421.

## § 2.--Privileges of Aliens and Reserve of Mining Rights.

- 1422. Aliens, as well as British subjects, may enjoy the benefit of this law, by complying with its provisions and submitting thereto. 43-44 V., c. 12, s. 2, and R. S. Q., 1422.
- 1423. It shall not be necessary, in any letters-patent for lands granted for agricultural purposes, to mention the reserve of mining rights, which reserve is always considered as existing under the provisions of this law.

As respects the Crown, such mining rights, so tacitly reserved, shall be property separate from the soil covering such mines and minerals comprised in such rights, and shall constitute a property under the soil which shall also be public property independent from that of the soil which is above it, unless the proprietor of the surface or superficial property have purchased it from the Crown as a mining concession or otherwise, in which case the properties, superficial and underground, constitute only one private property. 43-44 V., c. 12, s. 3; 47 V., c. 22, s. 1, and R. S. Q., 1423 and 1424.

## § 3.—Exceptional Provisions.

- 1424. Whenever a person who has become owner of the soil and of the property under the soil, under any title, before the tenth of June, 1884, sells, hypothecates, leases or affects the mining rights in such property to another person under article 2099 of the Civil Code of Lower Canada, such soil and the property under the soil again become two properties perfectly distinct and independent from each other, for all lawful purposes, as they were when in the possession of the Crown, so that the sale, judicial or otherwise, of one of these properties, does not in any way affect the other.
- 2. It is, however, well understood that the rights acquired over such property, during the confusion in the ownership of the soil and of the property under the soil, are in no wise affected by the subsequent sale of mining rights and the division of the property in the soil and of that under the soil arising therefrom; only that the owner of the property under the soil shall be sued and made a party to the suit in the same manner as if he had purchased a part or portion of the soil. 47 V., c. 22, s. 1, and R. S. Q., 1424.

1425. Any person who, previous to the 24th July, 1880, obtained by letterspatent, for agricultural purposes, but with reservation by the Government of the mining rights, any lot whatever, forming part of the public lands of this Province, may, if he or his legal representative discovers and wishes to work a mine, purchase the mining rights so reserved by the Government, by paying in cash to the Commissioner, over and above the price already paid for said lot, a sufficient additional amount to make up the sum required by article 1444. 43-44 V., c. 12, s. 4, and R. S. Q., 1425.

1426. Every proprietor of land sold for agricultural purposes, by letters-patent, previous to the 24th July, 1880, but without any reservation by the Government of the mining rights, or the legal representative of such proprietor who discovers upon such land a gold or silver mine, may work the same, by paying to the Commissioner, over and above the price already paid for such land, a sufficient additional amount to make up the sum required by article 1444. 43-44 V., c. 12, s. 5, and R. S. Q., 1426.

1427. Every proprietor of land sold by letters-patent for agricultural purposes since the 24th July, 1880, or which may be sold in the future, but without any reservation by the Government of the mining rights, or the legal representative of such proprietor who discovers a mine on such land, may work the same by paying to the Commissioner, over and above the price already paid for such land, a sufficient additional amount to make up the sum required by article 1444.

1428. In seigniories in which the Crown still holds mining rights, any censitaire or his legal representative who discovers a mine upon his land, may work the same, by paying to the Commissioner the sum required by article 1444, less fifty cents per acre, for the whole of his land, or for at least one hundred acres, at one and the same time;

2. The seignior or proprietor of the unconceded portion of a seigniory, if he or his legal representative discovers a mine, and wishes to work the same, may do so, by paying to the Commissioner the sum required by article 1444, for the whole extent of such unconceded part of the said seigniory, as limited by the following paragraph:

In all cases, no such proprietor, in virtue of letters-patent, *censitaire* or seignior, can thus obtain mining rights on a larger extent than that fixed by article 1443. 43-44 V., c. 12, s. 6, and R. S. Q., 1427.

1429. If, on any lot of land granted by letters-patent, since the ninth March, one thousand eight hundred and seventy-eight, or which shall hereafter be granted, on the usual terms and conditions, for agricultural purposes, a mine of phosphate of lime has been found to exist, any purchaser of such lot or his legal representative, shall, if he wishes to work such mine, pay in cash, to the Commissioner, a sufficient additional amount to make up the sum required by article 1444. 43-44 V., c. 12, s. 7, and R. S. Q., 1428.

1430. The grantees of lands under gratuitous title, or their legal representatives, are subject to the provisions of articles 1425, 1426, 1427, 1428 and 1429; 43-44 V., c. 12, s. 9, and R. S. Q., 1430.

1431. Every person, who has obtained or who may hereafter obtain, by letterspatent, for the purpose of mining for inferior metals, one or more lots forming part of

the public lands of this Province, shall, if he or his legal representative discovers and wishes to work, or cause to be worked, any mine of superior metals, pay to the Commissioner, over and above the price already paid for such mining land, a sufficient additional amount to make up the sum required by article 1444 for the purchase of mining lands containing superior metals; provided always that the sum already paid does not reach the latter amount. 43-44 V., c. 12, s. 10, and R. S. Q., 1431.

1432. Every person who has obtained, since the 24th of July, 1880 or who may obtain in the future, by location ticket only, a lot of land from the Crown, on the usual terms and conditions, for agricultural purposes, and has not fulfilled or does not fulfil the required conditions, may, if he or his legal representatives discovers upon such land a mine of any kind and wishes to work the same, work such mine, on paying to the Commissioner an additional amount as mentioned in articles 1425, 1426, 1427, 1428 and 1429; otherwise the title to the property so made may be cancelled by the Commissioner. 43-44 V., c. 12, s. 12, and R. S. Q., 1433.

1433. Whenever an additional sum is paid under the preceding articles, a receipt establishing such payment shall be endorsed upon such document or letterspatent, by which the land has been so granted, and signed by the Commissioner or his assistant, or other person duly authorized for that purpose, and afterwards registered in the office of the Provincial Registrar, with a reference to the document to which such receipt relates.

43-44 V., c. 12, s. 11, and R. S. Q., 1432.

1434. The Lieutenant-Governor in Council has, in virtue of the provisions of article 1580, power to increase the price per acre of the lands mentioned in articles 1425, 1426, 1427, 1428, 1429 and 1432; and all persons desirous of availing themselves of the provisions of the said last mentioned articles must pay the increased prices fixed by order in council, under the provisions of the said article 1580. 49-50 V., c. 30, s. 1, and R. S. Q., 1434.

#### § 4.—Royalty.

1435. The Lieutenant-Governor in Council may, if he thinks proper, and in accordance with the conditions and formalities which he may deem advisable, claim, at any time, the royalty due to the Crown upon any land already sold, conceded or otherwise alienated by the Crown or which may be hereafter sold, but only five years after the date of such alienation.

Such royalty, unless otherwise determined by letters-patent or other title from the Crown, is fixed by the Lieutenant-Governor in Council, in accordance with the report of the mining inspector, and taking as a basis the value, at the mine, of the mineral extracted, after deducting the cost of the extracting, and it must not exceed three per cent. of such value. 43-44 V., c. 12, s. 13, and R. S. Q., 1435.

## § 5.-Mining Concessions, their Form and Dimensions.

1436. Mining concessions are divided into three classes, and each of them respectively, in addition to the usual allowance of five per cent, for highways, in each case, shall be of the following form and dimensions, viz;

#### 1. In unsurveyed territory:

The first class contains 400 acres:—52 chains in width, by 80 chains and 80 links in depth;

The second class contains 200 acres:—26 chains in width, by 80 chains and 80 links in depth;

The third class contains 100 acres:—13 chains in width, by 80 chains and 80 links in depth;

#### 2. In surveyed townships:

The three aforesaid classes respectively comprise: one, two and four lots, as regularly divided, or more or less, as the case may be, if such lots, being of irregular form, contain more or less than one hundred acres each, in superficies. 43-44 V., c. 12, s. 25, and R. S. Q., 1453.

1437. In townships which are merely projected, the side lines of such concessions must be parallel to the side lines of the said townships, and the front and rear lines must coincide with the range lines as projected.

2. In unsurveyed territory, the direction of the exterior lines of all mining concessions, shall be determined by the Commissioner. 43-44 V., c. 12, ss. 26 and 27, and R. S. Q., 1454 and 1455.

1438. When mining concessions, in unsurveyed territory, border upon lakes or rivers, they shall front on such lakes or rivers and be subject, in all cases, to the public rights in navigable and floatable waters.

Further, along such lakes or rivers, there is reserved a right of way, one half chain in breadth, which shall be comprised in the allowance of five per cent. specified in article 1436. 43-44 V., c. 12, s. 30, and R. S. Q., 1458.

1449. All mining concessions, comprised in an unsurveyed territory, shall be surveyed by a provincial land surveyor, acting under the instructions of the Department of Crown Lands, and be connected with some known point in previous surveys, so as to be laid down upon the office maps of such territory, of record in the Department.

Such surveys are made at the cost of the applicants, who are required to furnish, with their application to purchase, the plan of the surveyor establishing the position and dimensions of the concessions they desire to purchase, with the field notes and procesverbaux of the operations; the whole in conformity with the present law and to the satisfaction of the Commissioner. 43-44 V., c. 12, s. 28, and R. S. Q., 1456.

## § 6.—Acquisition of Mining Lands.—Duties of Proprietors who Sell their Rights,

1440. All lands, supposed to contain mines or ores, belonging to the Crown, may be acquired from the Commissioner of Crown Lands:

- 1. As a mining concession by purchase, or
- 2. Be occupied and worked under a mining license. 43-44 V., c. 12, s. 21, and R. S. Q., 1439.

- 1441. The mining rights belonging to the Crown, in the property under the soil, under article 1423, may be acquired from the Commissioner in the manner indicated in the preceding article, by the proprietor of the soil, who has a preferential right thereto.
- 2. Articles 1466 and following, relating to mining on private lands, apply equally to property under the soil, referred to in this article, when the owner of the soil refuses to mine. 47 V., c. 22, s. 3, and R. S. Q., 1440, 1443, 1444 and 1445.
- 1442. Every owner of mining land is bound, whenever he sells, transfers or alienates his rights in such land, to give notice thereof to the Commissioner, within thirty days of such sale, transfer or alienation, under the penalties mentioned in article 1527.

## § 7.—Price of Mining Concessions—Reserve of the Right of Cutting Timber thereon.

I. - PRICE OF MINING CONCESSIONS.

1443. No sales of mining concessions, containing more than four hundred acres in superficies, shall be made to the same person.

The Lieutenant-Governor in Council has, nevertheless, the right to grant to any person, upon sufficient proof of his capital and resources, a larger extent of territory, but not in any case to exceed one thousand acres. 43-44 V., c. 12, s. 24, and R. S. Q., 1451 and 1452.

- 1444. With such applications to purchase and the production of the documents mentioned in this law, applicants are required to pay to the Department of Crown Lands the entire price of the mining concessions which they desire to purchase at the following rates:
- I. If for the mining of superior metals on lands situated more than twelve miles from a railway in operation, five dollars an acre, and if on lands situated less than twelve miles from such railway, ten dollars an acre;
- 2. If for the mining of inferior metals on lands situated more than twelve miles from a railway in operation, two dollars an acre, and if on lands situated less than twelve miles from such railway, four dollars an acre. 43-44 V., c. 12, s. 29 and R. S. Q., 1457.
- 1445. The Commissioner may, from time to time, and as often as circumstances require, offer and put up for sale such number of mining concessions as he may deem proper.

This sale is made by public auction, after notice duly given and published, during at least four weeks, in the Quebec *Official Gazette*, and at least in one French and one English newspaper, if there be any published in these two languages, in each of the cities of Montreal, Quebec and Ottawa.

At each such sale, the upset price or first bid is fixed and determined by the Commissioner, but shall not, in any case, be less than the total amount determined in the preceding article; and the entire price of adjudication is payable in cash, under penalty of the absolute nullity of the sale. 43-44 V., c. 12, s. 158, and R. S. Q., 1580.

1446. Unless stipulated to the contrary in the letters-patent:

- I. In concessions for the mining of superior metals, the sale of such concessions shall give to the purchaser the right to mine for all metals which may be found therein;
- 2. In concessions for the mining of inferior metals, the sale of such concessions shall give to the purchaser the right to mine for inferior metals only.
- 1447. In townships duly erected, as well as in unsurveyed territory, no lands shall be sold under this law, unless there be some real indications of the presence of minerals; and the proof of such indications must be shown by the exhibition of specimens found upon or in such land, accompanied by affidavits of competent and credible persons, establishing that the specimens exhibited came therefrom. 43-44 V., c. 12, s. 31, and R. S. Q., 1459.

II.—RESERVE OF RIGHT OF CUTTING TIMBER ON MINING CONCESSIONS.

1448. The holders of licenses to cut timber have, under such license, the privilege of cutting on all mining concessions granted, within their limits, pine timber measuring twelve or more inches in diameter, on the stump, and spruce timber measuring nine or more inches in diameter on the stump:

This privilege shall, however, finally expire after a period of three years from the date of the issue of the deed of sale. 43-44 V., c. 12, s. 32, and R. S. Q., 1460.

- 1449. The letters-patent for Crown Lands, sold as mining concessions, within the meaning of this law, shall contain a clause reserving all trees of pine or spruce timber, in favor of the Crown; and, subject to the provisions of the preceding article, the Commissioner may grant, to any person whomsoever, the right of entering upon the said lands, and cutting and taking therefrom, according to the regulations, the trees so reserved, and making and keeping in repair, across the said mining concessions, all roads necessary for such operations. 43-44 V., c. 12, s. 33, and R. S. Q., 1461.
- 1450. The purchasers or proprietors of such mining concessions have, in the case of the two preceding articles, the right to cut and take away, for their own use, such trees as they may require for the construction of the buildings and dependencies necessary for their operations. 43-44 V., c. 12, s. 33, and R. S. Q., 1461.

#### § 8.—Cancelling of Sales of Mining Lands.

1451. Mining lands shall be sold on the express condition that the purchaser shall commence *bona fide* the mining of the minerals therein contained, within two years from the date of purchase, and that, during such delay, the purchaser shall, in such working spend a sum of not less than five hundred dollars, if for superior metals, and of not less than two hundred dollars, if for inferior metals.

The Commissioner may cancel the sale of such mining land in default of the performance of the conditions herein mentioned, according to the mode followed for the cancellation of sales of public lands.

Letters patent shall be issued only on satisfactory proof that the foregoing conditions have been fulfilled. 43-44 V., c. 12, s. 34, and R. S. Q., 1462.

#### § 9.-Licenses.

#### I. -EXPLORATION AND PROSPECTING LICENSES.

1452. Any person, firm or company may, without a license, prospect and search for mines or ores upon public lands, not already occupied as mining concessions or otherwise.

When any such person, firm or company, may desire to enjoy the benefit of such license, he shall obtain from the Commissioner such license for such purpose, on conforming to the provisions of the following article.

1453. The application for an exploration and prospecting license shall contain as exact a description as possible of the land required, to the satisfaction of the Commissioner and shall be accompanied by the following fees, as the case may be:

 If the mine is upon private lands, two dollars for every hundred acres; every less number of acres to count as one hundred;

2. If the mine is upon Crown lands;

- (a) In surveyed territory, five dollars for every hundred acres; every less number of acres to count as one hundred;
- (b) In unsurveyed territory, five dollars for each square mile.

Such license is valid for three months and may be renewed. 43-44 V., c. 12, s. 22; 47 V., c. 22, ss. 4 and 5, and R. S. Q., 1446 and 1447.

1454. The applicant for an exploration and prospecting license shall furnish good and sufficient security, subject to the approval of the Commissioner, to answer for all losses and damages that he may cause to the proprietor of the soil in making such searches or explorations.

47 V., c. 22, s. 5, and R. S. Q., 1448.

1455. Whoever, under such license, searches and prospects as aforesaid, shall make a report to the Commissioner, or to the inspector, of the result of his operations. 47 V., c. 22, s. 5, and R. S. Q., 1449.

1456. The holder of such license may afterwards purchase such mine, by paying the prices mentioned in article 1444 and by conforming to the present law, and also to the regulations passed in virtue thereof; the whole, however, subject to the right of preference granted to the proprietor of the soil, to be himself, to the exclusion of all others, the purchaser of the mines and minerals discovered, or which might be afterwards discovered in the soil under his property.

#### II. - MINING LICENSES.

#### 1.-Mining Without License Forbidden..

1458. Every person is prohibited, under pain of the fines and penalties mentioned in article 1526, for mining in any mine, either upon public or private lands, when the mining rights belong to the Crown, without having previously purchased

the same, in virtue of the present law, or without having obtained, to that effect, a mining license, and paid the fee and rent required by article 1461. 43-44 V., c. 12, s. 47, and R. S. Q., 1475.

1459. Every person, firm or company, is further prohibited, under the penalties mentioned in article 1528, from commencing mining operations without having given notice in writing, without delay, to the inspector, according to the form of Schedule F, containing the name, the description of the land and the place of domicile of such person, firm or company. 43-44 V., c. 12, s. 48, and R. S. Q. 1476.

#### 2. Form of Mining Licenses.

1460. There are two descriptions of licenses for mining, known as follows, to wit:

- 1. Private lands' license, where the mining rights belong to the Crown;
- 2. Public lands' license.

The first is made in the form of Schedule A of this law, and the second in the form of Schedule B. 43-44 V., c. 12, s.50, and R. S. Q., 1478.

#### 3.—Granting and Duration of Licenses.

- 1461. Mining licenses are granted on payment of a fee of five dollars, and of an annual rental of one dollar per acre.
- Every such license is valid for one year from the date of its issue, and is transferable only with the consent of the Commissioner.
- 3. It cannot be granted for an extent of over two hundred acres in superficies, unless the Lieutenant Governor in Council otherwise decides, in virtue of article 1580.
- 4. The licensee may, before the expiry of his license, and not later than ten clear days thereafter, renew such license, on payment of a like fee of five dollars, or of any such other sum, as may be determined by law, at the time of its issue, and of an annual rental of one dollar per acre.
- 5. No such mining license can be renewed except upon payment of the said fee and of the said annual rental.
- 1462. It shall be lawful for the Lieutenant Governor in Council whenever he deems it expedient, to require the payment of the royalty, in lieu and stead of fees for a mining license and of an annual rental as aforesaid, except, however, in places in this Province in which the royalty due to the Crown under letters-patent is paid by means of fees for mining licenses. 43.44 V., c. 11, s. 52; 47 V., c. 22, ss. 9 and 10, and R. S. Q., 1480.
- 1463. Every inspector is bound to keep a book in which the licenses are registered, and he must further enter therein, upon notice given under articles 1492 and 1493, the names of the applicants for a license, the description of mining lands staked out by them under the provisions of article 1491, and the date of the choice of such land. 43-44 V., c. 12, s. 43, and R. S. Q., 1471.
- 1464. Such book is to be open to the inspection of any one desiring to examine the same, upon payment of a fee of twenty cents to the inspector. 43-44. V., c. 12, s. 43, and R. S. Q., 1471.

## 4.-Powers of Licensees on Private Lands.

1465. Every holder of a private lands' license is authorized to search on any private lands, whenever such private person voluntarily conseats or is compelled thereto under the provisions of the following articles. 43-44 V., c. 12, s. 53, and R. S. Q., 1481.

#### 5.—Arbitration for Mining on Private Lands.

1466. Every person, who desires to mine on the lands of a private person, must first cause to be served a notice in writing, according to the form of Schedule C of this law, stating:

- 1. That he intends to mine on the lands of such private person;
- 2. That he is ready to pay the damages arising from such mining operations, to be assessed by mutual agreement. 43-44 V., c. 12, s. 55, and R. S. Q., 1483.

1467. The notice shall give a delay of one month, from the date of the service, to the said private person, to answer and make such agreement, if present, and if absent from the Province, double delay, and in the latter case the notice shall be inserted in French and English, three times in a newspaper of the district, if there is such newspaper, if not, in a newspaper of an adjoining district. 43-44 V., c. 12, s. 56, and R. S. Q., 1484.

1468. Whenever a private person refuses to come to a mutual understanding for mining on his land, the petitioner may then cause a plan of the land, absolutely necessary for his mining operations, to be made by a sworn land surveyor, who, for that purpose, is authorized to enter upon the said property with his employees, and cause to be served upon the said private person another notice, according to the form of schedule D of this law, containing:

- 1. A description of the land to be taken for mining purposes;
- 2. A copy of the land surveyor's plan;
- 3. A declaration that he is ready to pay a certain sum, in money or rent, as the case may be, as a compensation for the said land or damages, and
- 4. The name of a person whom he appoints as his arbitrator, if his offer is not accepted, also a demand upon the said private person to appoint and declare the name of his arbitrator. 43-44 V., c. 12, s. 58, and R. S. Q., 1486.

1469. Every such private person may, however, within the delays aforesaid, take out a mining license to mine his land, in conformity with the present law; provided, however, that he has not divested himself of his right of pre-emption in favor of a third person. 43-44 V., c. 12, s. 57, and R. S. Q., 1485.

1470. The delay to answer such notice is ten clear days, if the opposite party is present in this Province. 43.44 V., c. 12, s. 59, and R. S. Q., 1487.

1471. If the opposite party is absent from the Province, or is unknown, then, upon a petition addressed to the inspector of the mining division in which the land is situated, accompanied by a return of service, certifying that the said person is absent from the Province, and could not be found therein, the said inspector orders under his signature, that the notice, drawn up according to the form of schedule D of this law,

be inserted, three times in the French and English languages, during ten days, in a newspaper published in such district, if there is such newspaper, if not, then in a newspaper of a neighboring district. 43-44 V., c. 12, s. 59, and R. S. Q., 1487.

1472. The answer, to be given to the said notice, is made in terms of the form of schedule E of this law. 43-44 V., c. 12, s. 59, and R. S. Q., 1487.

1473. If, during the ten days after the service of the notice, or the eight days following the last publication (as the case may be), the opposite party does not inform the petitioner that he accepts his offers, or does not give the name of the arbitrator appointed by him, then the inspector of the mining division, upon application of the said petitioner, appoints a competent person to be sole arbitrator, to determine the compensation which the opposite party has a right to receive. 43-44 V., c. 12, s. 60; 47 V., c. 22, s. 17, and R. S. Q., 1488.

1474. If the opposite party, during the above prescribed delay, notifies to the petitioner the name of the arbitrator whom he has chosen, the two arbitrators jointly name a third. 43-44 V., c. 12, s. 61, and R. S. Q., 1489.

1475. Such arbitrators appointed by the parties must, within eight days after the opposite party has made known the name of his arbitrator, meet to agree upon the choice of a third. 43-44 V., c. 12, s. 61, and R. S. Q., 1489.

1476. If the two arbitrators cannot agree upon the choice of a third, the inspector is bound, upon application of any of the parties, notice of at least two clear days having been previously given to the other, to appoint such third arbitrator himself. 43-44 V., c. 12, s. 61, and R. S. Q., 1489.

1477. The arbitrators or two of them, or the sole abritrator, after having taken an oath before a justice of the peace of the district, or before the inspector of the mining division, in which such land is situated, to faithfully and impartially fulfil the duties of their office, immediately proceed to establish the compensation to be paid by the petitioner, as the majority may decide; and the award of the arbitrators or of the sole arbitrator, as the case may be, is final and without appeal. 43-44 V., c. 12, s. 62, and R. S. Q., 1490.

1478. No proceedings can be commenced by the arbitrators before a sum of fifty dollars is deposited with the inspector of the mining division, to defray the costs of the arbitration, and a certificate of the inspector be delivered to them certifying such deposit.

The arbitrators may require the deposit of any other sum deemed necessary during the proceedings. 43-44 V., c. 12, s. 62, and R. S. Q., 1490.

1479. No award can be given, and no official act done by the majority of the arbitrators, unless at a meeting of which the other arbitrator has received notice, at least two clear days before, of the time and place at which such meeting is to be held.

The service of a notice on the parties is not necessary. 43-44 V., c. 12, s. 63, and R. S. Q., 1491.

1480. In deciding upon the value or the compensation to be paid, the arbitrators are authorized and required to take into consideration the inconveniences, loss or

damages arising from the fact that a third party takes possession or makes use of the land for mining purposes. 43-44 V,, c. 12, s. 64, and R. S. Q., 1443 and 1492.

1481. If the arbitrators are not satisfied with the plan drawn by the land surveyor, as mentioned in article 1468, they may cause another to be made, at the cost of the petitioner, by any other land surveyor, to whom they have a right to give the necessary instructions. 43-44 V., c. 12, s. 65, and R. S. Q., 1493.

1482. The arbitrators, in proceeding with such arbitration, must allow only the land, strictly requisite for mining purposes, which can, in no case, exceed fifteen acres in superficies, over and above the land deemed necessary, on the same property, for right of way with horses and vehicles to and from the nearest highway. 43-44 V., c. 12, s. 66, and R. S. Q., 1494.

1483. The costs are paid by the petitioner, except however those of the arbitrator of the opposite party, which are paid by him, if the award does not allow him a higher compensation than that offered before the arbitration.

In all cases, the costs are taxed by the inspector of the mining division. 43-44 V., c. 12, s. 67, and R. S. Q., 1495.

1484. The arbitrators may swear the parties and their witnesses, and, in their discretion, interrogate them under oath or solemn affirmation. 43.44 V., c. 12, s. 68, and R. S. Q., 1496.

1485. In the case of a sole arbitrator, if the latter dies before giving his award, or if he becomes ill, or refuses, or neglects to act, within a reasonable delay, the inspector, upon satisfactory proof thereof, appoints another in his stead; but the latter arbitrator cannot recommence or repeat any of the previous proceedings. 43-44 V., c. 12, s. 69, and R. S. Q., 1497.

1486. When the award of the arbitrators is given, the amount of the damages awarded and costs must be paid into the hands of the inspector of the mining division having jurisdiction. 43-44 V., c. 12, s. 70, and R. S. Q., 1498.

1487. The inspector must give a receipt for the sums so paid; but no work shall be commenced, without the express permission of the inspector, or before the amount of the compensation has been paid or lawfully tendered to the private person or to the proprietor of the soil. 43-44 V., c. 12, s. 71; 47 V., c. 22, s. 18, and R.S.Q., 1499.

1488. The amount of the compensation, and the costs so paid, are afterwards distributed, within the shortest possible delay, by the inspector to the persons entitled thereto. 43-44 V., c. 12, s. 72, and R. S. Q., 1500.

1489. Every petitioner, as aforesaid, may also, by following the procedure above set forth, obtain from neighboring proprietors and others, the right of way over their lands with horses and vehicles, and the right to make the works necessary thereon for conveying the water required by him for the better working of his mining lands; provided however, that he does not apply for any thing which might have the effect of turning the course of any spring, river or stream, so as to deprive the inferior riparian proprietors of the use of such spring, river or stream. 43-44 V., c. 12, s. 73, and R. S. Q., 1501.

1490. The preceding article is applicable to every person who works a mine of any kind in this Province. 43-44 V., c. 12, s. 73, and R. S. Q., 1501.

# Miscellaneous Provisions Respecting Applicants for, and Holders of Licenses, and Persons Working Mines.

1491. Every applicant for a license to mine upon public lands, has a right to plant a wooden picket at each corner of the lot for which he desires to obtain such license. 43-44 V., c. 12, s. 71, and R. S. Q., 1504.

1492. Every such applicant, after having staked out the location of his land in the manner determined in the preceding article, is bound to give written notice thereof, without delay, to the mining inspector, in the form of schedule F of this law. 43-44 V., c. 12, s. 81, and R. S. Q., 1508.

1493. Such notice shall give the name of the applicant, indicate the place where the land is situated, contain a complete designation and description of the land, and mention where such applicant elects his domicile, under the penalties mentioned in article 1528. 43-44 V., c. 12, s. 18, and R. S. Q., 1508.

1494. The discoverer of a new mine on public lands is entitled to a free mining license, in the form of schedule J of this law, valid for twelve months for the area allowed by article 1461, or by any regulations which may be issued under it, and in force when such discovery is made; provided that such discovery has been immediately reported, in writing, to the inspector of the mining division. 43-44 V., c. 12, s. 83, and R. S. Q., 1510.

1495 Any one who does not immediately report such discovery, shall be deprived, for the space of one year, of the right to mine on public lands. 43-44 V., c. 12, s. 83, and R. S. Q., 1510.

1496. No person is considered to be the discoverer of a new mine, unless the place of the alleged discovery is in a region unknown as a mining region, or at least at a distance of thirty miles from the nearest mine. 43-44 V., c. 12, s. 84, and R.S.Q., 1511.

1497. Every person holding a mining license, upon renewing the same, is bound, under penalty of the refusal of such renewal, to make to the inspector of the mining division, in addition to the annual statement which he is bound to furnish in virtue of the following article, a full and true statement, under oath, of the work performed, and of the minerals obtained by him, during the term of such license, which statement may be entered upon the expiring license. 43-44 V., c. 12, s. 86, and R.S.Q., 1513.

1498. Every person working a mine must furnish, during the month of January, every year, a sworn statement of his operations for the previous year, containing the quantity of mineral extracted, its value at the mine, and the number of workmen employed, as also a statement giving the names of persons killed or wounded in working the mines.

1499. No title to a mining concession or license shall, without the formal consent of the proprietor of the soil, give a right to mine or to open pits or galleries, or to erect machines or stores, in fields, yards or gardens, or upon lands close to dwelling

houses, or boundary fences within a distance of three hundred feet from such fences or dwellings, nor even to enter such yards or habitations. 43-44 V., c. 12, s. 76, and R. S. Q. 1444 and 1503.

1500. Every person who prospects or mines for minerals upon lands adjoining a mining division, is subject to the provisions of this law, as if he worked within the limits of such mining division. 43-44 V., c. 12, s. 98, and R. S. Q., 1525.

1501. Every licensee, under this law, is bound, under the penalties mentioned in article 1538, whenever required so to do, to exhibit his license to the inspector of the division, or to any constable or peace officer deputed by the said inspector, and to prove to the satisfaction of every such officer, making such demand, that the license which he holds is in force. 43-44 V., c. 12, s. 99, and R. S. Q. 1526.

1502. Every licensee is bound, under the penalties mentioned in article 1539, to allow the inspector of the mining division, or any constable or other peace officer, deputed by the said inspector, to enter upon the lands which he works, and to afford them all necessary facilities and assistance for that purpose. 43-44 V., c. 12 s. 100 and R. S. Q., 1527.

# III. - MILL OR MACHINE LICENSE.

### I.-Price of License.

1503. Every person who desires to employ or make use of any mill or machinery, other than those worked by hand, for crushing quartz or reduction of quartz, or the obtaining of gold and silver therefrom, by crushing, stamping, amalgamating or otherwise, is required, under the penalties mentioned in article 1535, to obtain beforehand a special license therefor, from the inspector of the mining division, upon payment of a fee of five dollars.

Such license is in the form of schedule H of this law. 43-44 V., c. 12, s. 90, and R. S. Q., 1517.

# 2. -- Duties of Mill or Machine Owners.

1504. Every licensed mill or machine owner, as aforesaid, is required, under the penalties mentioned in article 1536, to keep an account book in which he is bound to enter a clear and distinct statement of all quartz crushed, reduced or amalgamated by such mill or machine, and also the following particulars:—

 The name of the owner or owners of each distinct parcel or lot of quartz crushed;

- 2. The weight of each such parce! or lot;
- 3. The date of the crushing of the same;
- 4. The actual yield in weight of mineral obtained from each such parcel or lot;
- 5. The description of the mining land worked. 43-44 V., c. 12, s. 91, and R. S. Q., 1518.

1505. Every owner of a licensed mill or machine is bound, under the penalties mentioned in article 1536, to furnish, monthly, to the inspector of the mining division, a return under oath, compiled from the book containing the aforesaid statements and details for each and every day of the month then last past, together with such other information as the inspector or the Lieutenant-Governor in Council may require. 43-44 V., c. 12, s. 92, and R. S. Q., 1519.

# § 10.—Special Provisions Respecting Mining.

I. - PARTY WALLS OR PASSAGES.

1506. A party wall or passage, at least three feet thick, shall be left between each holding worked as well on public as on private lands; which said party wall or passage is to be used in common by all parties as a mode of access to the stream, where one exists; and no one shall obstruct such party wall or passage by throwing soil, stones or other material thereon, under the penalties mentioned in article 1530. 43-44 V., c. 12, s. 93, and R. S. Q., 1520.

1507 Any person interested may, at any time, remove a party wall or passage, as aforesaid, if he thinks it necessary, but he shall, if required so to do, construct a new mode of access to the water, offering the same facilities as an approach as the party wall or passage so removed, under the penalties enacted in article 1531; but such removal cannot be effected without the written permission of the inspector of the mining division, who shall summarily decide, after hearing the adverse party, or in his absence, if he has been duly notified. 43-44 V., c. 12, s. 94; 47 V., c. 22, s. 21, and R. S. Q., 1521.

# II. - DAMAGES RESULTING FROM MINING OPERATIONS.

1508. No person working mines shall cause any damage or injury to the occupant of any other mining land, by throwing earth, clay, stones or other material upon such other land, or by causing or allowing any water which may be pumped or baled, or may flow from his land, to flow into or upon such other land, under the penalties mentioned in article 1532, over and above the damages caused. 43-44 V., c. 12, s. 95, and R. S. Q., 1522.

### III. - WATER-COURSES AND EXCAVATIONS.

1509. Every miner who makes a pit, shaft or any excavation whatever, to a depth of four feet and over, is bound, under the penalties mentioned in article 1537, to enclose the same with a fence, at least four feet in height, if he discontinues working the same for a period of eight days. 43-44 V., c. 12, s. 97, and R. S. Q., 1523.

1510. All owners of claims and mining locations, bounded by water courses or rivers, upon public as well as upon private lands, may make use of such water-courses or rivers in working their respective claims or locations, but without hindering each other, subject in all cases to the provisions of article 1489, if they apply. 43-44 V., c. 12, s. 96, and R. S. Q., 1524.

1511. Every dispute, arising between the parties on this subject, is settled and decided by the inspector of the mining division; and whosoever disobeys the order of the inspector is liable to the penalties mentioned in article 1533. 43-44 V., c. 12, s. 96, and R. S. Q., 1524.

### § II.—Inspectors and other Officers.

#### I. - APPOINTMENT.

1512. The Lieutenant-Governor in Council may, on the recommendation of the Commissioner, appoint all inspectors, policemen or police force and other officers (ex-

cept constables) deemed necessary for the carrying out of the present section, fix their rank and salaries, and prescribe their duties not formally herein prescribed. 43-44 V., c. 12, s. 36, and R. S. Q., 1464.

- 1513. The inspectors must be mining engineers, possessing sufficient knowledge of mineralogy and metallurgy, and have exercised their profession during at least five years.
- 1514. The inspectors may be appointed for one or more mining divisions, as the Lieutenant-Governor in Council thinks proper, under the name of "Inspector for the mining division of (name of the division) or for the mining divisions of (name of the divisions)," as the case may be. 43-44 V., c. 12, s. 37, and R. S. Q., 1465.
- 1515. If, in any mining division, no inspector has been appointed, or if there is one, and he is unable, for any reason whatsoever, to perform the duties of his office, or, if such office is vacant, the Commissioner may order an officer of his department or any other competent person to temporarily perform the duties of inspector in such division. 43-44 V., c. 12, s. 38, and R. S. Q., 1466.
- 1516 The policemen or police force are subject to the regulations established by the Lieutenant-Governor in Council; and such policemen and members of the police force so appointed have, while they are in office, all the powers and immunities of constables and peace officers, and all such extraordinary powers and authority as the Lieutenant-Governor in Council may confer on them. 43-44 V., c. 12, s. 39, and R. S. Q., 1467.
- 1517. They may also be employed in such duties as the Lieutenant-Governor may, from time to time, determine. 43-44 V., c. 12, s. 39, and R. S. Q., 1467.
- 1518. All inspectors and other officers appointed under this law are under the general control and management of the Commissioner. 43-44 V., c. 12, s. 35, and R. S. Q., 1463.

#### II. -POWERS AND DUTIES.

- 1519. Every inspector or other officer who receives public moneys, under the present law, is accountable therefor to the Commissioner, into whose hands he is bound to pay the same, at the dates and in the manner prescribed by the latter. 43-44 V., c. 12, s. 40, and R. S. Q., 1468.
- 1520. In rendering his accounts to the Commissioner, the inspector shall transmit, in addition to the information required, a return showing the sums collected by him, and the names of the persons who have obtained licenses. 43-44 V., c. 12, s. 40, and R. S. Q., 1468.
- 1521. The inspector of a mining division may, with the approval of the Commissioner, from time to time, appoint constables to the number of twelve at most; the persons so appointed are hereby respectively constituted constables and peace officers, for the purpose of this law, for the time and in the mining divisions for which they are respectively appointed.
- 2. The inspector has special control over the constables and police force appointed for his division. 43-44 V., c. 12, ss. 41 and 42, and R. S. Q., 1469 and 1470.

1522. He may give such orders or make such regulations, subject to the approval of the Commissioner, as he may deem expedient, respecting the general government of such officers, their classification, rank and particular services, their distribution, inspection, and place of residence.

He has absolute power, at any time, to suspend them from their functions, and, with respect to constables, to remove them, with the approval of the Commissioner. 43-44 V., c. 12, s. 42, and R. S. Q., 1470.

- 1523. All such constables, while in office, have all the powers, authority, rights, and privileges conferred on the police force of the cities of Montreal and Quebec respectively, by the provisions of sections one and four of chapter first of title seventh of these Revised Statutes. 43-44 V., c. 12, s. 42, and R. S. Q. 1470.
- 1524. Every inspector, constable or peace officer, in a mining division, may, at any time, enter upon private or public lands that are being mined in the said division, and examine the pits, shafts, tunnels, subterranean passages or other mining works or excavations constructed or commenced in any manner whatsoever, and require, from the proprietors of such pits, shafts, tunnels and other mining works, and from their employees, all the facilities and assistance necessary for that purpose. 43-44 V., c. 12, s. 45, and R. S. Q., 1473.
- 1525. No inspector of a mining division, under the penalties mentioned in article 1540, can, at any time, either directly or indirectly, so long as he is in office, take any share, in his own name, or in the name of another for him, in the working of the mines at large in the mining division for which he has been appointed. 43-44 V., c. 12, s. 46, and R. S. Q., 1474.

### § 12.—Penalties.

- 1526. Every person who works a mine in public or private lands, when the claim belongs to the Crown, without having first acquired the same under the present law, or without having first obtained a license and paid the fee and rental required by article 1461, is liable to a fine of two hundred dollars and costs for every contravention, and, in default of payment, to imprisonment for a period not exceeding three months. 43-44 V., c. 12, s. 102, and R. S. Q., 1528 and 1529.
- 1527. Every owner of mining land who sells, cedes, transfers or alienates his mining right, without having given notice to the Commissioner of Crown Lands within thirty days after such sale, transfer or alienation, is liable to a fine of fifty dollars and costs, and, in default of payment, to an imprisonment of three months.
- 1528. Every person who commences mining, or every applicant for a license who has staked out a mining lot, in conformity with article 1491, without having furnished to the inspector the name of the person, the full designation and description of his mining land and declared his place of residence, is liable to a fine not exceeding twenty-five dollars and costs, and, in default of payment, to imprisonment for a period not exceeding one month. 43-44 V., c. 12, s. 103, and R. S. Q., 1530.
- 1529. Every person who, by himself or his agents, employs a woman or girl, or who employs any male child in the working of such mine, contrary to the pro-

visions of article 1548, is liable to a fine not exceeding twenty dollars for each offence and the costs, and, in default of payment, to an imprisonment not exceeding one month.

- 1530. Whosoever obstructs a party wall or passage upon lands worked as mines under this law, by throwing thereon earth, stones or other material, is liable to a fine not exceeding five dollars and costs, and, in default of payment, to imprisonment for a period not exceeding one month. 43-44 V., c. 12, s. 104, and R. S. Q., 1531.
- 1531. Whosoever removes a party wall or passage and does not, if thereunto required, provide another mode of access to the water course, is liable to the penalty mentioned in the preceding article. 43-44 V., c. 12, s. 105, and R. S. Q., 1532.
- 1532. Whosoever, while engaged in mining, causes damage or injury to the occupant of another mining land by throwing earth, clay, stones or other material in and upon such claim, or by causing or allowing any water, which may be pumped or baled or which may flow from his claim, to flow into or upon such land, is liable to a fine not exceeding five dollars and costs, and, in default of payment to imprisonment for a period not exceeding one month. 43-44 V., c. 12, s. 108, and R. S. Q., 1533.
- 1533. Whosoever, in working a mine, does not comply with the decision of the inspector with respect to the use he is to make of a water-course, canal, drain, shoot, or other aqueduct, is liable to a fine not exceeding fifty dollars and costs, and, in default of payment, to imprisonment for a period not exceeding one month. 43-44 V., c. 12, s. 107; 47 V., c. 22, s. 22, and R. S. Q., 1534.
- 1534. Any person found removing or disturbing intentionally, any stake or picket planted under the provisions of this law, is liable to a fine not exceeding ten dollars and costs, and, in default of payment, to imprisonment for a period not exceeding one month. 43-44 V., c. 12, s. 108, and R. S. Q., 1535.
- 1535. Whosoever makes use of any mill or machine, other than those worked by hand, within or near any mining division, for the crushing or reduction of quartz or the obtaining of gold therefrom, by crushing, stamping, amalgamating or otherwise, without a license therefor, is liable to a fine not exceeding one hundred dollars and costs, and, in default of payment, to imprisonment for a period not exceeding two months. 43-44 V., c. 12, s. 109, and R. S. Q., 1536.
- 1536. Every licensed mill or machine owner, or, in the case of an incorporated company, every manager or agent thereof, who omits to enter the statement of any of the details which he is required to enter, in his book, under articles 1504 and 1505, or delays sending in the return which he is bound to make, is liable, for every day of such ommission or delay, to a fine not exceeding twenty dollars and costs, and, in default of payment, to imprisonment for a period not exceeding one month. 43-44 V., c. 12, s. 110, and R. S. Q., 1537.
- 1537. Every person who discontinues working in any pit, shaft or excavation whatsoever of four feet or more in depth, without fencing in the same to a height of at least four feet, is liable, for each offence, to a fine not exceeding fifty dollars and costs, and, in default of payment, to imprisonment for a period not exceeding one month. 43-44 V., c. 12, s. 111, and R. S. Q., 1538.

1538. Every licensee, who, when required so to do, refuses to exhibit his license to the inspector of the mining division, or to any constable or peace officer deputed by such inspector, is liable to a fine not exceeding five dollars and costs, and, in default of payment, to imprisonment for a period not exceeding one month. 43-44 V., c. 12, s. 112, and R. S. Q., 1539.

1539. Every person, engaged in mining upon any land whatever, who refuses to allow the inspector of the division, or any constable or peace officer, authorized by such inspector, to enter, for the performance of their official duties, upon the lands on which he is so working, or, who refuses, when thereunto required, to afford them the facilities and assistance necessary for such purpose, is liable to a fine not exceeding five dollars and costs, and, in default of payment, to imprisonment for a period not exceeding one month. 43-44 V., c.12, s. 113, and R. S. Q., 1540.

1540. Every inspector of mines, who, while he is in office, takes a share in the working of the mines generally, either in his own name or in that of another for him, directly or indirectly, is liable (in addition to dismissal from office, and the nullity of the title or interest which he has obtained) to a fine not exceeding four hundred dollars and costs, and, in default of payment, to imprisonment for a period not exceeding one year, 43-44 V., c. 12, s. 114, and R. S. Q., 1541.

1541. Every witness lawfully summoned, who refuses to appear or to take the oath and to answer, is liable to a fine of five dollars and costs, for every such refusal, or to be imprisoned until he consents to take the oath or affirmation and to answer. 43-44 V., c. 12, s. 115, and R. S. Q., 1542.

1542. Every person, who, knowingly or under reasonable belief that an arrest under this law is to be made, prevents the arrest of any one violating this law, is liable to a fine not exceeding forty dollars, and, in default of payment, to imprisonment for a period not exceeding two months. 43-44 V., c. 12, s. 148, and R. S. Q., 1570.

1543. Every person, contravening this law or any order or regulation made under it, where no other penalty or punishment is imposed, is liable, for every day on which such contravention occurs, continues, or is repeated, to a fine not exceeding twenty dollars and costs, and, in default of payment, to imprisonment not exceeding one month. 43-44 V., c. 12, s. 121, and R. S. Q., 1543.

1544. Every term of imprisonment counts from the day of incarceration. 43-44 V., c. 12, s. 149, and R. S. Q., 1571.

# § 13.-Riots in the Neighborhood of Mines.

1545. The Lieutenant-Governor in Council may, by proclamation, whenever he deems it necessary, declare that section eleventh of chapter eighth of title fourth of these Revised Statutes, respecting riots near public works, shall apply to one or more mining divisions, in so far as its provisions may be applicable; the said section shall have force of law, from and after the date of such proclamation, in the mining division or divisions mentioned in the proclamation. 43-44 V., c. 12, s. 125, and R. S. Q., 1546.

1546. The Lieutenant-Governor in Council may, in the same manner, from time to time, declare the said section to be no longer in force in such mining division or

divisions, and again put the same in force when he deems it advisable. 43-44 V., c. 12, s. 125, and R. S. Q., 1546.

1547. No such proclamation can have any effect within the limits of a city. 43-44 V., c. 12, s. 125, and R. S. Q., 1546.

# § 14. - Protection of Workmen in Mines.

1548. No woman or girl shall be employed in the working of any mine.

No male child under fifteen years shall be employed in the underground works of any mine or quarry.

3. No male child of fifteen years but under seventeen years shall be employed in a mine as above, more than 48 hours per week, said week being considered as beginning at midnight on Sunday and ending at midnight on the following Saturday.

4. No male child of less than twenty years shall be employed in working machinery in or near a mine, with the exception of machinery put in motion by horses or other animals, in which case their driver may be sixteen years of age.

1549. Every proprietor of a mine in operation, who, by himself or his agents, contravenes the provisions of the preceding article, is subject to the penalties mentioned in article 1529.

1550. Regulations may be made by the Lieutenant-Governor in Council, respecting the sanitary condition and safety of the works in mines, so as to protect the life and health of the workmen therein employed.

Such regulations, after their promulgation in the Official Gazette, become law, and a copy of the same shall be posted up in the most conspicuous places of the mine, in conformity with the instructions of the mining inspector.

1551. Every three months the inspector shall make a report to the Commissioner with respect to the fulfilment of the provisions of the present paragraph within the limits of his mining division.

# § 15.-Sale of Intoxicating Liquors near Mines in Operation.

1552. The sale or exchange of intoxicating liquors, withing a radius of seven miles of any mine in operation, is prohibited unless a license to that effect has been obtained from the inspector of the mining division, in conformity with section twelfth of chapter fifth of title fourth of these Revised Statutes, under the penalties set forth in the 893rd and following articles. 43-44 V., c. 12, s. 49, and R. S. Q., 1477.

1553. The inspector of a division has the supervision of those who therein sell intoxicating liquors; he alone may refuse or grant such licenses and cancel the same within such radius of seven miles. 43.44 V., c. 12, s, 49; 45 V., c. 14, s. 1, and R. S. Q., 1477.

# § 16.—Prosecutions.

### I .- LAWS APPLICABLE.

1554. All the provisions of this law, relating to indictable offences or summary convictions, as well as to the proceedings to be adopted in each of such cases, shall be

so interpreted that the Revised Statutes of Canada, chapters one hundred and seventy-four and one hundred and seventy-eight, shall be applicable thereto, as also the provisions of articles 2713 to 2720 of these Revised Statutes. 43-44 V., c. 12, s. 126, and R. S. Q., 1547.

#### II. -IN WHOSE NAME BROUGHT.

1555. Prosecutions for the recovery of royalties due to the Crown, for sums due for the purchase of mining concessions or mining rights, and for mining or exploration licenses, are brought in the name of the Commissioner of Crown Lands, before any court of competent civil jurisdiction, and other prosecutions for contraventions of this law are brought in the name of a complainant or by the collector of provincial revenue for the district in which such offence was committed. 43-44 V., c. 12, s. 127; 47 V., c. 22, s. 23, and R. S. Q., 1548.

# III .- INSPECTOR'S COURT AND JURISDICTION.

1556. Prosecutions for the recovery of fines imposed by this section, or by the regulations made in virtue thereof, for the recovery of fees exigible thereunder, other than those mentioned in the preceding article, and for all contraventions of the provisions thereof, are brought before the inspector of each mining division having jurisdiction. 43-44 V., c. 12, s. 128, and R. S. Q., 1549.

1557. The inspector of each mining division is, *ex-officio*, a justice of the peace for the district which may comprise or include, in whole or in part, the mining division for which he has been appointed, or in which district or portions thereof there may be one or more mining divisions, in which he is bound to perform his duties. 43-44 V., c. 12, s. 129, and R. S. Q., 1550.

1558. It shall not be necessary that the inspector have any property qualification, to allow of his lawfully acting as a justice of the peace. 43-44 V., c. 12, s. 130, and R. S. Q., 1551.

1559. As a justice of the peace, the inspector (except in suits relating to rights or titles to immovable property, in which he must decline to act, if such cases occur,) possesses the jurisdiction, authority, rights and privileges which may be conferred, by the laws then in force, upon any police magistrate, district magistrate, judge of the sessions of the peace, justice of the peace, sheriff or recorder, throughout the whole extent of the territory for which he has been appointed.

2. He decides, in a summary manner, all contestations respecting the dimensions or boundaries of mining lands under mining license, the use of water-courses and the access thereto.

His decision is final and without appeal, in all things within his jurisdiction.

3. He takes cognizance of and finally determines all suits of a purely personal nature, and those affecting movables, between persons or companies engaged in mining, or their agents, or other persons or companies, and *vice versa*; providing the amount in dispute does not exceed twenty-five dollars.

The proceedings are summary. 43-44 V., c. 12, ss. 131 and 132; 47 V., c. 22, s. 24, and R. S. Q., 1553 and 1554.

1560. For the execution of judgments under this law, the proceedings are the same as those in the Circuit Court. 47 V., c. 22, s. 24, and R. S. Q., 1554.

1561. The inspector may:

- 1. By writ of summons, cause defendants to appear before him;
- 2. Summon any person who is pointed out to him as an important witness in a case;
- 3. Condemn a witness to the penalties mentioned in article 1541, whenever he refuses to appear, when lawfully summoned, or to take the oath and to answer;
- 4. Receive and cause to be taken in writing, upon the application of the plaintiff or of the defendant, in his discretion, the depositions of the witnesses then present, and adjourn the case to a future day, which he shall then fix for such purpose;
- \* 5. Determine such complaint, in the presence or absence of the defendant, in a summary manner, upon the evidence given under oath by one or more witnesses, sworn before him, and levy such sum as he may adjudge to be due by such person or company to such laborers or servants, together with such costs as he may deem proper, by a warrant of distress and sale of the defendant's goods and chattels;
- 6. Convict, within his division, upon view, any person for any contravention punishable under the provisions of this law or the regulations made in virtue thereof. 43-44 V., c. 12, ss, 134, 135, 136, 137, 138, 139 and 140, and R. S. Q., 1555, 1556, 1557, 1558, 1559, 1560 and 1561.

### IV. -CLERKS OF INSPECTORS.

1562. The clerks of inspectors of mining divisions are appointed by the Commissioner of Crown Lands, and shall be entitled to the same fees as clerks of commissioners' courts, or clerks of justices of the peace, as the case may be. 47 V., c. 22, s. 25, and R. S. Q., 1562.

#### V.-PROCEDURE.

1563. In any prosecution, instituted under this section, it is not necessary, in the declaration, information, complaint or summons, to allege any negative fact, or any fact which it is the duty of the defendant to prove. 43-44 V., c. 12, s. 143, and R. S. Q., 1565.

1564. Any declaration, complaint or summons may be amended, without costs, if there be any defect in the form thereof, and, upon such amendment, the defendant may obtain a further delay to plead and adduce evidence. 43-44 V., c. 12, s. 144, and R. S. Q., 1566.

1565. It is not necessary, in a complaint, to state the exact day on which the offence was committed; it is sufficient that the day and hour be approximately stated. 43-44 V., c. 12 s. 145, and R. S. Q., 1567.

1566. The fees to which bailiffs, constables and clerks of inspectors of mining divisions are entitled, are those mentioned in articles 2585 to 2592, which fees each is respectively allowed to collect; but, as regards the fees of advocates and other costs, they are taxed in a reasonable and equitable manner, in the discretion of the inspector. 43-44 V., c. 12, s. 146; 49-50 V., c. 34, s. I, and R. S. Q., 1568.

1567. Every service, under this law, is made by a bailiff of the Superior Court, or a constable appointed for the mining division in which the suit is instituted, by leaving a copy, certified by the inspector of the said division, with the defendant personally, or with a reasonable person of his family, at his domicile or place of business. 43-44 V., c. 12, s. 141, and R. S. Q., 1563.

1568. The return of service by a bailiff is made under his oath of office.

That made by a constable is proved by a certificate, sworn before a justice of the peace, or the inspector of the mining division. 43-44 V., c. 12, s. 142, and R. S. Q., 1564.

### VI.-EXECUTION OF JUDGMENTS.

1569. In default of immediate payment of the fine and costs, the inspector may either cause the defendant to be imprisoned at once, or cause the defendant's goods and chattels to be seized and sold to pay the same; and if he have no goods and chattels, or not sufficient goods and chattels, cause him to be imprisoned for the period mentioned in the judgment.

Nevertheless, the defendant may, at any time, obtain his discharge, by paying the fine and costs. 43-44 V., c. 12, s. 147, and R. S. Q., 1569.

1570. No appeal lies from any conviction by or judgment of the inspector, in conformity with the provisions of this law. 43-44 V., c. 12, s. 150, and R. S. Q., 1572.

# § 17.-Miscellaneous Provisions.

### I,-APPLICATION OF DUES, FEES AND FINES.

- 1571. All dues, fees and fines collected under this law, as well as the price of mining concessions, unless otherwise provided, form part of the consolidated revenue fund of this Province. 43-44 V., c. 12, s. 151, and R. S. Q., 1573.
- 1572. Any proportion of such dues, fees and fines may, from time to time, be applied by the Lieutenant-Governor in Council, towards meeting the expenses incurred in carrying out this law. 43-44 V., c. 12, s. 151, and R. S. Q., 1573.
  - 1573. The fines are applied as follows:-
- I. If the fine and costs are wholly recovered in the name of a complainant, after the costs are paid, one half of the penalty belongs to such complainant, and the balance is paid to the Provincial Treasurer;
- 2. If the fine and costs have not been wholly recovered, then, after payment of the costs, the balance is distributed in the proportion indicated in the preceding paragraph. 43-44 V., c. 12, s. 152, and R. S. Q., 1574.
- 1574. The aforesaid distribution is made by the inspector of the mining division himself. 43-44 V., c. 12, s. 143, and R. S. Q., 1575.

### II. -- GEOLOGICAL EXPLORATIONS.

1575. The Commissioner of Crown Lands may, from time to time, and so often as he may deem advisable, cause geological explorations or other searches to be made, in order to ascertain what lands contain ores or minerals of any kind. 43-44 V., c. 12, s. 156, and R. S. Q. 1578.

1576. He may, at the same time, cause to be surveyed, and boundaries and limits set to mining concessions, in localities which are not yet subdivided, and in his discretion, cause each lot to be marked out in accordance with the meaning of this law. 43-44 V., c. 12, s. 156, and R. S. Q., 1578.

# III. -- SALE OF LANDS, AND RESERVES OF MINING LANDS.

1577. Lands sold by the Crown for the working of mines in general, shall be sold in conformity with the provisions of this law. 43-44 V., c. 12, s. 154, and R. S. Q., 1576.

1578. The Commissioner may, when he sees fit, reserve and withhold from sale, for colonization purposes, lands in which the existence of mines, which may be worked, has been established, with the object of selling them, at a suitable time, as mining concessions. 43-44 V., c, 12, s. 157, and R. S. Q., 1579.

# IV. - VALUATION OF TAXABLE MINING LANDS.

1579. In making the valuation of taxable mining lands in a municipality in which there exists an immovable property, containing a mine which is being worked, the valuators shall, up to the 24th July, 1900, value such immovable, without taking into consideration the increased value arising from the existence of such mine, and minerals, ores, pits, shafts, excavations, tunnels, mills, machines and other buildings, structures and dependencies, used or to be used exclusively for the working of such mine. 43-44 V., c. 12, s. 122, and R. S. Q., 1544.

# V. -- REGULATIONS BY THE LIEUTENANT-GOVERNOR.

1580. The Lieutenant-Governor in Council may, from time to time, make any regulations which he may deem necessary or expedient:—

- For diminishing or increasing the size of lands for which mining licenses are granted under this law, or for altering the shape thereof;
- For altering the price, terms and conditions of mining licenses, and for increasing the price of mining concessions;
- 3. For reserving land found to be rich in mines and minerals, or for withdrawing them temporarily from sale;
- 4. For classifying in one of the two categories of paragraph II of article I42I such ores and minerals which are not therein specially named, or for changing the category of those already therein named;
- 5. For the opening, construction, maintenance and use of the shafts, conduits, sluices, through or upon claims or mining concessions, or on lands under mining license, to facilitate the carriage and passage of water for mining purposes;
- 6. For erecting into mining divisions any part of the Province which he may deem proper, for enlarging or diminishing, from time to time, such divisions, or for abolishing them at any time he may consider necessary;
- 7. For establishing and maintaining roads through mining divisions, and generally for the better carrying out of the provisions of the present law.

All such regulations, after being published in the Quebec Official Gazette, shall have force of law. 43-44 V., c. 12, s. 124; 49-50 V., c. 30, s. 1, and R. S. Q., 1546.

### § 18.-Final Provisions.

1581. The Commissioner shall submit, with his annual return to the Legislature, a statement respecting mines in this Province. 43-44 V., c. 12, s. 159, and R. S. Q., 1581.

1582. The forms 1, 2, 3, 4, 5, 6 and 7 of the present law, or any other forms to the same effect, may be employed whenever deemed necessary. 43-44 V., c. 12, s. 163, and R. S. Q., 1582.

- 2. The Acts 54 Victoria, chapters 15 and 16, are hereby repealed.
- 3. The present Act shall not affect any promises of sale of mining concessions which may have been made, under the provisions of the Act 54 Victoria, chapter 15, for a greater extent than that authorized by the present law, nor shall it affect any acquired rights.
  - 4. The present Act shall come into force on the day of its sanction.

# THE MINES ACT

1892.

ONTARIO.

Assented to 14th April, 1892.

# INDEX OF CONTENTS.

### Part I-General Provisions.

Interpretation Clauses, s. 2. Royalties on Ores or Minerals, s. 3, 4, 5. Regulations, s. 6. Minerals on Crown Lands, s. 7, 8, 9.

# Part 11-Mining Locations.

Form and Price of Locations, s. 10, 11, 12.
Tenure of Locations, s. 13, 14, 15, 16.
Reservation of Timber, s. 17, 18.
Surface Rights and Mining Rights, s. 19, 20, 21.
Bureau of Mines, s. 22, 23, 25, 27.
Mining Divisions and Inspectors of, s. 24, 25, 26.
Local Officers or Agents, s. 28.

# Part III-Mining Claims.

Miner's License, s. 29, 30.
Staking out Claims by Licensees, s. 31, 32, 33.
Forfeiture of claims, s. 34, 35, 36.
No person to occupy more than one Claim unless a Discoverer of new vein, s. 37, 39, 40.
License to be exhibited, s. 38.
Party Walls, s. 41, 42.
Licensees not to damage other Claims, s. 43
Provision in case of Claim being unworkable, s. 44.

Offences and Penalties, s. 45, 46, 47, 48, 49, 50.

Application of Fees and Fines, s. 51.

Mode of Trial for Offences, s. 52.

# Part IV-Mining Regulations.

Boys under 15 and Girls and Women not

Limitations of this Part, s. 53.

to be employed, s. 54.

Regulations for employment of male young persons, s. 55, 56, 57. Penalty for employment of persons contrary to Act, s. 58. Payment of wages prohibited at public houses, s. 59. Annual report of Statistics, s. 60. Notice of Accidents to be sent to Bureau of Mines, s. 61. Notice of opening or abandonment of Mine or change of ownership to be given to Inspector, s. 62. Fencing of abandoned Mine, s. 63. Inspector not to be interested in Mines, s. 64 Powers of Inspector, s. 65. Plans to be produced to Inspector, s. 66. Reports of Inspector, s. 67. Penalties for Offences, s. 69, 70. Prosecution for Offences, s. 71, 72, 73. General Rules to be observed in every Mine, s. 74. Punishment for Defacing Notices, s 75.

Repealed Statutes, s, 76.

# The Mines Act 1892.

Her Majesty, by and with the consent of the Legislative Assembly of the Province of Ontario, enacts as follows:

I This Act may be cited as The Mines Act 1892.

# Part I-General Provisions.

#### INTERPRETATION CLAUSES.

- 2. Where the following words occur in this Act, and in Orders in Council or Regulations under it, they shall be construed in the manner hereinafter mentioned unless a contrary intention appears:—
  - 1. "Mine" includes every shaft in the course of being sunk, and every adit, level and inclined plane in the course of being driven for commencing or opening any mine, or for searching for or proving minerals, and all the shafts, levels, plains, works, machinery, tramways and sidings, both below ground and above ground, in and adjacent to a mine, and any such shaft, level and inclined plane belonging to any mine to which this Act applies, together with all rocks, soils or strata containing any ores or minerals, and all places where the work of mining may be carried on.
  - 2. The verb "mine" and the participle "mining" shall mean and include any mode or method of working whatsoever whereby the soil or earth or any rock, stone or quartz may be disturbed, removed, carted, carried, washed, sifted, smelted, refined, crushed or otherwise dealt with for the purpose of obtaining any metal or metals therefrom, whether the same may have been previously disturbed or not.
  - "Mining division" shall mean and include any tract of country declared to be a mining division within this Act.
  - 4. "Crown lands" shall mean and include all crown lands, school lands or clergy lands not in the actual use or occupation of the Crown, or of any public Department of the Government of the Dominion of Canada or of this Province, or of any officer or servant thereof, and not under lease or license of occupation from the Crown or the Commissioner of Crown Lands, and as to which no adverse claim exists which is subsequently recognized by the Commissioner of Crown Lands.
  - 5. "Surface rights" shall mean lands granted, leased or located for agricultural or other purposes and in respect of which the ores, minerals and mines thereupon or under the surface thereof are by statute, the patent or lease, or otherwise, reserved to the Crown.

- "Mining rights" or "mineral rights" shall include the right to the ores, minerals and mines upon or under or connected with the surface rights.
- 7. "Party wall" shall mean a bank of earth or rock left between two excavations.
- 8. "Shaft" includes pit, and "plan" includes a map and section, and a correct copy or tracing of an original plan as so defined.
- 9. "Machinery" includes steam or other engines, boilers, furnaces, stampers or other crushing apparatus, winding or pumping gear, chains, trucks, tramways, tackle, blocks, ropes or tools, and all appliances of whatsoever kind used in or about or in connection with the mine.
- 10. "Owner" when used in relation to any mine means any person or body corporate who is the immediate proprietor or lessee, or occupier of any mine, or of any part thereof, and does not include a person or body corporate who merely receives a royalty, rent or fine from a mine, or is merely the proprietor of a mine subject to any lease, grant or license for the working thereof, or is merely the owner of the soil and not interested in the minerals of the mine.
- 11. "Agent" when used in relation to any mine means any person having, on behalf of the owner, care or direction of any mine, or of any part thereof, and includes the words "manager" and "superintendent."
- 12. "Inspector" includes any inspector appointed under this Act, and whether for a mining division or any part thereof or for the Province. R. S. O. 1887, c. 31, s. 2; 53 V., c. 10, s. 3.

# Royalties on Ores or Minerals.

- 3. All royalties, taxes or duties which by any patent or patents issued prior to the 4th day of May, 1891, have been reserved, imposed or made payable upon or in respect of any ores or minerals extracted from the lands granted by such patents, and lying within this Province, are hereby repealed and abandoned; and such lands, ores and minerals shall henceforth be free and exempt from every such royalty, tax or duty; and all reservations of gold and silver mines contained in any patent issued prior to the date aforesaid, granting in fee simple land or lands situate within this Province, are hereby rescinded and made void, and all such mines in or upon such lands shall be deemed to have been granted in fee simple as part of such lands and to have passed with such lands to the subsequent and present proprietors or owners thereof in fee simple; but the provisions of this section shall not be construed to apply to lands patented under the *The Free Grants and Homesteads Act.* R. S. O. 1887, c. 31, s. 3, 4.
- 4.—(1) All ores and minerals mined, wrought or taken from lands located, sold and granted or leased by the Crown on or after the 4th day of May, 1891, shall be subject to a royalty to the Crown for the use of the Province, to be reckoned at the following rates, whether such royalty be reserved in the grant, patent or lease, or not;
  - a. Silver, nickel, or nickel and copper, three per cent.

- b. Iron ore, not exceeding two per cent.
- All other ores, such royalty as shall be from time to time imposed by Order in Council, not exceeding three per cent.

Nevertheless it is provided that the royalty hereby reserved shall not be imposed or collected upon any ores mined, wrought or taken until after seven years from the date of the patent or lease. No higher rate of royalty shall be levied upon ores and minerals taken from land than that provided for by the statute in force at the time of the sale or lease of such land.

- (2) All royalties shall be calculated upon the value of the ores or minerals at the pit's mouth, less the actual cost of labor and explosives for mining and raising the same to the surface, and shall be payable at such time and times and the values shall be fixed and ascertained in such manner as shall be provided by regulation to be made by the Lieutenant-Governor in Council in that behalf. 54 V., c. 8, s. 3.
- (3) Where a prospector or explorer who originally discovers valuable ore or mineral on or in a vein or lode at least three miles from the nearest known mine or discovery on the same vein or lode, or in or upon a vein or lode theretofore unknown or undiscovered at a distance of one mile from any other known or discovered mine, lode or vein, and in the patent, grant or lease whereof such prospector or explorer is described as the original discoverer, the grantee or lessee, his executors, administrators or assigns shall be exempted from paying royalty on any part of the ore, produce or profit of such mine to the Province for a term of fifteen years, to be computed from the date of such patent, grant or lease; provided nevertheless that it shall be incumbent upon the applicant to show,
  - (a) That the discovery was made after the coming into force of this Act and that the application for a grant or lease was made to the Department within one month from the time of the alleged discovery;
  - (b) Or that the discovery was made since the 4th day of May, 1891, and that application for a grant or lease has been heretofore made to the Department or was made within one month from the coming into force of this Act.
- 5. The Lieutenant-Governor in Council may by regulation provide that the ores of any mine taken or to be taken out by way of experiment and for the purpose of ascertaining the quality and value of the mineral and mine shall be free from royalty upon the recommendation of the Director of Mines. 54 V., c. 8, s. 4.

# Regulations.

6.--(1) The Lieutenant-Governor in Council may from time to time make such regulations as he deems necessary or expedient for the appointment of Arbitrators or Mining Boards to hear and determine appeals from the decisions of Inspectors of divisions; for the prescribing, defining and establishing the powers, duties and mode of procedure of the Arbitrators or Mining Boards; for the opening, construction maintenance and using of roads through or over mining claims, mining locations or lands hereafter sold as mining lands; and for the opening, construction, maintenance and using of ditches, aqueducts or raceways through or over such claims, locations or lands

for the conveyance and passage of water for mining purposes, and generally for the purpose of carrying out this Act; and such regulations, after publication in the *Ontario Gazette*, shall have the force and effect of law. R. S. O. 1887, c. 31, s. 35.

(2) Any regulations made under this Act by the Lieutenant-Governor in Council shall, if made when the Legislative Assembly is sitting, be laid upon the table of the House during the then session, and if made at any other time shall be laid upon the table of the House within fifteen days from the beginning of the next session thereof. 54 V., c. 8, s. 11.

#### MINERALS ON CROWN LANDS.

- 7. Any person or persons may explore for mines or minerals on any Crown lands, surveyed or unsurveyed, and not for the time being marked or staked out and occupied as hereinafter mentioned. R. S. O. 1887, c. 31, s. 6.
- 8. Crown lands supposed to contain ores or minerals may be sold as mining lands, or may when situate within a mining division be occupied and worked as "mining claims" under miners' licenses, as hereinafter provided. R. S. O. 1887, c. 31, s. 7.
- Such lands so sold when situate in unsurveyed territory, or in townships surveyed into sections or lots, shall be sold in blocks to be called "mining locations."
   R. S. O. 1887, c. 31, s. 8.

# Part II-Mining Locations.

### FORM AND PRICE OF LOCATIONS.

- 10. Mining locations under this Act shall conform to the following requirements:
  - I. In the unsurveyed territory within the districts of Algoma, Thunder Bay and Rainy River, and that part of the district of Nipissing which lies north of the French River, Lake Nipissing and the River Mattawa, every regular mining location shall be rectangular in shape, and the bearings of the outlines thereof shall be due north and south and due east and west astronomically; and such location shall be of one of the following dimensions, namely, eighty chains in length by forty chains in width, containing three hundred and twenty acres, or forty chains square containing one hundred and sixty acres, or forty chains in length by twenty chains in width, containing eighty acres, or twenty chains in length by twenty chains in width, containing forty acres.
  - 2. Where a mining location in the unsurveyed lands in the territory aforesaid borders upon a lake or river a road allowance of one chain in width shall be reserved along the margin of the lake or river, and the width of the location shall front on the road allowance, and the bearings of the other outlines of the location shall be due north and south and due east and west astronomically, and the location shall otherwise conform to the requirements of the preceding sub-section as nearly as the nature of the land will admit. But the Commissioner of Crown Lands may, where in his opinion the public interests will not be prejudiced, specially direct that such reservation shall not be made in the case of any island or islands which contain not more than thirty acres.

- 3. In the townships in the said territory surveyed or hereafter to be surveyed into sections or lots every mining location after such survey shall consist of a half, a quarter, an eighth, or a sixteenth of a section or lot as the case may be, but so that the area of any such mining location shall be not less than forty acres.
- 4. In all patents and leases for mining locations in the territory aforesaid there shall be a reservation for roads of five per centum of the quantity of land professed to be granted.
- 5. In the unsurveyed lands not situate within the limits of the territory aforesaid mining locations shall be as may be defined by any Order in Council hereafter to be made. R. S. O. 1887, c. 31, s. 9; 53 V., c. 9, s. 1.
- Land Surveyor, and be connected with some known point in previous surveys, or with some other known point or boundary (so that the tract may be laid down on the office maps of the territory in the Department of Crown Lands), at the cost of the applicants, who shall be required to furnish with their application the surveyor's plan, field notes and description thereof, showing a survey in accordance with this Act and to the satisfaction of the Commissioner of Crown Lands. R. S. O. 1887. c. 31, s. 10.
- 12.—(1) The price per acre of all Crown lands to be sold as mining lands or locations in the districts of Algoma, Thunder Bay, Rainy River and that part of the district of Nipissing which lies north of the French River, Lake Nipissing and the River Mattawa shall be:
  - a. If in a surveyed township and within twelve miles of any railway... \$3 50
  - b. If within twelve miles of any railway but in unsurveyed territory... \$3 00
  - c. All other mining lands in surveyed territory ...... \$3 00
  - d. All other mining lands in unsurveyed territory..... \$2 50
- (2) The price per acre of all other Crown lands sold as mining lands or locations and lying south of the aforesaid lake and rivers shall be:
  - a. If in a surveyed township and within twelve miles of any railway. . . \$2 50
- (3) Where any locality or territory is shown to be rich in mines and minerals the Lieutenant-Governor in Council may by regulation set apart the whole or part of such locality or territory, and may fix the price per acre at any greater sum than is hereinbefore mentioned, or may temporarily withdraw the same from sale. 54 Y., c. 8, s. 1.

### TENURE OF LOCATIONS.

13.—(1) The grantee and owner of any mining location or lot or parcel sold and patented under the preceding section shall, during the seven years immediately following the issue of the patent therefor, expend in stripping or in opening up mines, in sinking shafts or in other actual mining operations where the quantity contained in the patent exceeds 160 acres, \$4 per acre during the first seven years; where the quantity contained in the patent is 160 acres or less, \$5 per acre during the first seven years.

- (2) The said expenditure may consist of labour actually performed by grown men at the rate of two dollars and a half per day, or of payment therefor, or for explosives or other mining material for use on the particular parcel of land.
- (3) In default of such expenditure during the said period the mines and minerals, with the right of access thereto and removal therefrom, and all rights of mining upon, under or connected with any such lot or part of lot, or so much thereof as shall be owned by any person who has failed to make the expenditure in respect of the portion or parcel owned by him shall, upon the report of the Director of Mines that such expenditure has not been made, confirmed by an Order of the Lieutenant-Governor in Council, revert to, become the property of and be vested in Her Majesty, her successors and assigns, and shall cease to be the property of any other person or persons whatsoever; but the grantee or owner shall retain all his other interests in the land or soil as agricultural land distinct from the mines and minerals. 54 V., c. 8, s. 2.
- 14.—(1) Instead of granting any mining lands in fee simple the same may be leased or demised for a term of ten years with the right of renewal for a further term of ten years at the same rental if the covenants and conditions have been performed and fulfilled.
- (2) Unless otherwise provided by regulation the rental for the first year shall be one dollar per acre, and thereafter the sum of twenty-five cents per acre per annum, payable in advance, in respect of the lands or within the territory designated in the first sub-section of section 12 of this Act; and sixty cents per acre the first year, and thereafter fifteen cents per acre per annum, payable in advance, for lands situate elsewhere.
- (3) Such lease may at the expiration of the second term, if the covenants and conditions thereof have been performed and fulfilled, be renewed for a term of twenty years on such conditions and at such rent as the regulations shall provide, and so on from time to time the same may be renewed at the expiration of every twenty years.
- (4) Every such lease shall be subject to such covenants and conditions on the part of the lessee, his executors, administrators and assigns, to be paid, observed and performed, as shall be provided by regulation.
- (5) The said lease may among other things provide for the removal of any mining plant and machinery which the lessee, his executors, heirs and administrators shall have placed or erected upon the said premises, in case of forfeiture or non-renewal of the lease.
- (6) There shall be expended in stripping or in opening up mines or in sinking shafts or in other actual mining operations the same sum upon lands leased under the provisions of this Act as it is provided shall be expended in the case of sales or grants by section 13 hereof, and within the same time and in default of such expenditure the lease shall be forfeited and become absolutely void, and the said lands, mines and minerals shall, upon the report of the Director of Mines that such expenditure has not been made, confirmed by an Order of the Lieutenant-Governor in Council, revert to

and become the property of and be vested in Her Majesty, her successors and assigns, and shall cease to be the property of any other person or persons whatsoever. 54 V., c. 8, s. 5.

- 15. The lessee may at any time during the demised term, upon the payment of all rent due and the performance and fulfilment of all other covenants and conditions, become the purchaser of the lands demised to him, and in such case the sum paid for the first year's rental shall be treated as part of the purchase money. 54 V. c. 8, s. 6.
- 16. If default is made by the lessee in the payment of rent the lease shall be forfeited and become absolutely void, but the lessee may defeat the forfeiture by payment of the full amount of rent within ninety days from the date hereinbefore appointed for payment thereof; but unless the whole of the rent is paid within ninety days from the appointed day the lease shall be absolutely forfeited and void, any statute, law, usage or custom to the contrary notwithstanding, and all claims of any and every kind of the lessee or his assigns shall from and after such last mentioned period forever cease and determine. 54 V. c. 8, s. 7.

#### RESERVATION OF TIMBER.

- 17.--(1) The patents for all Crown lands sold as mining lands shall contain a reservation of all pine trees standing or being on the said lands, which pine trees shall continue to be the property of Her Majesty, and any person now or hereafter holding a license to cut timber or sawlogs on such lands may at all times during the continuance of the license enter upon such lands and cut and remove such trees and make all necessary roads for that purpose.
- (2) The patentees or those claiming under them (except patentees of mining rights hereinafter mentioned) may cut and use such trees as may be necessary for the purpose of building, fencing and fuel on the land so patented, or for any other purpose essential to the working of the mines thereon, and may also cut and dispose of all trees required to be removed in actually clearing the land for cultivation.
- (3) No pine trees, except for the said necessary building, fencing and fuel, or other purpose essential to the working of the mine, shall be cut beyond the limit of such actual clearing; and all pine trees so cut and disposed of, except for the said necessary building, fencing and fuel, or other purpose aforesaid, shall be subject to the payment of the same dues as are at the time payable by the holders of licenses to cut timber or sawlogs. R. S. O. 1887, c. 31, s. 12.
- 18.—(1) The preceding section shall apply to all leases issued under this Act, other than leases of mining rights hereinafter mentioned, with the following limitations and variations, that is to say:—
- (2) No pine trees shall be used for fuel other than dry pine trees, and (except for domestic or household purposes) only after the sanction of the timber licensee or the Department of Crown Lands is obtained.
- (3) In case it is intended to clear for cultivation any portion of the lands so leased it shall be the duty of the lessee to give the holder of the timber license three

months' notice in writing of his intention to clear, and the area intended to be cleared, and its position, so that such timber licensee may remove any timber on the area intended to be cleared.

- (4) If at the expiry of the time limited by the notice such timber shall not have been removed from the area intended to be cleared, then the lessee shall be at liberty to cut and dispose of all trees required to be removed in actually clearing for cultivation the area specified in such notice, and all trees so cut and disposed of shall be subject to the payment of the same dues as are at the time payable by the holders of licenses.
- (6) If during the first ten years it is sought to cut timber, other than pine, on the lands so leased, beyond what is required for building, fencing or fuel, or in the course of actual clearing for cultivation, or for any other purpose essential to the working of the mines as hereinbefore provided, application shall first be made to the Commissioner of Crown Lands, who may grant authority to cut such timber and fix the rate of dues to be paid thereon. 54 V. c 8, s. 8.

#### SURFACE RIGHTS AND MINING RIGHTS.

- 19.—(1) Where the mines, minerals and mining rights are reserved to the Crown the owner of any surface rights (if a patent or mining lease of the mining rights thereupon or thereunder has not been previously applied for, and a deposit of at least half the purchase price or rental made) may make application and shall have priority in respect of such application for a mining lease or grant thereof upon payment to the Department of the purchase money or rent within one month from the time of such application, unless in the case of original and bona fide discovery by a subsequent applicant of valuable mineral in or upon said premises within one month prior to the application of said owner.
- (2) The price per acre of a patent or lease of mining rights shall be fifty per cent. of the rates as fixed by the twelfth and fourteenth sections of this Act respectively for a patent or lease of mining lands.
- 20.—(1) Where the suface rights have been granted, leased or located, and a patent or lease of mining rights shall thereafter be granted in respect of the same land, in the event of the parties failing to agree upon compensation for injury or damage to the surface rights either in the form of a specified interest in the mineral rights or ore or mineral, to be secured to the owner of the surface rights, or by payment or agreement to pay in money, or the giving of security, the Director of Mines shall order and prescribe the manner in which compensation for the damage or injury to the surface and surface rights shall be ascertained, paid or secured.
- (2) For the purposes aforesaid the Director of Mines is empowered to appoint a valuator or valuators, arbitrator or arbitrators, who shall have all the powers for the purposes for which he or they shall be appointed of an arbitrator or arbitrators under any Act of the Legislature, or he may direct that such compensation shall be ascertained by suit or action in any county or district court.
- 21. No person shall have the right of entry as prospector or explorer upon the surface rights of that portion of any lot used as a garden, orchard, vineyard, nursery,

plantation or pleasure ground, or upon which crops that may be damaged by such entry are growing, or on which is situated any spring, artificial reservoir, dam or waterworks, or any dwelling-house, out-house, manufactory, public building, church or cemetery, unless with the written consent of the owner, lessee or locatee, or of the person in whom the legal estate therein is vested.

#### BUREAU OF MINES.

- 22. There shall be established in connection with the Department of Crown Lands a Bureau of Mines to aid in promoting the mining interests of the Province and the Lieutenant-Governor in Council may appoint an officer to be known as Director of the Bureau of Mines, who shall act under the direction of the Commissioner of Crown Lands, unless and till otherwise ordered, and who shall be paid such salary as shall be voted by the Legislature. 54 V. c. 8, s. 9.
- 23. The Director of the Bureau of Mines shall have all the powers, rights and authority throughout the Province which an Inspector or local agent has or may exercise in any mining division or locality, and such other powers, rights and authority for the carrying out of the provisions of this Act as shall be assigned to him by regulation for that purpose. 54 V. c. 8, s. 10.
- 24. The Lieutenant-Governor in Council may from time to time by Order in Council declare such tract of country as may be described in and by the Order in Council a mining division; and by any other subsequent Order or Orders in Council may from time to time extend, add to or diminish the limits of the division, or may otherwise amend or may cancel such Order in Council, and from and after the publication in the *Ontario Gazette* of such Order in Council the mining division therein mentioned and described and all mines on Crown lands situate in the division shall be subject to the provisions of this Act, and to any regulations to be made under this Act. R.S.O. 1887, c. 31, s. 13.
- 25. The Lieutenant-Governor may appoint for every mining division or for any part thereof an Inspector, who shall be an officer of the Bureau of Mines, and by Order in Council may prescribe the duties and fix the salary of such Inspector. R. S. O. 1887, c. 31, s. 14.
- 26.—(1) Every Inspector shall be ex officio a Justice of the Peace of the county or united counties, district or districts, which a mining division comprehends or includes, in whole or in part, or in which or in any portion of which a mining division lies; and it shall not be necessary that he shall possess any property qualification whatever in order to enable him lawfully to act as such Justice of the Peace.
- (2) Every Inspector shall have jurisdiction as a Justice of the Peace over all the territory comprised within the division for which he is appointed, and shall have power to settle summarily all disputes between licensees as to the existence or forfeitures of mining claims, and the extent and boundary thereof, and as to the use of water and access thereto, and generally to settle all difficulties, matters or questions between licensees which may arise under this Act; and the decision of such Inspector, in all cases under this Act, shall be final, except where otherwise provided by this Act, or

where another tribunal is appointed under the authority of this Act; and no case under this Act shall be removed into any Court by writ of *certiorari*. R. S. O. 1887, c. 31, s. 15.

- 27. No officer appointed under this Act shall, either directly or indirectly, purchase or be or become proprietor of, or interested in, any Crown lands or mining claim; and any such purchase or interest shall be void; and if an officer offends in the premises he shall forfeit his office and the sum of \$500 for every such offence, to be recovered in an action by any person who sues for the same. R. S. O. 1887, c. 31, s. 41.
- 28.—(1) The Lieutenant-Governor may from time to time appoint local officers or agents to receive applications for the sale of mining lands in their respective agencies and to carry out the provisions of any regulations and Orders in Council in that behalf, and to supply information to intending purchasers, and they shall be paid in such manner and at such rates as the Lieutenant-Governor in Council may direct.
- (2) The Lieutenant-Governor in Council may from time to time make such regulations as he deems necessary or expedient for the purpose of carrying out this section. 53 V. c. 9, s. 2.

# Part III-Mining Claims.

### MINER'S LICENSE.

- 29.—(1) The Director of the Bureau of Mines may on payment to the Department of Crown Lands of a fee of \$5 and of one year's rent at the rate of one dollar per acre grant to the party applying for the same a license to be called a "miner's license."
- (5) Every miner's license shall be in force for one year from the date thereof, and shall not be transferable, except with the consent of the Director of the Bureau of Mines; and only one person shall be named therein, who shall be called the licensee, and who, before the expiration of the license, or within not later than ten clear days thereafter, shall have the right to a renewal of the license by the Director of the Bureau on payment to him of the like fee of \$5, or such other sum as may then be the fee fixed by law for miner's licenses, and one dollar per acre per annum rental.
  - (3) A miner's license may be in the following form :-

### PROVINCE OF ONTARIO.

No. (Name of Division) Mining Division.

Bureau of Mines, (Date.) 18

Miner's License.

Issued to A. B., in consideration of the payment of a fee of five dollars and of dollars for one year's rent of mining claim under the provisions of *The Mines Act* 1892, to be in force for one year from the date hereof.

C. D., Director.

\$

R. S. O. 1887, c. 31, s. 16.

(4) A miner's license shall not be renewed until after the payment of the fee of \$5 and the annual rental,

30. A miner's license shall authorize the licensee personally, and not through another, to mine during one year from the date of the license, and from the date of any renewal thereof, on any mining claim marked or staked out by such licensee on Crown lands, as hereinafter provided; but any person or persons not occupying any other mining claim may be employed by the licensee to assist him in working such claim. R. S. O. 1887, c. 31, s. 17.

# STAKING OUT AND HOLDING OF CLAIMS.

- 31. The licensee shall have the right to mark or stake out within the division mentioned in his license, a mining claim on any Crown lands (not for the time being included in a mining claim occupied by another licensee), by planting a wooden or iron picket at each of the four corners thereof, or otherwise marking the same as may be directed by Order in Council, and to work the same. R. S. O. 1887, c. 31, s. 18.
  - 32. Each mining claim shall be of the following dimensions, namely:-
  - For one person, 660 feet along a vein or lode by 330 feet on each side thereof, measuring from the centre of the vein or lode, (ten acres more or less.)
  - 2. Companies of two or more persons who each hold a miner's license may stake out and work additional feet along a vein or lode by the above width in the proportion of 132 additional feet in length for every additional miner, not to exceed 1,320 feet in length altogether (twenty acres more or less), and may work the claim jointly. R. S. O. 1887, c. 31, s. 19.
- 33. Mining claims shall be laid out as far as possible uniformly, and in quadrilateral and rectangular shapes, and the measurements of all such claims shall be horizontal; and the ground included in every claim shall be deemed to be bounded under the surface by lines vertical to the horizon at the ends, except that every mining claim shall include and shall authorize the licensee to work every dip, spur and angle of the vein or lode laterally to the depth to which the same can be worked, with all the earth and minerals therein. R. S. O. 1887, c. 31, s. 20.
- 34. Every Inspector appointed under this Act shall keep a book for the recording therein of mining claims, which book shall be open to inspection by any person on payment of a fee of twenty cents; and every licensee who has marked or staked out a mining claim under this Act shall within thirty days thereafter give notice thereof in writing to the Inspector of the division, stating the name of the licensee, and indicating by some general statement therein, the locality of the mining claim, and showing how and when the same was marked or staked out; and the Inspector shall thereupon forthwith record the particulars of the notice in the book; and, if the licensee fails to give notice to the Inspector within the time aforesaid, the mining claim so marked or staked out shall be deemed to be forfeited and abandoned, and all right of the licensee therein to cease. R. S. O. 1887, c. 31, s. 21.
- 35.—(1) A mining claim shall also be deemed to be forfeited and abandoned, and all right of the licensee therein to cease, in case the annual rent thereof at the rate of \$1 per acre, has not been prepaid, or if the mining claim remains unworked for the space of three months after the same has been first marked or staked out as afore-

said, or if the same at any time after the expiration of three months, remains unworked for the space of fifteen days: Provided, however, that in case it is shown to the satisfaction of the Inspector of the division, either before the expiration of the respective periods aforesaid, or within fifteen days thereafter, that the non-working of such claim arose from the illness of the licensee, or other reasonable cause satisfactory to the Inspector, he may extend the time during which the mining claim may remain unworked for such further period of time as he thinks reasonable, and may in like manner thereafter, for reasonable cause established to his satisfaction, grant further extensions of the time during which the claim may remain unworked without being liable to forfeiture; and the Inspector shall forthwith enter in the said book all enlargements or extensions of the time granted by him. R. S. O. 1887, c. 31, s. 22.

- (2) If default is made by the licensee in payment of rent, the claim and license shall be dealt with as provided in section 16 of this Act in the case of a lease.
- 36. No mining claim within a division shall be considered unworked, within the meaning of the last section, during the time that an Order in Council directs that work on mining claims within such mining division may be suspended. R. S. O. 1877, c. 31, s. 23.
- 37. No person shall occupy at the same time more than one mining claim on Crown Lands, except in the cases hereinafter provided for of registration of claims rendered temporarily unworkable. R. S. O. 1887, c. 31, s. 24.
- 38. Every licensee shall be held and required to produce and exhibit his license to the Inspector for the division, and to prove to the satisfaction of the Inspector that the license is in force, whenever required to do so by him. R. S. O. 1887, c. 31, s. 25.
- 39. The discoverer of a new vein or lode of ore or mineral shall be entitled to two mining claims of the area prescribed by the first sub-section of section 32 of this Act. R. S. O. 1887, c. 31, s. 26.
- 40. No person shall be considered a discoverer within the terms of the foregoing section unless the place of the alleged discovery is distant, if on a known vein or lode, at least three miles from the nearest known mine or discovery on the same vein or lode. R. S. O. 1887, c. 31, s. 27.
- 41. A party wall of at least fifteen feet thick shall be left between adjoining claims on Crown lands, which party wall shall be used in common by all parties as a mode of access to the stream, where one exists; and the party wall shall not be obstructed by any person throwing soil, stone or other material thereon; and every person so obstructing the party wall shall be liable to a fine of not more than \$5 and costs; and, in default of payment of the fine and costs, to be imprisoned for any period not more than one month. R. S. O. 1887, c. 31, s. 28.
- 42. If at any time it is found necessary or expedient to remove a party wall as aforesaid, the person so removing it shall, if required so to do, construct a new mode of access to the water in no wise more difficult as an approach than the one destroyed by the removal of the party wall, under a like penalty as provided in the next preced-

ng section; and in case of a removal of a party wall the minerals found therein shall belong to the owners of the adjoining claims, each of whom shall own the half next to his claim. R. S. O. 1887, c. 31, s. 29.

- 43. No person mining upon Crown lands shall cause damage or injury to the holder of any other claim than his own, by throwing earth, clay, stones or other material upon such other claim, or by causing or allowing water which may be pumped or baled or may flow from his own claim to flow into or upon such other claim, under a penalty of not more than \$5 and costs; and in default of payment of the fine and costs, he may be imprisoned for any period not more than one month. R. S. O. 1887, c. 31, s. 30.
- 44. In case a mining claim on Crown lands occupied by a licensee cannot be worked in consequence of an excess of water or other unavoidable cause, established to the satisfaction of the Inspector for the division, the Inspector shall on the application of the licensee, and on receipt of \$1, make an entry in the book to be kept by him as aforesaid, of the cause or reason for the claim not being worked; and thereupon and upon the licensee planting a wooden or iron picket as near the centre of the claim as possible, upon which is cut or painted his name or initial letters of his name, the licensee may occupy and work another mining claim; but, in case the licensee does not return and occupy the first mentioned claim within fifteen days after the adjacent or surrounding claim or claims have been shown to be workable, he shall forfeit all right and title to the said claim. R. S. O. 1887, c. 31, s. 31.

### OFFENCES AND PENALTIES.

- 45. Any person found removing or disturbing, with intent to remove, any stake, picket or other mark placed under the provisions of this Act, shall forfeit and pay a sum not exceeding \$20 and costs; and, in default of payment of the fine and costs, may be imprisoned for any period not exceeding one month. R.S.O. 1887, c. 31, s. 32.
- 46. Every inspector appointed in and for a mining division under this Act may appoint any number of constables not exceeding four; and the persons so from time to time appointed shall be, and they are hereby constituted, respectively constables and peace officers for the purposes of this Act, for and during the terms and within the mining divisions for which they are appointed respectively. R.S.O. 1887, c. 31, s. 33.
- 47.—(1) The Lieutenant-Governor in Council may, as often as an occasion requires, declare by proclamation that he deems it necessary that *The Act respecting Riots near Public Works* shall, so far as the provisions therein are applicable, be in force within any mining division or divisions; and upon, from and after the day to be named in any such proclamation, section 1 and sections 3 to 11 inclusive of the said Act shall, so far as the provisions thereof can be applied therein, take effect within the mining division or mining divisions designated in the proclamation; and the provisions of the said Act shall apply to all persons employed in any mine, or in mining within the limits of such mining division or divisions, as fully and effectually to all intents and purposes as if the persons so employed had been specially mentioned and referred to in the said Act.

- (2) The Lieutenant-Governor in Council may in like manner from time to time declare the said Act to be no longer in force in such mining division or divisions; but this shall not prevent the Lieutenant-Governor in Council from again declaring the same to be in force in any such mining division or mining divisions; and no such proclamation shall have effect within the limits of any city. R. S. O. 1887, c. 31, s. 34.
- 48. Every person contravening this part of this Act or any rule or regulation made under it, in any case where no other penalty or punishment is imposed, shall, for every day on which such contravention occurs, or continues or is repeated, incur a fine of not more than \$20 and costs; and, in default of payment of the fine and costs, he may be imprisoned for a term of not more than one month. R. S. O. 1887, c. 31, s. 36.
- 49. Every inspector for a mining division may convict upon view of any of the offences punishable under the provisions of this Part of this Act or any regulations made under it. R. S. O. 1887, c. 31, s. 37.
- 50. The contravention on any day of any of the provisions of this Part of this Act, or of any regulation made under it, shall constitute a separate offence and may be punished accordingly. R. S. O. 1887, c. 31, s. 38.
- 51 Fees, penalties and fines received under this Act, and the costs of all such convictions as take place before any Inspector or Magistrate appointed under this Act, shall form part of the consolidated revenue fund of this Province, and be accounted for and otherwise dealt with accordingly; and the expenses of carrying this Act into effect in any mining division or mining divisions shall be paid by the Lieutenant-Governor out of the said consolidated revenue fund. R. S. O. 1887, c. 31, s. 39.
- 52. The Inspector of any mining division, or any two Justices of the Peace having jurisdiction in the locality, may try and summarily convict any person guilty of any offence under this Part of this Act, or of any breach of the provisions thereof, to which any fine or penalty or forfeiture of money is attached, and shall have all the powers of Justices of the Peace under The Act respecting Summary Convictions before Justices of the Peace and Appeals to General Sessions; but this section shall not be construed to give jurisdiction to try or summarily convict for any breach of the provisions of section 27 of this Act. R. S. O. 1887, c. 31, s. 40.

# Part IV. - Mining Regulations.

53. This Part shall not apply to any mine unless more than six persons other than the owner are employed under ground, nor to stone quarries; but nevertheless the owners or agents of such mines shall observe and keep the provisions of sections 54 and 55 of this Act, and in case of non-observance thereof shall incur the penalties provided for by section 69 of this Act. 53 V., c. 10, s. 2.

# EMPLOYMENT OF WOMEN AND CHILDBEN.

54. No boy under the age of fifteen years shall be employed in or allowed to be for the purpose of employment in any mine to which this Act applies below ground;

and no girl or woman shall be employed at mining work or allowed to be for the purpose of employment at mining work in or about any mine. 53 V., c. 10, s. 4.

- 55. A boy or male young person of the age of fifteen and under the age of seventeen years shall not be employed in or allowed to be for the purpose of employment in any mine to which this Part applies below ground for more than forty-eight hours in any one week, or more than eight hours in any one day, or otherwise than in accordance with the regulations following, that is to say:
  - The period of such employment shall be deemed to begin at the time of leaving the surface, and to end at the time of returning to the surface.
  - 2. A week shall mean the period between midnight on Sunday night and midnight on the succeeding Saturday night. 53 V., c. 10, s. 5.
- 56. The owner or agent of every mine to which this Part applies shall keep in the office at the mine, or in the principal office of the mine belonging to the same owner in the district in which the mine is situated, a register, and shall cause to be entered in such register the name, age, residence and date of the first employment of all boys or of all male young persons of the age of fifteen and under the age of seventeen years who are employed in the mine below ground, and shall produce such register to any Inspector at the mine at all reasonable times when required by him, and allow him to inspect and copy the same. The immediate employer of every boy or male young person of the age aforesaid, other than the owner or agent of the mine, before he causes such boy or male young person to be in any mine to which this Part applies below ground, shall report to the owner or agent of such mine, or some person appointed by such owner or agent, that he is about to employ him in such mine. 53 V., c. 10, s. 6.
- 57. Where there is a shaft, inclined plane, or level in any mine to which this Part applies, whether for the purpose of an entrance to such mine or of a communication from one part to another part of such mine, and persons are taken up, down or along such shaft, plane or level by means of any engine, windlass or gin, driven or worked by steam or any mechanical power, or by an animal, or by manual labor, a person shall not be allowed to have charge of such engine, windlass or gin, or of any part of the machinery, ropes, chains or tackle connected therewith, unless he is a male of at least twenty years of age. Where the engine, windlass or gin is worked by an animal, the person under whose direction the driver of the animal acts shall for the purpose of this section be deemed to be the person in charge of the engine, windlass or gin, but such driver shall not be under sixteen years of age. 53 V., c. 10, s. 7.
- 58.—(1) If any person contravenes or fails to comply with any provision of this Act with respect to the employment of women, girls, young persons or boys, or to the register of or report respecting boys and male young persons, or to the employment of persons about an engine, windlass or gin, he shall be guilty of an offence against this Act, and in case of any such contravention, or non-compliance by any person whomsoever in the case of any mine, the owner and agent of such mine shall each be guilty

of an offence against this Act, unless he proves that he had taken all reasonable means by publishing and to the best of his power enforcing the provisions of this Act to prevent such contravention or non-compliance.

(2) If it appears that a boy or young person or person employed about an engine, windlass or gin was employed on the representation of his parent or guardian that he was of that age at which his employment would not be in contravention of this Act, and under the belief in good faith that he was of that age, the owner or agent of the mine and the immediate employer shall be exempt from any penalty, and the parent or guardian shall for such misrepresentation be deemed guilty of an offence against this Act. 53 V., c. 10, s. 8.

### PAYMENT OF WAGES.

- 59.—(1) No wages shall be paid to any person employed in or about any mine to which this part applies at or within any public house, beer shop or place for the sale of any spirits, wine beer or other spirituous or fermented liquor, or other house of entertainment, or any office, garden or place belonging or contiguous thereto or occupied therewith.
- (2) Every person who contravenes, or fails, or permits any person to contravene or fail to comply with this section shall be guilty of an offence against this Act, and in the event of any such contravention or non-compliance in the case of any mine by any person whomsoever the owner and agent of such mine shall each be guilty of an offence against this Act, unless he proves that he had taken all reasonable means by publishing and to the best of his power enforcing the provisions of this section to prevent such contravention or non-compliance. 53 V., c. 10, s.9.

### ANNUAL REPORT OF STATISTICS.

- 60.—(1) The owner or agent of every mine to which this Part applies shall, on or before the first day of December in every year, send to the Bureau of mines a correct return for the year ending on the preceding 31st day of October, of the number of persons ordinarily employed in or about such mine below ground and above ground respectively, and distinguishing the different classes and ages of the persons so employed whose hours of labor are regulated by this Act, the average rate of wages of each class and the total amount of wages paid during the year, the quantity in statute weight of the mineral dressed, and of the undressed mineral which has been sold, treated or used during that year, and the value or estimated value thereof.
- (2) The return shall be in such form as may be from time to time prescribed by the Director of the Bureau, who shall furnish forms for the purpose of such return.
- (3) Every owner or agent of a mine who fails to comply with this section, or makes any return which is to his knowledge false in any particular, shall be guilty of an offence against this Act. 53 V., c. 10, s. 10.

# PREVENTION OF ACCIDENTS.

61. Where in or about any mine to which this Act applies, whether above or below ground, either

- Loss of life or any personal injury to any person employed in or about the mine occurs by reason of any explosion of gas, powder or of any steam boiler; or
- 2. Loss of life or any serious personal injury to any person employed in or about the mine occurs by reason of any accident whatever, the owner or agent of the mine shall, within twenty-four hours next after the explosion or accident, send notice in writing of the explosion or accident and of the loss of life or personal injury occasioned thereby to the Director of the Bureau of Mines, and shall specify in such notice the character of the explosion or accident and the number of persons killed and injured respectively.

Where any personal injury, of which notice is required to be sent under this section, results in the death of the person injured, notice in writing of the death shall be sent to the Inspector within twenty-four hours after such death comes to the knowledge of the owner or agent. Every owner or agent who fails to act in compliance with this section shall be guilty of an offence against this Act. 53 V., c. 10, s. 11.

- 62. In any of the following cases, namely:
- Where any working is commenced for the purpose of opening a new shaft for any mine to which this Part applies;
- 2. Where a shaft of any mine to which this Part applies is abandoned, or the working thereof discontinued;
- 3. Where the working of a shaft of any mine to which this Part applies is recommenced after an abanonment or discontinuance for a period exceeding two months; or
- 4. Where any change occurs in the name of a mine, or in the name of the owner or agent of a mine to which this Part applies, or in the officers of any incorporated company which is the owner of a mine to which this Part applies;

The owner or agent of such mine shall give notice thereof to the Inspector within two months after such commencement, abandonment, discontinuance, recommencement or change, and if such notice is not given the owner or agent shall be guilty of an offence against this Act; provided that this section shall apply only to any working or mine in which more than twelve persons are ordinarily employed below ground. 53 V. c. 10, s. 12.

- 63.—(1) For the prevention of accidents, where any mine to which this Part applies is abandoned or the working thereof discontinued, at whatever time such abandonment or discontinuace occurred the owner thereof, and every other person interested in the minerals of the mine, shall cause the top of the shaft and any side entrance from the surface to be and to be kept securely fenced; or shall cause a sign-board to be strongly nailed to a post not less than eight feet hig! at the top of the shaft, and at any side entrance from the surface, on which there shall be painted in conspicuous letters in durable material the words "Abandoned Mining Shaft." Provided that—
  - Subject to any contract to the contrary, the owner of the mine shall, as between him and any other person interested in the minerals of the mine, be

liable to carry into effect this section, and to pay any costs incurred by any other person interested in the minerals of the mine in carrying this section into effect.

- 2. Where such abandonment or discontinuance has occurred in the case of a mine before the 7th day of April, 1890, this section shall apply only to such shaft or side entrance of the mine as is situate within fifty yards of any highway, road, footpath or place of public resort, or in open or unenclosed land; or, not being situate as aforesaid, is required by an Inspector in writing to be fenced on the ground that it is specially dangerous.
- (2) If any person fail to act in conformity with this section he shall be guilty of an offence against this Part, and any shaft or side entrance which is not fenced, or in respect of which the said signboard is not nailed up and kept nailed up as aforesaid as required by this section, and is within fifty yards of any highway, road, footpath or place of public resort, or is in open or unenclosed land, or is required by an Inspector as aforesaid to be fenced, shall be deemed to be a nuisance. 53 V. c. 10, s. 13.

# POWERS AND DUTIES OF INSPECTOR.

64. No person shall be appointed or authorized to be qualified to act as an Inspector who practices or acts or is a partner of any person who practices or acts as a mining agent, or who is employed by the owners of or is interested in any mine. 53 V. c. 10, s. 14.

65.—(1) An Inspector under this Act shall have power to do all or any of the following things, namely:

- I. To make such examination and enquiry as may be necessary to ascertain whether the provisions of this Part relating to matters above ground or below ground are complied with in the case of any mine to which this Part applies.
- 2. To enter, inspect and examine any mine to which this Part applies, and every portion thereof, at all reasonable times by day and night, but so as not to impede or obstruct the working of the said mine.
- 3. To examine into and make enquiry respecting the state and condition of any mine to which this Part applies, or any portion thereof, and the ventilation of the mine, and all matters and things connected with or relating to the safety of the persons employed in or about the mine, or any mine contiguous thereto, and to give notice to the proper or agent in writing of any particulars in which he considers such mine or proportion thereof or any matter, thing or practice to be dangerous or defective, and to require the same to be remedied within the period of time named in such notice, and unless the cause of danger be removed or such defect be remedied within the time named, the owner or agent shall be guilty of an offence against this Act. 53 V. c. 10, s. 15.
- 4. To exercise such other powers as may be necessary for carrying this Part into effect.
- (2) Every person who wilfully obstructs any Inspector in the execution of his duty under this Act, and every owner and agent of a mine who refuses or neglects to

furnish to the Inspector the means necessary for making any entry, inspection, examination or enquiry under this Act in relation to such mine, shall be guilty of an offence against this Act. 53 V. c. 10, s. 15.

66. On the occasion of any examination or inspection of a mine the owner shall, if required so to do, produce to the Inspector or any other person duly authorized by the Commissioner of Crown Lands, an accurate plan of the workings thereof; every such plan as aforesaid shall show the workings of the mine up to within six months of the time of the inspection and the owner shall, if required by such Inspector or other authorized person, cause to be marked on such plan the progress of the workings of the mine up to the time of such inspection, and shall also permit the Inspector to take a copy or tracing thereof. 53 V. c. 10, s. 24.

67. Every Inspector under this Act shall make an annual report of his proceedings during the preceding year to the Director of the Bureau of Mines, which report shall be laid before the Legislative Assembly. The Commissioner of Crown Lands may at any time direct an Inspector to make a special report with respect to any accident in a mine to which this Act applies, which accident has caused loss of life or personal injury to any person, and in such case shall cause such report to be made public at such time and in such manner as he thinks expedient. 53 V. c. 10, s. 16.

68. In the event of a vacancy in the office of Mining Inspector any notice by this Act required to be given to such officer shall be given to the Director of the Bureau of Mines. 53 V. c. 10, s. 17.

### PENALTIES.

69. Every person employed in or about a mine other than an owner or agent who is guilty of any act or omission which in the case of an owner or agent would be an offence against this Part shall be deemed to be guilty of an offence against this Act, and shall be liable to a penalty not exceeding, if he is an owner or agent, fifty dollars, and if he is any other person ten dollars for each offence; and if an Inspector has given written notice of any such offence, to a further penalty not exceeding five dollars for every day after such notice that such offence continues to be committed. 53 V. c. 10, s. 18.

70. Any complaint or information made or laid in pursuance of this Act shall be made or laid within three months from the time when the matter of such complaint or information respectively arose, and

- The description of any offence under this Act in the words of this Act shall be sufficient in law.
- 2. Any exception, exemption, proviso, excuse or qualification, whether it does or does not accompany the description of the offence in this Act, may be proved by the defendant but need not be specified or negatived in the information, and if so specified or negatived no proof in relation to the matter so specified or negatived shall be required on the part of the informant. 53 V. c. 10, s. 19.

- 71. No prosecution shall be instituted against the owner or agent of a mine to which this Part applies for any offence under this Act except by an Inspector, the county or district attorney, or with the consent in writing of the Attorney-General; and in the case of any offence of which the owner or agent of a mine is not guilty, if he proves that he had taken all reasonable means to prevent the commission thereof an Inspector shall not institute any prosecution against such owner or agent if satisfied that he had taken such reasonable means as aforesaid. 53 V. c. 10, s. 20.
- 72—(1) Nothing in this Act shall prevent any person from being indicted or liable under any other Act or otherwise to any other or higher penalty or punishment than is provided for any offence by this Act, so that no person be punished twice for the same offence.
- (2) If the court before whom a person is charged with an offence under this Act thinks that proceedings ought to be taken against such person for such offence under any other Act or otherwise, the Court may adjourn the case to enable such proceedings to be taken. 53 V. c. 10, s. 21.
- 73. All prosecutions for the punishment of any offence under this Act may take place before any two or more of Her M justy's Justices of the Peace having jurisdiction in the county or district in which the offence is committed, or before a Police or Stipendiary Magistrate, and the forms appended to an Act of the Parliament of Canada entitled An Act Respecting Summary Proceedings before a Justice of the Peace, or forms to the like effect or similar thereto, shall in all cases be sufficient. 53 V. c. 10, s. 22.

#### GENERAL RULES.

- 74. The following general rules shall, so far as may be reasonably practicable, be observed in every mine to which this Part applies.
- 1. An adequate amount of ventilation shall be constantly produced in every mine to such an extent that the shafts, winzes, sumps, levels, underground stables and working places of such mine, and the travelling roads to and from such working places, shall be in a fit state for working and passing therein.
- 2. Gunpowder, dualine, dynamite or other explosive or inflammable substance shall only be used underground in the mine as follows:
  - a. It shall not be stored in the mine in any quantity exceeding what would be required for use during six working days.
  - b. It shall not be taken for use into the workings of the mine except in a securely covered case or canister, containing not more than eight pounds.
  - c. A workman shall not have in use at one time in any one place more than one of such cases or canisters.
  - d. In charging holes for blasting, saving in mines excepted from the operation of this section by the Commissioner of Crown Lands, an iron or steel picker shall not be used, and a person shall not have in his possession in the mine underground any iron or steel picker, and an iron or steel tamping rod or stemmer shall not be used for ramming either the wadding or the first part of the tamping or stemming on the powder.

- e. A charge of powder which has missed fire shall not be unrammed.
- f. A charge which has missed fire may be drawn by a copper picker, but in no case shall any iron or steel tool be used for the purpose of drawing or drilling out such charge.
- 3. Every underground plane on which persons travel which is self-acting, or worked by an engine, windlass or gin, shall be provided (if exceeding thirty yards in length) with some proper means of signalling between the stopping places and the ends of the plane, and shall be provided in every case at intervals of not more than twenty yards with sufficient manholes for places of refuge.
- 4. Every road on which persons travel underground where the produce of the mine in transit exceeds ten tons in any one hour over any part thereof, and where the load is drawn by a horse or other animal, shall be provided at intervals of not more than one hundred yards with sufficient spaces for places of refuge, each of which spaces shall be of sufficient length, and of at least three feet in width between the waggons running on the tram road and the side of the road; and the Commissioner of Crown Lands may, if he see fit, require the Inspector to certify whether the produce of the mine in transit on the road aforesaid does or does not ordinarily exceed the weight as aforesaid.
- 5. Every man-hole and space for a place of refuge shall be constantly kept clear, and no person shall place anything in a man-hole or such space so as to prevent access thereto.
- 6. The top of every shaft which was opened before the commencement of the actual working for the time being of the mine and has not been used during such actual working shall, unless the Inspector otherwise permits, be securely fenced, and the top of every other shalt which for the time being is out of use, or used only as an air shaft, shall be securely fenced, or in either case due notice shall be given by nailing up a signboard as in this Act is hereinbefore provided, as the Inspector shall direct.
- 7. The top and all entrances between the top and bottom of every working or pumping shaft shall be properly fenced, but this shall not be taken to forbid the temporary removal of the fence for the purpose of repairs or other operations, if proper precautions are used.
- 8. Where the natural strata are not safe, every working or pumping shaft, adit, tunnel, drive, roadway or other workings shall be securely cased, lined or timbered, or otherwise made secure.
- 9. Every mine shall be provided with proper and sufficient machinery and appliances for keeping such mine free from water, the accumulation or flowing of which might injuriously affect any other mine.
- 10. Where one portion of the shaft is used for the ascent and descent of persons by ladders or a man engine, and another portion of the same shaft is used for raising the material gotten in the mine, the first mentical portion shall be cased or otherwise securely fenced off from the last mentioned portion.

- 11. Every working shaft in which persons are raised shall, if exceeding fifty yards in depth, and not exempted in writing by the Inspector, be provided with guides and some proper means of communicating distinct and definite signals from the bottom of the shaft and from every entrance for the time being in work between the surface and the bottom of the shaft to the surface, and from the surface to the bottom of the shaft and to every entrance for the time being in work between the surface and the bottom of the shaft.
- 12. A sufficient cover overhead shall be used when lowering or raising persons in every working shaft, except where it is worked by a windlass, or where the person is employed about the pump or some work of repair in the shaft, or where a written exemption is given by the Inspector.
- 13. A single linked chain shall not be used for lowering or raising persons in any working shaft or plane except for the short coupling chain attached to the cage or load.
- 14. There shall be on the drum of every machine used for lowering or raising persons such flanges or horns, and also, if the drum is conical, such other appliances as may be sufficient to prevent the rope from slipping.
- 15. There shall be attached to every machine worked by steam, water or other mechanical power, and used for lowering or raising persons, an adequate brake, and also a proper indicator (in addition to any mark on the rope) which shows to the person who works the machine the position of the cage or load in the shaft.
- 16. A proper footway or ladder, inclined at the most convenient angle which the space in which the ladder is fixed allows, shall be provided in every working shaft where no machinery is used for raising or lowering persons; and every such ladder shall have substantial platforms at intervals of not more than forty feet, and no such ladder shall be fixed for permanent use in a vertical or overhanging position unless in shafts used exclusively for pumping. In every mine in which vertical or overhanging ladders shall be in use in the shaft at the time when these rules shall be applied to it, they may be retained provided securely fixed platforms be constructed at intervals of not more than thirty feet from each other, and such ladders have sufficient spaces for footholds of not less than six inches.
- 17. If more than twelve persons are ordinarily employed in the mine below ground, sufficient accommodation shall be provided above ground near the principal entrance of the mine, and not in the engine house or boiler house, for enabling the persons employed in the mine to conveniently dry and change their clothes.
- 18. Every fly-wheel and all exposed and dangerous parts of the machinery used in or about the mine, shall be and be kept securely fenced.
- 19. Every steam boiler shall be provided with a proper steam gauge and water gauge, to show respectively the pressure of steam and the height of water in the boiler, and with a proper safety valve.
- 20. No person shall wilfully damage, or without proper authority remove or render useless, any fencing, casing, lining, guide, means of signalling, signal, cover, chain,

flange, horn, brake, indicator, ladder, platform, steam-gauge, water-gauge, safety-valve or other appliance or thing provided in any mine in compliance with this Act.

21. Every person who contravenes or does not comply with any of the general rules in this section, shall be guilty of an offence against this Act, and in the event of any contravention of or non-compliance with any of the said general rules in the case of any mine to which this Act applies by any person whomsoever being proved, the owner and agent of such mine shall each be guilty of an offence against this Act unless he proves that he had taken all reasonable means by publishing and to the best of his power enforcing the said rules as regulations for the working of the mine to prevent such contravention or non-compliance. 53 V. c. 10, s. 23.

75. Every person who pulls down, injures or defaces any rules, notice or abstract posted up by the owner or agent shall be guilty of an offence against this Act. 53 V. c. 10, s. 25.

76. Chapter 31 of the Revised Statutes of Ontario, 1887, chapters 9 and 10 of the Statutes of 53 Victoria, and chapter 8 of the Statutes of 54 Victoria, are hereby repealed except in so far as may be necessary for the completion of transactions begun thereunder.

## DOMINION LANDS.

REGULATIONS for the disposal of Coal Lands, the property of the Dominion Government, in Manitoba, the North-West Territories and British Columbia, as embodied in the Regulations approved by Order in Council (No. 2167) of the 17th September, 1889.

Prices of sale of anthracite and other Staking out and application for coal areas, lands, s 34.

Limitation of area to one applicant, s 34 (b). In cases of more than one applicant, s 35. May be sold at upset price on satisfactory

exploration, s 36. Boundaries beneath the surface, s 37. Rights of lessees, s 38.

Minister of Interior may grant right to prospect, s 39.

Expenditure by prospectors, s 41.

Time to explore may be extended, s 42. Prospecting to be carried on continuously,

Lands patented or entered on which mining rights are reserved, s 44 to 51.

Sec. 34. (a) Lands containing anthracite coal may be sold at an upset price of \$20.00 per acre, cash, and coal other than anthracite at an upset price of \$10.00 per acre, cash, or may be sold by public competition if the Minister of the Interior shall so decide.

(b) Not more than three hundred and twenty acres shall be sold to one applicant. Sec. 35. When there is more than one applicant for the same coal location, the Minister of the Interior may invite competition between the several applicants, or offer the land for sale at public competition by tender or by auction, as he may think expedient, at the upset price of coal lands.

Sec. 36. In cases where the Minister of the Interior satisfies himself that companies, or persons, have expended considerable sums of money in exploring for coal on lands for which they have applied under the Regulations of the 17th December, 1881, the said lands may be sold to such companies or persons at the upset price fixed for such lands.

Sec. 37. The boundaries beneath the surface of coal mining locations shall be vertical planes or lines in which their surface boundaries lie.

Sec. 38. The rights of lessees, and of persons in favor of whom Orders in Council authorizing leases have been passed, shall not be affected by these Regulations.

Sec. 39. The Minister of the Interior may, upon application, grant permission to prospect for coal for a period of sixty days, and such permission may cover any single tract of land not exceeding three hundred and twenty acres in extent.

Sec. 40. If the land sought for be not included in any surveyed township, the applicant shall stake out the same, by placing at each angle or corner thereof a stake or post at least four inches square, and standing not less than 4 feet above the surface of the ground; and upon each post he shall inscribe his name, and the angle represented thereby, thus: "A. B's. N. E. Corner," (meaning North-East Corner) or as the case may be. Except such posts are so planted before an application for permission to prospect is made, all the proceedings taken by the applicant shall be void; also with his application he shall forward to the Minister of the Interior a map or sketch of the land as staked out, specifying metes and bounds, and showing thereon the best information in his power respecting the same, and all boundaries so staked out shall be due north and south, and east and west lines, and the length thereof shall not exceed twice the breadth; if, however, the land has already been included in any general survey, then the official number of the section or sections, parts or legal sub-divisions of a section, shall be given.

Sec. 41. The party or parties to whom permission to prospect may be given, shall within one month from the date of such permission commence operations and carry on the same continuously throughout the remainder of the period covered thereby; and shall expend in such prospecting a sum at the rate of not less than \$2 per day from the time of commencement of the same; and the permission so given shall become void if the said operations cease for one week during the remainder of the period for which such permission is given.

Sec. 42. On application to the Minister of the Interior, the time covered by permission to prospect may be extended, if the applicant has complied with the above requirements, and provided there are no other applicants for the lands comprised therein; should there be others, however, it will be necessary that the right to prospect be acquired by competition amongst the applicants.

Sec. 43. If the time covered by permission to prospect be extended it will be necessary that prospecting operations be carried on continuously from the date of such extension.

# LANDS PATENFED OR ENTERED, ON WHICH THE MINING RIGHTS HAVE BEEN RESERVED.

Sec. 44. (a) Any person or persons desirous of obtaining permission to prospect for minerals on lands that have been patented or entered and on which the mining rights have been reserved, shall make application therefor to the Minister of the Interior.

(b) Such application shall be in writing, defining clearly the area applied for, which area must not exceed 320 acres.

(c) If the Minister of the Interior sees no objection to the application being granted, the applicant will be given permission to prospect for a period of sixty days,

upon furnishing the Minister with proof that he has complied with the provisions of the following sub-section.

- (d.) The applicant shall enter into a bond, with two sureties to the satisfaction of the Superintendent of Mines, to recompense the owner or occupant of the soil for damages that may be done to his lands.
- (e.) If the proprietor of lands so entered upon shall seek damages, he shall before the end of two months after the expiration of the permission given, make his claims in writing against the prospector, detailing the particulars and amount of claim; and if the claim is not adjusted by agreement between the parties within one month after notice thereof as aforesaid, it shall be settled by arbitration in the manner prescribed in sections 50 and 51 of these regulations.
- Sec. 45. (a.) The permission given to prospect shall be subject to the conditions of section 41 of these regulations.
- (b.) A renewal for a further period of sixty days may be granted provided that the conditions of these regulations have been complied with, but should there be other applicants for the lands over which permission to prospect has been given, competition amongst the same will be invited.
- Sec. 46. No permission to prospect shall authorize entry upon any buildings or the curtilage appertaining to any house, store, barn or building, or upon any garden, orchard, or ground reserved for ornament, or under cultivation by growing crops, and enclosed, except with the consent of the occupier or permission from the Minister of the Interior upon special application setting forth the circumstances under which the same is applied for, and on such terms as the case may require.
- Sec. 47. If, at the expiration of the period for which permission has been given to prospect on lands, it be desired to acquire the mining rights thereunder, they will be sold at the rate and on the terms prescribed by the mining regulations, less the price ruling for surface rights in the class in which the lands may be situated.
- Sec. 48. Before a patent of the mining rights of any lands can be issued, it will be necessary for the party obtaining the same to furnish proof to the Minister of the Interior that he has acquired the surface rights of the lands from the owner or agent or occupier of such lands.
- Sec. 49. If the occupier of the lands has not received a patent therefor, the purchase money of the surface rights must be paid to the Crown, and a patent of the surface rights will issue to the party who acquired the mining rights. The money so collected will either be refunded to the occupier of the land, when he is entitled to a patent therefor, or will be credited to him on account of payment for land.
- Sec. 50. When the party obtaining the mining rights to lands cannot make an arrangement with the owner or his agent or the occupant thereof for the acquisition of the surface rights, it shall be lawful for him to give notice to the owner or his agent or the occupant to appoint an arbitrator to act with another arbitrator named by him, in order to award the amount of compensation to which the owner or occupant shall be entitled. The notice mentioned in this Section shall be according to a form to be

obtained upon application from the Agent of Dominion Lands for the District in which the lands in question lie, and shall, when practicable, be personally served on such owner, or his agent if known, or occupant; and after reasonable efforts have been made to effect personal service, without success, then such notice shall be served by leaving it at, or sending by registered letter to the last place of abode of the owner, agent or occupant. Such notice shall be served, if the owner or agent resides in the District in which the land is situated, ten days, if out of the District and within the Province, twenty days, and if out of the Province, thirty days, before the expiration of the time limited in such notice. If the proprietor refuses or declines to appoint an arbitrator, or when, for any other reason, no arbitrator is appointed by the proprietor in the time limited therefor in the notice provided for by this Section, the Agent of Dominion Lands for the District in which the lands in question lie, shall, on being satisfied by affidavit that such notice has come to the knowledge of such owner, agent or occupant, or that such owner, agent or occupant wilfully evades the service of such notice, or cannot be found, and that reasonable efforts have been made to effect such service, and that the notice was left at the last place of abode of such owner, agent or occupant, appoint an arbitrator on his behalf.

Sec. 51. (a.) All the arbitrators appointed under the authority of these regulations shall be sworn before a Justice of the Peace to the impartial discharge of the duties assigned to them, and they shall forthwith proceed to estimate the reasonable damages which the owners or occupants of such lands, according to their several interests therein, shall sustain by reason of such prospecting and mining operations. D. M. L., 9th July, 1892.

(b.) In estimating such damages, the arbitrators shall determine the value of the land irrespectively of any enhancement thereof from the existence of minerals therein.

(c.) In case such arbitrators cannot agree, they may select a third arbitrator, and when the two arbitrators cannot agree upon a third arbitrator the Agent of Dominion Lands for the District in which the lands in question lie shall select such third arbitrator.

(d.) The award of any two such arbitrators made in writing shall be final, and shall be filed with the Agent of Dominion Lands for the District in which the lands lie.

## MANITOBA AND NORTH-WEST TERRITORIES.

# Regulations Governing the Disposal of Mineral Lands other than Coal.

Quartz Mining, ss. 3 to 16.
Placer Mining, s. 17.
Nature and Size of Claims, s. 18.
Rights and Duties of Miners, ss. 19 to 29.
Administration, ss. 30 to 32.
Bed-Rock Flumes, ss. 33 to 39.
Drainage of Mines, ss. 40 to 44.

Ditches, ss. 45 to 63.
General Provisions—Interpretation, s. 64.
Hearing and Decision of Disputes, ss. 65 to 72.
Leave of Absence, ss. 73 to 78.
Miscellaneous, ss. 79 to 85.
Forfeiture, s. 86.

- 1. These Regulations shall be applicable to all Dominion Lands with the exception of those situated in the Province of British Columbia, containing gold, silver, cinnabar, lead, tin, copper, iron, or other mineral deposit of economic value, with the exception of coal.
- 2. Any person or persons may explore vacant Dominion Lands not appropriated or reserved by Government for other purposes, and may search therein, either by surface or subterranean prospecting, for mineral deposits, with a view to obtaining under these Regulations a mining location for the same; but no mining location or mining claim shall be granted until actual discovery has been made of the vein, lode or deposit of mineral or metal within the limits of the location or claim.

## I .- Quartz Mining.

- 3. A location for mining, except for iron, on veins, lodes or ledges of quartz or other rock in place, shall not exceed the moving dimensions: Its length shall not be more than 1,500 feet, its breadth not more than 600 feet; its surface boundaries shall be four straight lines and the side lines and end lines shall be parallel lines, except where prior locations may prevent, in which case it may be of such shape as may be approved bythe Superintendent of Mines. Its length shall not be more than three times its breadth. Its boundaries beneath the surface shall be the vertical planes in which its surface boundaries lie.
- 4. Any person having discovered a mineral deposit may obtain a mining location therefor, under these Regulations, in the following manner:
- (a) He shall mark the location on the ground by placing at each of its four corners a wooden post, not less than four inches square, driven not less than eighteen inches into the ground, and showing that length above it. If the ground be too rocky to admit of so driving such posts, he shall build about

each of them, to support it and keep it in place, a cairn or mound of stones, at least three feet in diameter at the base, and eighteen inches high. If the location be timbered, a line shall be run and well blazed joining the said posts. If it be not so timbered, and the ground is of such a nature that any one post cannot be seen from the ends of either of the lines which form the angle at which the said post is placed, posts flattened on two sides (such flattened portions facing the directions of the line) shall be planted or mounded along the side lines wherever necessary, so that no difficulty may be experienced by a subsequent prospector or explorer in discovering or following the boundaries of any location. If the location be laid out with its boundaries due north and south and east and west, then he shall mark on the post designating the north-east angle of the location, legibly, with a cutting instrument, or with colored chalk, his name in full, the date of such marking, and the letters M. L. No. 1, to indicate that the post is Mining Location post No. 1. Proceeding next to the south-easterly angle of the location, he shall mark the post planted there with the letters M. L. No. 2, and his initials; next to the south-westerly angle of the location the post planted at which he shall mark with the letters M. L. No. 3, and his initials; and lastly, to the north-westerly angle of the location, the post planted at which he shall mark with the letters M. L. No. a and his initials. If the location be laid by other than due north and south and east and west lines, the first mentioned post shall be the one at the northerly angle; the second the one at the easterly angle; the third the one at the southerly angle; and the fourth the one at the westerly angle. Furthermore, on the face of each post which face shall in the planting thereof be turned towards the post which next follows it in the order in which they are named and numbered, there shall be marked in figures the number of yards distant to the next following post. If means of measurement are not available the distance to be so marked on each of the posts may be that estimated. If the corner of a location falls in a ravine, bed of a stream, or any other situation where the character of the locality may render the planting of a post impossible, the said corner may be indicated by the erection at the nearest suitable point of a witness post, which in that case shall contain the same marks as those prescribed in this clause in regard to corner posts, together with the letters W. P., and an indication of the bearing and distance of the site of the true corner from such witness post.

(In this manner any subsequent prospector, informed of these Regulations, will, on finding any one of the posts or mounds, be enabled to follow them all round, from one to another, and avoid encroachment, either in search of or in marking out another location in the vicinity for himself.)

(b) Having so marked out on the ground the location he desires, the claimant shall, within sixty days thereafter, file with the agent in the Dominion Lands Office for the district in which the location is situate, a declaration under oath, according to form A in the schedule to these Regulations (which may be sworn to before the said Agent, or may have been previously sworn to before a Justice of the Peace or Commissioner), setting forth the circumstances of his discovery, and describing, as nearly as may be, the locality and dimensions of the location marked out by him as

aforesaid; and shall, along with such declaration, pay to the said Agent an entry fee of five dollars.

- (c) The Agent upon such payment being made shall grant a receipt according to the form B in the schedule to these Regulations. This receipt shall authorize the claimant, his legal representatives or assignees, to enter into possession of the location applied for, and subject to its renewal from year to year as hereinafter provided, during the term of five years from its date, to take therefrom and dispose of any mineral deposit contained within its boundaries, provided that during each of the said five years after the date of such receipt he or they shall expend in actual mining operations on the claim at least one hundred dollars, and furnish to the Agent of Dominion Lands within each and every year a full detailed statement of such expenditure, which evidence shall be in the form of an affidavit corroborated by two reliable and disinterested witnesses; and the Agent shall thereupon, subject to the payment by the claimant of a fee of five dollars, issue a receipt in the form C in the schedule hereto, which shall entitle the claimant to hold the location for another year.
- (d) Any party of miners, not exceeding four, whose claims are adjoining, and each of which has been entered within a period of three months, may, for the better development of their locations, and upon being authorized to do so by the Agent, make upon any one of such locations, during the first and second years after entry, but not subsequently, the expenditure required by these Regulations to be made upon each of the said locations. The authority herein provided for shall be in the form D in the schedule hereto, and shall be granted by the Agent upon application made in writing to that effect by each of the claimants interested, and payment of a fee of five dollars, upon which payment the Agent shall also grant a receipt in the form E in the schedule hereto; provided, however, that the expenditure made upon any one location shall not be applicable in any manner or for any purpose to any other location.
- 5. At any time before the expiry of five years from the date of his entry for his mining location, the claimant shall be entitled to purchase the said location upon filing with the Agent proof that he has expended not less than five hundred dollars in actual mining operations on the same, and that he has in every other respect complied with the requirements of these Regulations.
- The price to be paid for a mining location shall be at the rate of five dollars per acre, cash.
- 7. On making the application to purchase a mining location, and paying the price therefor, as hereinbefore provided, the claimant shall also deposit with the Agent the sum of fifty dollars, which shall be deemed payment by him to the Government for the survey of his location; and upon the receipt of the plans and field notes, and the approval thereof by the Surveyor-General, a patent shall issue to the claimant in the form F in the schedule hereto. If on account of its remoteness or other cause, a mining location cannot at the time of the deposit of fifty dollars by the applicant for the purpose, be surveyed by the Government for that sum, he shall be subject to the alternative of waiting until the employment of a surveyor by the Government on other work in the vicinity of the claim renders it convenient to have the survey made at a

cost not exceeding fifty dollars, or of sooner procuring, at his own cost, its survey by a duly commissioned surveyor of Dominion Lands, under instructions from the Surveyor-General: in the latter case, on receipt of the plans and field notes of the survey and approval thereof by the Surveyor-General, as hereinbefore provided, the claimant shall be entitled to receive his patent, and to have returned to him the fifty dollars deposited by him to defray the cost of survey.

- 8. Should the claimant, or his legal representatives as aforesaid, fail to prove within each year the expenditure prescribed, or having proved such expenditure, fail within the prescribed time to pay in full, and in cash, to the Agent, the price hereinbefore fixed for such mining location, and also to pay the sum of fifty dollars hereinbefore prescribed for the survey of his location,—then any right on the part of the claimant or of his legal representatives in the location, or claim on his or their part to acquire it, shall lapse, and the location shall thereupon revert to the Crown, and shall be held along with any immovable improvements thereon, for disposal, under these Regulations, to any other person, or as the Minister of the Interior may direct.
- (a) In cases where applications for mining locations are made in respect of lands within surveyed townships, they must conform to the regular system of surveys: that is, the location shall be either legal sub-divisions or regular sub-divisions thereof; and prior to the application being granted it shall be necessary to stake out the location, at least approximately, on the ground, and it shall be surveyed by a Dominion Land Surveyor, acting under instructions from the Surveyor-General, within one year thereafter.
- (b) If applications for mining locations are made within a township of which at least one boundary has been surveyed, to protect himself the discoverer may stake out his claim in conformity with these Regulations; but before the issue of the patent, the claim shall, if required by the Minister of the Interior, be described by legal subdivisions or fractional portions thereof, upon a survey made by a Dominion Land Surveyor, acting under instructions from the Surveyor-General.
- 9. Where two or more persons lay claim to the same mining location, the right to acquire it shall be in him who can prove he was the first to discover the mineral deposit involved and to take possession by demarcation in the manner prescribed in these Regulations, of the location covering it.
- subsequently and independently discovering, who has complied with the other conditions prescribed in these regulations, shall take precedence of the first discoverer, if the latter has failed to comply with the said other conditions: Provided, however, that in any case where it is proved that a claimant has, in bad faith, used the prior discovery of another, and fraudulently affirms that he made independent discovery and demarcation, he shall, apart from any other legal consequences, have no claim, and shall forfeit the deposit made with his application, and shall be absolutely debarred from obtaining another mining location.
- 11. Not more than one mining location shall be granted to any individual claimant upon the same lode or vein.

- 12. Where land is used or occupied for milling purposes, reduction works, or other purposes incidental to mining operations, either by the proprietor of a mining location or other person, such land may be applied for and patented, either in connection with or separate from a mining location, in the manner hereinbefore provided for the application for and the patenting of mining locations, and may be held in addition to any such mining location; but such additional land shall in no case exceed five acres in extent, and shall be paid for at the same rate as a mining location.
- 13. The Minister of the Interior may grant a location for the mining of iron not exceeding 160 acres in area, which shall be bounded by due north and south and east and west lines, and its breadth and length shall be equal: Provided, that should any person making an application purporting to be for the purpose of mining either iron, thus obtain, whether in good faith or fraudulently, possession of a valuable mineral deposit other than iron, his right in such deposit shall be restricted to the area hereinbefore prescribed for other minerals, and the rest of the location shall thereupon revert to the Crown for such disposition as the Minister may direct.
- 14. When there are two or more applicants for any mining location, no one of whom is the original discoverer or his assignee, the Minister of the Interior, if he sees fit to dispose of the location, shall invite their competitive tenders, or shall put it up to public tender or auction as he may deem expedient.
- on the back of the receipt or certificate of assignment (Forms B and G, in the schedule hereto), and the execution thereof shell be attested by two disinterested witnesses; upon the deposit of the receipt or certificate with such assignment executed and attested as herein provided, in the office of the Agent, accompanied by a registration fee of two dollars, the Agent shall give to the assignee a receipt in the form G in the schedule hereto, which certificate shall entitle the assignee to all the rights and privileges of the original discoverer in respect of the claim assigned; and the said assignment shall be forwarned to the Minister of the Interior by the Agent, at the same time and in like manner as his other returns respecting Dominion Lands, and shall be registered in the Department of the Interior; and no assignment of the right to purchase a mining location which is not unconditional and in all respects in accordance with the provisions of this clause, and accompanied by the registration fee herein provided for, shall be recognized by the agent or registered in the Department of the Interior.
- 16. If application be made under the next preceding clause by the assignee of the right to purchase a mining location, and such claim is duly recognized and registered, as hereinbefore provided, such assignee shall by complying with these Regulations, become entitled to purchase the location for the price and on the terms prescribed thereby.

## II .- Placer Mining.

17. The Regulations hereinbefore laid down in respect to Quartz Mining shall be applicable to Placer Mining so far as they relate to entries, entry fees, assignments,

marking of locations, Agents' receipts, and generally where they can be applied, save and except as otherwise herein provided.

## NATURE AND SIZE OF CLAIMS.

- 18. The size of claims shall be as follows :--
- (a) For "bar diggings," a strip of land 100 feet wide at high water mark, and thence extending into the river to its lowest water level.
  - (b) For "dry diggings," 100 feet square.
- (c) "Creek and river claims" shall be 100 feet long, measured in the direction of the general course of the stream, and shall extend in width from base to base of the hill or bench on each side, but when the hills or benches are less than 100 feet apart the claim shall be 100 feet square; Provided, however, that in any case where the distance from base to base of the hill or bench exceeds ten chains, such claims shall be laid out in areas of ten acres each, the boundaries of such areas to be due north and south and east and west lines, and if within surveyed territory the said area of ten acres shall consist of one-fourth of a legal sub-division, and shall be marked on the ground in the manner prescribed by these regulations for marking quartz mining locations: Provided further, that any such claim intersected by a creek or river, shall, in addition to the stakes at the four corners thereof, have the points at which its boundaries may be intersected by the high water mark of the creek or river, on both sides of the creek or river, designated by posts of the same size which shall be driven into the ground the same depth and showing the same length above it as the posts prescribed by these Regulations in respect of quartz mining locations, and the said posts shall have marked upon them legibly, with a cutting instrument or with colored chalk, the name of the claimant in full and the date of such marking.
  - (d) "Bench claims" shall be 100 feet square.
- (e) Every claim on the face of any hill, and fronting on any natural stream or ravine, shall have a frontage of 100 feet, drawn parallel to the main direction thereof, and shall be laid out, as nearly as possible, in the manner prescribed by section 4 of these Regulations.
- (f) If any person or persons shall discover a new mine, and such discovery shall be established to the satisfaction of the Agent, claims of the following size, in dry, bar, bench, creek, or hill diggings, shall be allowed:—

To	one discov	verer	300 feet	in length.
"	a party of	two	600	66
66	"	three	800	"
66	"	four	000,1	"

and to each member of a party beyond four in number, a claim of the ordinary size only.

A new stratum of auriferous earth or gravel, situated in a locality where the claims are abandoned shall, for this purpose, be deemed a new mine, although the same locality shall have been previously worked at a different level; and dry diggings discovered in the vicinity of bar diggings shall be deemed a new mine, and vice versa,

## RIGHTS AND DUTIES OF MINERS.

- 19. The forms of application for a grant for placer mining, and the grant of the same, shall be those contained in forms H and I in the schedule hereto.
- 20. The entry of every holder of a grant for placer mining must be renewed and his receipt relinquished and replaced every year, the entry fee being paid each time.
- 21. No miner shall receive a grant of more than one mining claim in the same locality, but the same miner may hold any number of claims by purchase, and any number of miners may unite to work their claims in common upon such terms as they may arrange, provided such agreement be registered with the Agent, and a fee of five dollars paid for each registration.
- 22. Any miner or miners may sell, mortgage, or dispose of his or their claims, provided such disposal be registered with, and a fee of two dollars paid to the Agent who shall thereupon give the assignee a certificate in form J in the schedule hereto.
- 23. Every miner shall, during the continuance of his grant, have the exclusive right of entry upon his own claim, for the miner-like working thereof, and the construction of a residence thereon, and shall be entitled exclusively to all the proceeds realized therefrom; but he shall have no surface rights therein; and the Superintendent of Mines may grant to the holders of adjacent claims such right of entry thereon as may be absolutely necessary for the working of their claims, upon such terms as may, to him, seem reasonable.
- 24. Every miner shall be entitled to the use of so much of the water naturally flowing through or past his claim, and not already lawfully appropriated, as shall, in the opinion of the Superintendent of Mines, be necessary for the due working thereof; and shall be entitled to drain his own claim free of charge.
- 25. A claim shall be deemed to be abandoned and open to occupation and entry by any person when the same shall have remained unworked on working days by the grantee thereof for the space of seventy-two hours, unless sickness or other reasonable cause be shown, or unless the grantee is absent on leave.
- 26. A claim granted under these Regulations shall be continuously, and in good faith, worked, except as otherwise provided, by the grantee thereof or by some person on his behalf.
- 27. In tunnelling under hills on the frontage of which angles occur, or which may be of an oblong or elliptical form, no party shall be allowed to tunnel from any of the said angles, or from either end of such hills, so as to interfere with parties tunnelling from the main frontage.
- 28. Tunnels and shafts shall be considered as belonging to the claim for the use of which they are constructed, and as abandoned or forfeited by the abandonment or forfeiture of the claim itself.
- 29. For the more convenient working of back claims on benches or slopes, the Superintendent of Mines may permit the owners thereof to drive a tunnel through the claims fronting on any creek, ravine, or water-course, upon such terms as he may deem expedient.

## ADMINISTRATION.

- 30. In case of the death of any miner while entered as the holder of any mining claim, the provisions as to abandonment shall not apply either during his last illness or after his decease.
- 31. The Minister of the Interior shall take possession of the mining property of the deceased, and may cause such mining property to be duly worked, or dispense therewith, at his option; and he shall sell the property by private sale, or, after ten days' notice thereof, by public auction, upon such terms as he shall deem just, and out of the proceeds pay all costs and charges incurred thereby, and pay the balance, if any, to the legal representatives of the said deceased miner.
- 32. The Minister of the Interior, or any person authorized by him, shall take charge of ail the property of deceased miners until the issue of letters of administration.

## III. - Bed-Rock Flumes.

- 33. It shall be lawful for the Minister of the Interior, upon the application here-inafter mentioned, to grant to any bed-rock flume company, for any term not exceeding five years, exclusive rights of way through and entry upon any mining ground for the purposes of constructing, laying and maintaining bed-rock flumes.
- 34. These or more persons may constitute themselves into a bed-rock flume company; and every application by them for such grant shall state the names of the applicants and the nature and extent of the privileges sought to be acquired. Ten full days' notice thereof shall be given between the months of June and November, and between the months of November and June one month's notice shall be given, by affixing the same to a post planted in some conspicuous part of the ground or to face of the rock, and a copy thereof conspicuously upon the inner walls of the Land Office of the district. Prior to such application, the ground included therein shall be marked out in the manner prescribed in sub-clause (a) of clause four of these Regulations. It shall be compount for any person to protest before the Agent within the times hereinbefore prescribed for the notice of such application, but not afterwards, against such application being granted. Every application for a grant shall be accompanied by a deposit of \$100, which shall be returned if the application be refused, but not otherwise.
  - 35. Every such grant shall be in writing, in the form K in the schedule hereto.
- 36. The holders of claims through which the line of the company's flume is to run may put in a bed-rock flume in their claims to connect with the company's flume, upon giving the company ten days' notice in writing to that effect; but they shall maintain the like grade, and build their flume as thoroughly, and of as strong materials, as that built by such company.
- 37. Every bed-rock flume company shall lay at least fifty feet of flume during the first year and one hundred feet annually thereafter, until completion of the flume.
- 38. Any miners lawfully working any claims where a bed-rock flume exists, shall be entitled to tail their sluices, hydraulics and ground sluices into such flume, but

so as not to obstruct the free working of such flume, rocks, stones, boulders or otherwise.

39. Upon a grant being made to any bed-rock flume company, the Agent shall register the same, and the company shall pay for such registration a fee of \$10. They shall also pay, in advance, an annual rent of \$10 for each quarter of a mile of right of way legally held by them.

## IV. Drainage of Mines.

- 40. The Minister of the Interior may grant to any person or persons permission to run a drain or tunnel for drainage purposes through any occupied mining land, and may give such persons exclusive rights of way through and entry upon any mining ground for any term not exceeding five years, for the purpose of constructing a drain or drains for the drainage thereof.
- 41. The grantee shall compensate the owners of lands or holders of claims entered upon by him for any damage they may sustain by the construction of such tunnel or drain, and such compensation, if not agreed upon, shall be settled by the Superintendent of Mines, and be paid before such drain or tunnel is constructed.
- 42. Such drain or tunnel, when constructed, shall be deemed to be the property of the person or persons by whom it shall have been so constructed.
- 43. Every application for a grant shall state the names of the applicants, the nature and extent of the proposed drain or drains, the amount of toll (if any) to be charged, and the privileges sought to be acquired, and shall, save where the drain is intended only for the drainage of the claim of the person constructing the same, be accompanied by a deposit of \$25, which shall be refunded in case the application is refused, but not otherwise. Notice of the application shall be given and protests may be made in the same manner as provided in regard to bed-rock flumes.
- 44. The grant of the right of way to construct drains and tunnels shall be made in the form L in the schedule hereto. The grant shall be registered by the grantee in the office of the Agent, to whom he shall at the time pay a registration fee of \$5, or, if the grant gives power to collect tolls, a fee of \$10. An annual rent of \$10 shall be paid, in advance, by the said grantee for each quarter of a mile of right of way legally held by him save where the drain shall be for the purpose of draining only the claim of the person constructing the same.

## V.-Ditches.

45. The Minister of the Interior may, upon application hereinafter mentioned, grant to any person or persons, for any term not exceeding five years, or in special cases for such length of time as he may determine, the right to divert and use the water from any stream or lake, at any particular part thereof, and the right of way through and entry upon any mining ground, for the purpose of constructing ditches and flumes to convey such water; provided always, that every such grant shall be deemed as appurtenant to the mining claim in respect of which it has been obtained, or is required in connection with reduction works, sampling works, stamp mills, concentrating works, or other works connected with mining operations, and whenever

the claim shall have been worked out or abandoned, or whenever the occasion for the use of such water upon the claim or in connection with such works shall have permanently ceased, the grant shall cease and determine.

- 46. Twenty days' notice of the application shall be given, in accordance with Form M in the schedule to these Regulations, by affixing the same to a post planted in some conspicuous part of the Land Office for the district, and any person may protest within such twenty days, but not afterwards, against such application being wholly or partially granted.
- 47. Every application for a grant of water exceeding 200 inches shall be accompanied by a deposit of \$25, which shall be refunded in case the application is refused, but not otherwise.
- 48. Every such application shall state the names of the applicants, the name or description of the stream or lake to be diverted, the quantity of water to be taken, the locality for its distribution, the price (if any) to be charged for the use of such water, and the time necessary for the completion of the ditch. The grant shall be in the form N in the schedule hereto.
- 49. Every grant of a water privilege on occupied creeks shall be subject to the rights of such miners as shall, at the time of such grant, be working on the stream above or below the ditch head, and of any other persons lawfully using such water for any purpose whatsoever.
- 50. If, after the grant has been made, any miner or miners locate and bona fide work any mining claim below the ditch head, on any stream so diverted, he or they collectively shall be entitled to 40 inches of water if 200 inches be diverted, and 60 inches if 300 inches be diverted, and no more, except upon paying to the owner of the ditch, and all other persons interested therein, compensation equal to the amount of damage sustained by the diversion of such extra quantity of water as may be required; and in computing such damage, the loss sustained by any claims using water therefrom, and all other reasonable losses, shall be considered.
- 51. No person shall be entitled to a grant of the water of any stream for the purpose of selling the water to present or future claim holders on any part of such stream. The Minister of the Interior may, however, grant such privileges as he may determined just, when such ditch is intended to work bench or hill claims fronting on any such stream, provided that the rights of miners then using the water so applied for be protected.
- 52. The Minister of the Interior may, on the report of the Superintendent of Mines that such action is desirable, order the enlargement or alteration of any ditch, and fix the compensation (if any) to be paid by parties to be benefited thereby.
- 53. Every owner of a ditch or water privilege shall take all reasonable means for utilizing the water granted to him; and, if he wilfully take and waste any unreasonable quantity of water, the Minister may, if such offence be persisted in, declare all rights to the water forfeited.

- 54. The owner of any ditch or water privilege may distribute the water to such persons and on such terms as he may deem advisable, within the limits mentioned in this grant; provided always, that such owner shall be bound to supply water to all miners who make application therefor in a fair proportion, and shall not demand more from one person than from another, except where the difficulty of supply is enhanced.
- 55. Any person desiring to bridge any stream, claim or other place, for any purpose, or to mine under or through any ditch or flume, or to carry water through or over any land already occupied, may, in proper cases, do so with the written sanction of the Superintendent of Mines. In all such cases the right of the party first in possession shall prevail so as to entitle him to compensation if the same be just.
- 56. In measuring water in any ditch or sluice, the following rules shall be observed: The water taken into a ditch or sluice shall be measured at the ditch or sluice head; no water shall be taken into a ditch or sluice except in a trough placed horizontally at the place at which the water enters it, and which trough shall be extended two feet beyond the orifice for the discharge of the water; one inch of water shall mean the quantity that will pass through a rectangular orifice two inches high by half an inch wide, with a constant head of seven inches above the upper side of the orifice.
- 57. Whenever it shall be intended, in forming or upholding any ditch, to enter upon and occupy any part of an entered claim, or to dig or loosen any earth or rock, within four feet of any ditch not belonging solely to the registered owner of such claim, three days' notice, in writing, of such intention shall be given, before entering or approaching within four feet of such other property.
- 58. Any person engaged in the construction of any road or work may, with the sanction of the Minister of the Interior, cross, divert or otherwise interfere with any ditch, water privilege or other mining rights whatsoever, for such period as the Minister shall approve.
- 59. The Minister shall order what compensation for every such damage or interference shall be paid, and when and to whom, and whether any and what works, damaged or affected by such interference as aforesaid, shall be replaced by flumes or otherwise repaired by the person or persons inflicting any such damage.
- 60. The owners of any ditch, water privilege or mining right shall, at their own expense, construct, secure and maintain, all culverts necessary for the passage of waste and superfluous water flowing through or over any such ditch, water privilege or right.
- 61. The owners of any ditch or water privilege shall construct and secure the same in a proper and substantial manner, and maintain the same in good repair to the satisfaction of the Superintendent of Mines, and so that no damage shall occur to any road or work in its vicinity from any part of the works of such ditch, water privilege or right.
- 62. The owners of any ditch, water privilege or right, shall be liable, and shall make good, in such manner as the Superintendent of Mines shall determine, all damages which may be occasioned by or through any part of the works of such ditch, water privilege or right, breaking or being imperfect.

63. Nothing herein contained shall be construed to limit the right of the Lieutenant-Governor of the North-West Territories in Council, or of the proper authority in any Province containing Dominion Lands, to lay out, from time to time, public roads across, through, along, or under any ditch, water privilege or mining right, without compensation.

## VI. - General Provisions.

## INTERPRETATION.

- 64. In these Regulations the following expressions shall have the following meanings respectively, unless inconsistent with the context:—
  - "Minister" shall mean the Minister of the Interior.
- "Agent" or "Local Agent" shall mean the Agent of Dominion Lands for the district, or other officer appointed by the Government for the particular purpose referred to.
  - "Mineral" shall include all minerals whatsoever other than coal and petroleum.
- "Close Season" shall mean the period of the year during which placer mining is generally suspended.
- "Miner" shall mean a person holding a mining location or a grant for placer mining.
- "Claim" shall mean the personal right of property in a placer mine or diggings during the time for which the grant of such mine or diggings is made.
- "Claimant" shall mean a person who has obtained an entry for a mining location with a view to patent.
- "Bar Diggings" shall mean any mine over which a river extends when in its flooded state.
  - "Dry Diggings" shall mean any mine over which a river never extends.

The mines on benches shall be known as "Bench Diggings," and shall, for the purpose of defining the size of such claims, be excepted from "Dry Diggings."

- "Streams and Ravines" shall include water-courses, whether usually containing water or not, and all rivers, creeks and gulches.
- "Ditch" shall include a flume or race, or other artificial means for conducting water by its own weight, to be used for mining purposes.
- "Ditch Head" shall mean the point in a natural water-course or lake where water is first taken into a ditch.
- "Placer Mining" shall mean the working of all forms of deposits, excepting veins of quartz or other rock in place.
- "Quartz Mining" shall mean the working of veins of quartz or other rock in place.
- "Location" shall mean the land entered by, or patented to, any person for the purpose of quartz mining.

## HEARING AND DECISION OF DISPUTES.

- 65. The Superintendent of Mines shall have power to hear and determine all disputes in regard to mining property arising within his district, subject to appeal by either of the parties to the Commissioner of Dominion Lands.
- 66. No particular forms of procedure shall be necessary, but the matter complained of must be properly expressed in writing, and a copy of the complaint shall be served on the opposite party not less than *seven* days before the hearing of the said complaint.
- 67. The complaint may, by leave of the Superintendent of Mines, be amended at any time before or during the proceedings.
- 68. The complainant shall, at the time of filing his complaint, deposit therewith a bond-fee of \$20, which shall be returned to him if the complaint proves to have been well founded, and not otherwise, except for special cause, by direction of the Minister of the Interior.
- 69. In the event of the decision of the Superintendent of Mines being made the subject of an appeal to the Commissioner of Dominion Lands, the appellant shall, at the time of lodging the appeal, deposit with the Agent a bond-fee of \$20, which shall be returned to the said appellant if his appeal proves to have been well founded, and not otherwise, except for special cause, by direction of the Minister of the Interior.
- 70. The appeal must be in writing and must be lodged with the Superintendent of Mines not more than three days after his decision has been communicated in writing to all the parties interested, and must state the grounds upon which the said decision is appealed from.
- 71. If the Commissioner of Dominion Lands decides that it is necessary to a proper decision of the matter in issue to have an investigation on the ground, or, in cases of disputed boundaries or measurements, to employ a surveyor to measure or survey the land in question, the expense of the inspection or re-measurement or resurvey, as the case may be, shall be borne by the litigants, who shall pay into the hands of the said Commissioner, in equal parts, such sum as he may think sufficient for the same, before it takes place; otherwise, it shall not proceed, and the party who refuses to pay such sum shall be adjudged in default. The said Commissioner shall subsequently decide in what proportion the said expense should be borne by the parties respectively, and the surplusage, if any, shall then be returned to the parties, as he may order.
- 72. All bond-fees adjudged as forfeited and all payments retained under the last preceding section, shall, as soon as decision has been rendered, and all entry and other fees or moneys shall, as soon as they have been received by him, be paid by the said Agent or Commissioner to the credit of the Receiver-General in the same manner as other moneys received by him on account of Dominion Lands.

## LEAVE OF ABSENCE.

73. The Agent in each district shall, under instructions from the Minister of the Interior, declare the close season in his district.

- 74. Each holder of a mining location or of a grant for placer mining shall be entitled to be absent from his mining location or diggings, and to suspend work thereon during the close season.
- 75. The Agent shall have power to grant leave of absence to the holder of a mining location or grant for placer mining pending the decision of any dispute in which he is concerned under these Regulations.
- 76. In cases where water is necessary to the continuance of mining operations, and the supply of water is insufficient, the Superintendent of Mines shall have power to grant leave of absence to the holder of the grant during such insufficiency, but no longer, except by permission of the Minister of the Interior.
- 77. Any miner or miners shall be entitled to leave of absence for one year from his or their diggings, upon proving to the satisfaction of the Superintendent of Mines that he or they has or have expended on such diggings, in cash, labour or machinery, an amount of not less than \$200 on each of such diggings, without any return of gold or other minerals in reasonable quantities for such expenditure.
- 78. The time reasonably occupied by the locator of a claim in going to, and returning from, the office of the Agent or Superintendent of Mines to enter his claim, or for other purposes prescribed by these Regulations, shall not be counted against him, but he shall, in all such cases, be deemed to be absent on leave.

## MISCELLANEOUS.

- 79. The Minister of the Interior shall, from time to time, as he may think fit, declare the boundaries of mineral and mining districts, and shall cause a description of the same to be published in the Canada Gazette.
- 80. The Minister of the Interior may direct mineral and mining locations to be laid out within such districts wherever, from report of the Director of the Geological Survey, or from other information, he has reason to believe there are mineral deposits of economic value, and may sell the same to applicants therefor, who, in his opinion, are the and intend in good faith to work the same; or, he may from time to time, cause the said locations to be sold by public auction or tender. Such sales shall be for cash, and at prices in no case lower than those prescribed for locations sold to original discoverers, and shall otherwise be subject to all the provisions of these Regulations.
- 81. The Minister of the Interior may grant to any person or persons who have a mining location and are actively developing the same, an additional location adjacent to and not exceeding it in area, provided the person or persons holding such location shall show to the satisfaction of the Minister of the Interior that the vein or lode being developed on the location will probably extend outside of either of the vertical lines forming the side boundaries of the location before it has reached the depth at which it can be profitably mined.
- 82. Persons desirous of obtaining quarries for stone on vacant Dominion Lands may do so under these Regulations; but the Minister of the Interior may require the payment of a royalty not exceeding five per cent. on account of the sales of the pro-

duct of such quarries, or the land may be sold not subject to such royalty at such price as may be determined.

83. Returns shall be made by the grantee, sworn to by him, or by his agent or other employé in charge of the mine, at monthly or other such intervals as may be required by the Minister of the interior, of all products of his mining location and of the price or amount he received for the same.

84. The Minister of the Interior shall have the power to summarily order any mining works to be so carried on as not to interfere with or endanger the safety of the public, any public work or highway, or any mining property, mineral lands, mining claims, bed-rock drains or flumes; and any abandoned works may, by his order, be either filled up or guarded to his satisfaction, at the cost of the parties who may have constructed the same, or in their absence upon such terms as he shall think fit.

85. The Superintendent of Mines, acting under instructions to be from time to time issued by the Minister of the Interior, shall cause to be laid out, at the expense of the person or persons applying for the same, a space of ground for deposits of leavings and deads from any tunnel, claim or mining ground.

#### FORFEITURE.

86. In the event of the breach of these Regulations, or any of them by any person holding a grant for Quartz or Placer Mining from the Crown other than Crown Patents, or from the Minister of the Interior, or from any duly authorized officer of Dominion Lands, such right or gran, shall be absolutely forfeited *ipso facto*, and the person so offending shall be incapable thereafter of acquiring any such right or grant, unless for special cause it is otherwise decided by the Minister of the Interior.

# AN ACT

RELATING TO

# GOLD and OTHER MINERALS

EXCEPTING COAL

IN

BRITISH COLUMBIA.

As Amended 23rd April, 1892.

## INDEX TO CONTENTS.

- I Short Title.
- 2 Interpretation.

## PART I.

## I ree Miners and their Privileges.

- 3 Who may be a free miner.
- 4 Duration of Certificate.
- 5 Form of Certificate.
- 6 Application at Recorder's Office in his absence.
- 7 Substituted Certificate.
- 8 Penalty for mining without certificate.
- 9 Uncertificated person not entitled to interest in mining property. Proviso.
- 10 When a free miner may prospect and mine. Proviso.
- 11 Right to cut timber for mining.
- 12 Right to kill game.
- 13 Placer Mining Act.

## PART II.

## MINERAL CLAIMS AND MINES.

## Locating, Recording, Working, and Crown Grants.

- 14 Free Miner's Claim.
- 15 How staked out.
- 16 Location made on Sunday.
- 17 Where staking out cannot be properly 44 What passes by Crown grant when all
- 19 Record of Claims.
- 20 When a free miner is entitled to re-
- 21 Mining Recorder's Office.
- 22 Recording claims in wrong district.

#### Sec.

- 23 Application at Recorder's Office in his absence.
- 24 Duration of claim and duties of claim holder.
- 25 Dispute as to Title.
- 26 What claims a free miner may hold.
- 27 Abandonment of claim.
- 28 Machinery on abandoned claim.
- 20 Re-location of abandoned claim.
- 30 Right to lodes discovered in a tunnel.
- 34 Interest in claim a chattel interest.
- 35 Purchase of mineral claim.
- 36 Certificate of improvements.
- 37 (1) Objection to and validity of certificate of improvements.
  - (2) Adverse claim to be on oath, &c. Proceedings to be stayed.
    - Adverse claimant to commence proceedings.
    - Certified copy of judgment may be filed.
    - Certificate of improvements after judgment.
- 38 Effect of certificate of improvements.
- 39 Record of certificate of improvements entitles owner to Crown grant. Railway Belt.
- 40 Application for Crown grant.
- 41 Transfer of claim after application for certificate.
- 42 Crown grant does not invalidate a lien.
- 43 What passes by Crown grant on waste lands.

## Form.

minerals (save coal) have been reserved.

#### Form.

## Claim on timber lands.

45 What passes by Crown grant where Gold and Silver have been reserved. Form.

Sec

- 48 Adverse claim affecting only portion of claim.
- 49 After judgment is given.
- 50 Records of documents and Title.
- 51 Valid transfer of mineral claim.
- 52 Transfer of Real Estate under "Gold Mining Amendment Act 1873."
- 53 Death of free miner.
- 54 Faults of Government Officials.

## Mill Sites.

- 55 Location of Mill Sites.
- 56 Recorder may grant lease for one year.
- 57 Application for mill site.
- 58 What passes by Crown grant of mill site.

Form.

## Tunnels and Drains.

59 License to run tunnels and drains.

## Water Rights.

- 60 Grant of Water Rights.
- 61 What must be done before applying for a grant.
- 62 Record of grant.
- 64 Priority of claim.
- 65 Date of grant.
- 66 Rights of miners working on the stream.
- 67 Water not to be sold.
- 68 Commencement of construction of works.
- 69 Change of place of diversion.
- 70 Wilful waste of water.
- 71 Power to bridge streams.
- 72 Rules for measurement of water.
- 73 Notice to be given on approaching any ditch.
- 74 Right to divert a ditch.
- 75 Owner to provide for waste water.
- 76 Owner to keep ditch in repair.
- 77 Owner liable for damages.
- 78 What constitutes sufficient notice.
- 79 Renewal of term for water right.
- 80 Chief Commissioner may lay out roads.

Sec.

## PART III.

## Mining Partnerships.

- 81 Application.
- 82 Partnerships to be annual.
- 83 Scope of partnership.
- 84 Record of Mining Partnerships.
- 85 Failure to keep up certificate.
- 86 Partner's right to vote.
- 87 Majority to make assessments.
- 88 Assessments to be paid within thirty days.
- 89 Default in payment of assessment by partner.
- 90 Effect of notice of abandonment.
- 91 Title to abandoned share vests in continuing partnerships.
- 92 Partner may sell his interest.
- 93 After sale partner not liable for debts of partnership.

## Limited Liability.

- 94 Limited Liability.
- 95 Addition of Limited Liability to company's name.
- 96 Effect of Limited Liability.
- 97 Accounts to be kept.
- 98 Partner may sell.
- 99 After sale, partner not liable for debts of partnership.
- 100 Dividends.
- 101 Appointment of foreman.
- 102 To what partnerships liable.
- 103 Failure to comply with provisions.

## PART IV.

## Mining Recorders—Appointment, Duties, Powers.

- 104 Appointment of.
- 105 Election of Recorder by miners.
- 106 Recorder to issue certificates.
- 907 Book of Forms.
- 38 Books to be kept by Recorder.
- 110 Issue of Certificates.

Sec.

III Filing and record of affidavit and certificate.

112 Record of certificate of improvements.

113 What Recorder must record.

114 Record of abandonment.

115 How records are to be made.

116 Ditto.

117 Record of Documents.

118 Date of entry.

119 Book to be opened for inspection.

120 Office copies to be evidence.

121 Duty of Recorder on receiving application for Crown grant.

122 Duties with reference to mill sites.

123 Recorder to collect fees.

125 Mining Divisions.

126 Effect of establishment of Recorder's office in mining district.

127 Gold Commissioner has all Powers of Mining Recorder.

128 Office hours.

PART V.

GOLD COMMISSIONER'S MINISTERIAL POWERS.

Tunnels and Drains.

129 Commissioner may grant license for tunnels.

#### Water.

130 Grant of water right.

131 Renewal of grant of water right.

132 Forfeiture of grant.

133 Record of forfeiture.

134 Change of place of diversion.

135 Grant of authority to make a bridge over ditch, &c.

136 Owner of ditch liable for damages.

130 Re-location of claim.

140 Marking out space for deposits.

141 Commissioner to provide for public safety.

142 Crown Grants under, "Gold Mining Amendment Act, 1873."

143 Issue of lease of mill site.

144 Certificate of work on mill site.

Sec

145 Commissioner to forward documents, &c., to Chief Commissioner of Lands and Works.

146 Power to carry out Act.

Administration.

148 Commissioner to administer estate of intestate deceased miner.

PART VI.

County Courts.

JURISDICTION, PROCEDURE, FORMS AND COSTS.

149 Jurisdiction of County Courts in mining matters.

150 Mining jurisdiction.

151 Power of County Courts and Officers.

152 Adjoining districts.

153 Summonses returnable forthwith.

154 Courts may decide on the ground.

155 Issues of fact may be tried by a jury.

156 Costs.

157 County Court has jurisdiction over land in certain cases.

158 Writs of Capias ad respondendum ne exeat regno and capias ad satisfaciendum.

PART VII.

Penal and Miscellaneous.

159 Penalty for Contravention of Act.

160 Recovery of Penalties.

161 Fines, &c., to be paid into Consolidated Revenue.

162 Saving rights existing before the passing of this Act.

163 Copies of Act.

164 Before whom affidavits must be made.

PART VIII.

Repealing Clause.

165 Repealing clause.

## An Act relating to Gold and other Minerals excepting Coal (as amended in 1892.)

Her Majesty, by and with the advice and consent of the Legislative Assembly of the Province of British Columbia, enacts as follows:—

#### Short Title.

I. This Act may be cited as the "Mineral Act, 1891." 1891, c. 25 s. 1.

## Interpretation.

- 2. In the construction of this Act the following expressions shall have the following meanings respectively, unless inconsistent with the context:—
  - "Mine" shall mean any land in which any vein or lode, or rock in place, shall be mined for gold or other minerals, precious or base, except coal:
  - "Rock in place" shall mean all rock in place bearing valuable deposits of gold, silver, cinnabar, lead, copper, iron, or other minerals usually mined, except coal:
  - "Vein" or "lode:" whenever either of these terms is used in this Act, "rock in place" shall be deemed to be included:
  - "Mineral claim" shall mean the personal right of property or interest in any mine:
  - "Mining property" shall include every mineral claim, ditch, millsite, or water right used for mining purposes, and all other things belonging to a mine or used in the working thereof:
  - "Legal posts" shall mean a stake standing not less than four feet above the ground, and squared or faced on four sides for at least one foot from the top, and each side so squared or faced shall measure at least four inches on its face so far as squared or faced, and any stump or tree cut off and squared or faced to the above height and size:
  - "Mill-site" shall mean a plot of ground located, as defined by this Act, for the purpose of erecting thereon any machinery or other works for transporting, crushing, reducing, or sampling ores, or for the transmission of power for working mines;
  - "Streams" shall include all natural water courses, whether usually containing water or not, and all rivers, creeks, and gulches:
  - "Ditch" shall include a flume, pipe, or race, or other artificial means for conducting water by its own weight, to be used for mining purposes:
  - "Ditch head" shall mean the point in a natural water-course, or lake, or other source, where water is first taken into a ditch:

- "Free miner" shall mean a person, or joint stock company, or foreign company named in, and lawfully possessed of, a valid existing free miner's certificate, and no other:
- "Record," "register," and "registration" shall have the same meaning, and shall mean an entry in some official book kept for that purpose:
- "Full interest" shall mean any mineral claim of the full size, or one of several shares into which a mineral claim shall be equally divided:
- "Cause" shall include any suit or action:
- "Judgment" shall include "order" or decree:"
- "Mineral" shall include all minerals, precious or base (other than coal) found in veins, lodes, or rock in place, and whether such minerals are found separately or in combination with each other:
- "Real estate" shall mean any mineral land held in fee simple under this or any Act relating to gold mines, or to minerals other than coal:
- "Joint stock company" shall mean any company duly incorporated for mining purposes under the "Companies Act," "Companies Act, 1890," and any company duly incorporated in British Columbia for mining purposes under the "Companies Act, 1862" (Imperial), and shall include all companies falling under the definition of a foreign company in the "Companies Act." 1891, c. 25, s. 2.

## Part I.

## Free Miners and their Privileges.

- 3. Every person over, but not under, eighteen years of age, and every joint stock company, shall be entitled to all the rights and privileges of a free miner, and shall be considered a free miner, upon taking out a free miner's certificate. A minor who shall become a free miner shall, as regards his mining property and liabilities contracted in connection therewith, be treated as of full age. A free miner's certificate issued to a joint stock company shall be issued in its corporate name. A free miner's certificate shall not be transferable. 1891, c. 25, s. 3.
- 4. A free miner's certificate may be granted for one or more years, to run from the date thereof, or from the expiration of the applicant's then existing certificate, upon the payment therefor of the fees set out in the Schedule of fees to this Act. Only one person or one joint stock company shall be named therein. 1891, c. 25, s. 4.
  - 5. A free miner's certificate shall be in the following form :-

#### BRITISH COLUMBIA.

## Free Miner's Certificate.

#### NOT TRANSFERABLE.

Valid for year only.

This is to certify that of has paid me this day the sum of , and is entitled to all the rights and privileges of a free miner for of , 18 .

(Signature of Gold Commissioner or Mining Recorder, as the case may be.)

No.

1891, c. 25, s. 5.

Date,

- 6. If any person or joint stock company shall apply for a free miner's certificate at the Mining Recorder's office during his absence, and shall leave the fee required by this Act with the officer or other person in charge of the said office, he or it shall be entitled to have such certificate from the date of such application; and any free miner shall at any time be entitled to obtain a free miner's certificate commencing to run at the expiration of his then existing free miner's certificate, provided that when he applies for such certificate he shall produce to the Mining Recorder, or in case of his absence shall leave with the officer or other person in charge of the Mining Recorder's office, such existing certificate. 1891, c. 25, s. 6.
- 7. If any free miner's certificate be accidentally destroyed or lost, the owner thereof may, on payment of the fees set out in the Schedule to this Act, have a true copy of it, signed by the Mining Recorder, or other person by whom or out of whose office the original was issued. Every such copy shall be marked "substituted certificate;" and unless some material irregularity be shown in respect thereof, every original or substituted free miner's certificate shall be evidence of all matters therein contained. 1891, c. 25, s. 7.
- 8. Every person and joint stock company engaged in mining for minerals (other than coal) shall take out a free miner's certificate, and every person or joint stock company who mines or works as a miner in any mineral claim, mine held as real estate, or tunnel, or on any flume, drain or ditch, without having taken out and obtained such certificate, shall, on conviction thereof in a summary way, forfeit and pay a penalty not exceeding twenty-five dollars, besides costs: Provided always, that nothing herein contained shall prejudice the right to collect wages or payment for work done by any person who, though not being a free miner, has rendered himself liable to the above penalty. 1891, c. 25, s. 8.
- 9. No person or joint stock company shall be recognized as having any right or interest in or to any mineral claim, or any minerals therein, or in or to any water right, mining ditch, drain, tunnel, or flume, unless he or it shall have a free miner's certificate unexpired. And on the expiration of a free miner's certificate the owner thereof shall absolutely forfeit all his rights and interests in or to any mineral claim, and all or any minerals therein, and in or to any and every water right, mining ditch, drain, tunnel, or flume, which may be held or claimed by such owner of such expired free miner's certificate, unless such owner shall, on or before the day following the expiration of such certificate, obtain a new free miners's certificate: Provided, nevertheless, that a shareholder in a joint stock company need not be a free miner, and though not a free miner, shall be entitled to buy, sell, hold, or dispose of any shares therein: And provided, also, that this section shall not apply to mineral claims for which a certificate of improvement or Crown grant has been issued. 1891, c. 25, s. 9.
- Io. Every free miner shall, during the continuance of his certificate but not longer, have the right to enter, locate, prospect, and mine upon any waste lands of the Crown for all minerals other than coal, and upon all lands the right whereon to so enter upon, prospect, and mine all minerals other than coal shall have been, or here-

after shall be, reserved to the Crown and its licensees, and also to enter, locate, prospect, and mine for gold and silver upon any lands the right whereon to so enter and mine such gold and silver shall have been, or shall be, reserved to the Crown and its licensees. Excepting out of all the above description of lands any land occupied by any building, and any land falling within the curtilage of any dwelling house, and any orchard, and any land for the time being actually under cultivation, and any land lawfully occupied for mining purposes other than placer mining, and also Indian reservations: Provided that where any hydraulic mining works, established in accordance with the "Placer Mining Act, 1891," have been in operation, the land which may have been uncovered by the operation of such works shall not be located or mined upon by any free miner other than the person or persons carrying on such hydraulic works for a space of six months next after the same shall have been so uncovered: Provided that in the event of such entry being made upon lands already lawfully occupied for other than mining purposes, such free miner, previously to such entry, shall give adequate security to the satisfaction of the Gold Commissioner for any loss or damages which may be caused by such entry; and provided that after such entry he shall make full compensation to the occupant or owner of such lands for any loss or damages which may be caused by reason of such entry; such compensation, in case of dispute, to be determined by the Court having jurisdiction in mining disputes, with or without a jury. 1891, c. 25, s. 10; 1892, c. 32, s. 3.

- 11. Any free miner may enter upon any Crown Lands or lands covered by timber leases, or any lands the timber whereon has been reserved by the Crown, to cut such timber as may be required for the purposes of the claim or claims worked by him alone, or by him in partnership with another or others. 1891, c. 25, s. 11; 1892, c. 32, s. 4.
- 12. Any free miner shall be at liberty at any period of the year, while actually prospecting or engaged in mining, to kill game for his own use. 1891, c. 25, s. 12.
- 13. A free miner shall have all the rights and privileges granted to free miners by the "Placer Mining Act." 1891, c. 25, s. 13.

## Part II.

## MINERAL CLAIMS AND MINES.

## Locating, Recording, Working and Crown Grants.

- 14. Any free miner desiring to locate a mineral claim shall, subject to the provisions of this Act with respect to land which may be used for mining, enter upon the same and locate a plot of ground, where possible, not exceeding 1,500 feet in length by 1,500 feet in breadth in a rectangular form, that is to say, all the angles shall be right angles, but the lines need not necessarily be meridianal. In defining the size of a mineral claim it shall be measured horizontally, irrespective of inequalities on the surface of the ground. 1892, c. 32, s. 5.
- 15. A mineral claim shall be marked by two posts, each post being at least four inches square and four feet above the surface of the ground. The posts shall be numbered I and 2, and upon each post shall be written the name given to the mineral claim, the date of the location, and the name of the locator. Upon No. I post there

shall be written, in addition to the foregoing, "Initial Post," the approximate compass bearing of No. 2 post, and a statement as to whether the claim lies to the *right* or *left* of the line from No. 1 to No. 2. Thus:—"(Name of claim)," "(date)," "A.B.'s claim," "Initial post," "Direction of No. 2 north-east," claim lies to right (or left) of line from No. 1 to No. 2 post.

It shall not be lawful to move No. 1 post, neither shall it be lawful to move No. 2 post, except for the correction of distance by the Provincial Government Surveyor. Nos. 1 and 2 posts shall govern the direction of one side of the claim.

- (a) The owner of a mineral claim shall be entitled to all minerals which may lie within his claim, but he shall not be entitled to mine outside the boundary lines of his claim continued vertically downwards:
- (b) This Act shall not prejudice the rights of claim-owners who have located their claims under former Acts. 1892, c. 32, s. 5.
- 16. Any location made upon Sunday or any public holiday shall not for that reason be invalid, any law or statute to the contrary notwithstanding. 1891, c. 25, s. 16.
- 17. In cases where, from the nature or shape of the ground, it is impossible to mark the side line of the claim, as provided by this Act, then the claim may be marked by placing posts as nearly as possible to the side line, and noting the distance and direction such posts may be from such side line, which distance and direction shall be set out in the record of the claim. 1891, c. 25, s. 17; 1892, c. 32, s. 6.
  - 18. [Repealed by 1892, c. 32, s. 2.]
- 19. Every free miner locating a mineral claim shall record the same with the Mining Recorder of the district within which the same is situate, within fifteen days after the location thereof, if located within ten miles of the office of the said Mining Recorder. One additional day shall be allowed for such record for every additional ten miles, or fraction thereof. Such record shall be made in a book to be kept for the purpose in the office of the said Mining Recorder, in which shall be inserted the name of the claim, the name of each locator, the number of each locator's free miner's certificate, the locality of the mine, the direction of the side line, the length in feet, the date of location, and the date of the record. Such record shall be, as near as may be possible, in the Form B in the Schedule to this Act, and a certified copy thereof shall be given by the Mining Recorder to the free miner or his agent. A claim which shall not have been recorded within the prescribed period shall be deemed to have been abandoned. 1891, c. 25, s. 19; 1892, c. 32, s. 7.
- 20. A free miner shall not be entitled to a record of a mineral claim until he shall have furnished the said Mining Recorder with all the above particulars. 1891, c. 25, s. 20.
- 21. Upon the establishment of a mining division and the opening of a Mining Recorder's Office therein, under the authority of this Act, such office and none other shall be the proper office for recording all mineral claims within such mining division, and making all records in respect thereof. 1891, c. 25, s. 21.

22. If through ignorance any free miner shall record a mineral claim in a different district or mining division to that in which such claim is situate, such error shall not affect his title to such claim, but he shall, within fifteen days from the discovery of his error, record such claim in the district or mining division in which it is situate, and such new record shall bear the date of the first record, and a note shall be made thereon of the first error and of the date of the rectification of the same. 1891, c. 25, s. 22.

23. If a free miner applies at the Mining Recorder's Office during his absence to record a mineral claim, or any document or other matter required by this Act to be recorded, and leaves the fee required by this Act, and the particulars and information required to enable the Mining Recorder to make such record with the officer or other person in charge of said office, he shall be entitled to have such record dated on the date of such application. 1891, c. 25, s. 23.

24. Any free miner having duly located and recorded a mineral claim shall be entitled to hold the same for the period of one year from the recording of the same, and thence from year to year, without the necessity of re-recording: Provided, however, that during each year and each succeeding year, such free miner shall do or cause to be done, work on the claim itself to the value of one hundred dollars, and shall satisfy the Gold Commissioner or Mining Recorder that such work has been done, by an affidavit of the free miner or his agent, setting out a detailed statement of such work, and shall obtain from such Gold Commissioner or Mining Recorder, and shall record a certificate of such work having been done: Provided, also, that all work done outside of a mineral claim with intent to work the same shall, if such work have direct relation and be in direct proximity to the claim, be deemed, if to the satisfaction of the Gold Commissioner or Mining Recorder, for the purposes of this section, to be work done on the claim: Provided, further, that any free miner, being the holder of adjoining mineral claims, or any two or more free miners who locate and record adjoining mineral claims, to be worked by them in partnership under the provisions of any Act for the time being in force, shall, subject to filing a notice of their intention with the Gold Commissioner or Mining Recorder, be allowed to perform on any one or more of such claims all the work required to entitle him or them to a certificate for work for each claim so held by him or them. If such work shall not be done, or if such certificate shall not be so obtained and recorded, in each and every year, the claim shall be deemed vacant and abandoned, any rule of law or equity to the contrary notwithstanding. 1891, c. 25, s. 24; 1892, c. 32, s. 8.

25. In case of any dispute as to the title to a mineral claim priority of record will determine the right, subject to any question as to the validity of the record, and subject also to a compliance by the free miner with the provisions of this Act. 1892, c. 32, s. 9.

26. No free miner shall be entitled to hold in his own name or in the name of any other person, more than one mineral claim on the same vein or lode, except by purchase, but a free miner shall be entitled to locate and record on separate veins or lodes additional claims, not exceeding two in each mining division; provided that not

more than one claim is located on each separare vein or lode, to the number of two in all, as aforesaid. 1891, c. 25, s. 26; 1892, c. 32, s. 10.

- 27. A free miner may at any time abandon any mineral claim, by giving notice in writing of such intention to abandon to the mining Recorder, and from the date of such notice all interest of such free miner in such claim shall cease. 1891, c. 25, s. 27.
- 28. When a free miner abandons a mineral claim he shall have the right to take from the same any machinery and any personal property which he may have placed on the claim, and any ore which he may have extracted therefrom, within such time as shall be fixed by the Gold Commissioner or Mining Recorder. 1891, c. 25, s. 28.
- 29. No free miner shall be entitled to re-locate any mineral claim, or any portion thereof, which he shall have failed to record within the prescribed period, or which he shall have abandoned or forfeited, unless he shall have obtained the written permission of the Gold Commissioner to make such re-location; and he shall hold no interest in any portion of such mineral claim, by location, without such permission. 1891, c. 25, s. 29; 1892, c. 32, s. 11.
  - 30. [Repealed by 1892, c. 32, s. 2.]
  - 31. [Repealed by 1892, c. 32, s. 2.]
  - 32. [Repealed by 1892, c. 32, s. 2.]
- 33. Where a tunnel is run for the development of a vein or lode the owner of such tunnel shall, in addition to any mineral claim legally held by him, have the right to all veins or lodes discovered in such tunnel: Provided that the ground containing such veins or lodes be marked out by him as a mineral claim, and be duly recorded within fifteen days after such discovery; and provided further, that such veins or lodes are not included in any existing mineral claim. Any money or labor expended in constructing a tunnel to develop a vein or lode shall be deemed to have been expended on such vein or lode. 1891, c. 25, s. 33.
- 34. The interest of a free miner in his mineral claim shall, save as to claims held as real estate, be deemed to be a chattel interest, equivalent to a lease, for one year, and thence from year to year, subject to the performance and observance of all the terms and conditions of this Act. 1891, c. 25, s. 34.
- 35. Any lawful holder of a mineral claim shall be entitled to a Crown grant thereof on payment to the Government of British Columbia of the sum of five hundred dollars in lieu of expenditure on the claim. The intending purchaser shall comply with all the provisions of section 36 of this Act, except such as have respect solely to the work required to be done on claims. 1891, c. 25, s. 35; 1892, c. 32, s. 12.
- 36. Whenever the lawful holder of a mineral claim shall have complied with the following requirements, to the satisfaction of the Gold Commissioner, he shall be entitled to receive from the Gold Commissioner, a certificate of improvements in respect of such claim, unless an adverse claim shall have been filed in the office of the Mining Recorder:—

- (a.) Done or caused to be done work on the claim itself in developing a mine to the value of five hundred dollars, exclusive of all houses, buildings, and other like improvements. For the purpose of this section, work done on the claim by a predecessor or predecessors in title shall be deemed to have been done by the applicant:
- (b.) Found a vein or lode within the limits of such claim:
- (c.) Had the claim surveyed by an authorized Provincial Land Surveyor, who shall have made three plats of the claim, and placed one such plat on the initial post of the claim, or on a post as near thereto as possible, and who shall have accurately defined the boundaries of such claim by placing monuments or legal posts at the angles or corners of such claim, and who shall have also examined the work done on the mine itself for the development thereof, and made an affidavit setting out fully the particulars of such work, exclusive of houses, buildings, and other like improvements, and to the best of his belief the value of such work, and that a vein or lode has been found to exist on the claim:
- (d.) Shall have posted on the same post as the said plat, and also on the outside of the office of the Mining Recorder, a legible notice in writing of his intention to apply for a certificate of improvements, and such notice shall contain—
  - I. The name of the claim:
  - 2. The name of the lawful holder thereof:
  - 3. The number of such holder's existing Free Miner's Certificate:
  - 4. His intention to apply for certificate of improvements at the end of sixty days, for the purpose of obtaining a Crown grant:
  - 5. The date of the notice:
- (e.) Inserted a copy of such notice in the British Columbia Gazette, and in one newspaper circulating in the district in which the claim is situate, for at least sixty days prior to such application, which insertions can be made at any time after the posting of the notice on the claim:
- (f.) Filed with the Mining Recorder—
  - I. Affidavit of the holder of the claim, or his agent, in form "H" in Schedule of this Act:
  - 2. Affidavit of the said surveyor in form "G" in Schedule of this Act:
  - 3. Two copies of the plat of such claim:
  - 4. The surveyor's original field-notes.

Provided that in the case of such applicant for a certificate not being a resident of the district in which such claim is situate, the application and the affidavit required by this section may be made by his or its authorized agent, where such agent shall be able of his own knowledge to depose to the facts sought to be established by such affidavit. 1891, c. 25, s. 36; 1892, c. 32, s. 13.

- 37. (1) No adverse claim shall be filed by the Mining Recorder after the expiration of the period of publication in the next preceding section mentioned; and in default of such filing no objection to the issue of a certificate of intprovements shall be permitted to be heard in any Court, nor shall the validity of such certificate when issued be impeached on any ground except that of fraud.
- (2) Any adverse claim to be filed shall be on the oath of the person or persons making the same, and shall show, with reasonable particularity, the nature, boundaries and extent of such adverse claim; and all proceedings, except the publication of notice and making and filing the affidavit thereof, shall be stayed until the controversy shall have been decided by a Court of competent jurisdiction or the adverse claim shall have been withdrawn or waived. An adverse claimant shall, within thirty days after filing his claim (unless such time shall be extended by special order of the Court upon cause being shown), commence proceedings in a Court of competent jurisdiction to determine the question of the right of possession and shall prosecute the same with reasonable diligence to final judgment; and a failure so to commence or so to prosecute proceedings shall be deemed to be a waiver of his adverse claim. After such judgment shall have been rendered, the person or any one of the persons entitled to the possession of the claim, or any part thereof, may file a certified copy of the same in the office of the Mining Recorder. After the filing of such judgment and upon compliance with all the requirements of the next preceding section, such person or persons shall be entitled to the issue to him or to them of a certificate of improvements in respect of the claim, or the portion thereof, which he or they shall appear, from the decision of the Court, to rightly possess. 1892, c. 32, s. 14.
- 38. After the issuing and recording of such certificate of improvements, and while such certificate shall be in force, it shall not be necessary to do any work on such claim. 1891, c. 25, s. 38; 1892, c. 32, s. 15.

On the granting and recording of such certificate of improvements in respect of a mineral claim situate outside of the Railway Belt, the holder thereof shall be entitled to a Crown grant of such claim without the payment of the five hundred dollars required by section 35. And on the granting and recording of such certificate of improvements in respect of a mineral claim situate inside the Railway Belt, the holder thereof shall be entitled to a Crown grant of such claim on the payment of five dollars per acre to the Mining Recorder. 1891, c. 25, s. 39; 1892, c. 32, s. 16.

- 40. The holder of a mineral claim for which a certificate of improvements has been granted and recorded shall make application for a Crown grant to the Mining Recorder, in Form J of the Schedule to this Act, within three months from the date of such certificate of improvements, and in default of such application having been made within such time, such certificate of improvements shall lapse and become absolutely void. 1891, c. 25, s. 40.
- 41. If the holder of a mineral claim, after applying for a certificate of improvements, shall sell and transfer such claim to another free miner, upon satisfactory proof of such sale and transfer being made to the Gold Commissioner, the new holder of the claim shall be entitled to a certificate of improvements in his own name. And if a

sale and transfer shall be made to any person or company after a certificate of improvements shall have been issued, upon proper proof of such sale and transfer being made to the satisfaction of the Chief Commissioner of Lands and Works, the Crown grant shall issue to the new holder of the claim. 1891, c. 95, s. 41.

- 42. The issuance of a Crown grant shall not invalidate any lien which may have attached to any mineral claim previous to the issuance of such Crown grant. 1891, c. 25, s. 42.
- 43. A Crown grant of a mineral claim located on any waste lands of the Crown shall be deemed to transfer and pass the right to all minerals, precious or base (excepting coal), found in veins, lodes, or rock in place, and whether such minerals are found separately or in combination with each other, in, upon, or under the land in the said Crown grant mentioned, including the rights set forth in section 31 of this Act, and may be in the following form:—

(Royal Arms.)

"MINERAL ACT."

PROVINCE OF BRITISH COLUMBIA.

No.

VICTORIA, by the Grace of God, of the Kingdom of Great Britain and Ireland, QUEEN, Defender of the Faith. To all to whom these presents shall come, GREETING:

KNOW YE, that We do by these presents, for Us, Our heirs and successors, in consideration of (the fulfilment of the conditions of the laws providing for the acquisition of minerals other than coal), give and grant unto heirs and assigns, All that parcel or lot of land situated and numbered

on the official plan or survey of the said

To have and to hold the said parcel of land, and all minerals, precious and base (save coal), which may be found therein in veins, lodes, or rock in place, and whether such minerals are found separately or in combination with each other, unto the said

h heirs and assigns forever:

Provided that it shall at all times be lawful for Us, Our heirs and successors, or for any person by Our authority, to resume any portion (not exceeding one-twentieth part) of the said lands for making roads, canals, bridges, towing-paths, or other works of public utility or convenience, but no such resumption shall be made of land on which any permanent buildings may have been erected:

Provided also, that the grant hereby made of the said lands shall be subject to the laws for the time being in force respecting mineral lands held in fee simple:

Provided further, that it shall be lawful for any person duly authorized by Us, Our heirs and successors, to take and occupy such water privileges, and to have and enjoy such right of carrying water over, through, or under any parts of the hereditaments hereby granted, as may be reasonably required for agricultural or other purposes

in the vicinity of the said land, upon paying therefor a reasonable compensation to the aforesaid h heirs and assigns.

IN TESTIMONY whereof We have caused these Our Letters to be made Patent, and the Great Seal of Our Province of British Columbia to be hereunto affixed: WITNESS His Honour , Lieutenant-Governor of Our said Province, at Our Government House, in Our City of Victoria, this day of , in the year of Our Lord One thousand eight hundred and , and in the year of Our Reign.

By Command.

1891, c. 25, s. 43.

44. Crown grants of mineral claims located on lawfully occupied lands, the right whereon to enter, prospect, and mine all minerals (other than coal) has been reserved to the Crown and its licensees, shall pass to the grantee all minerals, precious or base (other than coal), found in veins or lodes, or rock in place, and whether such minerals are found separately or in combination with each other, which may be in, upon, or under the land in the said Crown grant mentioned, and including all the rights given to mineral claim holders of mineral claims so located in section 31 of this Act, but such Crown grant shall expressly reserve the rights of such prior occupant, and may be in the following form:—

(Royal Arms.)

"MINERAL ACT."

PROVINCE OF BRITISH COLUMBIA.

No.

VICTORIA, by the Grace of God, of the United Kingdom of Great Britain and Ireland, QUEEN, Defender of the Faith. To all to whom these presents shall come, GREETING:

KNOW YE, that We do by these presents, for Us, Our heirs and successors, in consideration of (the fulfilment of the conditions of the laws providing for the acquisition of minerals other than coal), give and grant unto heirs and assigns, all minerals, precious and base (save coal), which may be found in veins, lodes, or rock in place, and whether such minerals are found separately or in combination with each other, under all that parcel or lot of land situated and numbered on the official plan or survey of the said To have and to hold the said minerals unto the said heirs and assigns forever, excepting nevertheless [set out any exceptions].

Provided also, that the grant hereby made of the said minerals shall be subject to the laws for the time being in force respecting mineral lands held in fee simple :

Provided further, that it shall be lawful for any person duly authorized by Us, Our heirs and successors, to take and occupy such water privileges, and to have and enjoy such right of carrying water over, through, or under any parts of the said land

as may be reasonably required for agricultural or other purposes in the vicinity of the said land, upon paying therefor a reasonable compensation to the aforesaid

h heirs and assigns.

IN TESTIMONY whereof We have caused these Our Letters to be made Patent, and the Great Seal of Our Province of British Columbia to be hereunto affixed: WITNESS His Honour , Lieutenant-Governor of Our said Province, at Our Government House, in Our City of Victoria, this day of in the year of Our Lord One thousand eight hundred and , and in the year of Our Reign.

By Command.

(Where the mineral claim is located on land lawfully occupied under a timber lease, the Crown grant shall convey the surface and minerals, precious and base (save coal) found in veins, or lodes, or rock in place, but shall reserve the timber). 1891, c. 25, s. 44.

45. Crown grants of mineral claims located on lawfully occupied lands, the right whereon to enter and mine gold and silver has been reserved to the Crown and its licensees, shall pass to the grantee all the gold and silver found in veins, or lodes, or rock in place, which may be in, upon, or under the land in the said Crown grant mentioned, and including all the rights given to mineral claim holders of mineral claims so located in section 31 of this Act; but such Crown grant shall expressly reserve the rights of such prior occupant, and may be in the following form:—

(Royal Arms.)

"MINERAL ACT."

Province of British Columbia.

No.

VICTORIA, by the Grace of God, of the United Kingdom of Great Britain and Ireland, QUEEN, Defender of the Faith. To all to whom these presents shall come, GREETING:

KNOW YE, that We do by these presents, for Us, Our heirs and successors, in consideration of (the fulfilment of the conditions of the laws providing for the acquisition of minerals other than coal), give and grant unto heirs and assigns, all gold and silver which may be found in veins, or lodes, or rock in place, under all that parcel or lot of land situated on the official plan or survey of the said To have and to hold the said minerals unto the said heirs and assigns forever, excepting nevertheless [set out any exceptions.]

Provided also, that the grant hereby made of the said minerals shall be subject to the laws for the time being in force respecting mineral lands held in fee simple:

Provided further, that it shall be lawful for any person duly authorized by Us, Our heirs and successors, to take and occupy such water privileges, and to have and

enjoy such right of carrying water over, through, or under any parts of the said land as may be reasonably required for agricultural or other purposes in the vicinity of the said land, upon paying therefor a reasonable compensation to the aforesaid h heirs and assigns.

- IN TESTIMONY whereof We have caused these Our letters to be made Patent, and the Great Seal of Our Province of British Columbia to be hereunto affixed: WITNESS His Honour , Lieutenant-Governor of Our said Province, at Our Government House, in Our City of Victoria, this day of , in the year of Our Lord One thousand eight hundred and , and in the year of Our Reign.

  By Command. 1891, c. 25, s. 45.
- 46. [Repealed by 1892, c. 32, s. 2.]
- 47. [Kepealed by 1892, c. 32, s. 2.]
- 48. If an adverse claim shall only affect a portion of the ground for which a certificate of improvements is applied, the boundaries of such portion shall be shown by a plat of the entire adverse claim, and the applicant may relinquish the portion covered by the adverse claim, and still be entitled to a certificate of improvements for the undisputed remainder of his claim, upon complying with the requirements of this Act. 1891, c. 25, s. 48.
- 49. When judgment in such case is rendered by the Court, a memorandum of such judgment shall be entered in the "Record Book;" and if by any judgment the original boundaries of any claim shall be changed, a plat made by a Provincial land surveyor, and signed by the Judge by whom the judgment has been given, shall be filed in the office of the Mining Recorder. 1891, c. 25, s. 49.
- 50. Every conveyance, bill of sale, mortgage, or other document of title relating to any mineral claim, mine held as real estate, or mining interest, shall be recorded within the time prescribed for recording mineral claims: Provided, always, that the failure to so record any such document shall not invalidate the same as between the parties thereto, but such documents as to third parties shall take effect from the date of record, and not from the date of such document. 1891, c. 25, s. 50.
- 51. No transfer of any mineral claim, or of any interest therein, shall be enforceable unless the same shall be in writing, signed by the transferrer or by his agent authorized in writing, and recorded by the Mining Recorder; and if signed by an agent, the authority of such agent shall be recorded before the record of such transfer. 1891, c. 25, s. 51.
- 52. The transfer of any real estate acquired under the provisions of the "Gold Mining Amendment Act, 1873," or under this or any Act relating to minerals other than coal, shall be in writing, signed by the transferrer or his agent authorized in writing, and need not be by deed or under seal. 1892, c. 32, s. 17.
- 53. No mineral claim shall be open to location by any other person during the last illness, nor, unless with the permission in writing of the Gold Commissioner, for twelve months after the death of the lawful holder. 1892, c. 32, s. 18.

54. No free miner shall suffer from any acts of omission or commission, or delays on the part of any Government official, if such can be proven. 1891, c. 25, s. 54.

Mill Sites.

55. A free miner may locate any unoccupied and unreserved Crown land not known to contain mineral, and not exceeding five acres, as a mill site. No free miner shall be entitled to obtain and hold under this section more than one mill site for each mineral claim lawfully held by him. Such mill site shall be as nearly as possible in the form of a square. On locating a mill site, the free miner shall comply with the following requirements:—

- (a.) Mark out the land by placing a legal post at each corner:
- (b.) Post a notice on each post, stating—
  - 1. The name of such free miner:
  - 2. The number of his Free Miner's Certificate:
  - 3. His intention, at the expiration of sixty days from the date of the notice, to apply for the land as a mill site:
  - 4. The date of the notice.

(c) Post a copy of such notice on the office of the Mining Recorder. 1891, c. 25, s. 55; 1892, c. 32, s. 19.

56. On the expiration of sixty days after the fulfilment of the above requirements the free miner shall deposit, in duplicate, in the office of the Mining Recorder, a plat of the said land made by an authorized Provincial land surveyor, and prove by affidavit that he has complied with the above requirements, and that the said land is not known to contain minerals, and shall furnish such other proof of the non-mineral character of the land as the Gold Commissioner may require; the free miner shall then be entitled to a lease, for one year, of the said land, which lease shall be executed by the Gold Commissioner. If, during the continuance of such lease, such free miner shall prove to the satisfaction of the Gold Commissioner that he has put or constructed works, or machinery for mining or milling purposes, on the said mill site, of a value of at least five hundred dollars, he shall be entitled to a Crown grant of such mill site upon payment of five dollars per acre for such land. Any free miner now having a lease of a piece of land for a mill site, upon proving to the satisfaction of the Gold Commissioner that he has put or constructed works, or machinery for mining or milling purposes, on the said mill site of the value of at least five hundred dollars, shall, on payment of five dollars per acre, be entitled to a Crown grant of such mill site. 1891, c. 25, s. 56; 1892, c. 32, s. 20.

- 57. On applying for a Crown grant of a mill site the free miner shall-
- (1.) Pay the sum of five dollars per acre to the Mining Recorder :
- (2.) Deposit with the Mining Recorder the following documents:-
  - (a.) Lease of the mill site:
  - (b.) Plat of the mill site:
  - (c.) Surveyor's original field-notes:

- (d.) A certificate from the Gold Commissioner that works or machinery for mining or milling purposes have been put or constructed on the mill site to the value of at least five hundred dollars:
- (e.) Application for the Crown grant. 1891, c. 25, s. 57; 1892, c. 32, s. 21.

58. Crown grants of mill sites shall pass to the grantee all the surface of the land in the said Crown grant mentioned, but all such Crown grants shall expressly reserve all minerals under the said land, and the right to the Crown and its licensees to enter and mine the said minerals, and may be in the following form:

PROVINCE OF BRITISH COLUMBIA.

No.

VICTORIA, by the Grace of God, of the United Kingdom of Great Britain and Ireland, QUEEN, Defender of the Faith, and so forth. To all to whom these presents shall come, GREETING:

Know ye that We do by these presents, for Us, Our heirs and successors, in consideration of the sum of

to Us paid, give and grant unto

h heirs and assigns, All that parcel or lot of land situate and numbered on the official plan or survey of the said in the Province of British Columbia, To have and to hold the said parcel or lot of land, and all and singular the premises hereby granted, with their appurtenances, unto the said h heirs and assigns for ever.

Provided, nevertheless, that it shall at all times be lawful for Us, Our heirs and successors, or for any person or persons acting in that behalf by Our or their authority, to resume any part of the said lands which it may be deemed necessary to resume for making roads, canals, bridges, towing paths, or other works of public utility or convenience, so nevertheless, that the lands so to be resumed shall not exceed one twentieth part of the whole of the lands aforesaid, and that no such resumption shall be made of any lands on which any buildings may have been erected, or which may be in use for the more convenient occupation of any such buildings.

Provided, also, that it shall at all times be lawful for Us, Our heirs and successors, or for any person or persons acting under Our or their authority, to enter into and upon any part of the said lands, and to raise and get thereout any minerals, precious or base, which may be thereupon or thereunder situate, and to use and enjoy any and every part of the same land, and of the easements and privileges thereto belonging, for the purpose of such raising and getting, and every other purpose connected therewith, paying in respect of such raising, getting, and use, reasonable compensation.

Provided, also, that it shall be lawful for any person duly authorized in that behalf by Us, Our heirs and successors, to take and occupy such water privileges, and to have and enjoy such rights of carrying water over, through, or under any parts of the hereditaments hereby granted, as may be reasonably required for mining or agricultural purposes in the vicinity of the said hereditaments, paying therefor a reasonable compensation to the aforesaid height heirs and assigns.

Provided, also, that it shall be at all times lawful for any person duly authorized in that behalf by Us, Our heirs and successors, to take from or upon any part of the hereditaments hereby granted, without compensation, any gravel, sand, stone, lime, timber, or other material which may be required in the construction, maintenance, or repair of any roads, ferries, bridges, or other public works.

IN TESTIMONY WHEREOF We have caused these our letters to be made Patent, and the Great Seal of Our Province of British Columbia to be hereunto affixed: WITNESS His Honour , Lieutenant-Governor of Our Province of British Columbia, at Our Government House, in Our City of Victoria, this of , in the year of Our Lord one thousand eight hundred and , and in the year of Our Reign.

Tunnels and Drains.

1891, c. 25, s. 58.

By Command.

59. Any free miner, being the holder of a mineral claim or mine held as real estate, may, at the discretion of the Gold Commissioner, obtain a license to run a drain or tunnel, for drainage or any other purpose connected with the development or working of such claim or mine, through any occupied or unoccupied lands, whether mineral or otherwise, upon security being first deposited or given to such Gold Commissioner, to his satisfaction, for any damage that may be done thereby, and upon such other terms as he shall think expedient. 1891, c. 25, s. 59.

## Water Rights.

60. A free miner who is the holder of a mineral claim or mine held as real estate, or of any mill site, may, at the discretion of the Gold Commissioner, obtain a grant to a water right in any unappropriated water, for any mining or milling purpose, for any term not exceeding twenty years, upon such terms and conditions as such Gold Commissioner shall think fit. 1891, c. 25, s. 60.

- 61. Before applying for any such grant, the free miner shall-
- (1) Post a notice in writing on a legal post upon some conspicuous part of the ground on which such water is intended to be used, and a copy of such notice on the office of the Mining Recorder, for at least sixty days, which notice shall contain the following particulars:—
  - (a.) The name of each applicant:
  - (b.) The number of each applicant's free miner's certificate:
  - (c.) The name, or if unnamed, a sufficient description of the stream, lake or other source from which such water is intended to be taken:

- (d.) The point of diversion or intended ditch-head:
- (e.) The number of inches of water applied for :
- (f.) The purpose for which it is required:
- (g.) The date of the notice.
- (2) If more than three hundred inches are applied for, a deposit shall be made with the Gold Commissioner of twenty-five dollars, to be refunded if the grant is not made. 1891, c. 25, s. 61.
- 62. The grant of such water right shall be recorded in the office of the Mining Recorder within the time limited for the recording of mineral claims, which time can be extended by the Gold Commissioner in his discretion. 1891, c. 25, s. 62.
  - 63. No grant shall take effect until recorded. 1891, c. 25, s. 62.
- 64. On any dispute prior to such grant, priority of notice shall constitute priority of right. 1891, c. 25, s. 64.
- 65. A grant duly recorded shall speak from the date of the grant, and not from the date of the record. 1891, c. 25, s. 65.
- 66. Every such grant shall be subject to the rights of such free miners as shall, at the date of such grant, be working on the stream above or below the ditch head, and of any other persons lawfully using such water for any purpose whatsoever; and such grant shall be deemed as appurtenant to the mineral claim, mine held as real estate, or mill site in respect of which it has been obtained, and whenever the claim or mine shall have been worked out or abandoned, or whenever the occasion for the use of the water upon the claim, mine or mill site shall have permanently ceased, the grant shall be at an end and determined. 1891, c. 26, s. 66.
- 67. No person shall be entitled to any such grant of water for the purpose of selling such water, or of using the same otherwise than for the purpose for which the water was recorded. 1891, c. 25, s. 67.
- 68. Within six months after the grant is made, the grantee shall commence the construction of the ditch or other works through which he intends to convey the water, and shall prosecute the same diligently and uninterruptedly to completion, unless interrupted by the severity of the weather: Provided, always, that the Gold Commissioner may, in his discretion, allow such work to cease for any time, upon cause being shown. Upon the non-fulfilment of any of the conditions of this section the grant shall be forfeited. 1891, c. 25, s. 68.
- 69. The Gold Commissioner shall, in his discretion, have power to allow a grantee of any water right to change the place of diversion, on giving such notices and complying with such terms as the Gold Commissioner may require. 1891, c. 25, s. 69.
- 70. Every such grantee shall take all reasonable means for utilizing the water granted to him; and if he wilfully waste any water, or take a quantity of water in excess of his requirements, the Gold Commissioner may declare his grant to be forfeited. 1891, c. 25, s. 70.

- 71. Any person desiring to bridge any stream, claim, or other place, for any purpose, or to mine under or through any ditch or flume, or to carry water through or over any land already occupied, may do so with the written sanction of the Gold Commissioner. In all such cases, the right of the party first in possession, whether of the mine or of the water right, is to prevail, so as to entitle him to compensation if the same be just. 1891, c. 25, s. 71.
- 72. In measuring water in any ditch or sluice, the following rules shall be observed:—The water taken into a ditch or sluice shall be measured at the ditch or sluice head. No water shall be taken into a ditch or sluice except in a trough placed horizontally at the place at which the water enters it. One inch of water shall mean half the quantity that will pass through an orifice two inches high by one inch wide, with a constant head of seven inches above the upper side of the orifice. 1891, c. 25, s. 72.
- 73. Whenever it shall be intended, in forming or upholding any ditch, to enter upon and occupy any part of a registered claim, or mine held as real estate, or to dig or loosen any earth or rock within four feet of any ditch not belonging solely to the registered owner of such claim or mine, three days' notice in writing of such intention shall be given before entering or approaching within twenty feet of such other property. 1891, c. 25, s. 73.
- 74. Any person heretofore or hereafter engaged in the construction of any road or work may, with the sanction of the Gold Commissioner, cross, divert, or otherwise interfere with any ditch, water right, or other mining rights whatsoever, for such period as the said Commissioner shall direct. 1891, c. 25, s. 74.
- 75. The owner of any ditch, flume or pipe shall, at his own expense, construct, secure, and maintain all culverts necessary for the passage of waste and superfluous water flowing through or over any such ditch, flume, or pipe. 1891, c. 25, s. 75.
- 76. The owner of any ditch, flume or pipe shall construct and secure the same in a proper and substantial manner, and maintain the same in good repair to the satisfaction of the Gold Commissioner, so that no damage shall occur to any road or work in its vicinity, from any part of the works of such ditch, flume or pipe. 1891, c. 25, s. 76.
- 77. The owner of any ditch, flume or pipe shall be liable and shall make good, in such manner as the Gold Commissioner shall determine, all damages which may be occasioned by or through any parts of the works of such ditch, flume or pipe breaking or being imperfect. 1891, c. 25, s. 77.
- 78. If any written notice to the party intended to be affected thereby be posted for ten days on some conspicuous part of any premises referred to in such notice, and also in the office of the Mining Recorder, such notice shall be deemed good and sufficient. 1891, c. 25, s. 78.
- 79. When the term for which any water right has been granted shall have expired, the grantee thereof may, at the discretion of the Gold Commissioner, obtain a renewal of the same for a reasonable term, not to exceed ten years, provided the necessity for the use of said water for the purpose for which it was originally granted continues to exist. 1891, c. 25, s. 79.

So. Nothing herein contained shall be construed to limit the right of the Chief Commissioner of Lands and Works to lay out, from time to time, the public roads of the Province, across, through, along, or under any ditch, water right, or mining right, in any Crown land, without compensation, provided that as little damage as possible shall be done in so doing. 1891, c. 25, s. 80.

#### Part III.

## Mining Partnerships.

81. All mining partnerships shall be governed by the provisions hereof, unless they shall have other and written articles of partnership. 1891, c. 25, s. 81.

82. A mining partnership shall, unless otherwise agreed upon, be deemed to be a yearly partnership, renewable from year to year by tacit consent. 1891, c. 25, s. 82.

83. The business of the partnership shall be mining and such other matters as pertain solely thereto. 1891, c. 25, s. 83.

84. Mining partnerships can locate and record in the partnership name a mineral claim for each partner, but the name of every partner, and the number of every partner's free miner's certificate, shall be on the record of every such claim. The partnership name must appear on every such record, and all the claims so taken up shall be the property of the partnership: Provided, always, that no free miner who is the member of a mining partnership, holding by right of location a mineral claim, shall be entitled to hold by right of location in his own name, or in the name of any other partnership, any interest in any other mineral claim on the same vein or lode on which the partnership claim is situate. 1891, c. 25, s. 84.

85. Should any partner fail to keep up his free miner's certificate, such failure shall not cause a forfeiture, or act as an abandonment of the partnership claim, but the share of the partner who shall so fail to keep up his free miner's certificate shall become vested in his partners, pro rata, according to their former interests. 1891, c. 25, s. 85.

86. A partner in any mining partnership, or his agent authorized in writing, shall, at any meeting thereof, be entitled to vote upon any interest or fraction of an interest which he may hold therein; but the result of the votes given shall be determined by the number of the full interests voted upon, and not by the number of partners voting at such meeting. 1891, c. 25, s. 86.

\$7. A majority of such votes may decide when, how long, and in what manner to work the partnership claim, the number of men to be employed, and the extent and manner of levying the assessments to defray the expenses incurred by the partnership: Such majority may also choose a foreman or manager, who shall represent the partnership, and sue and be sued in the name of the partnership for the assessments and otherwise; and he shall have power to bind them by his contracts: Every partner, or his duly authorized agent, shall be entitled to represent his interest in the partnership property by work and labor, so long as such work and labor be satisfactory to the foreman or manager. In the event of such workman being discharged by the foreman or manager, the Court having jurisdiction in mining disputes may, if requested, summon the

foreman or manager before it, and upon hearing the facts make such order as it shall deem just. 1891, c. 25, s. 87.

88. All assessments shall be payable within thirty days after being made. 1891, c. 25, s. 88.

89. Any partner making default in payment after receiving a notice specifying the amount due by him, shall, if such amount be correct, be personally liable therefor to the partnership, and his interest in the partnership property may be sold by the partnership for the payment of the debt, and any further assessment which may have accured thereon up to the day of sale, together with all costs and charges occasioned by such default; and if the proceeds of the sale be insufficient to pay off the several sums mentioned, the Court having jurisdiction in mining disputes upon being applied to shall issue an order directed to the Sheriff to seize and sell any other personal property of the debtor. Notices of sale shall, in either of the above cases, be conspicuously posted thirty clear days prior to the day of sale, in the vicinity of such mining or other property, and on the Court House or Mining Recorder's office nearest thereto. But if such partner be absent from the district such notices shall be posted as aforesaid sixty clear days before the day of sale, and a copy of such notice shall be published in some newspaper circulated in the district wherein such mining or other property is situate. Such sale shall be by public auction to the highest bidder. The purchaser shall be entitled to the possession of the property sold, and to a bill of sale therefor signed by the auctioneer; such bill of sale shall confer such title upon the purchaser as the owner had. 1891, c. 25, s. 89.

90. After a notice of abandonment in writing shall have been served on the foreman or manager of a partnership by any member thereof, and duly recorded, such member shall not be liable for any debts or other liabilities of the partnership incurred after service and record of such notice, and no member shall be deemed to have abandoned an interest until service and record of such notice. 1891, c. 25, s. 90.

91. Upon the abandonment of any share in a mining partnership, the title to the abandoned share shall be in the continuing partners pro rata according to their former interests. 1891, c. 25, s. 91.

92. Any partner shall be entitled to sell, or contract for the sale of, his interest in the partnership property, but such interest shall continue liable for all the debts of the partnership. 1891, c. 25, s. 92.

93. No partner shall after a bill of sale conveying his interest has been recorded be liable for any indebtedness of the partnership incurred thereafter. 1891, c. 25, s. 93.

#### Limited Liability.

94. Any mining partnership composed of two or more free miners may limit the liability of its members, upon complying with the requirements following, that is to say:—

Upon filing with the Mining Recorder a declaratory statement, containing the name of the partnership, the location and size of every partnership claim, and the particular interest of each partner; and also placing upon a conspicuous part of every such

claim, in large letters, the name of the partnership, followed by the words "Limited Liability." 1891, c. 25, s. 94.

- 95. The words "Limited Liability" shall thereupon become part of the partnership name. 1891, c. 25, s. 95.
- 96. After such conditions shall have been complied with, no member of such partnership shall be liable for any indebtedness incurred thereafter, beyond an amount proportioned to his interest in the partnership. 1891, c. 25, s. 96.
- 97. Every such partnership shall keep a correct account of its assets and liabilities, together with the names of the partners, and the interest held by each, and shall make out a monthly balance sheet showing the names of the creditors, and the amounts due to each, and file the same among the papers of the partnership; and such balance sheet and all the books of the partnership shall be open to the inspection of creditors at all reasonable hours. 1891, c. 25, s. 97.
- 98. Every partner in such partnership shall be at liberty to sell or dispose of his interest therein, or of any part thereof, to any other free miner. 1891, c. 25, s. 98.
- 99. No member of such partnership, after a bill of sale conveying his interest has been duly recorded, or after he has served a notice of abandonment of his interest on the foreman, and left a copy thereof with the Mining Recorder, shall be liable for any indebtedness of the partnership incurred thereafter. 1891, c. 25, s. 99.
- 100. No such partnership shall declare any dividend until its liabilities have been paid. 1891, c. 25, s. 100.
- 101. Every such partnership shall appoint a foreman or manager, who shall represent the partnership, who shall sue and be sued in the name of the partnership, and his contracts in relation to the business of the partnership shall be deemed to be the contracts of the partnership. 1891, c. 25, s. 101.
- 102. No such partnership shall be liable for any other indebtedness than that contracted by its foreman or manager, or by its agent duly authorized in writing. 1891, c. 25, s. 102.
- 103. Should any such partnership fail to comply with any of the provisions of this Act relating exclusively to "limited liability" partnerships, such partnerships shall, from the date of such failure, cease to be a "limited liability" partnership. 1891, c. 25, s. 103.

#### Part IV.

## Mining Recorders-Appointment, Duties, Powers.

- 104. The Lieutenant-Governor in Council may appoint any person to be a Mining Recorder in and for any part of the Province. 1891, c. 25, s. 104.
- 105. Where mineral land is discovered in a part of the Province so situate that the provisions of this Act as to free miner's certificates and records of mining property cannot be justly applied or enforced by reason of there being no Gold Commissioner or Mining Recorder in the locality, it shall be lawful for the miners of such locality to hold meetings at such times and places as may be agreed upon, and at such meetings,

by a two-thirds vote, to appoint one of their number to issue free miner's certificates and to enter records of mining property; and such certificates and records shall be valid, notwithstanding any informality therein: Provided, that all records so made, and all fees for the same in accordance with the Schedule to this Act, and a list of all free miner's certificates issued, and the date and term thereof, and the fees for the same, be forwarded to the nearest Gold Commissioner or Mining Recorder as soon thereafter as practicable. 1891, c. 25, s. 105.

- 106. Every Mining Recorder shall issue free miner's certificates and "substituted certificates" to all persons and companies entitled thereto. 1891, c. 25, s. 106.
- 107. Such free miner's certificate shall be taken from a printed book of forms, with duplicate counterfoils, one of which counterfoils shall be filed in the office of the Mining Recorder. 1891, c. 25, s. 107.
  - 108. Every Mining Recorder shall keep the following books :-
  - (a.) A book to be known as the "Record Book:"
  - (b.) A book to be known as the "Record of Abandonments:"
  - (c.) A book to be known as the "Record of Affidavits:"
  - (d.) A book to be know the "Record of Conveyances." 1891, c. 25, s. 108.
  - 109. [Repealed by 1892, (. 32, s. 2.]
- 110. Upon receipt of an affidavit setting forth a detailed statement of work, as required by section 24, the Mining Recorder shall issue a certificate of work in the Form E in the Schedule to this Act. 1891, c. 25, s. 110.
- 111. Upon issuing such certificate of work, the Mining Recorder shall file such affidavit in the Record of Affidavits, and also record such certificate of work in the Record Book. 1891, c. 25, s. 111; 1892, c. 32, s. 22.
- 112. Upon receiving a certificate of improvements, the Mining Recorder shall record the same verbatim in the Record Book. 1891, c. 25, s. 112.
- 113. The Mining Recorder shall record all extensions of time, licenses, permits, grants of water rights, and other privileges granted by the Gold Commissioner or Mining Recorder, and all forfeitures declared by the Gold Commissioner, and a memorandum of every judgment affecting a mineral claim or other mining property, in the Record Book. 1891, c. 25, s. 113.
- 114. Upon the receipt of a notice of abandonment, the Mining Recorder shall record the same in the Record of Abandonments, and file such notice, and write across the record of the claim affected by such notice, in the Record Book, the word "Abandoned," and the date of the receipt by him of the notice. If only an interest in a mineral claim is abandoned, and not the entire claim, the memorandum in the record shall show which interest is abandoned. 1891, c. 25, s. 114.
- 115. The Mining Recorder shall record, by copying out verbatim all affidavits and declaratory statements required to be recorded in connection with his office, in the Record of Affidavits. 1891, c. 25, s. 115; 1892, c. 32, s. 23.

- 116. The Mining Recorder shall record, by copying out verbatim, in the Record of Conveyances, all conveyances, mortgages, bills of sale, contracts for sale, and other documents of title, including powers of attorney, or other authorities, to execute all or any of the above description of documents when brought to him for that purpose. 1891, c. 25, s. 116.
- 117. The Mining Recorder shall record in the Record Book all other documents relating to mining property which may be brought to him for record, and shall file all such documents which may be brought to him to be filed. 1891, c. 25, s. 117.
- 118. Every entry made in any of the above books shall show the date on which such entry was made. 1891, c. 25, s. 118.
- 119. All books of record and documents filed shall, during office hours, be open to public inspection free of charge. 1891, c. 25, s. 119.
- 120. Every copy of, or extract from, any entry in any of the said books, or of any document filed in the Mining Recorder's Office, certified to be a true copy or extract by the Mining Recorder, shall be received in any Court as evidence of the matters therein contained. 1891, c. 25, s. 120.
- 121. Upon receipt from the holder of a certificate of improvements of an application for a Crown grant, in the proper form, and all moneys payable in respect of the claim for which a Crown grant is applied, the Mining Recorder shall send such moneys, together with the under-mentioned papers, to the Gold Commissioner:—
  - (1.) The certificate of improvements:
  - (2.) Affidavit of the holder of the mineral claim or his agent :
  - (3.) Affidavit of the Provincial Land Surveyor:
  - (4.) A copy of the plat of the mineral claim:
  - (5.) The surveyor's original field-notes:
  - (6.) An application for the Crown grant. 1891, c. 25, s. 121.
- 122. Upon receipt from the lessee of a mill site of all the moneys and documents mentioned in section 57, the Mining Recorder shall send the same to the Gold Commissioner. 1891, c. 25, s. 122.
- 123. Before issuing any free miner's certificate, or substituted certificate, or certificate of work, or making any entry in any book of record, or filing any document, or making any copy or extract therefrom, the Mining Recorder shall collect the fees payable in respect thereof. 1891, c. 25, s. 123.
  - 124. [Repealed by 1892, c. 32, s. 2.]
- 125. It shall be lawful for the Lieutenant-Governor in Council to divide and subdivide any district into mining divisions, and to establish in each mining division a Mining Recorder's office. 1891, c. 25, s. 125.
- 126. Upon the establishment of a mining division, and the opening of a Mining Recorder's office therein, under the authority of the last preceding section—
  - (a.) Such office, and none other, shall be the proper office for recording all claims, records, certificates, documents, or other instruments affecting

claims, mines held as real estate, or mining property situate within such mining division; and whenever by this Act, or any Act amending the same, any thing is required to be done at or in the office of the Gold Commissioner or Mining Recorder of the District, it shall, if the same affects or concerns any claim, mine held as real estate, or mining property situate within a mining division, be done at or in the office of the Mining Recorder of the mining division wherein such claim or mine, or other mining property, is situate:

(b.) Upon the district or division of any Mining Recorder being divided or subdivided into mining divisions, it shall be the duty of such Mining Recorder to make, or cause to be made, a transcript of ail the entries in all the books mentioned in section 108, affecting claims, mines held as real estate, or mining property, situated in each newly created mining division, and to forward the same to the Mining Recorder of such mining division, and such transcript shall be kept in such office as part of the records of such office, and all transcripts of such records, certificates, documents, or other instruments, shall prima facieabe deemed to be true copies of the several records, certificates, documents, or other instruments of which they purport to be transcripts; and such transcripts or copies thereof, when certified by the Mining Recorder of the mining division in whose office they are kept, shall be admissible in evidence in all Courts of Judicature in this Province. 1891, c. 25, s. 126.

127. When there shall be no Mining Recorder for a district or division, the duties of the Mining Recorder shall devolve upon the Gold Commissioner, and it shall at all times be lawful for the Gold Commissioner to perform the duties of the Mining Recorder, and the Gold Commissioner shall have all the powers of a Mining Recorder. 1891, c. 25, s. 127.

128. The Mining Recorder's office shall be open upon such days and hours as the Lieutenant-Governor in Council may from time to time appoint, and failing any particular appointment shall be kept open upon all days, excepting public holidays, from 10 a. m. to 4 p. m., and such times shall be deemed the office hours of such office. 1891, c. 25, s. 128.

#### Part V.

GOLD COMMISSIONER'S MINISTERIAL POWERS.

#### Tunnels and Drains.

129. It shall be lawful for, but not incumbent upon, the Gold Commissioner to grant a license to any free miner, being the lawful holder of a mineral claim or mine held as real estate, to run a drain or tunnel for any purpose connected with the development or working of such claim or mine through any occupied or unoccupied lands, whether mineral or otherwise, upon security being deposited or given to him to his satisfaction for any damage that may be done thereby, and upon such other terms as he shall think fit. 1891, c. 25, s. 129.

#### Water.

130. It shall be lawful for, but not incumbent upon, the Gold Commissioner to grant a water right to any free miner who is the lawful holder of a mineral claim, mine held as real estate, or mill site, in any unappropriated water, for any mining or milling purpose, for any term not exceeding twenty years, and upon such terms and conditions as the Gold Commissioner shall think fit, upon being satisfied that all the conditions of section 61 have been complied with. And in all cases where he shall think fit to extend the time for the recording of the grant of such water right. 1891, c. 25, s. 130.

131. On the expiration of the grant to any such water right, it shall be lawful for, but not incumbent upon, the Gold Commissioner to renew such grant for a further period not exceeding ten years, on being satisfied that the necessity for the use of the water for the purpose for which it was originally granted continues to exist. 1891, c. 25, s. 131.

132. Upon proof that any grantee has not complied with all or any of the conditions upon which grants of water rights are held, the Gold Commissioner may declare the grant to be forfeited. 1891, c. 25, s. 132.

133. When such grant shall have been declared forfeited, the Gold Commissioner shall cause such forfeiture to be recorded by the Mining Recorder in the Record Book. 1891, c. 25, s. 133.

134. The Gold Commissioner may permit the grantee of any water right to change the place of diversion, on being satisfied that others are not injured by such change. 1891, c. 25, s. 134.

135. The Gold Commissioner may, in all proper cases, grant an authority in writing to any person desiring to bridge any stream, claim, or other place, for any purpose, or to mine under or through any ditch or flume, or to carry water through or over any land already occupied, and to any person heretofore or hereafter engaged in the construction of any road or work, to cross, divert or otherwise interfere with any ditch, water privilege, or other mining rights whatsoever, for such period as the said Commissioner shall think fit. 1891, c. 25, s. 135.

136. The Gold Commissioner may order the owner of any ditch, flume or pipe to make good, in such manner as such Gold Commissioner shall think fit, all damages which may be occasioned by or through any parts of the works of such ditch, flume or pipe breaking or being imperfect. 1891, c. 25, s. 136,

Working of Mines or Claims, and other Powers.

137. [Repealed by 1892, c. 32, s. 2.]

138. [Repealed by 1892, c. 32, s. 2.]

139. The Gold Commissioner may, in his discretion, permit a free miner to re-locate a mineral claim, or any part thereof, which may have been abandoned or forfeited by such free miner: Provided that such re-locations shall not prejudice or interfere with the rights or interests of others. 1891, c. 25, s. 139.

140. The Gold Commissioner may mark out a space of ground for deposits of leavings and deads from any tunnel, claim, or mining ground, upon such terms as he may think just. 1891, c. 25, s. 140.

141. The Gold Commissioner shall have the power to summarily order any mining works to be so carried on as not to interfere with or endanger the safety of the public, any public work or highway, or any mining property, mineral claims, mining claims, bed-rock drains, or bed-rock flumes; and any abandoned works may by his order be either filled up or guarded to his satisfaction, at the cost of the parties who may have constructed the same, or, in their absence, upon such terms as he shall think fit. 1891, c. 25, s. 141.

142. Notwithstanding anything contained in the "Gold Mining Amendment Act, 1873," or in any Crown grant issued under the said Act, or under this or any other Act, it shall be lawful for the Gold Commissioner, in his discretion, and with or without any terms or conditions, to allow to the owners of mineral claims all such rights or privileges in and over mineral or other claims held as real estate as may be allowed in and over claims not so held; and owners of claims held as real estate shall be entitled to the same 'ghts and privileges as owners of claims not so held. 1891, c. 25, s. 142.

143. Upon receiving an application for a mill site from any free miner, and upon proof being furnished to his satisfaction of the non-mineral character of the land applied for, and the deposit in duplicate of a plat of said land, and upon proof by affidavit that the applicant has complied with the requirements of section 55 of this Act, the Gold Commissioner shall issue to the applicant a lease of such land for one year, in the form in the Schedule to this Act. 1891, c. 25, s. 143.

144. Upon being satisfied that the lessee of a mill site has put or constructed thereon works or machinery for mining or milling purposes to an amount of not less than five hundred dollars, the Gold Commissioner shall issue his certificate to that effect. 1891, c. 25, s. 144.

145. Upon receipt from the Mining Recorder of the moneys and documents mentioned or referred to in section 121 or 122, the Gold Commissioner shall satisfy himself that the same are in order, and then forward the same to the Chief Commissioner of Lands and Works. 1891, c. 25, s. 145.

146. The Gold Commissioner shall have power to do all things necessary or expedient for the carrying out of the provisions of this Act. 1891, c. 25, s. 146.

Administration.

147. [Kepealed by 1892, c. 32, s. 2.]

148. The Gold Commissioner, or any person authorized by him, shall take charge of all property within the district of such Commissioner of any deceased free miner, until the issue of letters of administration or probate of the will, if any. Provided, however, that where any free miner shall die intestate, and the value of the personal estate of such deceased free miner is less than three hundred dollars, it shall not be necessary for the Gold Commissioner to obtain from any Court letters of

administration, but in such case the Gold Commissioner may administer and wind up the personal estate of the deceased, and do all things necessary and proper therefor, and act in all respects as if letters of administration to the personal estate of such deceased free miner had been granted to such Gold Commissioner, and the Gold Commissioner shall produce and pass his accounts, in each estate of which he shall undertake the administration, before a Judge of the County Court of the district. 1891, c. 25, s. 148; 1892, c. 32, s. 24.

#### Part VI.

#### COUNTY COURTS.

Jurisdiction, Procedure, Forms, and Costs.

149. In addition to the jurisdiction and powers given to County Courts by the "County Courts Jurisdiction Act," and other Acts, every County Court shall have and exercise, within the limits of its district, all the jurisdiction and powers of a Court of Law and Equity—

- (1.) In all personal actions, where the debt or damages claimed arise directly out of the business of mining (other than coal mining), or from the exercise of or interference with any right, power, or privilege given, or claimed to be given, by this Act or any other Act relating to mining (other than coal mining):
- (2.) In all actions between employers and employés, where the employment is directly connected with the business of mining (other than coal mining):
- (3.) In all actions for supplies to persons engaged in mining, where such supplies were bought, contracted for, or supplied, or were alleged to have been bought, contracted for, or supplied for mining purposes, or for consumption by persons engaged in mining or prospecting:
- (4.) In all actions of trespass on or in respect of mineral claims or other mining property, or upon or in respect of lands entered or trespassed on, or claimed to have been entered or trespassed on, in searching for, mining, or working minerals (other than coal), or for any other purpose directly connected with the business of mining (other than coal mining), or in the exercise of any power or privilege given, or claimed to be given, by this Act, or any other Act relating to mining (other than coal mining):
- (5.) In all actions of ejectment from mineral claims or other mining property, or from lands entered, or claimed to have been entered, in searching for, mining, or working minerals (other than coal), or for any purpose directly connected with the business of mining, or entered, or claimed to have been entered, under some power, right or authority given or obtained under the provisions of this Act, or any other Act relating to mining (other than coal mining):
- (6.) In all suits for foreclosure or redemption, or for enforcing any charge or lien, where the mortgage, charge or lien shall be on mineral claims, mines, or other mining property:

- (7.) In all suits for specific performance of, or for reforming, or delivering up, or cancelling any agreement for sale, purchase, or lease of any mineral claim, mine, or other mining property:
- (8.) In all suits for the dissolution or winding up of any mining partnership, whether registered or not, under the provisions of this Act:
- (9.) In all suits relative to water rights claimed under this Act, or any other. Act relating to mining (other than coal mining):
- (10.) In all proceedings for orders in the nature of injunctions, where the same are requisite for the granting of relief in any matter in which jurisdiction is given to the County Court by this Act. 1891, c. 25, s. 149.
- 150. The jurisdiction given to County Courts by this Act shall be known as the "mining jurisdiction" of the County Court, and the words "mining jurisdiction" shall be written or printed on all summonses, writs and other process, and all other documents in every action or cause brought under the mining jurisdiction of the County Court. 1891, c. 25, s. 150.
- 151. County Courts and County Court Judges, Registrars, Sheriffs, and other officers, shall have the same duties, powers, privileges, and authorities in all actions and suits, and other proceedings brought under the mining jurisdiction of the County Court, as they now have, or at any time hereafter may have, in actions and suits and other proceedings brought under the ordinary jurisdiction of the County Court, and the provisions of all Acts for the time being in force regulating the duties and powers of County Courts and County Court Judges, Registrars, Sheriffs, and other officers, and regulating the practice and procedure in County Courts, and all Rules and Orders for the time being applicable to the ordinary jurisdiction of the County Court, shall, so far as practicable and not inconsistent with this Act, apply to the mining jurisdiction of the County Court. 1891, c. 25, s. 151.
- 152. Where disputes arise concerning mining property, portions whereof are situated in adjoining or different districts, the County Court of either of such districts before which the dispute is first brought shall determine it. 1891, c. 25, s. 152.
- 153. The hearing of any summons, plaint, or other process in any County Court shall not be deferred beyond the shortest reasonable time necessary in the interests of all parties concerned, and it shall be lawful for the Registrar to make summonses or other proceedings returnable forthwith, or at any other time. 1891, c. 25, s. 153.
- 154. In all mining actions or suits the Court may decide the question at issue upon the ground in dispute, and such decision shall be entered as in ordinary cases, and have the same virtue and effect as if rendered in Court. 1891, c. 25, s. 154.
- 155. In any mining cause or suit, either party may require that the issues of fact shall be tried by a jury, and the Judge may, before delivering judgment in any action, suit, or other proceeding, direct all or any issues of fact to be found by a jury. 1891, c. 25, s. 155.

156. In all actions, suits, and other proceedings within the mining jurisdiction of the County Court, the Judge may order that costs be taxed on the higher or lower scale allowed by the County Court Rules; or if he shall consider the case of sufficient importance he may order that costs be taxed as in the Supreme Court, and the costs so ordered shall be the costs recoverable in such action, suit, or other proceeding. 1891, c. 25, s. 156.

157. Every County Court having jurisdiction in mining disputes shall, with reference to real estate held under the "Gold Mining Amendment Act, 1873," or under this Act, and notwithstanding any law to the contrary, have the same powers and authorities to decide all matters or disputes arising between the owners thereof, or between the owners thereof and any third person, or between mining joint stock companies, or between shareholders therein, or between them and the company, in the same way and as fully as it might do concerning claims not being real estate; and actions, suits, and other proceedings relating to such matters or disputes shall be brought and had in the same manner as actions, suits, or proceedings relating to mining claims not being real estate. 1891, c. 25, s. 157.

158. Any County Court Judge having jurisdiction in mining causes may direct the issuing of writs of capias ad respondendum, ne exeat regno, and capias ad satisfaciendum in all cases in which by law he has jurisdiction over the subject-matter of the suit, but under and subject to such conditions as a Judge of the Supreme Court might usually require in applications of a similar nature. 1891, c. 25, s. 158.

#### Part VII.

## Penal and Miscellaneous.

159. Any person wilfully acting in contravention of this Act, or refusing to obey any lawful order of the Gold Commissioner or of any Judge presiding in a Court shall, on conviction thereof in a summary way before any two Justices of the Peace or a Stipendiary Magistrate, or before any Judge of a Court having jurisdiction in mining disputes, be liable to a fine not exceeding two hundred and fifty dollars, or to imprisonment, with or without hard labour, for any term not exceeding three months. 1891, c. 25, s. 159.

160. All fines and penalties imposed or payable under this Act may be recovered by distress and sale of any mining or other personal property of the offender; and in default of sufficient distress, by imprisonment, with or without hard labour, not exceeding three months. 1891, c. 25, s. 160.

16. All fines, fees and penalties collected under this Act shall be paid into the Consolidated Revenue Fund of British Columbia. 1891, c. 25, s. 161.

162. Nothing herein contained shall, save where such intention is expressly stated, be so construed as to affect prejudicially any mining rights and interests acquired prior to the passing of this Act; and all mining rights and privileges heretofore and hereunder acquired shall, without the same being expressly stated, be deemed to be taken and held subject to the rights of Her Majesty, her heirs and successors, and to the public rights of way and water. 1891, c. 25, s. 162.

163. Every free miner, on application to the Mining Recorder of the district, shall be entitled to a printed copy of this Act, on payment of the sum of twenty-five cents. 1891, c. 25, s. 163; 1892, c. 32, s. 25.

164. Affidavits and declarations made under the provisions of this Act shall be made before some Judge or Registrar of a Court of Record, or before some Gold Commissioner, Mining Recorder, Stipendiary Magistrate, Justice of the Peace, Notary Public, or Commissioner for taking affidavits. 1891, c. 25, s. 164.

### Part VIII.

## Repealing Clause.

165. The Acts and parts of Acts mentioned in this section shall stand repealed and be repealed; but such repeal shall not be deemed to imply that any of the said Acts or parts of Acts which have been repealed at any time prior to the passing of this Act, have been in force since such repeal: Provided further, that such repeal shall not affect any rights acquired, or any liabilities or penalties incurred, or any act or thing done, under any of the said Acts or parts of Acts: --

The "Mineral Act," save and except sections 4, 5, 6, 13, 19, 20, 22, 27, 28, and 29.

"An Act to amend the 'Mineral Act, 1889."

The "Mineral Amendment Act, 1890."

Paragraph (i) in Schedule A of the "Licenses Act."

Section 79 of the "Companies Act." 1891, c. 25, s. 165.

SCALE OF FEES TO BE CHARGED.			
For every free miner's certificate (for each year)	\$5	00	
Every substituted certificate	I	00	
Recording any claim	2	50	
Recording every certificate of work		50	
Recording any "lay over," or every other record required to be made		5	
in the "Record Book."	2	50	
Recording every abandonment, including the memorandum to be			
written on the record	2	50	
For any other record made in the "Record of Abandonments"		50	
For recording every affidavit, where the same does not exceed three			
folios of 100 words	2	50	
For every folio over three, 30 cents per folio.			
The above rate shall be charged for all records made in the "Record of Affidavits."			
For all records made in the "Record of Conveyances," where the same do not exceed three folios	2	50	
For every folio over three, a further charge of 30 cents per folio.		5	
For all copies or extracts from any record in any of the above named books, where such copy or extract shall not exceed three folios,			
per copy	2	50	
Where such copies or extracts exceed three folios, 30 cents per folio for every folio over three.			
For filing any document		25	
For a Crown grant		00	
1891, c. 25, Sch.; 1892, c. 32, s. 31.			

## AN ACT

RELATING TO

# PLACER MINES

IN

BRITISH COLUMBIA.

Passed 20th April, 1891.

## INDEX TO CONTENTS.

#### Sec.

- I Short Title.
- 2 Interpretation.

## PART I.

## Free Miner's Privileges.

- 3 4, 5 Free Miners' privileges.
- 5 Form of Miner's certificate.
- 6 Mode of renewal of certificate.
- 7 Substituted certificate.
- 8 Penalty for mining without certificate.
- 9 No right to mining property without a certificate.
- 10 Right of certificate holder to prospect.
- 11 Free miner to give security for damage caused by entry on land.
- 12 Right to cut timber.
- 13 Right to kill game.
- 14 Mineral Act 1891.

## PART II.

## Size and Nature of Placer Claims.

- 15 What claims a free miner may record and purchase.
- 16 Size of placer claims.
- 17 Size of claim on discovery of new mine.
- 18 New stratum where all claims abandoned.
- 19 Measurement of claims.

## Locating, Recording, Re-recording, Working and Lay-overs.

- 20 Shape of claim and how marked.
- 21 Location made on Sunday.
- 22 Disputes as to title.
- 23 Record of claim.
- 24 Forfeiture by removal of posts.
- 25 When records are to be made.

#### Sec.

- 26 Effect of record in wrong district.
- 27 Duration of record.
- 28 Re-record of a claim.
- 29 Application to record in Recorder's absence.
- 30 Same as to re-record.
- 31 Terms on which miner may hold a claim.
- 32 Right of miner to his claim.
- 33 Irregularity prior to record not to affect title.
- 34 Works in connection with claim deemed as part thereof.
- 35 In tunnelling in hills rights of others to be respected.
- 36 Interest in claim deemed a chattel interest.
- 37 Holder of placer claim has no right to vein or lode.
- 38 Duties of placer claim holders.
- 39 Leave of absence.
- 40 Forfeiture absolute.
- 41 Claims recorded fourteen days before close season not entitled to lay over.
- 42 Lay-over during insufficiency of water.
- 43 Record of charges on claims.
- 44 Transfers must be in writing and recorded.
- 45 "Gold Mining Amendment Act," 1873.

#### PART III.

#### Tunnels and Drains.

- 46 License to make tunnels or drains through other land.
- 47 To belong to claim.
- 48 Right of way for making tunnels.
- 49 Form of application.
- 50 Deposit of \$25.00.
- 51 Grants of right of way, etc.

#### Sec.

- 52 Covenants on part of grantee.
- 53 Record of grant.
- " Rent.

#### PART IV.

## Water Rights.

- 54 Water Rights.
- 55 Water right in unappropriated water.
- 56 How water right obtained.
- 57 Record of grant.
- 58 Must be recorded.
- 59 Grant not made for selling water to miners on the stream.
- 60 Distribution of water within limits mentioned in grant.
- 61 Rights of miners located below ditch head
- 62 Priority of notice, priority of right.
- 63 Date of grant
- 64 Rights of persons using water.
- 65 Grant of water right appurtenant to claims.
- 66 When work must be commenced.
- 67 Change of place of diversion.
- 68 Forfeiture for wasting water.
- 69 Carrying works across other land.
- 70 Rules for measurement of water.
- 71 Notice to be given to owner before approaching within twenty feet.
- 72 Gold Commissioner may allow ditch to be diverted.
- 73 Owner to provide for waste water.
- 74 Owner to keep ditch in repair.
- 75 Owner liable for damages caused by defect.
- 76 What is effectual notice.
- 77 Renewal of water right.
- 78 Rights of Chief Commissioner.

#### PART V.

#### Mining Partnerships.

- 79 To what class applies.
- 80 Partnerships to be annual.
- 81 Scope of partnerships.
- 82 Rights of partnerships.
- 83 Record of partnership.

#### Sec.

- 84 Rights of each partner to date.
- 85 What matters may be decided by vote of partners.
- 86 Assessments.
- 87 Sale of partnership property to pay assessments.
- 88 Effect of notice of abandonment.
- 89 Interest when sold continues liable.
- 90 Partner relieved by sale from future debts of partnership.

## Limited Liability.

- 91 Limited Liability.
- 92 To be added to name.
- 93 Effect of same.
- 94 Duties of limited liability partnership.
- 95 Partner may sell his interest.
- 96 How to avoid future debts of limited liability partnership.
- 97 Dividend.
- 98 Foreman.
- 99 What debts the partnership is liable for

#### PART VI.

#### Bed-rock Flumes.

- 100 Application for right of way for.
- 101 How application is made.
- 102 Terms.
- 103 Rights of grantee.
- 104 Claim-holder may connect with bedrock flume.
- 105 Duties of such claim-holders.
- 106 100 feet to be laid first year, 300 feet annually thereafter.
- 107 What use claim-holder may make of a flume.
- 108 Record of a grant; rent.
- 109 Interst of grantee a chattel interest.
- 110 Extension of term.
- III Forfeiture of grant.

#### PART VII.

#### Leases.

- 112 How lease of mining ground obtained.
- 113 Application for lease.
- 114 Deposit of plans.
- 115 Term of lease.

- 116 Areas of ground.
- 117 Application not to be made for ground available for, or occupied by, individual free miners.
- 118 Lease granted at Gold Commissioner's discretion.
- 119 Application for terms exceeding five years.
- 120 Lease to be in writing.
- 121 Contents of lease.
- 122 Forfeiture of lease.
- 123 Lease to be only for placer mining.
- 124 Hydraulic working on bench lands.
- 125 "Record of water grants."
- 126 Grant of lease of bed of river.

#### PART VIII.

## Mining Recorder's Appointment, Duties, Powers.

- 127 Appointment of.
- 128 Appointment of Recorder by miners themselves.
- 129 Recorder to issue certificates.
- 130 Counterfoils to be filed.
- 131 Books to be kept by Recorder.
- 132 Record and re-record of claims.
- 133 Record of lay-over.
- 134 Record of water grant.
- 135 Record of abandonment.
- 136 Record of affidavits.
- 137 Record of documents of title.
- 138 Record of other documents.
- 139 Entry to show date.
- 140 Books to be open for inspection.
- 141 Office copies to be evidence.
- 142 Fees to be pre-paid.
- 143 Recorder to receive document for Commissioner.
- 144 To receive money under Act.
- 145 To collect rent.
- 146 Moneys collected to be paid into Provincial Treasury.
- 147 Recorder's office.
- 148 Effect of establishing Record office in a mining district.
- 149 Gold Commissioner to have all powers of Mining Recorder.
- 150 Office hours.

#### Sec.

#### PART IX.

## Gold Commissioner's Powers.

- 151 Powers of.
- 152 "Gold Mining Amendment Act 1873."
- 153 Full power to carry out this Act.

## Administration.

- 154 Commissioner to take deceased miner's property.
- 155 Miner's intestate estate of less than \$300 to be administered by the Gold Commissioner free.

## Scale of Fees.

## PART X.

#### COUNTY COURTS.

## Jurisdiction, Procedure, Forms and Costs.

- 156 County Courts to have powers of Courts of Law and Equity in all cases arising out of mining property.
- 157 Mining jurisdiction.
- 158 Powers of County Court in mining jurisdiction.
- 159 Disputes in adjoining districts.
- 160 Summonses to be made returnable as soon as possible.
- 161 Courts may decide the question on ground in dispute.
- 162 Issues of fact may be tried by jury.
- 163 Costs.
- 164 Jurisdiction of County Court over real estate held under the "Gold Mining Amendment Act 1873."
- 165 Writs of ca. re., ne exeat, and ca. sa.
- 166 Saving jurisdiction of Supreme Court.

#### PART XI.

## Penal and Miscellaneous.

- 167 Penalty for contravention of Act.
- 168 Recovery of penalties.
- 169 Disposition of moneys.
- 170 Saving existing rights and public rights of way and water.
- 171 Copies of Act.
- 172 Before whom affidavits are to be made,

# An Act Relating to Placer Mines in British Columbia.

Her Majesty, by and with the advice and consent of the Legislative Assembly of the Province of British Columbia, enacts as follows:

#### Short Title.

I. This Act may be cited as the "Placer Mining Act, 1891."

#### Interpretation.

- 2. In the construction of this Act the following expressions shall have the following meanings respectively, unless inconsistent with the context:—
  - "Mine," "placer mine," and "diggings" shall be synonymous terms, and shall mean any natural stratum or bed of earth, gravel or cement mined for gold or other precious minerals:
  - "Placer claim" shall mean the personal right of property or interest in any placer mine; and in the term "mining property" shall be included every placer claim, ditch or water right used for placer mining purposes, and all other things belonging thereto or used in the working thereof. Placer claims shall be divided into creek diggings, bar diggings, dry diggings, bench diggings, and hill diggings:
  - "Creek diggings" shall mean any mine in the bed of any river, stream or ravine, excepting bar diggings:
  - "Bar diggings" shall mean any mine over which a river extends when in its flooded state:
  - "Dry diggings" shall mean any mine over which a river never extends:
  - "Bench diggings" shall mean any mine on a bench, and shall, for the purpose of defining the size of a claim in bench diggings, be excepted from "dry diggings:"
  - "Hill diggings" shall mean any mine on the surface of a hill, and fronting on any natural stream or ravine:
  - "Streams and ravines" shall include all natural water-courses, whether usually containing water or not, and all rivers, creeks, and gulches:
  - "Ditch" shall include a flume, pipe, race, or other artificial means for conducting water by its own weight, to be used for mining purposes:
  - "Ditch head" shall mean the point in a natural water-course or lake where water is first taken into a ditch:

- "Free miner" shall mean a person, or joint stock company, or foreign company named in, and lawfully possessed of, a valid existing free miner's certificate, and no other:
- "Legal post" shall mean a stake standing not less than four feet above the ground, and squared or faced on four sides for at least one foot from the top, and each side so squared or faced shall measure at least four inches on its face so far as squared or faced, or any stump or tree cut off and squared or faced to the above height and size:
- "Record," "register," and "registration," shall have the same mea ing, and shall mean an entry in some official book kept for that purpose:
- "Record," when used without qualifying words showing that a different matter is referred to, shall be taken to refer to the record of the location of a placer claim:
- "Full interest" shall mean any placer claim of the full size, or one of several shares into which a mine may be equally divided:
- "Close season" shall mean the period of the year during which placer claims in any district are laid over by the Gold Commissioner of that district:
- "Cause" shall include any suit or action,
- "Judgment" shall include "order" or "decree:"
- "Real estate" shall mean any placer mineral land held in fee simple :
- "Joint stock company" shall mean any company duly incorporated for mining purposes under the "Companies Act," "Companies Act, 1890," and any company duly incorporated in British Columbia for mining purposes under the "Companies Act, 1862" (Imperial), and shall include all companies falling under the definition of a foreign company in the "Companies Act."

## Part I.

## Free Miners, and their Privileges.

- 3. Every person over, but not under, eighteen years of age, and every joint stock company, shall be entitled to all the rights and privileges of a free miner, and shall be considered a free miner, upon taking out a free miner's certificate. A minor who shall become a free miner shall, as regards his mining property and liabilities contracted in connection therewith, be treated as of full age. A free miner's certificate issued to a joint stock company shall be issued in its corporate name. A free miner's certificate shall not be transferable.
- 4. A free miner's certificate may be granted for one or more years, to run from the date thereof, or from the expiration of the applicant's then existing certificate, upon the payment therefor of the fees set out in the Schedule of Fees to this Act. Only one person or one joint stock company shall be named therein.
  - 5. A free miner's certificate shall be in the following form : -

#### BRITISH COLUMBIA.

## Free Miner's Certificate.

#### NOT TRANSFERABLE.

Date,	V-11.1 C			No.	
	Valid for	year	only.		
This is to	certify that	of		has paid me	
this day the sun	of	, and is entitled to all the rights ar			
privileges of a fr	ee miner, for	year	from the		
day of	, 18 .				

(Signature of Gold Commissioner or Mining Recorder, as the case may be.)

- 6. If any person or joint stock company shall apply for a free miner's certificate at the Mining Recorder's office during his absence, and shall leave the fee required by this Act with the officer or other person in charge of the said office, he or it shall be entitled to have such certificate from the date of such application; and any free miner shall at any time be entitled to obtain a free miner's certificate commencing to run from the expiration of his then existing free miner's certificate, provided that when he applies for such certificate he shall produce to the Mining Recorder, or in case of his absence shall leave with the officer or other person in charge of the Mining Recorder's office, such existing certificate.
- 7. If any free miner's certificate be accidentally destroyed or lost, the owner thereof may, on payment of the fees set out in the Schedule to this Act, have a true copy of it, signed by the Mining Recorder, or other person by whom or out of whose office the original was issued. Every such copy shall be marked "substituted certificate;" and unless some material irregularity be shown in respect thereof, every original or substituted free miner's certificate shall be evidence of all matters therein contained.
- 8. Every person and joint stock company engaged in placer mining shall take out a free miner's certificate, and any person or joint stock company who mines or works as a miner in any placer claim, or on any bed-rock flume, drain or ditch, without having taken out and obtained such certificate, shall, on conviction thereof in a summary way, forfeit and pay a penalty not exceeding twenty-five dollars, besides costs: Provided, always, that nothing herein contained shall prejudice the right to collect wages or payment for work done by any person or company who, through not being a free miner, has rendered himself or itself liable to the above penalty.
- 9. No person or joint stock company shall be recognized as having any right or interest in or to any placer claim, mining lease, bed-rock flume grant, or any minerals in any ground comprised therein, or in or to any water right, mining ditch, drain, tunnel, or flume, unless he or it shall have a free miner's certificate unexpired. And on the expiration of a free miner's certificate the owner thereof shall absolutely forfeit all his rights and interests in or to any placer claim, mining lease, bed-rock flume grant, and any minerals in any ground comprised therein, and in or to any and every water right, mining ditch, drain, tunnel, or flume, which

may be held or claimed by such owner of such expired free miner's certificate, unless such owner shall, on or before the day following the expiration of such certificate, obtain a new free miner's certificate: Provided, nevertheless, that a shareholder in a joint stock company need not be a free miner, and though not a free miner, shall be entitled to buy, sell, hold, or dispose of any shares therein: And provided, also, that this section shall not apply to placer mines for which a Crown grant has been issued.

- Io. Every free miner shall, during the continuance of his certificate, but not longer, have the right to enter, locate, prospect, and mine for gold and other precious metals upon any lands in the Province of British Columbia, whether vested in the Crown or otherwise, except upon Government reservations for townsites, land occupied by any building, and any land falling within the curtilage of any dwelling house, and any orchard, and any land lawfully occupied for placer mining purposes, and also Indian reservations.
- II. Previous to any entry being made upon lands already lawfully occupied, such free miner shall give adequate security, to the satisfaction of the Gold Commissioner, for any loss or damage which may be caused by such entry; and after such entry he shall make full compensation to the occupant or owner of such lands for any loss or damage which may be caused by reason of such entry; such compensation, in case of dispute, to be determined by a court having jurisdiction in mining disputes, with or without a jury.
- 12. Any free miner may enter upon any Crown lands, or lands covered by timber leases, or any lands the timber whereon has been reserved by the Crown, to cut timber for mining purposes.
- 13. Any free miner shall be at liberty at any period of the year, while actually prospecting or engaged in mining, to kill game for his own use.
- 14. A free miner shall have all the rights and privileges granted to free miners by the "Mineral Act, 1891."

#### PART II.

## SIZE AND NATURE OF PLACER CLAIMS.

Locating, Recording, Re-recording, Working and Lay-overs.

- 15. Every free miner shall be entitled to locate and record a placer claim on each separate creek, ravine or hill, but not more than two claims in the same locality, only one of which shall be a creek claim. He shall be allowed to hold any number of placer claims by purchase, and every free miner may sell, mortgage or dispose of his claim or any interest therein.
  - 16. The size of placer claims shall be as follows:-
  - A "creek claim" shall be 100 feet long, measured in the direction of the general course of the stream, and shall extend in width from base to base of the hill or bench on each side, but when the hills or benches are less than 100 feet apart the claim shall be 100 feet square.

- In "bar diggings" a claim shall be a strip of land 100 feet long at high water mark, and in width extending from high water mark into the river to its lowest water level:
- In "dry diggings" a claim shall be 100 feet square:
- In "bench diggings" a claim shall be 100 feet square: Provided that the Gold Commissioner shall have authority, where a bench is narrow, to extend the limits of the claim beyond the limits of the bench, but not to exceed 100 feet square;
- In "hill diggings" a claim shall have a base line or frontage of 100 feet, drawn parallel to the main direction of the stream or ravine on which it fronts. Parallel lines drawn from each end of the base line, at right angles thereto, and running to the summit of the hill, shall constitute the side lines thereof. Legal posts shall be placed, 100 feet apart, on both the base line and side lines, and no claim shall extend beyond the posts so placed.
- 17. If any free miner, or party of free miners, discover a new mine, and such discovery be established to the satisfaction of the Gold Commissioner, placer claims of the following sizes, in dry, bar, bench, creek or hill diggings shall be allowed, viz.:--

To one discoverer, one claim................................. 300 feet in length;

600 do

800 do

1000 do

- And to each member of a party beyond four in number, a claim of the ordinary size only.
- A creek discovery claim shall extend on each side of the centre of the creek as far as the summit of the hill, but not exceeding 1000 feet.
- 18. A new stratum of auriferous earth, gravel or cement, situated in a locality where all placer claims are abandoned, shall be deemed a new mine, although mines in the same locality shall have been previously worked; and dry diggings discovered in the vicinity of bar diggings shall be deemed a new mine, and vice versâ. A discoverer's claim shall be considered as one ordinary claim, in respect to recording, working, and representing.
- 19. In defining the size of placer claims they shall be measured horizontally, irrespective of inequalities on the surface of the ground.

## Locating, Recording, Re-recording, Working and Lay-overs.

20. Every placer claim shall be as nearly as possible rectangular in form, and marked by four legal posts at the corners thereof, firmly fixed in the ground. One of such posts shall be marked as the "initial post," and on that post shall be placed a

legible notice in writing, stating the name of the claim, its length in feet and general direction, with the date of the notice and name of each locator. If any side line of any claim shall exceed 100 feet in length, legal posts shall be placed along such side line, at distances not exceeding 100 feet.

- 21. Any location made upon Sunday or any public holiday shall not for that reason be invalid, any law or statute to the contrary notwithstanding.
- 22. In case of any dispute as to the title to a placer claim, the title to the claim shall be recognized according to the priority of such location, subject to any question as to the validity of the record itself, and subject further to the free miner having complied with all the terms and conditions of this Act.
- 23. Every free miner locating a placer claim shall record the same with the Mining Recorder of the district or division within which the same is situate, within three days after the location thereof, if located within ten miles of the office of the said Mining Recorder. One additional day shall be allowed for making such record for every additional ten miles or fraction thereof. Such record shall be made in a book to be kept for the purpose in the office of the said Mining Recorder, to be known as the "Record Book," in which shall be inserted the name of the claim, the name of each locator, the number of each locator's free miner's certificate, the locality of the claim, its length in feet, the period for which such record is granted, the date of location and date of the record: Provided that a free miner shall not be entitled to a record of a claim until he shall have furnished the Mining Recorder with a written statement of the above particulars.
- 24. After the recording of a placer claim, the removal of any post by the holder thereof, or by any person acting in his behalf, made for the purpose of changing the limits of his claim, shall act as a forfeiture of the claim.
- 25. Upon the establishment of a mining division and the opening of a Mining Recorder's office therein, under the authority of this Act, such office and none other shall be the proper office for recording all placer claims within such mining division, and making all records in respect thereof.
- 26. If through ignorance any free miner shall record a placer claim in a different district or mining division to that in which such claim is situate, such error shall not affect his title to such claim, but he shall, within fifteen days from the discovery of his error, record such claim in the district or mining division in which it is situate, and such new record shall bear the date of the first record, and a note shall be made thereon of the error and of the date of the rectification of the same.
- 27. A free miner having duly located a placer claim, shall be entitled to record the same for one or more years upon payment of the fees set out in the Schedule to this Act.
- 28. A free miner shall, at any time during the existence of his record or rerecord, be entitled to extend the term of his interest in his placer claim for one or more years, upon payment of the fees set out in the Schedule to this Act, by re-recording such claim. Such re-record shall be made in the Record Book, and shall set out—

- (1.) The name of the claim:
- (2.) The name of each holder of an interest in such claim:
- (3.) The number of each such holder's free miner's certificate:
- (4.) The locality of the claim:
- (5.) The period for which such re-record is granted:
- (6.) The date of the re-record.
- 29. If a free miner shall apply for a record, and shall make such application at the Mining Recorder's office during office hours, but during his absence, and shall leave the fee required by this Act, and the particulars and information required by section 23, with the officer or other person in charge of the said office, he shall be entitled to have a record dated on the date of such application.
- 30. If a free miner shall apply for a re-record, and shall make such application at the Mining Recorder's office during office hours, but during his absence, and shall leave the fee required by this Act, and the particulars and information required by section 28, with the officer or other person in charge of the said office, he shall be entitled to have a re-record dated on the date of such application, but commencing to run from the expiration of his existing record or re-record.
- 31. A free miner, having duly located and recorded a placer claim, shall be entitled to hold the same during the existence of his record or re-record of such claim upon complying with all the terms and conditions of this Act.
- 32. Every free miner shall have the exclusive right of entry upon his placer claim, for the miner-like working thereof, and the construction of a residence thereon, and shall be entitled exclusively to all the proceeds realized therefrom: Provided, that the Gold Commissioner may, upon application made to him, allow other free miners such rights of entry thereon as may be necessary for the working of their claims, upon such terms as may to him seem reasonable.
- 33. Upon any dispute as to the title to a placer claim, no irregularity made prior to the date of the then current record or re-record of such claim shall affect the title thereto, and it shall be assumed that up to the date of such record or re-record the title to such claim was perfect: Provided always, that it shall at all times be open to prove that the ground was improperly or insufficiently staked, or that the stakes have been illegally moved.
- 34. Tunnels, shafts and ditches shall be considered as belonging to the placer claim for the use of which they are constructed, and as abandoned or forfeited by the abandonment or forfeiture of the claim itself.
- 35. In tunnelling under hills, on the frontage of which angles occur, or which may be of an oblong or elliptical form, no party shall be allowed to tunnel from any of the said angles, nor from either end of such hills, so as to interfere with parties tunnelling from the main frontage.
- 36. The interest of a free miner in his placer claim shall, save as to placer mines held as real estate, be deemed to be a chattel interest, equivalent to a lease, for such period as the same may have been recorded, renewable at the end thereof by rerecording, and subject to the conditions as to forfeiture, working, representation, re-recording, and otherwise, for the time being in force with respect to placer claims.

- 37, The holder of a placer claim shall have no right to any vein or lode, as defined by the "Mineral Act, 1891," within the limits of such placer claim, unless he shall have located and recorded the ground as a mineral claim; and until he shall so locate and record such ground, the same shall be open to any free miner to locate and record as a mineral claim.
- 38. Every placer claim as defined by this Act shall be represented and bona fide worked by the holder thereof, or by some person on his behalf, continuously, as nearly as practicable, during working hours, and shall be deemed to be abandoned and absolutely forfeited when the same shall have remained unworked on working days by the holder thereof, or some person on his behalf, for the period of seventy-two hours, except during the close season, some lay-over, or leave of absence, or during sickness, or for some other reasonable cause which shall be shown to the satisfaction of the Gold Commissioner.
- 39. Every free miner, or company of free miners, shall be entitled to a leave of absence for one year from his or their placer claim or set of claims,—
  - (a) Upon proving to the Gold Commissioner that he or they has or have expended on such claim, or on any portion of the set of claims, in cash, labor, or machinery, an amount equal to one thousand dollars on each full interest, without any return of gold or other minerals in reasonable quantities from such expenditure: and
  - (b) Upon the application for such leave being signed by all the holders of the claim or set of claims.

Such leave of absence shall not be deemed to relieve the holder of such claim or set of claims from carrying out the provisions of this Act respecting free miners' certificates, records and re-records of such claims; nor shall this section affect the discretionary power of the Gold Commissioner with respect to granting a leave of absence under other conditions.

- 40. Every forfeiture of a placer claim shall be absolute, any rule of law or equity to the contrary notwithstanding.
- 41. No placer claim located and recorded in any district within fourteen days before, or at any time during the close season, shall be deemed to be laid over, unless so much work shall have been bonâ fide done thereon by the holder thereof as shall, in the opinion of the Gold Commissioner, fairly entitle him to have such claim laid over.
- 42. Where the supply of water is insufficient to work hydraulic or other placer claims requiring water to enable them to be worked, such claims shall be laid over by virtue of this section during such insufficiency, but no longer, except by leave of the Gold Commissioner; but a notice of such insufficiency of water must be posted on the office of the Mining Recorder within three days from the cessation of work.
- 43. Every bill of sale, conveyance, or mortgage of a placer claim, or of any fraction thereof, shall be recorded within the time prescribed for recording placer claims.

- 44. No transfer of any placer claim, or of any interest therein, shall be enforceable unless the same or some memorandum thereof shall be in writing, signed by the transferrer, or by his agent authorized in writing, and recorded in the Record of Conveyances.
- 45. The transfer of any real estate acquired under the provisions of the "Gold Mining Amendment Act, 1873," shall be in writing, signed by the transferer or his agent authorized in writing, and attested by a subscribing witness.

## Part III.

## Tunnels and Drains.

- \* 46. Any free miner requiring to run or construct a tunnel or drain in connection with his claim through any occupied or unoccupied lands, whether mineral or not, shall obtain a license from the Gold Commissioner for that purpose, which license shall be granted or withheld in the absolute discretion of such Gold Commissioner; and shall also give such security to the Gold Commissioner for any damage that may be caused by such tunnel or drain as such Gold Commissioner may require. Such license shall be subject to such terms and conditions as the Gold Commissioner shall think fit, and shall be recorded in the Record Book.
- 47. A tunnel or drain shall be considered as part of the placer claim, or mine held as real estate, for which the same was constructed.
- 48. Any free miner may apply to the Gold Commissioner for a grant of right of way and entry through and upon any mining ground in his district, for the purpose of constructing a drain for public drainage of mines.
- 49. The application for every such grant shall be in writing, and shall set out the name of each applicant, the nature and extent of the proposed drain, the amount of toll to be charged, the term of years for which such grant is to be made, and all other privileges sought to be acquired. The application shall be left at the Mining Recorder's office addressed to the Gold Commissioner. A notice of such application, setting out the above particulars, shall be posted on the office of the Mining Recorder and on the ground for thirty clear days before such grant shall be made.
- 50. The applicant for every such grant shall deposit with the Mining Recorder at the time of the leaving of his application as aforesaid, twenty-five dollars, which shall be refunded in case the application shall be refused.
- 51. Such grants shall be in writing and signed by the Gold Commissioner, and shall not be given for a longer period than twenty years, and shall give such rights of way and entry and such powers to assess, levy, and collect tolls from all persons using such drain, or benefited thereby, as the Gold Commissioner shall think fit, but not in any case to exceed the term, rights, or powers set out in the application.
- 52. The following covenants and conditions on the part of the grantee and his assigns shall be deemed to be part of every grant, whether expressed therein or not:—
  - (a.) That he shall construct a drain or drains of sufficient size to meet all requirements within a time therein named:

- (b.) That he shall keep the same in thorough working order and repair, and free from all obstructions, and in default thereof that the Gold Commissioner may order all necessary alterations or repairs to be made by any free miners, other than the grantee or his assigns, at the cost and expense of the latter; such cost and expense to be levied by sale (subject, however, to the conditions of the grant) of all or any part of the drainage works, materials, and tolls, or any of them:
- (c.) That he shall, within a reasonable time, construct proper tap-drains from or into any adjacent claims, upon being requested in writing by the holders thereof so to do; and if such grantee shall fail to commence the construction of any such tap-drains for five days after receipt of such request, or after making such commencement shall for three days fail to proceed with such construction, he shall permit such holders to construct such tap-drains, in which case such holders shall only be chargeable with one-half the specified rates of toll, or such other proportion as the Gold Commissioner may direct:
- (d.) That he will not, in the construction and maintenance of such drains and tap-drains in any way injure the property of others, and that he shall make good any damage done by him.
- 53. Every such grant shall be recorded in the Record Book, and the deposited sum of twenty-five dollars shall be retained as a recording fee. A rent of twenty-five dollars for each quarter of a mile and each fraction thereof shall be paid annually to the Mining Recorder by the grantee, such rent to commence from the date of the grant.

#### Part IV.

## Water Rights.

- 54. Every free miner shall be entitled to the use of so much of the water naturally flowing through or past his placer claim, and not already lawfully appropriated, as shall, in the opinion of the Gold Commissioner, be necessary for the due working thereof.
- 55. A free miner may, at the discretion of the Gold Commissioner, obtain a grant to a water right in any unappropriated water, for any placer mining purpose, for any term not exceeding ten years, upon such terms and conditions as such Gold Commissioner shall think fit.
  - 56. Before applying for any such grant, the free miner shall-
  - (1.) Post a notice in writing on a legal post upon some conspicuous part of the ground on which such water is intended to be used, and a copy of such notice on the office of the Mining Recorder for at least twenty days, which notice shall contain the following particulars:—
  - (a.) The name of each applicant:
  - (b.) The number of each applicant's free miner's certificate:

- (c.) The name, or if unnamed, a sufficient description of the stream, lake, or other source from which such water is intended to be taken:
- (d.) The point of diversion or intended ditch-head:
- (e.) The number of inches of water applied for :
- (f.) The purpose for which it is required:
- (g.) The date of the notice.
- (2.) If more than three hundred inches are applied for, a deposit shall be made with the Gold Commissioner of twenty-five dollars, to be refunded if the grant is not made.
- 57. The grant of such water right shall be recorded in the office of the Mining Recorder in the Record of Water Grants, within the time limited for the recording of placer claims, and shall during each year of the continuance of the grant, and whilst it shall be in operation, be re-recorded as in the case of a placer claim.
  - 58. No grant shall take effect until recorded.
- 59. No free miner shall be entitled to a grant of the water of any stream for the purpose of selling the water to claim-holders on any part of such stream. The Gold Commissioner may, however, grant such privileges as he may deem just, when such water is intended to work bench or hill claims fronting on any such stream; provided, that the rights of free miners then using the water be protected.
- 60. The owner of any water right may distribute the water to such free miners and on such terms as he may deem advisable, within the limits mentioned in his grant: Provided, always, that such owner shall be bound to supply water to all applicants, being free miners, in a fair proportion, and shall not demand more from one than another, except where the difficulty of supply is enhanced.
- 61. If, after the grant has been made, any free miner or free miners locate and bona fide work any placer claim below the ditch head, on any stream so diverted, he or they shall collectively be entitled to forty inches of water if two hundred inches be diverted, and sixty inches if three hundred inches be diverted, and no more, except upon paying to the grantee compensation equal to the amount of damage sustained by the grantee on account of the diversion of such extra quantity of water; and, in computing such damage, the expense of the construction of the ditch shall be considered.
- 62. On any dispute between applicants for a grant prior to such grant being made, priority of notice shall constitute priority of right, if any.
- 63. A grant duly recorded shall speak from the date of the grant, and not from the date of the record.
- 64. Every such grant shall be subject to the rights of such free miners as shall, at the date of such grant, be working on the stream above or below the ditch head, and of any other persons lawfully using such water for any purpose whatsoever.
- 65. A grant of a water right made in respect of any placer claim, or placer mine held as real estate, shall be deemed appurtenant to such claim or mine, and whenever

the claim or mine shall have been worked out, abandoned or forfeited, or whenever the occasion for the use of the water upon the claim or mine shall have permanently ceased, the grant shall be at an end and determined.

- 66. Within thirty days after the grant is made, the grantee shall commence the excavation or construction of the works in which he intends to divert and convey the water, and shall prosecute the work diligently and uninterruptedly to completion, unless interrupted by the severity of the weather: Provided, always, that the Gold Commissioner may, in his discretion, allow such work to cease for any time, upon cause being shown. Upon the non-fulfilment of any of the conditions of this section, the grant shall be forfeited.
- 67. The grantee of any water right may obtain permission from the Gold Commissioner to change the place of diversion, on giving such notices and complying with such terms as the Gold Commissioner may require.
- 68. Every such grantee shall take all reasonable means for utilizing the water granted to him; and if he wilfully waste any water, or take a quantity of water in excess of his requirements, the Gold Commissioner may declare his grant to be forfeited.
- 69. Any person desiring to bridge any stream, claim, or other place for any purpose, or to mine under or through any ditch or flume, or to carry water through or over any land already occupied, may do so with the written sanction of the Gold Commissioner. In all such cases the right of the party first in possession, whether of the mine or of the water right, is to prevail, so as to entitle him to compensation if the same be just.
- 70. In measuring water in any ditch or sluice, the following rules shall be observed:—The water taken into a ditch or sluice shall be measured at the ditch or sluice head. No water shall be taken into a ditch or sluice except in a trough placed horizontally at the place at which the water enters it. One inch of water shall mean half the quantity that will pass through an orifice two inches high by one inch wide, with a constant head of seven inches above the upper side of the orifice.
- 71. Whenever it shall be intended, in forming or upholding any ditch, to enter upon and occupy any part of a placer claim, or placer mine held as real estate, or other land, or to dig or loosen any earth or rock within twenty feet of any ditch thereon, three days' notice in writing of such intention shall be given to the owner of such ditch, before entering or approaching within twenty feet thereof.
- 72. Any person heretofore or hereafter engaged in the construction of any road or work may, with the sanction of the Gold Commissioner, cross, divert, or otherwise interfere with any ditch, water right, or other mining rights whatsoever, for such period as the said Commissioner shall direct.
- 73. The owner of any ditch, flume, or pipe shall, at his own expense, construct, secure and maintain all culverts necessary for the passage of waste and superfluous water flowing through or over any such ditch, flume or pipe.
- 74. The owner of any ditch, flume or pipe shall construct and secure the same in a proper and substantial manner, and maintain the same in good repair to the satis-

faction of the Gold Commissioner, and so that no damage shall occur to any road or work in its vicinity, from any part of the works of such ditch, flume or pipe.

- 75. The owner of any ditch, flume or pipe shall be liable and shall make good, in such manner as the Gold Commissioner shall determine, all damage which may be occasioned by or through any parts of the works of such ditch, flume, or pipe breaking or being imperfect.
- 76. If any written notice to the party intended to be affected thereby be posted for ten days on some conspicuous part of any premises referred to in such notice, and also on the office of the Mining Recorder, such notice shall be deemed good and sufficient.
- 77. When the term for which any water right has been granted shall have expired, the grantee thereof may, at the discretion of the Gold Commissioner, obtain a renewal of the same for a reasonable term, not to exceed ten years, provided the necessity for the use of said water for the purpose for which it was originally granted continues to exist.
- 78. Nothing herein contained shall be construed to limit the right of the Chief Commissioner of Lands and Works to lay out, from time to time, the public roads of the Province, across, through, along, or under any ditch, water right or mining right, in any Crown land, without compensation, provided that as little damage as possible shall be done.

#### Part V.

# Mining Partnerships.

- 79. All mining partnerships shall be governed by the provisions hereof, unless they shall have other and written articles of partnership.
- 80. A mining partnership shall, unless otherwise agreed upon, be deemed to be a yearly partnership, renewable from year to year by tacit consent.
- 81. The business of such partnership shall be mining, and such other matters as pertain solely thereto.
- 82. Mining partnerships can locate and record in the partnership name a placer claim for each partner who is a free miner. Such partnership claims may be located and recorded as a set of claims, and each such claim shall be staked as an ordinary placer claim. One stake on each such claim shall be marked as an initial stake, by writing thereon the words "Initial Post." It shall not be requisite to post more than one location notice on each set of claims, which notice shall be on the first initial post.
- 83. A set of claims may be recorded in one record. The name of every partner, and the number of every partner's free miner's certificate, shall be on the record of every such set of claims. The partnership name shall appear on every such record, and all claims so taken up shall be the property of the partnership.
- 84. A partner in any mining partnership, or his agent authorized in writing, shall, at any meeting thereof, be entitled to vote upon any interest or fraction of an

interest which he may hold therein; but the result of the votes given shall be determined by the number of the full interests voted upon, and not by the number of partners voting at such meeting.

85. A majority of such votes may decide when, how long, and in what manner to work the partnership claim, or set of claims, the number of men to be employed, which number shall not be less than one man to each claim, and the extent and manner of levying the assessments to defray the expenses incurred by the partnership. Such majority may also choose a foreman or manager, who shall represent the partnership and sue and be sued in the name of the partnership for assessments and otherwise; and he shall have power to bind them by his contracts. Every partner, or his duly authorized agent, shall be entitled to represent his interest in the partnership property by work and labour, so long as such work and labour be satisfactory to the foreman or manager. In the event of such partner or agent being discharged by the foreman or manager, the Court having jurisdiction in mining disputes may, if requested, summon the foreman or manager before it, and upon hearing the facts make such order as it shall deem just.

86. All assessments shall be payable within five days after being made.

87. Any partner making default in payment, after receiving a notice specifying the amount due by him, shall, if such amount be correct, be personally liable therefor to the partnership, and his interest in the partnership property may be sold by the partnership for the payment of the debt, and any further assessment which may have accrued thereon up to the day of sale, together with all costs and charges occasioned by such default; and if the proceeds of the sale be insufficient to pay off the several sums mentioned, the Court having jurisdiction in mining disputes, upon being applied to, shall issue an order directed to the Sheriff to seize and sell any other personal property of the debtor. Notices of sale shall, in either of the above cases, be conspicuously posted ten clear days prior to the day of sale, in the vicinity of such mining or other property, and on the Court House or Mining Recorder's office nearest thereto. But if such partner be absent from the district, such notices shall be posted as aforesaid thirty clear days before the day of sale, and a copy of such notice shall be published in some newspaper circulating in the district wherein such mining or other property is situate for the same period. Such sale shall be by public auction to the highest bidder. The purchaser shall be entitled to possession of the property sold, and to a bill of sale therefor signed by the auctioneer; such bill of sale shall confer such title upon the purchaser as the owner had.

88. After a notice of abandonment, in writing, shall have been served on the foreman or manager of a partnership by any member thereof, and duly recorded, such member shall not be liable for any debts or other liabilities of the partnership incurred after service and record of such notice, and no member shall be deemed to have abandoned an interest until service and record of such notice.

89. Any partner shall be entitled to sell, or contract for the sale of, his interest in the partnership property, but such interest shall continue liable for all the debts of the partnership.

90. No partner shall, after a bill of sale conveying his interest has been recorded, be liable for any indebtedness of the partnership incurred thereafter.

# Limited Liability.

- 91. Any mining partnership, composed of two or more free miners, and being free from all debts in respect of the partnership property, may limit the liability of its members, upon complying with the requirements following, that is to say:—
  - Upon filing with the Mining Recorder a declaratory statement, containing the name of the partnership, the location and size of every partnership claim, and the particular interest of each partner; and also placing upon a conspicuous part of every such claim, or set of claims, in large letters, the name of the partnership, followed by the words "Limited Liability."
- 92. The words "Limited Liability" shall thereupon become part of the partnership name.
- 93. After such conditions shall have been complied with, no member of such partnership shall be liable for any indebtedness incurred thereafter, beyond an amount proportioned to his interest in the partnership.
- 94. Every such partnership shall keep a correct account of its assets and liabilities, together with the names of the partners, and the interest held by each, and shall make out a monthly balance sheet showing the names of the creditors, and the amounts due to each, and file the same among the papers of the partnership; and such balance sheet and all the books of the partnership shall be open to the inspection of creditors at all reasonable hours.
- 95. Every partner in such partnership shall be at liberty to sell or dispose of his interest therein, or of any part thereof, to any other free miner; but such partner shall be liable for the indebtedness on the said interest in proportion to his interest in the partnership.
- 96. No member of such partnership, after a bill of sale conveying his interest has been duly recorded, or after he has served a notice of abandonment of his interest on the foreman, and left a copy thereof with the Mining Recorder, shall be liable for any indebtedness of the partnership incurred thereafter.
- 97. No such partnership shall declare any dividend until all its liabilities have been paid.
- 98. Every such partnership shall appoint a foreman or manager, who shall represent the partnership, and who shall sue and be sued in the name of the partnership; and his contracts in relation to the business of the partnership shall be deemed to be the contracts of the partnership.
- 99. No such partnership shall be liable for any other indebtedness than that contracted by its foreman or manager, or by its agent duly authorized in writing.

### Part VI.

### Bed-rock Flumes.

100. One or more free miners may apply to the Gold Commissioner for a grant of exclusive rights of way through and entry upon any mining ground in his district, for the purpose of constructing, laying and maintaining a bed-rock flume.

Recorder's office, addressed to the Gold Commissioner, and shall be left at the Mining Recorder's office, addressed to the Gold Commissioner, and shall state the name of the applicant and the nature and extent of the privileges sought to be acquired. Thirty days' notice of such application shall be given, by affixing the same to some conspicuous part of the ground through which the rights of way are asked, and a copy thereof upon the walls of the Court House or of the office of the Mining Recorder of the district. Prior to such application, such ground shall be marked out by legal posts, placed at intervals of one hundred and fifty feet along the proposed main line or course of the flume, with a notice of such application affixed to one of such posts. And it shall be competent for any free miner to protest before the Gold Commissioner within such thirty days against such application being granted, but not afterwards. Every application for a grant shall be accompanied by a deposit of one hundred and twenty-five dollars, to be left with the Mining Recorder, which shall be refunded if the application be refused, but not otherwise.

102. Every such grant shall be in writing, signed by the Gold Commissioner, and shall be for a term not exceeding five years.

103. The grantee shall be entitled to the following rights and privileges, that is to say :  ${\mathord{\text{--}}}$ 

- (a.) The right of way through and entry upon any new and unworked river, creek, gulch, or ravine, and the exclusive right to locate and work a strip of ground one hundred feet wide and two hundred feet long in the bed thereof to each grantee named in such grant:
- (b.) The right of way through and entry upon any river, creek, gulch, or ravine, worked by miners for any period longer than two years prior to such entry, and already wholly or partially abandoned, and the exclusive right to stake out and work both the unworked and abandoned portions thereof, one hundred feet in width, and one-quarter mile in length, for each grantee named in such grant:
- (c.) Such right of way through and entry upon any river, creek, or ravine discovered within two years next preceding the date of his application before mentioned, and upon any portions of which any free miner is legally holding and bonâ fide working a claim, as to the Gold Commissioner may seem advisable:
- (d.) The right of way through and entry upon all placer claims which are at the time of the notice of application before mentioned bonâ fide being worked by any free miner, for the purpose of cutting a channel and laying his flume therein, with such reasonable space for constructing, maintaining, and re-

pairing the flume as may be necessary; Provided, that the owner of such last-mentioned placer claim shall be entitled to take and receive the gold or other minerals found in the cut so made:

- (e.) The use of so much of the unappropriated water of the stream on which the flumes may be located, and of other adjacent streams, as may be necessary for the use of the grantee's flumes, hydraulic power, and machinery to carry on his mining operations, and the right of way for ditches and flumes to convey the necessary water to his works, subject to the payment of any damage which may be done to other parties by running such ditches or flumes through or over their ground:
- (f.) The right to all the gold or other minerals in his flumes:
- (g.) No person locating new and unworked or abandoned ground within the limits of such grant, after the notice above mentioned has been given, shall have any right or title as against such grantee to the ground so located;

104. A holder of a placer claim through which the line of the grantee's flume is to run may put in a bed-rock flume in his claim to connect with the grantee's flume, upon giving the grantee ten days' notice in writing to that effect; but he shall maintain the like grade and build his flume as thoroughly and of as strong materials as are used by such grantee.

105. A claim-holder constructing such flume through his claim shall keep his flume free from obstruction, and he shall be entitled to all the gold or other minerals found therein, but he shall be subject to the same regulations with regard to cleaning up the flume, repairs, and other matters in which both parties are interested, as may be adopted by such grantee; and such claim-holder shall have the right at any time before the abandonment of his claim to become a partner of the grantee, by uniting his claim and flume with the ground and flume of the grantee, and taking an interest proportionate to that which he shall cede to the grantee; or he may abandon his claim and flume, and such abandonment shall enure to the use and benefit of the grantee.

106. The grantee shall lay at least one hundred feet of flume during the first year of such grant, and three hundred feet annually thereafter, until completion of the flume; but the amount of flume to be laid may be reduced at the discretion of the Gold Commissioner.

107. Any free miner lawfully working any claim where a bed-rock flume exists shall be entitled to tail his sluices, hydraulics, and ground-sluices into such flume, but so as not to obstruct the free working of such flume by rocks, stones, boulders, or otherwise.

108. The grantee shall record his grant with the Mining Recorder within three days after obtaining the same, and pay for such record the fee provided in the Schedule to this Act; and he shall also pay to the Mining Recorder annually a rent of twelve dollars and fifty cents for each quarter of a mile of right of way legally held under such grant.

109. The interest of the grantee in his grant, and in all flumes and fixtures connected therewith, shall be deemed to be a chattel interest equivalent to a lease for the term of such grant.

110. Upon the expiration of the grant for a bed-rock flume, it may be extended for any further term not exceeding five years for any one extension, at the discretion of the Gold Commissioner.

III. Any grant of a bed-rock flume shall be forfeited whenever the grantee shall fail to comply with the conditions thereof, or of this Act.

## Part VII.

#### Leases.

112. A free miner desiring to obtain a lease of any placer mining ground shall mark out such ground by placing a legal post at each corner, and shall post a notice on the post nearest to the placer mining claims then being worked in the immediate locality, and also on the office of the Mining Recorder, which notice shall set out—

- (1.) The name of each applicant:
- (2.) The locality of the ground to be acquired:
- (3.) The quantity of ground;
- (4.) The term for which such lease is to be applied for.

113. The free miner, after staking the ground and posting the notices as aforesaid, shall make an application in writing addressed to the Gold Commissioner, and leave the same at the office of the Mining Recorder, which application shall set out—

- (1.) The name of each applicant:
- (2.) The number of each applicant's free miner's certificate:
- (3.) The locality of the ground:
- (4.) The quantity of ground:
- (5.) The term of the lease desired:
- (6.) The rent proposed to be paid.

114. On making such application the free miner shall deposit with the Mining Recorder for the use of the Gold Commissioner a plan of the ground in duplicate.

115. Applications shall not be made for a longer term than ten years, excepting for bench lands adjoining unworked or abandoned rivers, for hydraulic workings, application for which bench lands may be made for any term not exceeding twenty years.

116. Applications shall not be for greater than the following areas or distances:-

In dry diggings, ten acres:

In bar diggings unworked, half a mile in length along the high water mark:

In bar diggings which have been worked and abandoned, one mile and a half in length along the high water mark:

In creek diggings on abandoned creeks, one mile and a half in length:

- In bench lands adjoining unworked or abandoned rivers, for hydraulic workings, one hundred and sixty acres; but in such lands the length shall in no case exceed half a mile.
- 117. No such application shall be made for any mining ground which is immediately available for mining by individual free miners, or any portion of which is actually occupied by free miners, unless with the consent of such occupiers.
- 118. The lease may be granted or refused in the discretion of the Gold Commissioner, who may modify the terms and conditions of any application, as he shall think fit.
- 119. Every application for a lease for a term exceeding five years, together with a plan of the ground and the Gold Commissioner's report, shall be forwarded to the Lieutenant-Governor, and no lease shall be granted on any such application without his sanction.
- 120. Every lease of mining ground shall be in writing, signed by the Gold Commissioner and the lessee.
- 121. Every lease shall provide for securing to the public reasonable rights of way and water, and shall contain a covenant by the lessee to mine the ground in a miner-like manner, and shall contain such covenants for the continuous working of such ground as the Gold Commissioner shall think reasonable, and shall reserve the right to free miners to enter on such ground and mine for veins or lodes, as defined by the "Mineral Act, 1891."
- 122. On the non-performance or non-observance of any covenant or condition in any lease, such lease shall be declared forfeited by the Gold Commissioner, and become absolutely void, and the ground included in such lease shall thereupon be open for location by any free miner.
- 123. Leases shall be granted for placer mining only, and shall not be assigned or sub-let without the written consent of the Gold Commissioner.
- under lease for hydraulic working, the lessee of such lands shall be entitled to a grant from the Gold Commissioner of such quantity of unappropriated water, from any stream or lake, as may, in the opinion of the Gold Commissioner, be necessary to work the said bench land efficiently, and shall have the right of way through any mining ground for the purpose of constructing ditches and flumes to convey such water to the bench lands so held for hydraulic working, which grant shall be for the same term for which the bench land is leased. Whenever such bench lands shall have been efficiently worked as required by the conditions of the lease, to the satisfaction of the Gold Commissioner, and if at the expiration of the lease a portion of said lands remain still to be worked, the lesses shall be entitled to an extension of the lease and grant, upon the same conditions as the original lease and grant, for such reasonable time as will enable him to work out such portion of said lands as still remain unworked, and the Gold Commissioner may grant such extension by memorandum endorsed on the lease: Provided that whenever the bench lands so held under lease

have been forfeited, abandoned, or worked out, or the occasion for the use of the water upon such bench lands shall have permanently ceased, the grant of such water shall terminate. But in any case where the ditch or flume constructed for conveying such water shall have a carrying capacity of not less than five hundred inches, and shall have cost not less than five thousand dollars, such ditch or flume shall remain the property of the owner thereof.

125. Every grant, and every extension of a grant, of a water right for bench lands leased for hydraulic working shall be recorded in the "Record of Water Grants," but it shall not be necessary to re-record such grants or extension annually.

126. It shall be lawful for the Gold Commissioner, with the sanction of the Lieutenant-Governor in Council, to grant a lease, for any term not exceeding twenty years, of the bed of any river below low water mark for dredging purposes, for a distance not exceeding ten miles, upon such terms as he shall think fit: Provided always, that every such lease shall reserve the right to every free miner to run his tailings into such river at any point thereon, and whether such free miner shall locate before or after the date of such lease.

### Part VIII.

Mining Recorders-Appointment, Duties, Powers.

127. The Lieutenant-Governor in Council may appoint any person to be a Mining Recorder in and for any part of the Province.

the provisions of this Act as to free miner's certificates and records of mining property cannot be justly applied or enforced, by reason of there being no Gold Commissioner or Mining Recorder in the locality, it shall be lawful for the miners of such locality to hold meetings at such times and places as may be agreed upon, and at such meetings, by a two-thirds vote, to appoint one of their number to issue free miners' certificates and to enter records of mining property; and such certificates and records shall be valid, notwithstanding any informality therein: Provided that all records so made, and all fees for the same in accordance with the Schedule to this Act, and a list of all free miners' certificates issued, and the date and term thereof, and the fees for the same, be forwarded to the nearest Gold Commissioner or Mining Recorder as soon thereafter as practicable.

129. Every Mining Recorder shall issue free miner's certificates and "substituted certificates" to all persons and companies entitled thereto.

130. Such free miner's certificates shall be taken from a printed book of forms, with duplicate counterfoils, one of which counterfoils shall be filed in the office of the Mining Recorder.

131. Every Mining Recorder shall keep the following books, to be used for placer mining entries:—

- (a.) A book to be known as the "Record Book":
- (b.) A book to be known as the "Record of Abandonments":
- (c.) A book to be known as the "Record of Affidavits":

- (d.) A book to be known as the "Record of Conveyances":
- (e.) A book to be known as the "Record of Water Grants."
- 132. Upon the application of or on behalf of any free miner, and upon receipt of all the particulars required by section 23 of this Act, the Mining Recorder shall record any placer claim, by entering all the particulars required by said section in the Record Book, which entry shall be, as near as convenient, in the Form B in the Schedule to this Act. Upon the application of or on behalf of any free miner, and upon receipt of all the particulars required by section 28 of this Act, the Mining Recorder shall re-record any placer claim, by entering all the particulars required by said section in the Record Book, which entry shall be, as near as convenient, in the Form C in the Schedule to this Act. The Mining Recorder shall not make any such record until he has received all the particulars required by section 23, and any record made in violation of this section shall be absolutely void.
- 133. The Mining Recorder shall record every lay-over, leave of absence, license, permit, and other privilege granted and forfeiture declared by the Gold Commissioner, in the Record Book.
- 134. The Mining Recorder shall record all water grants and extensions thereof in the Record of Water Grants.
- 135. Upon the receipt of a notice of abandonment, the Mining Recorder shall record the same in the Record of Abandonments, and file such notice, and write across the record of the claim affected by such notice, in the Record Book, the word "Abandoned," and the date of the receipt by him of the notice. If only an interest in a placer claim is abandoned, and not the entire claim, the memorandum in the record shall show which interest is abandoned.
- 136. The Mining Recorder shall record, by copying out verbatim, all affidavits and declaratory statements brought to him in connection with his office, in the Record of Affidavits.
- 137. The Mining Recorder shall record, by copying out verbatim, in the Record of Conveyances, all conveyances, mortgages, bills of sale, contracts for sale, and other documents of title, including powers of attorney, or other authorities, to execute all or any of the above description of documents when brought to him for that purpose.
- 138. The Mining Recorder shall record all other documents relating to mining property which may be brought to him for record, and shall file all such documents which may be brought to him to be filed.
- 139. Every entry made in any of the Mining Recorder's books shall show the date on which such entry was made.
- 140. All books of record shall, during office hours, be open to public inspection free of charge, and documents filed shall be open to public inspection upon payment of the fee set out in the Schedule to this Act.
- 141. Every copy of, or extract from, any entry in any of the said books, or of any document filed in the Mining Recorder's office, certified to be a true copy or ex-

tract by the Mining Recorder, shall be received in any Court as evidence of the matters therein contained.

- 142. Before issuing any free miner's certificate, or substituted certificate, or making any entry in any book of record, or filing any document, or making any copy or extract therefrom, the Mining Recorder shall collect the fees payable in respect thereof, as set out in the Schedule to this Act.
- 143. The Mining Recorder shall receive all applications and other documents addressed to or intended for the Gold Commissioner, and forward the same to the Gold Commissioner.
- 144. The Mining Recorder shall receive all deposits of money directed to be made by this Act, and apply the same as directed by this Act.
- 145. The Mining Recorder shall collect all rents collectable under the conditions of any lease or other documents granted under the provisions of this Act.
- 146. The Mining Recorder shall forward to the Provincial Treasury all fees, rents, fines, penalties, and other moneys collected or obtained by him in accordance with the provisions of this Act.
- 147. It shall be lawful for the Lieutenant-Governor in Council to divide and subdivide any district into mining divisions, and to establish in each or either mining division a Mining Recorder's office.
- 148. Upon the establishment of a mining division, and the opening of a Mining Recorder's office therein, under the authority of the last preceding section—
  - (a.) Such office, and none other, shall be the proper office for recording all placer claims, records, certificates, documents, or other instruments affecting claims, placer mines held as real estate, or placer mining property situate within such mining division, and whenever by this Act, or any Act amending the same, any thing is required to be done at or in the office of the Gold Commissioner or Mining Recorder of the District, it shall, if the same affects or concerns any claim, placer mine held as real estate, or placer mining property situate within a mining division, be done at or in the office of the Mining Recorder of the mining division wherein such claim or mine, or other mining property, is situate:
  - (b.) Upon the district or division of any Mining Recorder being divided or subdivided into mining divisions, it shall be the duty of such Mining Recorder to make, or cause to be made, a transcript of all the entries in all the books mentioned in section 131 of this Act, affecting claims, placer mines held as real estate, or placer mining property, situate in each newly created mining division, and to forward the same to the Mining Recorder of such mining division, and such transcript shall be kept in such office as part of the records of such office, and all transcripts of such records, certificates, documents, or other instruments, shall primâ facie be deemed to be true copies of the several records, certificates, documents, or other instruments of which

they purport to be transcripts; and such transcripts or copies thereof, when certified by the Mining Recorder of the mining division in whose office they are kept, shall be admissible in evidence in all Courts of Judicature in the Province.

149. When there shall be no Mining Recorder for a district or division, the duties of the Mining Recorder shall devolve upon the Gold Commissioner, and it shall at all times be lawful for the Gold Commissioner to perform the duties of the Mining Recorder, and the Gold Commissioner shall have all the powers of a Mining Recorder.

150. The Mining Recorder's office shall be open upon all days, excepting public holidays, from 10 a.m. to 4 p.m., and such times shall be deemed the office hours of such office.

### Part IX.

## Gold Commissioner's Powers.

- 151. It shall be lawful for the Gold Commissioner to perform the following acts in accordance with the provisions of this Act:
  - (a.) He may lay over any or all claims, and may grant to any holder of a claim leave of absence for such period and reasons as he may think proper:
  - (b.) He may prescribe the number of miners who shall be required to work in prospecting a set of claims until gold in paying quantities is found:
  - (c.) For the more convenient working of back claims on benches or slopes, the Gold Commissioner may permit the owners thereof to drive a tunnel through the claims fronting on any creek, ravine or water-course, upon such terms as shall seem expedient: Provided, that in tunnelling under hills, on the frontage of which angles occur, or which may be of an oblong or elliptical form, no party shall be allowed to tunnel from any of the said angles, nor from either end of such hills, so as to interfere with parties tunnelling from the main frontage:
  - (d.) He may mark out a space of ground for deposits of leavings and deads from any tunnel, claim or mining ground, upon such terms as he may think just:
  - (e.) He may extend the limits of a claim in "bench diggings" beyond the limits of the bench, but not to exceed 100 feet square:
  - (f.) He may, in cases of disputed boundaries or measurements, employ a surveyor to mark and define the same, and cause the reasonable expense thereof to be paid by either or both of the parties interested therein:
  - (g.) He may permit or order mining posts to be moved:
  - (h.) He may summarily order any mining works to be so carried on as not to interfere with or endanger the safety of the public, any public work or highway, or any mining property, mineral claim, placer claim, bed-rock drain, or bed-rock flume; and any abandoned works may by his order be either filled up or guarded to his satisfaction, at the cost of the party who may have constructed the same, or, in his absence, upon such terms as he shall think fit:

- (i.) He may, upon application made to him, allow a free miner such right of entry upon any adjacent claim as may be necessary for the working of his claim, and upon such terms as may to him seem reasonable:
- (j.) He may grant licenses and rights of way for the purpose of constructing drains or tunnels, and may exercise such powers as are specified in Part III. of this Act.
- (k.) He may grant water rights, and renew the same, and declare the same forfeited, and grant all such privileges, and exercise such powers as are specified in Part IV. of this Act.
- (1.) He may grant rights of way for the purpose of constructing a bed-rock flume, and may extend the grant at its expiration, in accordance with Part VI. of this Act:
- (m.) He may grant leases of placer mining ground, and of unappropriated water to work the same, and may grant renewals of such leases, and grant such privileges and exercise all such powers as are specified in Part VII. of this Act.
- 152. Notwithstanding anything contained in the "Gold Mining Amendment Act, 1873," or in any Crown grant issued under the said Act, or under this or any other Act, it shall be lawful for the Gold Commissioner, in his discretion, and with or without any terms or conditions, to allow to the owners of placer claims all such rights or privileges in and over mineral or other claims held as real estate as may be allowed in and over claims not so held; and owners of claims held as real estate shall be entitled to the same rights and privileges as owners of claims not so held.
- 153. The Gold Commissioner shall have power to do all things necessary or expedient for the carrying out of the provisions of this Act.

#### Administration.

- 154. The Gold Commissioner shall take possession of the mining property of any deceased free miner, and may cause such mining property to be duly worked, or dispense therewith at his option.
- 155. The Gold Commissioner, or any person authorized by him, shall take charge of all the property of any deceased free miner until the issue of letters of administration or probate of the will, if any: Provided, however, that where any free miner shall die intestate, and the value of the personal estate of such deceased free miner is less than three hundred dollars, it shall not be necessary for the Gold Commissioner to obtain from any Court letters of administration, but in such case the Gold Commissioner may administer and wind up the personal estate of the deceased, and do all things necessary and proper therefor, and act in all respects as if letters of administration to the personal estate of such deceased free miner had been granted to such Gold Commissioner, and the Gold Commissioner shall produce and pass his accounts, in each estate of which he shall undertake the administration, before a Judge of the County Court of the district.

## Part X.

# COUNTY COURTS.

Jurisdiction, Procedure, Forms, and Costs.

156. In addition to the jurisdiction and powers given to County Courts by the "County Courts Jurisdiction Act," and other Acts, every County Court shall have and exercise, within the limits of its district, all the jurisdiction and powers of a Court of Law and Equity —

- (1.) In all personal actions, where the debt or damages claimed arise directly out of the business of mining (other than coal mining), or from the exercise of or interference with any right, power, or privilege given, or claimed to be given, by this Act or any other Act relating to mining (other than coal mining):
- (2.) In all actions between employers and employés, where the employment is directly connected with the business of mining (other than coal mining):
- (3.) In all actions for supplies to persons engaged in mining, where such supplies were bought, contracted for, or supplied, or were alleged to have been bought, contracted for, or supplied, for mining purposes, or for consumption by persons engaged in mining or prospecting:
- (4.) In all actions of trespass on or in respect of mineral claims or other mining property, or upon or in respect of lands entered or trespassed on, or claimed to have been entered or trespassed on, in searching for, mining, or working minerals (other than coal), or for any other purpose directly connected with the business of mining (other than coal mining), or in the exercise of any power or privilege given, or claimed to be given, by this Act, or any other Act relating to mining (other than coal mining):
- (5.) In all actions of ejectment for mineral claims or other mining property, or from lands entered, or claimed to have been entered, in searching for, mining, or working minerals (other than coal), or for any purpose directly connected with the business of mining, or entered, or claimed to have been entered, under some power, right or authority given or obtained under the provisions of this Act, or any other Act relating to mining (other than coal mining):
- (6.) In all suits for foreclosure or redemption, or for enforcing any charge or lien, where the mortgage, charge or lien shall be on mineral claims, mines, or other mining property:
- (7.) In all suits for specific performance of, or for re-forming, or delivering up, or cancelling, any agreement for sale, purchase, or lease of any mineral claim, mine, or other mining property:
- (8.) In all suits for the dissolution or winding up of any mining partnership, whether registered or not, under the provisions of this Act:

- (9.) In all suits relative to water rights claimed under this Act or any other Act relating to mining (other than coal mining):
- (10.) In all proceedings for orders in the nature of injunctions, where the same are requisite for the granting of relief in any matter in which jurisdiction is given to the County Court by this Act.
- 157. The jurisdiction given to County Courts by this Act shall be known as the "mining jurisdiction" of the County Court, and the words "mining jurisdiction" shall be written or printed on all summonses, writs, and other process, and all other documents in every action or cause brought under the mining jurisdiction of the County Court.
- 158. County Courts and County Court Judges, Registrars, Sheriffs, and other officers, shall have the same duties, powers, privileges, and authorities in all actions and suits, and other proceedings brought under the mining jurisdiction of the County Court, as they now have, or at any time hereafter may have, in actions and suits and other proceedings brought under the ordinary jurisdiction of the County Court, and the provisions of all Acts for the time being in force regulating the duties and powers of County Courts and County Court Judges, Registrars, Sheriffs, and other officers, and regulating the practice and procedure in County Courts, and all Rules and Orders for the time being applicable to the ordinary jurisdiction of the County Court, shall, so far as practicable and not inconsistent with this Act, apply to the mining jurisdiction of the County Court.
- 159. Where disputes arise concerning mining property, portions whereof are situated in adjoining or different districts, the County Court of either of such districts before which the dispute is first brought shall determine it.
- 160. The hearing of any summons, plaint, or other process in any County Court shall not be deferred beyond the shortest reasonable time necessary in the interests of all parties concerned, and it shall be lawful for the Registrar to make summonses or other proceedings returnable forthwith, or at any other time.
- 161. In all mining actions or suits the Court may decide the question at issue upon the ground in dispute, and such decision shall be entered as in ordinary cases, and have the same virtue and effect as if rendered in Court.
- 162. In any mining cause or suit, either party may require that the issues of fact shall be tried by a jury, and the Judge may, before delivering judgment in any action, suit, or other proceeding, direct all or any issues of fact to be found by a jury.
- 163. In all actions, suits and other proceedings, within the mining jurisdiction of the County Court, the Judge may order that costs be taxed on the higher or lower scale allowed by the County Court Rules; or if he shall consider the case of sufficient importance, he may order that costs be taxed as in the Supreme Court, and the costs so ordered shall be the costs recoverable in such action, suit, or other proceeding.
- 164. Every County Court having jurisdiction in mining disputes shall, with reference to real estate held under the "Gold Mining Amendment Act, 1873," or under this Act, and notwithstanding any law to the contrary, have the same powers

and authorities to decide all matters or disputes arising between the owners thereof, or between the owners thereof and any third person, or between mining joint-stock companies, or between shareholders therein, or between them and the company, in the same way and as fully as it might do concerning claims not being real estate; and actions, suits, and other proceedings relating to such matters or disputes shall be brought and had in the same manner as actions, suits, or proceedings relating to mining claims not being real estate.

165. Any County Court Judge having jurisdiction in mining causes, may direct the issuing of writs of capias ad respondendum, ne exeat regno, and capias ad satisfaciendum in all cases in which by law he has jurisdiction over the subject-matter of the suit, but under and subject to such conditions as a Judge of the Supreme Court might usually require in applications of a similar nature.

166. The jurisdiction given to the County Court by this Act shall not in any manner interfere with or lessen the jurisdiction of the Supreme Court.

### Part XI.

# Penal and Miscellaneous.

167. Any person wilfully acting in contravention of this Act, or refusing to obey any lawful order of the Gold Commissioner or of any Judge presiding in a Court having jurisdiction in mining disputes, shall on conviction thereof in a summary way before any two Justices of the Peace or a Stipendiary Magistrate, or before any Judge of a Court having jurisdiction in mining disputes, be liable to a fine not exceeding two hundred and fifty dollars, or to imprisonment, with or without hard labour, for any term not exceeding three months.

168. All fines and penalties imposed or payable under this Act may be recovered by distress and sale of any mining or other personal property of the offender, and in default by imprisonment with or without hard labour for any term not exceeding three months.

169. All fees, rents, fines, penalties and other moneys collected under this Act shall be paid into the Provincial Treasury.

170. Nothing herein contained shall, save where such intention is expressly stated, be so construed as to affect prejudicially any mining rights and interests acquired prior to the passing of this Act; and all mining rights and privileges heretofore and hereunder acquired shall, without the same being expressly stated, be deemed to be taken and held subject to the rights of Her Majesty, her heirs and successors, and to the public rights of way and water.

171. Fvery free miner, on application to the Mining Recorder, shall be entitled to a printed copy of this Act.

172. Affidavits and declarations made under the provisions of this Act shall be made before some Judge or Registrar of a Court of Record, or before some Gold Commissioner, Mining Recorder, Stipendiary Magistrate, Justice of the Peace, Notary Public, or Commissioner for taking affidavits.

# Scale of Fees to be Charged.

For every free miner's certificate (for each year)	\$5	00
Every substituted certificate		00
Recording any claim (for each year)		50
Re-recording any claim (for each year)		-
Recording any "lay-over," or every other record required to be made in the		50
"Record Book" Recording every abandonment, including the memorandum to be written on	2	50
the record	2	50
For any other record made in the "Record of Abandonments"	2	50
For recording every affidavit, where the same does not exceed three folios of 100 words		
For every folio over three, 30 cents per folio.		50
The above rate shall be charged for all records made in the "Record of Affidavits."		
For all records made in the "Record of Conveyances," where the same do not exceed three folios		
For every folio over three, a further charge of 30 cents per folio.	2	50
For all copies or extracts from any record in any of the above named books, where such copy or extract shall not exceed three folios, per copy		
Where such copies or extract shall not exceed three ionos, per copy	2	50
Where such copies or extracts exceed three folios, 30 cents per folio for every folio over three.		
For filing any document	1	00
For every lease		00

THE

# MINERAL RESOURCES

AND

# MINING INDUSTRIES

OF THE

DOMINION OF CANADA.

# CONTENTS.

- 1. The Early History and Progress of Coal Mining in Nova Scotia.
- 2. Gold Mining as an Industry in Nova Scotia.
- 3. Iron, Gypsum, and Other Mineral Industries of Nova Scotia.
- 4. Mineral Revenue of the Province of Nova Scotia.
- 5. The Mineral Resources of New Brunswick.
- 6. The Gold Fields of Quebec.
- 7. The Canadian Phosphate Industry.
- 8. The Asbestos Industry of the Province of Quebec.
- 9. The History of Mining in Ontario.
- 10. The Silver Industries of Algoma, (Ontario).
- 11. The Coal Fields of Vancouver Island, (British Columbia).
- 12. Gold Mining in British Columbia.

# THE EARLY HISTORY AND PROGRESS OF COAL MINING IN NOVA SCOTIA.

T is always interesting to note the rise and progress of any industry the development of which is attended with an extension of commerce and a large employment of labor. The profitable investment of capital, the centralization of a large part of the population, and the consequent extension of the means of supply of its requirement, are such important elements in the growth of any country, that a record of the stages by which any branch of industry has advanced must be of general interest.

It is proposed to present in this article a sketch of the progress of one of the most important industries in Nova Scotia, viz: Coal Mining.

The period to be examined will cover a quarter of a century, but as this term is apt to give the impression of longevity, it will, perhaps, be better to call the retrospect one of twenty-five years' limitation. This length of time should surely be sufficient to place on a firm foundation an industry that possesses ordinary vitality. Let us see how the coal trade of Nova Scotia will bear this test. The initial point, however, in this inquiry may be placed a little further back, in order that the position of the coal mining operations, prior to the period embraced in the inquiry, may afford a more striking contrast with their present development.

Judge Haliburton,—Sam Slick—in his History of Nova Scotia, published in 1829, says: "A colliery has recently been opened in the Pictou district by Messrs. Rundell, Bridge & Co., of London, called the Albion colliery;" and the late Mr. Brown, of the Sydney mines, in his excellent work on the Coal Fields and Coal Trade of Cape Breton, states that coal was worked on the north side of Spanish River, the locality of the present Sydney mines, by the Government of Cape Breton in 1784.

These seem to be the earliest dates of any moment in connection with any regular mining operations. The conduction of these appears to have been steadily pursued in the case of the Albion mines, by Messrs. Rundell & Bridge, or rather by the General Mining Association, organized by them in 1825; and a like result followed the possession of the Sydney mines by the same company in 1827.

Coal mining remained in this, as it may be termed, limited form, until 1858, when an agitation begun in 1845 against what was considered a monopoly of the mineral rights by the General Mining Association, resulted in an agreement between the Nova Scotia Government and the G. M. A., and, with certain reservations to the latter, the various coal fields in the Province of Nova Scotia and Cape Breton were free for exploration by other parties. Then was aroused the spirit of private enterprise; the explorer, in most cases a practical miner, shouldered his pick and began a search on the range at the outcrops of the seams of coal, or in localities which might be reasonably conjectured to contain the mineral sought for.

A rapid development of extended coal-bearing area ensued, and an evidence of this progress is afforded in the report of the Chief Commissioner of Mines for the year 1864. According to that report, coal mining operations were being carried on at the "Albion" and "Fraser" mines in Pictou County, at four localities in Cumberland County, and at 16 mines in Cape Breton.

The production, however, was then of very limited extent in the aggregate. The Sydney, Lingan and Albion mines, the oldest mining establishments in the Province, contributing 314,355 tons of a total production of 429,351 tons in the nine months ending September the 30th, 1864—the then termination of the fiscal year. This is due to the fact of some of the mines being but partially opened, the operations in many cases consisting chiefly of the preliminary arrangements incidental to the laying out of the working places.

It is indicative, however, of the alacrity with which the search for coal was pursued after the limits of the areas selected by the General Mining Association were defined; and in this connection it may not be out of place to suggest the question whether, as regards the expenditure of capital in starting new mines, the result has been of advantage or prejudicial to the interests of the Province. But apart from this question, there can be no doubt that the stimulus to exploration, under the circumstances referred to, has been of very great service in proving the extension of the various coal fields of the Province, and the existence of seams which, if inferred by geological deduction, were either ignored as unimportant, or, they had no place in the conceived ideas of the contents of the coal fields.

The freedom of search for coal in the unappropriated carboniferous regions was not allowed to remain in abeyance. The practical miner, as well as the speculative investor, was speedily at work; and it is of interest in this respect to note the indications of this flow of enterprise as shown by the records of the Department of Mines.

The report of the Chief Commissioner of Mines in 1863 is confined entirely to the more attractive metal—gold—and it was only in the following year that a statement is given which enables a comparison to be made in relation to the interest in exploration above referred to. The amount received by the Department during the nine months ending September 30, 1864, for licenses to search for minerals "other than gold," was \$2,420, and for licenses to work \$300, making a total of \$2,720.

It may here be explained that the legislative enactment with respect to mineral explorations was that a license to search for minerals other than gold could be obtained on payment of twenty dollars: this gave a right to search over five square miles, and was in force for the year. The holder of the license was entitled to a license to work one square mile in the applied for it and defined its bounds; but he was not restricted to the one square mile, but could cover the entire ground by consecutive rights on payment of the specified fees. The license to work was of two years' duration, and under certain regulations the areas could then be held under lease.

While on this part of the subject it may be stated that the same arrangement as regards the respective rights of search and to work and obtain a lease is in force at present, with the additional privilege that the holder of a license to work may have the time extended to three years on payment of one half of the amount originally paid for such license.

In this connection it is interesting to note the indications of the spirit of research and the variableness that prevailed in subsequent years. As stated above, the amount paid for licenses to search for and work minerals "other than gold" in the year 1864, was \$2,720. The following statement shows the amount received by the Department of Mines for licenses from 1865 to 1886 inclusive: -

					Licenses to search.	Licenses to work.
Twelve	months	ending	September	30, 1865	10,400	\$1,650
**	11.	11		30, 1866	7,520	3,450
"	11	11	11	30, 1867	2,980	2,450
Three	**		December	31, 1867	760	300
Twelve	**	11	**	31, 1868	2,880	950
11	**	11	11	31, 1869	3,160	1,200
11	11	.01	11	31, 1870	2,680	650
11	11	11	11	31, 1871	2,647	852
	11	11	11	31, 1872	6,179	2,626
11	11	***	11	31, 1873	6,840	2,850
***	10	11	11	31, 1874	4,880	2,825
"	11	11	11	31, 1875	3,480	2,025
!!	11	10	11	31, 1876	3,280	1,250
11	11	11	11	31, 1877	1,800	775
	11	0	11	31, 1878	1,420	625
11	11	11	11	31, 1879	1,240	325
- 11	11	11	n	31, 1880	3,360	550
11	11	11	**	31, 1881	4,560	800
11	.01	11	11	31, 1882	5,180	1,925
11	***	11	11	31, 1883	3,180	1,150
11	11	**		31, 1884	1,940	1,050
11	11	11		31, 1885	1,820	750
"	11	er .		31, 1886	2,980	500

These figures exhibit a fairly steady continuance of the energy with which explorations were pursued. Of course the licenses include other minerals than coal, but those for coal constitute very much the larger proportion of the different quests. It will be observed that the largest payments were in the years 1865-6. The discovery of new seams and their partial opening in the different localities, stirred up the desire for the discovery of others, and explorations were actively carried on in these years. In the following years, up to the end of 1871, the stimulus seems to have abated, but in 1872-3—years in which the coal trade generally experienced an extraordinary period of prosperity-a rush is again evident in the ranks of the explorers, and the licenses approach in the amount of payments to those in the year 1866. Let us now see what was the result of these explorations in the different coal fields.

Beginning with the Pictou coal field-In 1864 the Albion mines was the only mining establishment in that County, and some idea of the extent of the operations may be gathered from the statement that in the year 1863 the shipments were 198,313 tons. In the following year, 1865, other five mining localities are named in the Commissioner's report, at which coal was being mined. The position of these openings in

relation to the Albion mines area is indicative of the shrewdness with which the explorations were made. In an east and west direction—the range of the outcrop of the seams from these respective boundaries of the Albion mines area, as well as in the direction of the outcrop to the south thereof—seams of coal were traced and opened on, and the expansion of the coal field was thus developed to an extent which might have been surmised, but had not received the definiteness thus given to it.

A like result attended the search for coal in Cape Breton. In that coal field the outcrops of the seams are in many cases in the cliffs bordering the sea shore, and they were, to a certain extent, a guide of the probable shape of their deposition: yet here, as in other localities, it would seem that the expansion of the coal bearing strata has been on a much larger scale than the geological knowledge of the period we are dealing with appears to have suggested.

In Cumberland County the operations were confined to the Joggins shore on an area held by the General Mining Association, and, as at the Albion and Sydney mines, the locality was one of the earliest worked in the Province, though on a small scale, the sales of coal in 1851 being only 2,400 chaldrons, or 3,600 tons. In 1864 the sales were 6,053 tons, and in 1866, 8,478 tons.

We may now consider what the position of the coal mines was, in a general point of view, at the commencement of the period under review.

The report of the Commissioner of Mines for the year 1865 shows that there were in that year six mines, or openings on seams of coal, in Cumberland County, six in Pictou County, and eighteen in Cape Breton.

The output at some of these openings was on a very small scale; they were in many cases but the exploratory operations, and were not then fitted with the necessary means of production.

The fiscal year at that time terminated on September 30th of each year; but, as the statement gives a year's production, it will not affect the comparison with subsequent years.

In the year ending September 30, 1865, then, these thirty mines, so-called, gave a production of 712,574 tons of coal. Taking a decennial period for comparison, there were in the year 1875 the same number of mines in operation in each county as in 1865, but the production was only increased 68,591 tons. In the year 1885, twenty-seven places of production are named; nine in Cumberland, five in Pictou, and thirteen in Cape Breton, and the total output was 1,352,203 tons; an increase of 571,038 tons, or 73% on the production of 1875. In the next five years the increase at the end of that period, viz., December, 1890, is 631,798 tons, the total production being 1,984,000 tons, and for the year 1891, a production of 2,044,784 tons, while the number of mines in Coumberland County is reduced to three, in Pictou to four, and in Cape Breton to ten.

The fluctuation in the number of the mines is due to various causes. In some cases a misapplication of capital in the equipment of the mines under adverse circumstances, or position of the openings; in others the too rapid development of the different seams of coal as regards the requirement of the coal trade; a lack of railway accommodation and convenient and safe shipping places; these led to the abandonment entirely of some of the operations and to a suspension of some others.

It may now be interesting to note the progress and the direction of the expansion of the coal trade over the period under review. A like decennial comparison as in the case of the production will perhaps be sufficient for this purpose.

The classification of the sales of coal is not given in the early reports of the Chief Commissioner of Mines with the same detail as at present, and the comparison for the ten years, 1865-1875, cannot therefore be given with the same minuteness with respect to the localities as in the subsequent periods.

In the year ending September, 30, 1865, the sales are summarized under the heads of "Home Consumption," "Neighbouring Colonies," and "Other Countries," and they are in this rotation as follows: "Home Consumption," 59,536 tons; exported to "Neighbouring Colonies," 52,561 tons; and exported to "Other Countries," 338,756 tons. Generalizing in the same way, the respective sales in 1875 stand, as in the above order, 212,630, 381,711, and 112,454 tons. In the year 1885 the sales are 444,652, 769,643, and 40,215 tons; the comparison standing thus:

	Home Consumption.	Neighbouring Colonies.	Other Countries,
	Tons.	Tons.	Tons
1865		52,561 381,711	338,756
1885		769,643	40,215

These are remarkable figures, and are worthy of comment on their indication of the expansion of the trade. In 1865 the general position was this: Both the local or home consumption and the sales to neighbouring colonies were but of small extenta little over 112,000 tons. The sales to other countries may be said to have consisted almost entirely of those to the United States-the reciprocity treaty being then in force. The entire trade may be said to have been done by shipping. The Intercolonial railway, or as it was then termed, the Nova Scotia railway, had its inland terminus at Truro; and had thus no connection with any mining locality. The provinces were not then federated, and Quebec and Montreal drew their principal supply of coal from the United States.

In 1875 all this was changed. The abrogation of the reciprocity treaty by the United States Government, and the imposition of a prohibitory duty of \$1.25 per ton, seriously affected the coal trade with that country. The construction of the Intercolonial railway opened a connection with the growing towns on its route and developed an increasing demand for coal as well as for its own requirements; and a trade by water with the Province of Quebec sprung up and has steadily grown.

It is interesting in this connection to note the direction of the radii of increase, but, for the reason already given, the examination can only be made in the second term of the period, viz; from 1875 to 1885. Their relationship stands thus:-

Sales to	1875.	1885.	1890	and in 1891
SALES TO	Tons.	Tons.	Tons.	Tons.
Nova Scotia	212,630	444,652	601,946	639,737
Quebec	189,754	493,917	751,931	775,286
New Brunswick	85,968	48,634	224,786	229,315
Newfoundland	62,348	74,322	96,133	108,617
Prince Edward Island	43,641	52,770	55,843	67,473
United States	89,746	34,483	50,754	25,431
Other countries	22,708	5,732	4,718	


What is to be gathered from these highly interesting figures? The very gratifying fact that the home or local trade, generally the best, has grown largely and is still healthily progressing, as the figures for 1890 and 1891 satisfactorily show. The expression "a gratifying fact" may be fairly used in consideration of the circumstances whence it has its origination. In the first place it augurs well for the future of coal mining in Nova Scotia that the use of coal is displacing the use of wood for fuel; and that railway communication is being extended throughout the province in various localities and affording the means of access to comparatively secluded towns and villages. Then, this expansion of the sources of demand necessitates an increased output or production of coal, one of, and, indeed, the chief elements affecting the cost of production. A good home trade enables the surplus production to be more advantageously placed in other markets. Having thus briefly sketched the progress of the coal trade of Nova Scotia, as regards the production and sales, a few remarks may not be out of place on the adoption that has become necessary of the improved means of output whereby this extension of the demand has had to be met.

The crude application, for such indeed it may be termed, of machinery in the early stages of Nova Scotia coal mining—not excepting even that of the General Mining Association, for their appliances were somewhat old fashioned—could not, under the changing circumstances of the trade in the direction above described, long remain unaltered. The adoption of more powerful hoisting engines, a better equipment of the means of preparing the coal for market and the substitution of steam power in the place of horses in the underground haulage, the drainage and ventilation of the mines—all forced themselves on the managerial consideration and have educed a position in these respects that may be favorably compared with the higher stage of mining appliances in older coal producing localities.

A brief description of the appliances at the Albion and Sydney mines of the General Mining Association will best illustrate the condition in this respect prior to the period under review, and the present means of dealing with the requirements of the trade. It is unnecessary to describe those of both because they were, as they still are, alike in most respects.

The hoisting engines were of the class more generally used for driving machinery; beam, fly-wheel, etc, being the characteristic feature, or with overhead drum or rope roll of Crowther's engine, a form of application which possesses considerable merit inasmuch as the lead of the rope is in a higher position and lessens the bend thereof. The drainage or pumping was effected by lifting pumps worked by the same engine by

lever or V bob application; and the ventilation was accomplished by the aid of a furnace underground.



On the surface the screens were short and adapted rather to enable any impurity in the coal to be picked out than to abstract the smaller portion of the coal. The

OLD HACKWORTH LOCOMOTIVE AT ALBION COLLIERY.

steam was raised in the old-fashioned egg-ended boilers with flash flues, and a considerable number were required with a corresponding large consumption of coal; and the transference of the loaded waggons, into which the coal was put at the screens, was effected by the use of locomotives of what may now be not unfairly termed an antique type. The subjoined illustration is from a photo of one of these engines, and it is especially interesting, not only on account of its peculiar construction, but also from the fact of its builder, Timothy Hackworth, having been one of the competitors in the celebrated trial of locomotive power on the Manchester and Liverpool Railway in 1829, on which occasion his engine—the Sans Pareil—was admitted to possess features of construction of considerable merit.

The locomotive was built by Mr. Hackworth in 1838, and has been in use at the Albion mines up to so late a period as the year 1885.

In addition to the interest in this locomotive arising from the preceding statement, is the fact of its being the oldest, but one, in America. It was exhibited at the Chicago exhibition and was then awarded this position as regards seniority. One of its peculiarities deserves special mention. The wheels are of cast iron and composed of two parts, a centre or axle piece and an outer portion to which the tyre is attached; the connection between the two pieces of the wheel being 1 ade and held tight by wooden pins, driven into the circular holes formed by the junction of the inner and outer pieces.

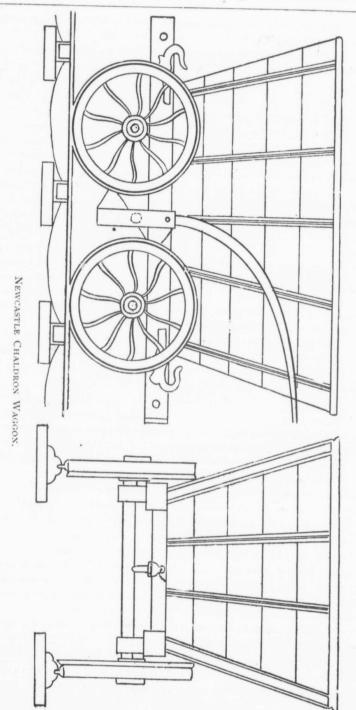
Another old fashioned adoption in use at these mines, is the vehicle of transportation of the coal from the mine to the shipping wharf; this is the Newcastle chaldron waggon, a sketch of which is given.

Its capacity was ordinarily reckoned 53 cwt., but by the addition of a narrow board on the top of the sides and ends, it will hold three tons. The shape is assumed to give freedom of discharge, but the mechanical structure cannot be considered of the best form. It, however, as well as the fish-bellied rail of cast iron, the stone blocks on which the metal chairs were placed, and the wooden keys to hold the rail in place, all have had their day; and as in the case of the hoisting, pumping and traction engines, a new type has displaced them, and, as regards the mines to which the preceding description refers, an application of the modern and very superior form of engine power for each of these purposes has been adopted.

One of the usual results of the extension of the workings in the mine has had development in these localities in which a large output of coal has become necessary: that is, the application of steam power for underground haulage. The writer is not aware of any special peculiarity in Nova Scotia mines in this respect, but it is an evidence of the growth of mining appliances and of the importance of mining officials of all grades watching keenly the scientific adaptations of older mining localities. The keen competition in the trade demands a managerial watchfulness of every appliance of whatever object it may be in connection with mining.

Having thus sketched the productive progress let us now note that which is of especial importance in connection with the mining operations.

A comparatively small space of workings and a freedom from the coal miner's bete noir, explosive gas, is apt, in the first operations, to induce an indifference with respect to the provision of a ventilation or a supply of fresh air necessary for the



miners' health irrespective of that required when gas is exuded in a quantity sufficient to render the working place unsafe.

A consideration of the circumstances in which many of the mines, opened on the outcrop of the seams, were situated in the first openings, is to some extent an excuse for this indifference. The absence of gas of any importance-in some cases the entire freedom from it-and the natural tendency of the air to pass into the workings where the temperature was higher than that outside, together with, in some cases, the means of exit in a favorable position, seemed to beget the idea that little more was required than to allow the air to take its own course through the mine and leave when it liked. An illustration of this idea may be mentioned, which was by no means a single instance of this belief in natural ventilation, so called. The writer on one occasion put some questions to the person who superintended the underground operations relative to the ventilation, and sought to ascertain whether any idea existed with respect to an organized arrangement of the conduction of the air through the working places. After passing through these, and when scarcely a movement of the air was perceptible, the question was put: "Which way does it go now?" "Oh, it goes out!" was the reply. "Where?" was asked, "let us follow it." This was done so far as the assumed route was followed, but not the slightest bend of the flame of the light carried could be observed. "Why there is none here; what has become of it?" was asked. "No, it has gone out," was the inferred reply from the confused statement of opinion on this all-important point.

It will not be a matter of surprise, in view of the preceding, that in many cases the opening of a coal mine was undertaken by persons who had little knowledge of mining beyond the cutting of the coal and such general ideas as an observing and reflective disposition might suggest with respect to the means of ventilation.

As the operations extended and the workings began to approach a gas-yielding position, the adoption of artificial means of ventilation became necessary, and the liability to trouble from its neglect became evident. The position of the Inspector of Mines at the period now referred to was not that of the official of the present day. He was not armed with any power to compel the adoption of what he might consider necessary in order to a safe carrying on of the operations; nor indeed could it be considered an absolute necessity in the early stages of the opening of the mines. Under the circumstances, with respect to freedom from gas and the very limited extent of the operations, it was not considered necessary to impose what might be thought to be a restrictive measure at that time; the Inspector suggested and recommended improvements, and in most cases they were received in a satisfactory manner. The time came, however, when an enforced system was necessary, and it is to the credit of Mr. H. S. Poole, the then inspector, that he was instrumental in inducing the Government to pass a Mines Regulation Act, the terms of which are based on those of the English Act for a like purpose.

The system of mining which has been generally adopted is that known as the bord and pillar. Take as an illustration the starting point of the commencement of a slope driven from the crop. It is driven in the direction of the full dip of the seam far enough to allow a goodly strip of solid coal between the levels—to be driven on level course from the slope—and the crop. At regular distances in the level, places are

worked to the rise out of which bords are turned and driven, in the level direction, at such distances apart from each other as circumstances may render it expedient to adopt. Communication is made between the bords for ventilation and other purposes, and thus detached blocks of coal are formed which are termed pillars—their object in the first working, as it is called, being indicated by the name.

They are after a time removed and the roof or superincumbent strata falls into the excavated space and forms the goaf. Of course this description applies to seams whose deposition is comparatively flat, as well as to those at various angles of dip. Sundry attempts at long-wall working have been made, and it is not improbable that this system will come into greater use than has hitherto prevailed. There are so many circumstances that have to be taken into account before it can be benefically adopted, that those who have had practical experience of the system are best able to decide on the fitness of its application.

A brief sketch has now been given of the progress and development of Nova Scotia mines, in both a commercial and mining point of view. A few particulars in connection with the general operations are added which may be of interest. The statements given in the Annual Reports of the Department of Mines furnish the data on which the following comparisons are made.

With respect to the number of persons employed, the classification of underground and above ground is taken in its general sense, without regard to this division of labor.

In the year ending September 30, 1865, the persons employed at all the mines numbered 3,043; in the year ending December 31, 1890, the number was 5,324,

The average quantity of coal used on the mines by engines and workmen is, in Cumberland County, 7% of the quantity raised, equal to 160 lbs. per ton of coal raised, and of this quantity 76% was used by engines and 24% by workmen. In Pictou County the figures are over 9% or 224 lbs. per ton of coal raised, of which engines used 78% and workmen 22%; and in Cape Breton the average is a little over 9% being 215 lbs. per ton of coal raised, of which engines used 64% and workmen 36%. The average number of tons of coal cut per day by the cutters is, in Cumberland County, 2.6 tons; in Pictou, 3.3 tons; and in Cape Breton, 3-9 tons.

Having taken this brief retrospect of the coal trade of Nova Scotia, embracing the mode of conducting the operations, and the extension of the trade in a general point of view, it may not be out of place to glance prospectively at its future. Not possessing the dangerous gift of prophecy, the writer is sensible he is approaching a delicate part of the subject, and holding in respect as he does the old saying that "discretion is the better part of valor," he will not venture further than to express a firm belief in the future as regards the mineral wealth of this wonderfully enriched province in this respect.

The schemes of speculators may subserve their immediate interest, although lacking the essentials of success; but even they tend to develop resources which might otherwise remain dormant.

It may be more within his ken to strongly urge the adoption of assured improvements in mining machinery and economical and safe appliances; the extension of the scientific knowledge that must be the foundation of that grade aimed at by those workmen who possess the praiseworthy ambition to fill a higher position and to contribute by the application of practical skill, conjointly with that knowledge, to the healthy and wealthy advancement of one of "the most important branches of industry.

# GOLD MINING AS AN INDUSTRY IN NOVA SCOTIA.

THE first discovery of gold in Nova Scotia was made at Tangier in 1860; but as an industry gold mining may be said to date from 1862. When most of the older districts were procuimed by the Government, a "Chief Gold Commissioner" was appointed, and laws were framed governing the acquisition and working of gold-bearing lands.

During that year several quartz-crushing mills (some thirty in number) were built, of types varying from the arras ra, and its offspring, the Chilian mill, to the stamp batteries of that date. No royalties, however, were collected by the Government until the year following.

From the year 1862 dates also the wild excitement consequent upon the inception of mining work in many and distant sections of the Province; an excitement which was in part due to the richness of the gold streaks which were found cropping to the surface; in part due to the schemes of both English and American speculators, and also in part due to the greatly exaggerated idea of the value of the fields thus liscovered.

This excitement culminated in 1867 and 1868, when the inevitable leaner or poorer portions of the lodes began to predominate, and when shareholders began to realize that their extravagant expectations of dividends were doomed to disappointment.

The reaction was natural and inevitable when the mines were managed by men not trained to mining, and entirely unfamiliar with the business. Large losses occurred in milling, and the peculations of the workmen at that time were not inconsiderable. Thus, when these lower grade spots were encountered profits temporarily ceased, there being no development of the veins ahead, and consequently no body of reserves to fall back upon, and but too often no treasury fund to pay for development work. Of course, primarily the cause of all this was the incapacity and inexperience of the then managing men, but another reason contribut largely to the same effect, and that was the idea (promulgated, it is said, by a Mr. Thomas Belt) that no lode would be found to be auriferous below depths varying from 100 to 200 feet. This notion seems to have been borrowed or transplanted from Australia, where the same idea was prevalent from 1865 to 1875. The notion is so absurd as to need no refutation.

There followed a period of general depression, and amongst capitalists, a great distrust of Nova Scotia gold properties. From 1871 to 1882 the production and the number of men employed fell off greatly, in some years to the extent of more than one-half. During this period of ten years the production was maintained chiefly by the discovery of new districts and the finding of one or two rich veins in some of the older districts. Unfortunately, however, experience had not taught wisdom, and these latter discoveries were worked in the same systemless manner that the earlier mines had been, and of course with the same results. No mine being opened in a

systematic manner, so soon as its rich quartz was all extracted from the surface workings it was posted as "worked out" and was abandoned.

In 1883 and 1884, however, several attempts were made by men of experience and training in other countries to re-open and work some mines which had been idle and filled with water for ten or tifteen years. These attempts were successful, and from the year 1885 dates a new era or epoch in the gold mining industry of Nova Scotia. In that year the annual production exceeded the average annual production by 7,000 ounces, and in 1889 the production was nearly 10,000 ounces in excess of the average annual production. In 1890 the production was about 8,000 ounces in excess of the average, and the number of tons of stone crushed was the highest in the history of the industry.

In the following table is given the production of gold for each year from 1862 to 1891 inclusive, also the number of tons of stone crushed and the average yield per ton for each year:—

YEAR.	TOTAL OUNCES OF GOLD.			STONE CRUSHED.	VIELD PER TON OF 2,000 LBS.		
	Oz.	Dwt.	Grs.	Tons.	Oz.	Dwt.	Grs
1862	7,275	0	0	6,473			
1863	14,001	14	17	17,002	I	2	11
1864	20,022	18	13			16	11
1865	25,454	4	8	21,434		18	16
1800	25,204	13	2	24,423	I	0	20
1867	27,314	11	11	32,162		15	2
1868	20,541	6	10	31,386		17	9
1869	17,868	0		32,262		12	17
1870	19,866	5	19	35,147		10	4
1871	19,227	7	5	30,829		12	21
1872	13,094	17	6	30,791		12	II
1873	11,852	7	-	17,093		15	7
1874	9,140	13	19	17,708		13	9
1875	11,208	14	9	13,844		13	5
1876	12,038	13	18	14,810		15	4
1877	16,882	6	7.7	15,490		15	13
1878	12,577	ı	I	17,369		19	10
879	13,801	8	22	17,990		13	23
880	13,234	_	10	15,936		17	8
881 188	10,756	0	4	14,037		18	20
882	14,107	13	2	15,556		12	20
883	15,446	3	20	22,081		12	18
884	16,059	18	23	25,954		IO	21
885	22,203		17	25,147		12	18
886	23,362	12	20	28,890		15	4
887	21,211	5	13	29,010		16	2
888	22,407	17	18	22,280		19	II
889		3	10	36,178		15	21
890	26,155	6	13	39,160		17	22
891 108	23,391	9	9	42,749		11	9
	23,391			36,543		13	7
Total	53,066	6	6	729,734		14	13

The years since 1885 have been marked by the successful opening of old and previously abandoned mines in nearly all the older districts in the Province, by the introduction of modern mining and milling machinery, and by greatly improved systematic and scientific methods of mining and exploitation. To develop your mine is now considered the "correct" and necessary thing, but the writer well remembers being laughed at in 1884 by one of the "old timers" when he intimated his intention of opening up a mine by sinking, driving levels and opening up for backs and reserves. At last, though by no means least, this period has been marked by the disappearance of distrust amongst capitalists, and by the attraction of foreign capital to our gold fields as being ventures in which money can be profitably invested.

In most cases this investment has proved profitable, but in one or two cases, which derive prominence from their rarity, money has been paid for properties which were valueless from the start, or a management has been appointed whose incompetency doomed the enterprise to failure from the beginning, or the money for development has been squandered in huge surface plants and high salaried officials.

In almost every case where ordinary business prudence has been exercised in the selection of a property, or in the choice of a manager, success has been the result, and not failure.

The gold bearing quartz lodes of Nova Scotia occur in the Cambrian or Cambro-Silurian measures, and belong chiefly to the class of "bedded" lodes, or perhaps are "ore deposits along bedding planes," being conformable throughout with the beds of quartzite and slate with which they are interstratified, but not contemporaneous. As to whether these deposits are segregations from the enclosing silicious rocks, having formed in those openings between successive strata which have accompanied the lines of least resistance in folding, is a question better left to professional geologists. Two other classes of auriferous deposits are more seldom met with: (1) "Fissure" veins, so called, being in some cases true fault fissures subsequently filled in, but more frequently being filled crevices which were occasioned by secondary disturbances; (2) intercalated or "gash" veins of local origin and extent.

By far the greater bulk of the gold produced has hitherto come from the regular or "bedded" lodes. Sometimes these bedded deposits take the form of large interstratified belts of bluish fissile slate in which occur intercalated veins of quartz, thus forming large bodies of low-grade ore upon which, in the opinion of the writer, the future of the industry will largely depend. The districts of Goldenville, Beaver Dam and Mount Uniacke afford the best examples of this class of deposits.

The regular lodes vary, as a rule, from two inches to thirty inches in width, instances occurring where the lodes thin down to a fraction of an inch, or swell to twenty-six feet wide, as notably in the Dufferin lode on Salmon River. The average width of the quartz may be taken as from six to twelve inches.

The richness of these lodes varies as much as their width does, running from \$3 to \$16 per ton.\* The general average of each year is shown in the table on page 227; the average for the twenty-nine years is about \$14.50 per ton.

<sup>\*</sup> The year 1891 was remarkable for high yields. South Uniacke returned many lots of 10 ounces to 20 ounces to the ton, and Oldham surpassed its previous records with a yield of 843 ounces from eight tons of quartz.

Upon lodes of such variable width and nature the cost of production will, of course, also vary widely; but as a general guide it may be stated that a lode twelve inches wide, yielding \$10 to the ton, will pay well to work.

There are at the present time over thirty-five localities in the Province in which workable deposits of gold have been found, and from three thousand to four thousand persons are dependent to a great extent, or entirely, upon the industry. The area of the gold measures in Nova Scotia has been estimated by various authorities to be from five thousand to seven thousand square miles, or from one-fifth to one-third the area of the Province, yet the actual area from which the gold thus far obtained has been won is less than forty square miles. Taking the total value of the whole gold product to the first of the present year as \$10,000,000 in round numbers, it will be seen that each square mile of surface upon which paying gold lodes have been found has yielded over \$8,000 per year for each year since discovery.

The mining laws of Nova Scotia are, in the main, good, and are yearly being amended for the better. Their essential features are:--

1. All mines of gold and silver are the property of the Crown, from which titles or leases are obtained for working the same; all gold obtained is subject to a royalty of two per centum, or thirty-eight cents for each ounce of smelted gold.

2. Lands containing gold or silver are laid off in areas measuring 150 feet by 250 feet, the lesser length being along the course of the lodes, and a lease can be obtained for any number of areas in any such one lease up to one hundred.

3. Such a lease runs for forty years, and costs the applicant two dollars for each and every area contained therein. Upon each such lease in each year there must be performed a certain number of days' work, or as an equivalent, the lessee is given the option of paying annually fifty cents for each area therein contained: such labor being performed or such annual payment being made, the lease is non-forfeitable. At any time prior to the expiration of said forty years the holder of the lease can surrender it and obtain a new lease for a second period of forty years. Such a lease is deemed personal property and is transferable.

4. Where such areas are situate upon private lands the law requires that an agreement must be made with the owner of the soil for leave to enter, and if such agreement cannot be made, a method of arbitration is provided whereby damages may be assessed, paid in, and leave to enter given to the owner of the lease.

Examination into the history of any mineral industry will show that such industry has only reached its full development and highest point through a complete knowledge of the methods and processes peculiar to that industry, and applying this standard to the gold mining industry of Nova Scotia, one is warranted in saying that its outlook was never more promising. There is to-day a greater amount of professional knowledge and technical skill engaged in gold mining here than ever before. The lodes are being worked with ability, with that wise economy which avails itself of every known device to save labor and cost, and also with the introduction into everyday matters of true business methods. It must not be forgotten that a gold mine is a manufactory of gold which must be conducted, even to its minutest details, with the most jealous regard to economy in all departments.

The easy means of access to the Province, and consequent convenience of personal examination, the low cost of working, the cheapness of labor, fuel and supplies, the probable permanent nature of the bedded lodes, as inferred from their geological structure, are all good and sufficient reasons why capital should seek investment in the gold mines of this Province.

With experienced and honest management, suitr'de and economic plant and a working capital sufficient to open and exploit a property which has been carefully examined and selected, such an investment should prove a safe, lucrative and reasonably permanent one.

JOHN E. HARDMAN, S.B.

OLDHAM, N.S.

# THE IRON, GYPSUM, AND OTHER MINERAL INDUSTRIES OF NOVA SCOTIA.

RON MINING.—During the year 1891 this industry has given satisfactory proof of vitality in Nova Scotia. In Pictou County the New Glasgow Iron, Coal and Railway Company has finished its branch line from Ferrona, on the Intercolonial Railway, to Bridgeville, and on August 27th made its first cast of "Ferrona pig," which was immediately shipped to the enterprising firm of I. Matheson & Co., New Glasgow. This brand is of excellent quality, made from first-class limonite ores, low in sulphur and phosphorus, and at the same time somewhat manganiferous, and promises to have an excellent reputation.

The furnace is situated at the forks of the east and west branches of East River, with abundant water and flux in the vicinity, and within three miles of the Pictou coal field. It is 65 feet high; bosh 25 feet 6 inches; hearth 9 feet 9 inches. Its yield, when running to full capacity, is about 100 tons a day. The establishment is fitted with all modern appliances, including a battery of coke ovens of the Coppee pattern, said to be first of the kind built in America. Everything has been arranged in preparation for increasing the number of furnaces as soon as the demand warrants. The iron ore mines of the company are in the vicinity of Bridgeville, and have been systematically opened.

These furnaces are, of course, fed with coke, but the adaptability of the district for the manufacture of another variety of pig iron has not been overlooked. The Pictou Charcoal Iron Company, having secured several limonite deposits along the line of the branch railway, and a number of large tracts of woodland, has commenced the manufacture of charcoal pig iron, especially with a view to the manufacture of car wheels, and specially strong castings.

There are a number of other valuable iron ore properties in Pictou County which have not yet received attention, but are well worth the inspection of capitalists, as they cover deposits of specular, limonite and red hematite ores.

At Londonderry, work has been carried on under the direction of Mr. R. G. Leckie, to whose talented management a number of improvements are due. These consist of calcining kilns for roasting the carbonate ores, which form so large a portion of the Londonderry deposits. These kilns, modified from a Swedish pattern, can oxidise 80 tons of ore a day, and raise the percentage of iron from 23 to 35, the balance forming a mixture admirably adapted for slagging with the red and brown hematites, which are part of the furnace charge.

The blast furnace, rebuilt in 1890, has the following dimensions: Height, 75 feet; boshes, 18 feet; hearth, 9 feet; the other furnace will probably be remodeled and improved shortly.

The production of pig iron in Nova Scotia during the year was about 32,000 tons, and the production of ore about 75,000 tons. The New Glasgow Company has extracted about 30,000 tons of ore, and is ready for vigorous work next year.

It would be impossible in this paper to describe all the iron bearing localities of the province. Among the principal may be mentioned the Annapolis valley red hematite and magnetite range. Here several excellent beds are worked by the Torbrook Iron Company, which ships about 100 tons a day to the Londonderry furnaces. As these deposits range through some fifty miles of country, they will prove an important resource. Passing over the Londonderry and Pictou deposits, which have been often described, there are valuable deposits of hematite and red hematite at Brookfield, Selma, Middle Stewiacke, New Annan and Pugwash. In Guysboro' and Antigonish are the extensive red hematites of Arisaig and Doctor's Brook, and the specular ore of the Salmon River Lakes and Guysboro' Harbor.

Passing to Cape Breton it may be said that signs of iron ore occur everywhere. The principal deposits consist of red hematite, and are found at Whyhogomah, East Bay, Gillis Lake, George's River and Big Pond. Little attention has yet been paid to these ores, but they will probably be shortly drawn upon for mixtures for the Picton furnaces. There are a number of ores suitable for Bessemer purposes, and a great many, coming very near the present limit of this grade of ore, which will be found suitable for the new processes.

There is in Nova Scotia an abnormal development of gypsum, better known as plaster of paris. It occurs in immense beds, associated with the limestone of carboniferous age. It is found abundantly in Hants, Cumberland, Pictou, Colchester and Antigonish Counties, and in all parts of Cape Breton Island, where it is often presented as high white cliffs along the Bras d'Or Lake. It varies in quality from the hard anhydrous gypsum to the snowy alabaster.

Hitherto the export of this valuable mineral has been carried on principally from Windsor, at the head of the Bay of Fundy, to ports on the Atlantic coast of the United States. It is quarried at present from the best outcrops lying most conveniently to a shipping place. No doubt in time it will pay to follow these deposits underground, where they may be expected to occur of purer quality, away from the action of water, etc.

The exportation from Cape Breton is increasing, and quarries are in operation at Mabou, McNeil's Harbour, and Grandique. Some of this goes to Montreal and some to New York.

In the Windsor district the largest exporters are the Windsor and New York Gypsum Company; Messrs. Churchill, Burgess, and others also ship largely. The rock is carried in large schooners, and a small fleet is kept constantly employed. Rock gypsum alone is exported to the United States, as there is a prohibitive duty on the ground material. There are at Windsor and Truro several establishments for calcining plaster for local use and for export to the West Indies, and for making fertilisers. It may be remarked here that the best farming lands of the Province are in these gypsum and limestone districts. The exportation of gypsum in 1891, amounted to 161,934 tons, and it is expected that this year's returns will show an increase of about 10,000 tons.

The limestone deposits of Nova Scotia have been drawn upon principally as fluxes for iron smelting last year to the amount of about 19,000 tons. A large amount is burned for local use at various points where the beds occur. In the older Laurentian rocks of Cape Breton there are limestone deposits which have been metamorphosed into marbles. The Bras d'Or Lime Company owns extensive quarries of this marble at West Bay. They burn large quantities of it into an excellent lime for local use, and export to points on the Gulf of St. Lawrence and the United States. The marbles are of excellent quality for structural purposes, and, but for a heavy duty, would find a large market in the United States. The local demand for marble is of course insignificant. There are several localities reported to contain limestones having hydraulic properties, and no doubt experiments would show that cements could be manufactured in Nova Scotia equal to any imported.

The manganese deposits of Novo Scotia have been worked on a small scale for a number of years, the annual output seldom exceeding a few hundred tons. The ore is, however, of unusual purity, and has brought as high a price as \$125 a ton. No deposits have yet been met adapted for ferro-manganese. The principal mines are at Tennycape, but the mineral is found at numerous points in Hants and Colchester Counties. In Cape Breton Island it occurs in workable quantities at Loch Lomond and Cheticamp.

The quarries of Nova Scotia are found along the Gulf shore at River John, Wallace and Pugwash, where excellent freestone of gray and reddish shades are extracted for local use and for exportation. The granites, syenites, and porphyries of the province are frequently admirably adapted for structural purposes, but the demand is limited, as few stone, or even brick, houses are built. Excellent examples of the suitability of the Nova Scotia sandstones, granites, etc., are seen in Halitax, and throughout the province in the Dominion public buildings. At numerous points in Pictou and Cumberland Counties, there are varieties of sandstone suitable for mill and grindstones, whetstones, etc., and a considerable export of these articles is carried on by the Messrs. Seamen at Lower Cove, in Cumberland County.

For a number of years a rich deposit of antirony ore was worked at Rawdon, in Hants County, but owing to legal difficulties, work has been almost totally suspended. There are undoubtedly other equally good deposits in this district, and new discoveries may be expected as soon as the price of the metal increases.

For a similar reason the search for copper ore has not been prosecuted with much attention lately. The traces of this ore are abundant in Pictou County; at Lochaber, Ohio, Polson's Lake, and other points in Antigonish County; and at several localities in Guysboro' County. It is in Cape Breton, however, that the evidence of the presence of the ores of this metal are most marked. It occurs at many places in the felsites, etc., of Laurentian age, as purple and yellow pyrites. The Eastern Development Company has opened several large veins at Coxheath, near Sydney, and developed a mine carrying many thousands of tons of ore admirably adapted for smelting. Preparations are being made for erecting smelting works, and a branch line to the Cape Breton Railway. As soon as this enterprise is fairly under way there is no doubt that copper ores will be searched for vigorously in Cape Breton, and the most accessible

developed as feeders to the Coxheath furnaces. With abundant fluxes close at hand, and cheap fuel, it is hoped that a short time will see Sydney Harbor an important copper producing district.

The total value of the mineral production of Nova Scotia during the year 1892, may be estimated at between \$3,500,000 and \$4,000,000.

From these brief notes it will be seen that if the progress made in the development of these resources of Nova Scotia has been tardy, it has not been due to lack of material. The principal delay in effecting a development of her mineral wealth, proportionate to its abundance and variety, may be attributed to her position. On the one hand are the varied, long established, and world wide connected mining, metallurgical and industrial enterprises of the old world; on the other, the artificially protected barriers of the United States. Competition with the one is, under present circumstances, almost impossible; and abundance and cheapness of manufacture are unavailing in the face of prohibitive tariffs.

E. GILPIN, JR.

HALIFAX, N.S.

### MINERAL REVENUE

OF THE

### PROVINCE OF NOVA SCOTIA.

#### ROYALTIES ON COAL.

VEAR.	CAPE BRETON.	CUMBER- LAND.	Рістои.	OTHER COUNTIES.	Totals.
1886	64,066.82 63,608.45 58,550.74 63,833.20	\$ 30,534.90 31,391.82 28,309.36 35,918.06 37,595.39 43,042.17	\$ 26,894.38 2.1,211.52 32,853.75 33,927.00 28,218.11 26,111.80	\$16.45 4.50	\$101,656.53 119,670.16 124,776.06 128,395.80 129,646.79 143,572.10
	\$368,676.98	\$206,791.70	\$172,216.56	\$32.20	\$747,717.44

#### REVENUE FROM OTHER SOURCES.

Source.	1887.	1888.	1889.	1890.	1891.
Prospecting License Rents (leases for gold) Gold Royalty Licenses to Search Licenses to Work and Leases Coal Royalty Rentals — Minerals other than Gold and Silver Rentals—Gold	4,268.00 9,420.77 2,560.00 1,025.00 119,670.16	\$ 9,571.49 4,720.50 8,612.41 3,940.00 1,275.00 124,776.06	\$15,358.08 *6,055.00 9,959.25 5,260.00 2,875.00 128,395.80	\$17,411.14 *4,156.50 9,477.20 5,980.00 2,700.00 129,646.79	1,622.00
				1,320.00	2,400.00
			********		1,409

<sup>\* &</sup>quot;Gold Rentals" were included with the "Rents" in 1889 and 1890.

# THE MINERAL RESOURCES OF NEW BRUNSWICK.

EW BRUNSWICK has, as yet, certainly established no claim to prominence as a mineral producing country. This is the more remarkable as within her borders are not only to be found those geological formations which elsewhere are usually the seat of valuable ore deposits, but these occupy extensive areas, and present features in the way of plication, metamorphism, granitic and igneous intrusions, which would greatly enhance the probability of the occurrence of such deposits. It is, however, to be remembered that very large portions of the Province, and particularly those which might be expected to be metalliferous, are still densely forest-clad, and that while the limits and age of the different rock formations have been worked out and mapped with a considerable degree of accuracy by the officers of the Geological Survey, but little has yet been done in the way of intelligent and systematic prospecting.

It is proposed to give here a brief summary of what is known as to the distribution of useful minerals in New Brunswick, of such attempts as have been made to develop them, and of the directions in which further effort may be reasonably made.

Coal. -- In no instance has the contrast between confident and even extravagant expectation and actual results been more forcibly illustrated, so far as New Brunswick is concerned, than in the case of this mineral. First recognized as occurring here at a very early period in the settlement of the Province, the reports of the earliest Geological Survey, under Dr. Gesner, led to the most exaggerated statements as to its amount and value. A very large area, comprising fully one third of the entire area of the Province, was indeed correctly shown to be occupied by carboniferous strata, but the fact that these lie nearly horizontally, and may therefore possess a great superficies with but little thickness, if recognized, was not taken sufficiently into account, and for many years no attempts were made to ascertain the real depth of the formation, or the number and character of its seams of coal. In the meantime a greater or less amount of coal continued to be obtained from the locality in which it was first discovered, near the head of Grand Lake in Queen's County, the seam at this point being about 22 inches in thickness, and spreading horizontally over a considerable area, at a distance of only a few feet from the surface. At the same time a confident expectation was entertained by the residents of that vicinity that other and thicker seams might be found at greater depths below the surface, this belief being largely based on the alleged results of certain borings in which a record was made, at a certain depth, of eight feet of coal and shale, the relative amount of each not being stated. In consequence of this belief and prevailing uncertainty, a more careful examination of the region was undertaken in 1872 by the Geological Survey, and supplemented by numerous borings, with the result of showing conclusively that the total thickness of the Grand Lake or Newcastle basin could not exceed six hundred

feet, and that the 22 inch seam already referred to was the only workable one in the region. At the same time the total amount of coal, supposing the seam to be continuous over the entire basin as indicated by various outcrops, would be large, amounting to not less than 154,000,000 tons, while its general proximity to the surface would greatly reduce the cost of its removal.

The Grand Lake product is a bituminous coal, of the coking variety, igniting readily, but requiring frequent stirring for a complete combustion, and yielding a rather large percentage of ash. It is capable of yielding about 8,500 cubic feet of gas per ton, but of inferior quality, and is not used for this purpose. It has been principally employed as a house coal and for manufacturing, and is especially adapted for blacksmith's use. The annual product amounts to about 6,000 chaldrons, and its market value from \$5.00 to \$7.00 per chaldron.

As regards other portions of the extensive carboniferous area of the Province, the facts so far ascertained are unfavorable to the belief that important coal deposits are likely to be found. Small seams do indeed occur at many localities, but the general character, relations and fossils of the accompanying strata indicate that these belong generally, if not wholly, to the lower or Mill-stone Grit division of the series, and are too thin to warrant working.

Albertite. - Though at present apparently exhausted, no mineral found in New Brunswick has awakened greater interest or has possessed a higher pecuniary value than this. First discovered in the year 1850, as occurring a few miles distant from the town of Hillsboro, in Albert County, its development was for some time retarded by litigation, arising out of the disputed ownership of the mine-a dispute involving the consideration of the nature of the mineral itself, whether this was coal or asphalt—but immediately after the settlement of this difficultty, its prosecution was so rapid and its value found to be so great, that in the course of the years 1863-65, the annual export amounted to from 18,000 to 20,000 tons, worth at Hillsboro from \$20.00 to \$22.00 per ton. This very high spot value, as compared with ordinary bituminous coal, finds its explanation in the nature of the mineral, and the consequent uses to which it was found to be applicable. Though pronounced, at the time of the litigation referred to, to be a true coal, and since generally so called, the facts as to its mode of occurrence, its physical and chemical characteristics and its associations, all indicate that although not identical with asphalt (differing in solubility and some other respects), it is more nearly related to this than to coal, and is of the nature of an oxygenated hydro-carbon, derived probably originally from veins of fluid petroleum. Its mode of occurrence is quite like that of ordinary veins, being sometimes co-incident with the bedding, but as often oblique or at right angles to the latter, besides varying greatly in thickness in different parts, and sending off innumerable smaller veins or veinlets, sometimes forming a complete network of the latter. The principal deposits, those of the Albert mines, occur in highly bituminous and petroleum-bearing shales, situated at or near the base of the lower carboniferous formation, and these are undoubtedly the original source of the mineral, but smaller veins are occasionally found penetrating both underlying and overlying strata.

The maximum thickness of the vein at Hillsboro, as found near the surface, was 22 feet, and was found to occupy a nearly vertical fissure, which was mined

to a depth of over 1,400 feet. The mineral is jet black in colour, highly lustrous, breaking much like asphalt, and entirely destitute of stratification, being also destitute of microscopic structure, and of uniform quality throughout. It softens under the influence of heat, and ignites readily, burning with a sooty flame. Subjected to distillation it yields 100 gallons of oil per ton, and of gas about 14,500 cubic feet, the latter being of superior illuminating power. From it a burning oil, known as Albertine, was for a time manufactured, but its principal use was as an enricher in gas manufacture, for which it was highly esteemed.

The decline of the Albert mine was as remarkable as its development. As early as 1870 indications of diminished supply began to be observed, and though every effort was made to ascertain the possible existence of other deposits of similar character in the immediate vicinity, these were found unavailing, and the mine having been practically exhausted, was, in 1879, finally abandoned. In the meantime, however, similar explorations were carried on at more remote points, chiefly by boring, while a careful survey of the area was undertaken by direction of the Dominion Government, and all available information bearing upon its further occurrence obtained and published. These surveys resulted in demonstrating the existence of Albertite veins at widely separated points, in connection with the enclosing Albert shales; but these were in all cases very small, and though considerable sums have in some instances been expended in proving them, they have in no instance proved remunerative.

Anthracite.—This mineral is found to a limited extent in the Devonian rocks of St. John County. In many instances it is evidently the result of the alteration, wholly or in part, of the individual trunks of fossil trees (Dadoxylon) scattered through the sandstones of the Devonian formation; but in a few cases the vegetable accumulations would seem to have been such as to give rise to actual beds of coal, though of no great thickness. The best known locality for these beds is that of Lepreau Basin, near the western border of St. John County, and not far from the mouth of the Lepreau River. A seam of mixed coal and shale is here met with, having a total thickness of fifteen feet; but the shale is irregularly distributed through the coal, and the latter, where purest, does not exceed a thickness of four feet, while it also contains much earthy matter. Analyses of samples from the outcrop, made by Dr. Harrington, gave 36-88 per cent. of ash. The beds at this locality are all highly disturbed, and the area over which they are distributed but small.

Bituminous Shales.—The bituminous shales or pyroschists, which have been referred to as holding the mineral Albertite, constitute in themselves also, to some extent, a source of combustible material.

These shales are found at or near the base of the lower carboniferous formation in Kings, Albert and Westmoreland Counties, where they form two or more belts, with a total length of fifty miles, and with a surface breadth rarely exceeding half a mile. They are remarkably fine-grained, dense and tough, varying in color from dark gray to jet black, susceptible of polish though possessing little lustre, and emitting, especially when rubbed, a decidedly bituminous odor. At times they approach the character of a true cannelite, while at others they are saturated with petroleum. They contain also a considerable amount of calcareous matter, and in certain layers abound in the remains of fossil fishes. In attitude they are usually much disturbed, their

inclinations at most points being high or even vertical, with numerous and abrupt plications.

Some twenty years ago an attempt was made to employ these shales in the distillation of oil, and works for the purpose were erected at Caledonia, in Albert County, about three miles distant from the Albert mines; but the product being unable to compete successfully with the enormous yield of natural oils then first brought to notice in Pennsylvannia and elsewhere, these were soon abandoned. The yield of the richest bed at this point, known as the Black Band, and having a thickness of about seven feet, was 63 gallons per ton, while of somewhat similar beds on the Meniramcook River, in Westmoreland, the yield was 37 gallons per ton. From the latter locality about 2,000 tons were removed in the year 1865, and are said to have sold, in the United States market, at the rate of \$6.00 per ton. The gas producing capacity of the Black Band shales was 7,500 cubic feet per ton.

Petroleum.—The Albert shales have been described as not only yielding oil upon distillation, but as containing a certain proportion of such material, naturally produced. The amount of petroleum thus contained varies considerably, and only rarely is in sufficient quantity to become visible. During the course of the operations at the Albert mines, drops of oil were sometimes seen oozing from the walls of the galleries, more particularly from the sandy beds, associated with the shales, and it has also been observed at Upper Hillsboro, Belveau, Memramcook and Dover. At some of these points attempts have been made to collect the oil, but so far the flow of the latter has in each instance proved too slow to allow of profitable collection. In the case of the locality at Dover, the oil in coming to the surface in connection with a spring of water becomes slowly oxydized and hardened into a pasty semi-fluid and elastic mass, resembling pitch, and known as maltha. The oil-bearing strata frequently emit jets of inflammable gas.

Gypsum.—Gypsum is one of the most abundant of the economic minerals of New Brunswick, occurring in beds of great extent and thickness near the top of the lower carboniferous formation, especially in Albert, King's and Victoria Counties.

The deposits which have been longest known and most extensively worked are those near Hillsboro, in Albert County, being the property of the Albert Manufacturing Company. The total area occupied by the plaster beds in this vicinity is not accurately known, but from the position and relation of several quarries, it seems certain that this is quite large, while the exposed thickness of the bed varies from seventy to one hundred feet. Of this, however, a portion is anhydrite or hard plaster, the associated gypsum being mostly a pure white or slightly clouded alabaster, which is occasionally translucent, but more generally opaque. Small crystals of selenite occur in some portions of the mass, but are comparatively rare. The rock is distinctly stratified, and usually accompanied by limestones.

For some years the Hillsboro plaster was employed only for exportation in the raw state, but in 1861 works were erected for its calcination, and since that time have been kept pretty steadily in operation, supplying both the burned and unburnt product. The productive capacity of these works (in 1876) was 600 lbs. per day, giving employment to about 100 hands.

Of other localities containing workable beds of gypsum, one occurs upon the North River, a few miles from Petitcodiac Station on the Intercolonial Railway. It is remarkable, in contrast with that of Hillsboro, in being highly crystalline, nearly the whole mass, about 40 rods in breadth, being granular or fibrous, while a vein of coarsely crystallized selenite, from six to eight feet in diameter, is traceable through the mass for a distance of a mile or more. A large quantity of gypsum has been removed from this locality, but has not been subjected to calcination. Large and valuable beds of gypsum also occur upon the Tobique River, in Victoria County, but are less pure than those of Albert County.

Antimony.—Ores of this metal have been observed in several localities in New Brunswick, but the only one in which it is known to occur in quantity is that of Prince William, about twenty-four miles from Fredericton, and about four miles distant from the St. John River. It is here found in connection with a series of slates and sandstones believed to be of Cambro-Silurian age, and which, within a mile of the mines, are invaded by a great mass of intruded granite, by which they have been made to assume more or less of a crystalline character. Numerous quartz veins, from one-eighth of an inch to six feet, intersect these slates and sandstones, and most of them carry more or less of the metal. This is chiefly in the form of the sulphuret or Stibnite, but in the course of the workings, native antimony was also met with to some extent.

The Prince William locality first came into notice about the year 1862, soon after which several companies were formed for its development. The most of these to undertake active operations was the Lake George Mining Company, by whom a considerable quantity of ore was raised, while at the same time somewhat expensive works were erected, embracing crushers, rollers, jiggers, etc., as well as furnaces for desulphurization and smelting. When in full operation, these works yielded fifteen tons of metal every six weeks, the charges (of 500 cwt.) affording from 45 to 55 per cent. of regulus. The product was partly exported in cakes or ingots to the United States, and was partly employed on the ground in the manufacture of Babbit metal by admixture in the proportion of twenty per cent. with lead, copper and tin. The value of the regulus was quoted on the ground at 12 to 14 cents per pound; that of the Babbit metal according to quality, from 20 to 50 cents per pound.

The above works were somewhat interruptedly carried on for several years, but it was finally found or thought to be unprofitable to continue the manufacture, and they have since been idle. In the meantime several other companies have purchased leases in the vicinity, and through the rivalry of these, together with frequent changes of ownership and consequent litigation, the devolopment of the whole locality has been greatly retarded. In October, 1883, about eighty men were employed in the Brunswick mines (at wages varying from \$1.30 to \$1.50 per day), and during five months of that year about 29 tons of ore were sent off, chiefly to Medford, Mass., where it was largely employed in the vulcanization of rubber. Soon after this, however, the works were suspended and have not since been resumed. It is said that not less than \$400,000 have been expended at this locality since the first commencement of mining operations.

Native Antimony.—This mineral accompanies the sulphide of antimony or stibnite at the Prince William or Lake George mines in York County, described above, but is relatively rare. It is found both massive and crystalline, and some of the specimens obtained here are very fine.

In addition to the locality in Prince William, gray antimony ore has been observed at several other points, as in Canterbury, York County, and Springfield, King's County, but only in small quantities.

Manganese.—The principal deposits of manganese are those of Markhamville, King's County, being about twelve miles south of Sussex Station, on the Intercolonial Railway. As is usually the case, they here occur in connection with limestones lying at or near the base of the lower carboniferous formation, though also sparingly found in the underlying Huronian rocks. Their distribution is characterized by great irregularity, the ore being distributed through the limestone chiefly in the form of pockets, some of which are small, but others remarkable for their large size and purity. The ore itself embraces many varieties, though chiefly consisting of pyrolusite, both massive and crystalline, and is not infrequently associated with limonite and barite. The mines at this locality were first opened in 1863, since which time about 20,000 tons of ore have been removed, the annual production varying from 500 to 1,500 tons. The price, delivered at Sussex Station, varies, according to quality, from \$15 to \$50 per ton.

A second locality in which manganese ores have been found in sufficient quantity to warrant their removal, is that of Shepody Mountain, in Albert County. From this place considerable quantities of ore have been removed at different times, and preparations are now in progress for a renewal of operations in that vicinity.

A deposit of manganese also exists upon the coast, not far from the Quaco Light, but so far as known to the writer, is of but small extent and value.

Molybdenite.—Molybdenum sulphide, or molybdenite, has been observed in New Brunswick at several localities, but chiefly in connection with the gneissic and micaceous strata, which border the great central granitic axis of the Province, or in the granite itself. It has been thus found near St. Stephen in Charlotte County, near the granite belt in York County, and below the Pabneau Falls on the Nepisiquit River in Gloucester County. At the second of these localities it appears to be quite abundant.

Lead and Silver.—Sulphurets of lead, carrying more or less of silver, have been observed at a number of localities in New Baunswick, and in some instances have been mined to a limited extent, but as yet without profitable returns. The most promising of these localities appear to be in Gloucester County, and not far from the line of the Intercolonial Railway. On Rocky Brook, a branch of the Nepisiquit Millstream, in this County, a vein of quartz has been recently observed, which, according to Mr. Edward Jack, is about twenty feet wide and carries from wall to wall more or less galenite and pyrite, an assay of which, made by Prof. H. O. Hoffman, of the Massachusetts Institute of Technology, yielded, of silver, 11 oz., and of gold 0.24 oz. to the ton of 2,000 lbs. avoirdupois. An analysis of other samples from the same vein, made by Prof. Ricketts of New York, yielded 14.20 oz. troy, per 2,000 lbs. of the ore as submitted.

Graphite. - Graphite or plumbago, in a finely divided state, is not unfrequently disseminated through the altered rocks of the older formations to which it imparts a dark colour and more or less glossy aspect. It is most abundant in connection with the pre-Cambrian rocks which are believed to represent the Laurentian system in St. John County. Much of the limestone of this formation is dark gray or even black from this cause, while in places the graphite assumes the form of veins, pockets, or well defined beds. A band of this character crosses the mouth of the St. John River at the Falls, and is traceable both east and west for several miles. Mining operations for its removal have been frequently undertaken, and at one time (1868-1870), about 6,000 barrels per year, averaging when crushed and screened about 4 cwt. to the barrel, were removed. The beds vary in thickness from one to four feet. The mineral itself is somewhat impure and incapable of being directly applied to the uses for which the finer qualities of graphite are employed, but has been found to answer well for foundry facings, stove polishes and the like, and by appropriate treatment can be rendered available for other purposes as well. Quite recently these mines have been re-opened.

Of other formations containing considerable quantities of graphite may be mentioned the Cambro-Silurian and the Devonian. The slates and schists of the former, as found near St. Stephen and elsewhere in Charlotte County, and in the parish of Canterbury, York County, are often highly plumbaginous, but neither in these nor in the Devonian are there any known deposits of economic value.

Gold.—The amount of positive information regarding the presence of this metal in New Brunswick at present possessed is very small. Reports of its discovery have indeed been frequent, but in the very few instances in which these appear to have emanated from reliable sources the amount of gold observed has been so small as to discourage further efforts to obtain it. While, however, the amount of the metal actually obtained is thus insignificant, it is worth while to notice that rocks very nearly resembling those of the auriferous belt of Nova Scotia, and believed to be of the same age, are largely developed here, and further, that it is in connection with these same rocks that very many of the reported discoveries of gold have been made. The rocks referred to are those composing the slate and quartzite belts which border the great central granite axis of York and Northumberland Counties, and which with the latter traverse the entire breadth of the Province. Much of this region is still densely forestclad and difficult of access, but should any portion of it prove to be auriferous the discovery would be of inestimable value to the Province, as helping to open up an extensive region otherwise likely to remain permanently in a wilderness condition. Among the points at which gold has been reported in small quantities may be mentioned the vicinity of the St. Croix River, in Charlotte County, the Nashwaak River above Stanley, in York County, the Muniac River in Carleton County and the Serpentine River in Victoria County.

Copper.—The ores of copper found in New Brunswick include native copper, copper glance, chalcopyrite or copper pyrites, bornite or erubescite, cuprite and malachite.

Native Copper—Has been reported as occurring sparingly in connection with the triassic traps which form the northern half of the island of Grand Manan. It has

also been observed at Clark's Point on the Mascarene shore of Passamaquoddy Bay, and it is stated to have been found in small quantities along the coast, near the head of the Bay of Fundy. Little that is definite, however, is known of either locality.

Copper Glance—Accompanies the native copper in the traps of Grand Manan, where it has been described by Prof. E. J. Chapman as being sufficiently abundant to give promise of profitable extraction. Little effort, however, has as yet been made in this direction. The same mineral, and in larger quantities, has been found associated with other copper ores at different localities along the coast of Charlotte County, and on the adjacent islands, among which may be mentioned Crow Harbor Island, Simpson's and Adams' Islands. It is, however, a less abundant mineral than the species next described.

Copper Pyrites or Chalcopyrite—Is the most widely distributed as well as the most abundant of the copper ores of New Brunswick, and has been observed at many localities. The larger number of these occur along the southern sea-board, where a band of copper-bearing rocks, believed to be of pre-Cambrian age, is found to extend, with some interruptions, along the greater part of its length. Others are found in the interior, more particularly in connection with the older schistose rocks or the intrusive masses by which these have been invaded. A detailed list of these localities, so far as they occur in the southern part of the Province, will be found in the Report of Progress of the Geological Survey for 1870-71. In the northern part of the Province, the most noticeable localities are Bull's Creek, in the vicinity of Woodstock and the Tattagouche River, near Bathurst. In Westmoreland County, ores consisting in part of this species occur in connection with rocks of the carboniferous age, near the town of Dorchester.

Bornite or Erubescite—Sometimes known as Peacock ore, accompanies the other ores of copper, more particularly about Passamaquoddy Bay and the head of the Bay of Fundy, sometimes occurring to the exclusion of other varieties. Where abundant it constitutes a very valuable source of the metal, and the ore of some of the most promising mines yet opened has been chiefly of this species.

Nickel.—Considerable deposits of pyrrhotite have for many years been known to occur in different portions of Charlotte County, usually in connection with copper pyrites, but until recently have been considered to be without value. Attention, however, having been re-directed to them in consequence of the developments of Sudbury, in Ontario, these also have been found to be nickeliferous, and attempts are now being made to test their value. The deposits appear to be large, but, as at Sudbury, the nickel contents vary considerably. A fair average sample of 72 lbs., analyzed under the direction of Dr. Hoffman, of the Dominion Geological Survey, yielded nickel 1 718 per cent., the material very closely resembling, according to Dr. Hoffman, a large proportion of the ore found at Sudbury, Ontario.

Building Stones.—Very extensive and valuable beds of granite, freestone, slate, marble, etc., exist in the Province, and in the case of the first two have been largely quarried for exportation, but have not been thought to require extended notice in the present connection. The same is true of a number of other rocks of minerals, including limestone, clays, infusorial earths, bog-ores, salt, etc. These may be made the subject of a subsequent contribution.

Iron. - All the usual ores of iron occur to some extent in New Brunswick, including hematite, limonite, siderite or spathic iron, and magnetite, though none are now employed as a source of the metal. By far the largest deposits are those of hematite or mixed hematite and limonite, which form extensive beds near Jacksontown, north of Woodstock, in Carleton County. They may be traced across the greater part of this county in parallel and closely associated bands, and vary from 2 or 3 to 15 feet in thickness. Somewhat extensive operations were at one time (1848-1865) carried on near Woodstock, in the smelting of the ore, and a charcoal iron manufactured, which, for certain purposes, was highly esteemed. This was no doubt due to the fact of the ore naturally containing a considerable percentage (1.6 per cent.) of manganese, thereby adding materially to its tensile strength. It was, however, on the other hand, also contaminated with a considerable amount of phosphorus (one analysis yielding 1'298 per cent. of phosphoric acid) and therefore apt to be cold short in a high degree. According to the report of Dr. Ells, of the Geological Survey, there were ten charcoal kilns, with an average capacity of 75 cords of wood, and a production of 2,800 to 3,200 bushels of coal. The quantity of ore used was, on an average, 3 tons to the ton of pig, and the cost at the furnace \$1.20 per ton; 126 bushels of charcoal were required per ton, at a cost of 7 cents per bushel, and the cost of pig produced was \$20 to \$22 per ton.

The history of the Woodstock mines was a somewhat checkered one, but too lengthy to be reproduced here. It is sufficient to say that after several stoppages and resumption of operations under the different parties, the works were closed down several years ago and have not since been resumed.

Limonite.—In addition to the limonite referred to above, as associated with the hematites of Carleton County, this same mineral is found at various localities in the form of bog-ore. The largest deposits are upon the banks of the St. John River, at Burton, in Sunbury County, and considerable quantities of the ore were removed during the continuance of operations at Woodstock, for admixture with the hematites of that locality.

Spathic iron is only known to occur in the form of small veins in certain portions of Queen's and Charlotte Counties.

At West Beach, twelve miles east of the City of St. John, upon the shore of the Bay of Fundy, are beds consisting of red hematite, mingled with specular iron ore, while at Black River, two or three miles east of West Beach, are beds of the last named mineral, some of them with a thickness of 20 feet. They have not, however, as yet attracted the favorable notice of such iron experts as have visited them.

Magnetite is not uncommon in the form of scattered grains in the crystalline rocks of the southern counties, and small veins are sometimes met with, but none has as yet been observed sufficiently large to warrant any attempt to remove them.

L. J. BAILEY.

FREDERICTON, N.B.

### THE GOLD FIELDS OF QUEBEC.

N view of the increased interest which has of late been manifested in the mineral resources of the Province of Quebec, not only as regards the comparatively new mineral asbestos, in the production of which Canada may now be said to lead the world, but also in the development of large and new bodies of copper ore, the great value of which as a source of supply for acid is just beginning to be fully realized, it is a matter for enquiry why the gold fields of the Province, concerning which so much has in former years been recorded, should have failed to attract the attention they so evidently deserve. For that in the Province of Quebec there exists a very large extent of territory containing rich deposits of gold, not only in the alluvions of its ancient river channels, but in many of the quartz veins which traverse the slates and sandstones of the Chaudiére and Ditton Districts, and of the whole belt of similar rocks which extend along the eastern portion of the Province contiguous to the boundary of New Hampshire and a portion of Maine, has been very conclusively established. One has but to take up the papers written on this subject by the late Mr. James Douglas, of Quebec, or to glance over the earlier reports of the Geological Survey, more especially those from 1847 to 1866, to see that in this area the chances for profitable gold mining, under suitable Government regulations and proper management, are unsurpassed by any other portion of the Dominion, and possibly even by the adjoining States.

The evidence also presented before the Select Committee appointed by the Quebec Government in 1865 to consider the question of the Chaudière gold field, while containing, doubtless, some statements bordering on the sensational, and therefore requiring to be cautiously accepted, present such a mass of cumulative evidence, both on the part of skilled workmen in this field as well as from ordinary explorers, that we can but come to the conclusion that had such stories of the presence of gold in large quantity proceeded from any other section of the country than the Province of Quebec, the influx of gold miners and of capital would have almost equalled that of the palmy days of the Californian discovery.

The evidence presented in the different reports of the Geological Survey is also largely confirmatory of that stated by other writers on the subject; and yet in the face of all evidence tending to prove the existence of a gold field equally adapted for quartz mining, as shown by repeated assays from a number of leads, with that of Nova Scotia, and far surpassing that country in the value of its alluvial workings, a feature in gold mining which has in Nova Scotia apparently never awakened any interest, we find not more than three or four companies, almost without capital, trying in a very small way and with the worst appliances and an almost entire lack of proper mining skill, to extract the gold from the ancient river channels, whose presence and richness have been known for twenty years, but which, except in two or three widely separated cases, have never been explored to any extent.

The history of gold mining in the Province of Quebec has apparently from the very start been a huge system of blunders, and possibly the greatest, as it was the first, consisted in giving the entire control of all the gold found in the Seigniory of Rigaud, Vaudreuil, on the Chaudière River, and in which the richest developments yet found are located, into the hands of one person or family forever, and without any provision being made for the payment of royalty to the Government, since the clause inserted in the Letters Patent, and intended to cover this point, was so worded that it practically became inoperative; the royalty only being payable on such gold as was obtained by smelting the ore -a mode of working gold which has never prevailed in this country in gold mining, and which most surely never will. By the forever clause in the lease the outside public are entirely debarred by the Government from taking any part in mining or exploration in this section of the province, except by permission of the owners of the Seigniory. But this is in turn prohibited, since in 1864 the De Lery Company, who derived their patent direct from the Government, sub-let their entire mining right to the De Lery Gold Mining Company for a term of thirty years, so that until the second ownership expires no work can be done in the Seigniory by outside parties without direct permit from the second company. The effect of all this is very evident. While the company is apparently quite willing to grant mining leases to any person desirous of working gold mining claims in any part of their territory, there is a very well-founded objection on the part of those contemplating investment in this direction to advance the capital necessary for the erection of permanent works on a large scale by which the extraction of the gold can be most profitably carried on, owing to the insecurity of tenure existing under the present regulations. Works adapted to the requirements of the case mean the construction of reservoirs for permanent storage of water to meet the possible requirements of a dry season, extensive flumes or ditches for the conveying of such water when required, properly prepared grounds and appliances for washing the gravel and collecting the gold when separated; in fact, a somewhat extensive plant. This, with a prospect that in a very few years their lease must of necessity expire, and if good results are obtained, an almost absolute certainty of non-renewal from the original company on any terms which would permit of profitable mining, has effectually placed a bar to all possible chances of development in this direction. Here, then, is one of the principal causes why capital does not at present flow into the Chaudière district, rich as it is in gold.

As regards the second gold mining area, which, according to the most reliable reports, is in many respects equally as valuable as the Chaudiere, though not nearly so extensive, we find that, in a lucky moment for the proprietor, but an unlucky one for the Government of Quebec, the whole right and title to some 6,000 acres of the country, including mineral rights as well, has also passed *forever* into the hands of a private individual, and is, if anything, even more securely locked up, in so far as the investment of capital is concerned, than the other.

The history of gold mining in Quebec, from the first discovery, sixty years ago, furnishes reading, not only of great interest, but of a kind from which good sound practical lessons may be derived. The first vein of gold found in 1836 was valued at from \$50 to \$60; a very fair sized nugget for any country, and sufficiently large, one would suppose, to warrant anyone interested in gold mining to make further and

vigorous search; yet for nearly fifteen years but little attention seems to have been paid to it, further than in the securing in 1846, by the De Lery family, of the mining rights already referred to. From 1850 to 1860 desultory mining operations were carried on at a number of points by various parties. Some exceedingly rich pockets were found on the Des Plantes and the Gilbert, as well as on the main Chaudière River, while a series of trials at the forks of the DuLoup in 1851-1852, extending over one acre of gravel from the bank of the stream, with ordinary appliances only, showed a margin of profit sufficient to warrant anyone in investing the capital necessary to make a speedy and abundant fortune should the proper appliances be used. The amount of the gold obtained from this acre of gravel was considerably over \$4,000—the profit considerably over \$1,000. The results of these trials are given in the report of the Geological Survey for those years, and being official may be taken as reliable. Yet, owing to some dispute with the proprietor of a neighboring Lot, the work which promised so well had to be abandoned, and nothing further was done in this quarter for nearly thirty years. It is unfortunate that the next attempt to extract the gold from the gravels of the DuLoup in 1879-80 should not have been undertaken by some one with even a slight pretence to mining knowledge so that the most fitting plan for successfully carrying on the washing of the gravels, and what is equally important the collecting of the gold afterward, might have been adopted, but instead we find a very large amount of money, aggregating many thousands of dollars, placed in the hands of a person who certainly, from his previous occupation, could not be supposed to have acquired much practical or scientific knowledge of the best means to be employed in the extracting of the gold. A trench eleven miles in length was dug along the banks of the River DuLoup for conveying water for the hydraulic process, and a magnificent head of about 150 feet was obtained, sufficient to tear down the gravel banks at any desired rate, but very slight provisions appears to have been made for collecting the gold, either coarse or fine, after the bank was torn down; though from the trials made in 1852 it is known that there was sufficient in every cubic yard to have paid most handsome dividends, even by the old rocker method of washing. Under such management it can scarcely be a matter of wonder that the costly experiment was a failure of the worst kind.

A second attempt to work an old channel near the village of St. George was equally disastrous to those engaged, though the outlay was on a greatly reduced scale, the management being the same. Four shafts were here attempted before bed rock could be reached, the operations extending over a period of several years, the last and final attempt requiring nearly twelve months to sink 165 feet. This surely implies engineering skill of a wonderful kind.

In the work on the Gilbert, where exceedingly rich ground was found in 1863-64, the mining also was of the crudest kind. The claims allotted were very small, water could not be obtained for washing the gravel properly, and there appear to have been no proper appliances for saving the fine gold. A sluice 1,800 feet long, built at a cost of about twelve thousand dollars, to bring water from the upper part of the stream, which had been dammed for that purpose, was destroyed before it could be utilized, simply through lack of proper precautions in its construction; yet here, in the face of all these adverse circumstances, gold was obtained in large quantites, so that four men,

working under the greatest disadvantages, are said to have taken out nearly \$80,000 in less than four years. Anyone visiting the workings as conducted at the present day must wonder how any gold except the coarsest can be saved at all. Sluices of very slight pitch and of insufficient length are unfitted with any proper means for saving the fine gold, the greater part of which must of necessity be carried away down the stream with the tailings. The only mining skill observed is on the part of those who have used the pick and shovel in some former enterprise in the vicinity, and yet gold, in good paying quantities, continues to be obtained, simply because much of the gold in the district is coarse, and nuggets of ten to one hundred dollars are not uncommon, while others having a weight of nearly sixty ounces have been obtained.

Such coarse gold does not travel far, yet no practical attempt to test the quartz leads by milling has ever been made, except by one ill-starred crusher so faulty in construction that when free gold was put in none ever could be extracted. Yet, in spite of all these well known facts, when the value and importance of the gold fields of Eastern Quebec are mentioned most people calmly shrug their shoulders and smile incredulously. Why? Because most people are content to take the results, or rather the lack of results due to stupid blundering and ignorance of the first principles of mining, properly so called, as a satisfactory and conclusive test of the true value of the entire district.

There is no doubt, as can be proved by the evidence furnished both from official reports and from other sources, that in nearly, if not in every stream, tributary to the Chaudière above St. Joseph, gold can be be obtained in paying quantities with material of the right sort and a knowledge of the conditions involved.

The gold mining of to-day should be understood far better than that of twenty years ago. In the Nova Scotia gold fields the mistake of sinking shafts in unprofitable lodes is not now made so frequently as in the first days of the industry in that Province, simply because certain laws apparently exist which govern the distribution of the metal. Scientific skill is now producing profitable returns where twenty years ago bad management and utter ignorance on the part of those in charge of valuable mines squandered capital by the hundreds of thousands of dollars. The crude style of gold mining has also surely lasted a sufficiently long time in Quebec. But until some provision is made on the part of the Local Government by which the titles so long ago obtained can be extinguished and these areas thrown open to the advent of outside capital, there does not appear to be much chance of permanent improvement in this direction. Should the Government of Quebec acquire once more the titles to the mining rights of the Province in gold, and proclaim the districts of the Chaudière and the Ditton mining districts, with proper regulations as to title, size of claim, etc., there is not the slightest doubt that capital, to almost any desired amount, would pour in for the development of this great industry.

The mining industries of Quebec are but in their infancy. No one can say to what enormous proportions they may in the next twenty years extend. Foreign capital is awaiting investment to-day in many lines, but is restrained from enter-

ing, in some cases by the unfavourable conditions which are known to prevail. Surely the time is not far distant when these conditions will be changed, and when the gold mines of Ditton and the Chaudière, freed from the incubus that has so long stifled their development, will be teeming with a mining population whose labours will be properly directed, and whose rewards will be sure. May the happy time come right speedily.

### THE CANADIAN PHOSPHATE INDUSTRY.

THE use of animal and vegetable substances for purposes of fertilization is as old as the history of agriculture, but it was only in 1840 that the great German chemist, Liebig, pointed out that mineral substances might be made available for plant food by treating them with sulphuric acid. The acid is supposed to effect a very fine subdivision of the mineral particles, thus permitting their absorption by the plant. This discovery gave an impetus to the search for minerals containing those substances that had been proved to promote vegetable growth, and which had been discovered by chemical analysis to be component parts of plants and to be present in the soil. As it was evident that the plant extracted these substances from the soil, it was clear that the soil must be replenished or it would become barren. One of the most important of these elements is phosphoric acid, of which every average soil contains about 68.6 lbs. to the acre. As every net ton of wheat contains about 16 lbs. of phosphoric acid, the supply of this element in one acre of soil would be exhausted by the production of 4.16 tons of wheat, and in order to preserve the fertility of the soil this expenditure must be restored to it.

The mineral known as apatite contains in its purest form, according to the analysis of Prof. Chapman, 92 26 per cent. of phosphate of lime, which is equivalent to 42 26 per cent. of phosphoric acid. The existence of this mineral in Canada had been casually reported by explorers, and in 1829 the occurrence of Apatite near the Lievres River, in the Province of Quebec, was mentioned by Lieut. Ingall, of the 15th Regiment. In 1847 Dr. T. Sterry Hunt reported its existence in North Burgess, Ontario, and in 1860 the first attempt was made to produce it for commercial purposes. The first cargo of phosphate was lost at sea, and subsequent shipments to England did not meet with favor owing to its hardness and the presence of fluoric acid, which proved injurious to the workmen employed in its manufacture into superphosphate. But experience gradually overcame these difficulties, and Canadian Phosphate of Lime, or Apatite, is now recognized as the richest available source of phosphoric acid, and all that can be produced is readily sold in the markets of the United Kingdom and Germany; phosphate of 80 per cent. quality being worth at present (1889) about twenty-two dollars per ton at Montreal.

The use of phosphate is rapidly increasing as agricultural education spreads; and there appears to be a certainty of an ever growing demand. The imports of phosphate into the United Kingdom in 1887 were 283,415 tons, as stated by Mr. Herman Voss. The annual product of Carolina and Florida now exceeds half a million tons, and quantities are produced in France, Belgium, Spain, and the West Indies.

The phosphate deposits of Canada, which so far have been worked, are found in Ottawa County, in the Province of Quebec, and in Ontario in the Counties of Lanark, Leeds, Frontenac and Renfrew. The first mining was done in the Township of North Burgess, Lanark County, and about the year 1863 extensive investments

were made in lands in that township, near the Rideau Canal, as high as \$300 per acre having in some cases been paid. In 1872 mining was begun on the Lievres River and gradually increased until 1880, when English and American capitalists embarked in the industry and prosecuted work on a large scale with the aid of steam machinery. Previous to this time hand labour only was employed, and a good proportion of the output was obtained by farmers, who discovered the mineral on their lands and worked at it in a desultory manner as attention to their farm duties permitted. Organized companies employing from 100 to 150 men, with the aid of drills, hoists and pumps, worked by steam or compressed air, now put a different face upon the industry. Four of these companies sustained annual outputs of from three to eight thousand tons each, and the total yearly production rose to nearly thirty thousand tons. Transportation from the mines to the river bank was performed by means of tramways, and barges and steamboats were placed upon the Lievres River. A branch line was built by the Canadian Pacific Railway to the landing place of the barges at Buckingham, and by these means cheap transit was afforded to the ship at Montreal. The mines in Templeton, Wakefield and Hull avail of barge freight on the Ottawa River at equally low rates, so that the transport from the pit mouth to the ship's side has not usually exceeded \$3 per ton, and has sometimes been as low as \$2

The greater portion of the phosphate production of Canada has been latterly obtained from Ottawa County, mainly from the Lievres River and Templeton districts. In this region the mineral has been found in occasional large bunches or else occurring in irregular streaks through a mass of rock, so that by the process of quarrying with steam drills a great amount of rock can be moved from which more or less phosphate can be obtained. In Ontario the deposits are often found in distinct veins in the midst of barren rock, and it is usually found more profitable to work by hand drilling in a smaller compass than is possible with machinery; and though the output may be smaller by this method, there is a greater probability of the persistence of the seams. These veins have, in some cases, been traced for upwards of a mile and are found to be continuous in depth as far as explored. The deepest workings so far have been to a depth of 200 feet in Ontario, and 650 feet in Ottawa County. But though persistent in depth, the width of the seam is very variable. Dr. Hunt says, "The thickness of the bedded masses of apatite may be said to vary from one foot to three or four feet, though not unfrequently expanding to eight or ten feet, or more; and sometimes contracting to a few inches, the same layer being subject to considerable variations. When the vein narrows there is often found to be a compensatory widening, just, as has been said, may be observed when two slices of bread thickly buttered are placed together and subjected to unequal pressure. In that case there will be regions where butter abounds and spaces that possess very little. This irregularity of phosphate deposits has proved very discouraging to those working in a small way and confining their efforts to a single vein, whereas those who work a number of deposits are more likely to secure a paying result; for when one seam is pinching another will be widening, and the average result may be good. An Ontario farmer, discouraged by the vagaries of the vein of apatite that he had endeavoured to follow, upon being

asked his opinion of phosphate mining replied: "It's broad, it's narrow, it's deep, it's shallow, it's long, it's short, it's here, it's there, you see it and you don't see it, it appears, and it disappears, you've got it and you have'nt got it, it's a confounded nuisance and I won't have a darned thing to do with it." But similar remarks might be made of nearly all mineral veins; and success in working them is only gained by a careful adaptation of means to circumstances, and a combination of intelligence with economical effort.

The Apatite occurs usually in connection with pyroxene, lime or mica, and sometimes there occurs a grand mixture of all four, with iron pyrites, hornblende or feldspar added. One miner was fond of boasting that he had 23 minerals in one pit, which he called "the Old Trusty." While the apatite itself is usually of a uniform high grade, the quality of the cargo shipments depends upon the care with which the impurities are separated; and analyses vary from 88 to 65 per cent. Sometimes iron pyrites and mica are so disseminated through the Apatite that separation by handcobbing is impossible. Mills have been erected at Buckingham for the purpose of grinding and separating this low grade ore; and by a system of fanning, screening and hand-picking, a good grade of phosphate is saved that was formerly wasted. The Apatite is usually of a green color, but varies in shades between white and red. It sometimes occurs with a red feldspar so similar in color that its separation is difficult, and again, the greenish pyroxene may be mistaken for it. In the early history of the industry, a cargo lot of of pyroxene was actually forwarded to England in mistake for phosphate, and the unfortunate shipper was astounded by a draft for freight and charges, accompanied by a chemist's certificate, saying, "there is dirt enough in this country without importing any from across the Atlantic."

The large profits, as in most mining industries, have fallen rather to the land speculator than to the mine operator. One block of about 1,600 acres purchased from the Government for less than \$5,000 was sold for \$16,000, then resold in two portions for \$160,000, one of which was afterwards "capitalized" in a stock company at \$450,000. Another property of 100 acres, bought at sheriff's sale for \$15, was finally sold for \$125,000 in cash. A few parties have made large profits for a time from legitimate mining, and many have increased their incomes substantially by judicious work on a small scale. It is found by experience that the phosphate mining industry does not often offer a large speculative profit, and will not bear excessive capitalization, nor extravagant methods of operation; but it promises a fair commercial return to those who make a wise selection of lands, exercise intelligent methods of work, and practice judicious economy. A very great benefit has been conferred upon the country by this industry, and during the years in which it has been actively prosecuted, it has occasioned an expenditure in Canada of at least four million dollars, all of which has inured to the benefit of the working people. If in some cases investors have failed to get a satisfactory return, they can have the consolation of knowing that the money has been spent in wages for poor people, and has always had a chance of bringing in a large recompense; for he who mines gambles with nature and sometimes wins great prizes and sometimes gets nothing. But the money is not "thrown into the ground" when scattered among hardy wage-earners. In some cases while working phosphate,

deposits of mica, feldspar, plumbago, copper, asbestos and iron have been found, and now and then a gleam of gold excites and encourages the worker.

A question which bears with great importance upon the phosphate industry is, whether Apatite in its crude state is effective as a fertilizer. The usual method of treatment is to grind it and mix it with an equal quantity of sulphuric acid, by which it becomes superphosphate and is used as the basis for all manufactured fertilizers. By this treatment it becomes soluble in water, and thus is more readily available for plant food. But many chemists state that after being placed in the soil the superphosphate reverts and becomes insoluble again, so that all the expense is gone to for a few hours or day's benefit, or, even if it continues soluble, a great portion is washed into the sub-soil or carried away by the rains; whereas, if very finely ground and placed in the soil, the acids of the earth and plants gradually act upon it and make it serviceable by degrees, so that in the end it confers a greater benefit. A great deal of testimony has been obtained in favor of the value of the crude phosphate, especially when used in connection with stable manure; and, if this fact can be established, it will secure to the farmer a reduction of one-half of the cost of fertilizers and will enormously increase the use of phosphates, as, apart from the lessened expense, people feel more confidence in the use of a natural product than they do in a manufactured article, owing to the suspicion of adulteration that unfortunately has been warranted by experience.

The question of the origin of Apatite has long vexed the minds of geologists, some of them favoring the theory of its having been ejected from below by volcanic forces, others favoring the idea that it has been deposited by water, while others think that it has been formed in its present position by extraction from the surrounding rocks. Dr. R. A. F. Penrose, Jr., in his monograph on phosphates, published by the U. S. Geological Survey, after long examination of the Canadian apatite veins, inclines to the latter opinion. The surrounding "mother rocks" are found, more or less, to contain phosphate of lime disseminated throughout the mass, and it is probable that, when in a soft condition, under the influence of superheated steam and other igneous or chemical forces, the phosphate has been collected in masses in the veins. There are some seams on the other hand so regular in form as to favor the theory that these are sedimentary deposits. The great variety of the modes of occurrence suggests the possibility that all the theorists are right and that formations have taken place in every imaginable manner.

The mining of phosphate has been limited to accessible regions, and it is known to exist in districts where the expense of transportation now prevents its production. The Locks now nearly completed on the Lievres River will give access to a few more properties that have been kept in abeyance waiting better facilities for access and egress, and the Gatineau Valley Railway now opens a large region where phosphate "shows" abound. Prof. B. J. Harrington, who examined the pyroxene belt upon which the mines of the Canadian Phosphate Co., the Phosphate of Lime Co., the General Phosphate Corporation and the Anglo-Canadian Phosphate Co. are situated, and which has been the most productive region in Canada, states that this belt stretches away in a northerly direction, and good deposits of phosphate are likely to be found

in it. The Gatineau Valley Railway will strike this belt and afford excellent facilities for mining operations in what is at present an almost unexplored region.

In the Haliburton district, north of Peterborough, Ontario, many surface shows of Apatite have been found, and an effort is being made to develop the deposits. Other productive regions will doubtless be found, and the progress of invention will enable many deposits to be worked which are now too much mixed with impurities to be separated profitably by present methods. Processes have already been invented, and to some extent applied in Europe, by which the phosphate is talen into solution by acid, and then precipitated in a pure state. If this can be done cheaply, the lower grade ores could be pulverized and treated in this way and the profit derived from it would turn the scale in favour of many a property which now fails to pay because it can only use its high grade product, which is not plentiful enough to bear the whole burden of earning a profit. The perfection of this invention, which is certain to come ere long, will greatly aid and stimulate the Canadian phosphate industry.

The world must have phosphate; Canada possesses the highest quality known, scattered over a wide area; human ingenuity will surely devise means to make these deposits available for the world's needs. Even though at present there may in some cases be disappointment in the results of phosphate enterprises, as there will be in all mining ventures, we may feel assured that a great and prosperous future awaits the Canadian industry, and that it is destined to fulfil an important part in the economic development of the country. As the farming community becomes more educated they will awaken to the means of wealth that they now heedlessly allow to pass their very doors, going to enrich lands across the sea, while their own impoverished fields are crying out for the sustenance that phosphate would impart. An important duty rests upon the Agricultural Departments of Government and Agricultural Societies to spread this information. The older portions of Canada, which formerly raised vast quantities of grain, have been allowed literally "to go to grass," but the knowledge of the use of mineral manures rightly applied will redeem the land from barrenness. To secure this result by mining Apatite, preparing the phosphate of lime for use, educating the farmer to a sense of its value, and stimulating him to the enterprise of applying the knowledge practically for the benefit of his lands, is a mission that will not only prove profitable as a business undertaking, but is one that would fully satisfy the moral and benevolent feelings of the philanthropist; for, as Dean Swift has said: "That whoever could make two ears of corn or two blades of grass to grow upon a spot of ground where only one grew before, would deserve better of mankind, and do more essential service to his country, than the whole race of politicians put together."

## THE ASBESTOS INDUSTRY OF THE PROVINCE OF QUEBEC.

HERE is probably no mining interest in Canada that has shown such marked progress, or that gives such promise of profitable and constant returns, as that of the peculiar mineral asbestos. Although of comparatively recent date, the many uses to which its manufacture has been applied have increased so rapidly that it is with difficulty that the production can keep pace with the present demand, although the output from the Canadian mines has increased one hundredfold in the The word is derived from the Greek, and signifies inconsumable or unquenchable, and this property was known to the Ancients many hundred years ago. The term asbestos is at the present day applied to minerals which differ very considerably in their mode of occurrence and composition. That which was first known as the asbestos of the Ancients is a variety of the hornblende family, and allied to tremolite, actinolite, etc. It consists of fine, somewhat elastic fibres, varying in color from almost pure white to greyish and greenish tints, and in length at times nearly or quite two feet, with a soft silky aspect, looking very much, in fine specimens, like floss silk itself. In the flame of the blow-pipe, the mineral is but little acted upon, although after being exposed for some time to long continued heat the fibre loses tenacity, and becomes brittle, or even sandy to the touch. It can be spun like cotton and woven into cloth, and can be manufactured into a great variety of substances, such as fire proof curtains, wallpaper, suits of clothing, millboard, rope and steam packing of various kinds. It is of special value for the last purpose, owing to its entire non-conductivity of heat and indestructibility when in the case of the severe work it has to stand in connection with marine and other engines it is exposed to long and constant wear; in this respect far exceeding any material heretofore employed for this purpose. It has, however, been found of almost too slight consistency to possess great value for textile purposes by itself, but this has been overcome by combining the spun fibres of the mineral with threads of cotton or flax, and in the museum of the Canadian Mining Review at Ottawa, can now be seen a complete suit of clothing, from helmet to shoes, such as is supplied to the firemen of Paris and other cities on the Continent, dressed with which a man can walk with almost absolute impunity into the hottest flames. The face in this case is protected by a very fine wire gauze which enables the wearer to see dimly, and to respire as well as the dense atmosphere which he has to penetrate will permit. Besides the true asbestos of commerce, other varieties-known as mountain cork, mountain leather and mountain wood-are met with, but these have not yet been found adapted for use in the arts or manufactures, or at least not to any very great extent.

The mineral which is produced in Canada at the present day under the head of asbestos, is in reality not asbestos proper, but a form of serpentine called chrysotile.

This occurs in veins in certain portions of the great belt of serpentine rocks of the Eastern Townships of Quebec, though in the serpentines of the Laurentian also this mineral is found in small veins, but not as yet in a quantity to be economically available, though subsequent exploration in this direction may disclose workable deposits there as well. In the Laurentian rocks of certain areas, however, the variety actinolite sometimes forms hilly masses of considerable size, which has been mined for several years, and while, not as yet found to be suited for the manufacture of millboard and the finer qualities of steam packing, answers admirably for cements, paints, etc., in the same way as the tremolite of the State of New York; these deposits of actinolite are therefore highly important, and will without doubt increase rapidly in value.

Although of such recent date, the Eastern Townships asbestos, for the name may as well be retained, has now a world-wide reputation, and is shipped in large quantities to the various countries in Europe, England, Italy, Germany and Belgium, and to the United States also, and of the many firms now engaged in its manufacture, the greater portion draw the bulk of their raw material from a small area in Eastern Quebec; the Italian mines, from which the asbestos was formerly obtained, being worked with far greater difficulty than those in Canada, while the supply of the mineral is much more uncertain, and although for certain special lines the Italian may be more valuable than the Canadian, the latter has been found of sufficient value for most purposes so as to almost entirely supplant the former, even with those firms who control the output of the Italian mineral, a fact evidenced by the purchase of a Canadian property by the United Asbestos Company, of London, England.

Although asbestos was known at many points in Eastern Quebec more than thirty years ago, and was exhibited at the International Exhibition in London in 1862, no attempt was made to work the mineral for some years. The credit of the discovery of the Thetford area is probably due to a French-Canadian named Fecteau, and following up his discovery certain areas were secured from the Government by private parties. The true value of the mineral was not at first recognized, and in the first year of mining operations (1878) only 50 tons were taken out, for which a ready sale was not at first obtained. The importance of the discovery was, however, speedily ascertained, and new companies obtained tracts of rocky land in the townships of Thetford and Coleraine, and began the work of exploration and mining. Had the Government of Quebec at that day been in possession of the requisite information regarding its mineral lands, it is very probable that the thousands of acres which rapidly changed hands in that section of the Province would have brought in much greater returns than the usual Government rate. Curiously enough, however, though the areas of the serpentine in the townships of Thetford, Coleraine, Ireland and Wolfestown are very extensive, the portions in which the mineral asbestos is found are comparatively rare, and the mining, though now prosecuted for nearly a dozen years, is practically confined to two small sections about four miles apart. The first, and as yet the most important of these, is a small mound near the Thetford station on the Quebec Central Railway, which rises about 80 to 90 feet above the track; the other, the bold ridge of brownish-looking rock to the south-east of Black Lake station, which assumes much greater prominence, and probably has an elevation of 650 to 700 feet above the railway at this point. It must, however, be said in regard to some of the

areas of serpentine that lack of sufficient exposures, owing to soil and forest growth, prevents in many cases a careful search, but in other portions where the bare rock is well exposed, as on the great ridge of Ireland and Wolfestown, as well as much of that towards Lakes Caribou and Little St. Francis, much of the rock has a hard reddishbrown weathered surface which does not promise favorable results to the prospector, who from a comparatively brief experience can very generally decide, with a fair amount of assurance, whether certain areas are likely to prove of value or not as a source of supply for asbestos.

The status of the asbestos industry may be gathered from the following excerpts from an excellent review by Mr. L. A. Klein, M.E., of the American Asbestos Co. :

Thirteen incorporated companies, with an authorized capital of about three and one-half millions of dollars, of which a portion, however, is employed in the manufacturing business in England, with a number of very prominent private concerns, occupy themselves to-day with the production of asbestos and asbestos mining, and I believe that my estimate that about two and one-quarter millions of dollars are invested in the industry in Canada comes very close to the reality.

While until about four or five years ago, with one single exception, hand work, occasionally connected with horse-power hoisting, was exclusively used in asbestos mining, the leading mines are now equipped with more or less extensive plants of machinery to carry on the work.

This work consists: Firstly-Of the proper mining operations, such as the drilling, blasting, removing of the broken rock out of the pits to the dumps, hand in hand with the gathering up of the asbestos veins and transport of same to the dressing establishments or cobbing sheds.

Secondly. - The dressing or cobbing, that is, the separating of the asbestos fibre from the adhering rock and the grading of the former in different qualities, followed by packing, transport to railroad, loading, shipping and marketing. It may not be unwise to review these different operations briefly, as the circumstances under which asbestos is produced are entirely different from nearly any other mineral or ore, and we find nearly every item which we were used to consider as a thoroughly established rule greatly changed by these circumstances.

This may be more readily understood when we consider the large amount of rock which has to be handled in comparison to the mineral, the peculiar nature of this rock, the character of the mineral, which is a fine silky fibre, and must be carefully protected from injury, and so on.

As to the drilling, hand drilling is still in existence in all the newly opened mines for prospecting work, and even in one or the other of these mines which have already reached considerable prominence. It is further nearly exclusively used for block-holing—only very recently one of the mines has introduced a small size machine drill for the purpose. It is done by three men with I inch octagon steel, and 6 to 7 lb. hammers. The average capacity is about 15 to 16 ft. a day of 10 hours, and the cost about 20c. per ft. The depth of holes seldom exceeds 4 ft. Some of the mines have lately adopted a plan of block-holing with one man only, using 34

inch steel, and 3 to 4 lbs. short-handled hammer. The capacity is thus about 8 feet for 10 hours' work and the cost only about 14 cents.

Most of the mines do their drilling, however, with steam or compressed air, 45 ft. per day of 10 hours in the former case, and from 50 to 55 feet in the latter being considered a fair day's work. The expense per foot may be set, considering the present prices for fuel, at from 7 to 8c. per foot, not including wear and tear on machinery and interest for capital involved in the buying of the necessary machinery. There are in all 7 compressors with a total of 44 drill capacity in use, 4 of them being built by the Rand Drill Company, 2 by the Ingersoll Rock Drill Company, and 1 by the Norwalk people. At present also, 44 steam drills are employed in the industry, of which, however, 11 are run by steam. About one half of all drills used are Rand's Little Giant No. 3, 3 Rand Sluggers, 5 Ingersoll 3 inch, and 12 Sergeant's—a couple or so being of other manufacture. The steel in use is 1¼ octagon and costs in the neighborhood of 10c. a pound. As a rule the drills are worked under 80 lbs. pressure to square inch. We may consider an expense of 3½ cents to the ton of broken rock as the average cost at present.

The blasting is now generally done with dualin, which contains about 35% of nitroglycerine, of which the cost is at present 20c. per lb., but which may be further reduced through the competition of a newly erected powder factory in the district. With all of the larger mines the blasting is done by electricity; still there are some which hold to the system of one-hole blasts, claiming that by this system less of the asbestos veins are smashed to small particles and scattered all over the place, therefore involving more expense to pick them up. The expense for explosives is about 3 cents to the ton of rock broken.

The next operation is the removing of the broken rock from the pits to the dumps with which the picking up of all the asbestos veins goes hand in hand. If the bottom of the pits are on the same level with the top of the dumps, the operation is simply to load the refuse rock on trucks, stone-boards, wheelbarrows, etc., and bring it by one or the other of these means to the dumps; where this is not the case, as in most of the more extensively worked mines, where pits vary in depth from about 30 to 150 feet, the rock has to be hoisted up by means of derricks. At the disposal of this industry there are at this time about 75 derricks, of which, in two cases hand, and in twelve or thirteen cases horse power is applied as a motor, the rest being steam derricks. Hand and horse derricks have of course only a right to exist where there is a comparatively small amount of rock to be handled and where the works are of a more or less exploring character only, and the first expense of putting in steam plant seems inadvisable. The steam derricks are to be distinguished in two classes, boom and cable derricks; of the latter class only two being so far in use. Boom derricks consist of a mast held by means of guys in a vertical position and turnable on its own axis, while to the foot of the mast a boom or arm is attached and suspended in a more or less horizontal position by means of ropes stretching from end of mast to end of boom. The length of the latter is generally from 40 to 50 feet, and it is clear that the working space of such a boom is limited by its length and can, economically, hardly be extended to more than say 50 feet.

The cable derricks have a mast somewhat similar to the former, but instead of a boom, a cable with a traveller on it, which cable is stretched from top of mast to some point across the pit, allowing by means of the traveller, to hoist from any point of the cable. As this may be stretched to a length of 400 and more feet the enormous advantage over boom derricks seems clear, and I have no doubt that its general introduction is only a question of time. The ropes used for hoisting are 5% to 34 incrucible cast steel, the guy ropes generally  $\frac{7}{2}$ % of an inch; the cables  $\frac{1}{2}$ 0 or  $\frac{2}{2}$ 0 steel ropes.

There are eighteen double and twenty-four single drum hoisting and winding engines employed in the industry, or a total of sixty drums. The hoisted refuse rock is placed on lorries and wheeled out on the dumps either by hand, or, where the dumps are somewhat long, by horses, and there discharged. In some of the mines, to a great advantage, self-dumping cars of a very simple construction are being used. While now nearly all the larger mines use from or sized rails, and lately, specially of the lighter sort, (19 lbs. Canadian make, at a price of \$40 per ton delivered), there are still some wooden rails with band iron top in use, which, however, with the growth of the industry, will have to be soon abandoned.

The transport of the crude asbestos to the dressing or cobbing sheds is in most cases done by the simple means of a cart and a horse, or where sheds of a more or less provisional character are placed right on the edge of the pits, carried in by hand. Where the cobbing is more concentrated in a special and permanent establishment we find rail connection for the purpose. Two of the mines, however, have a more or less systematic handling of the stuff in this state—consisting of iron self-dumping skips, which are loaded directly from the pits, whence they proceed down an inclined railroad and discharge their loads directly in the cobbing establishment. The skips are brought back by means of winding engines. The cost of the above-described operations, viz.: removing of refuse rock, hoisting, picking of asbestos and its transport to sheds, are of course somewhat influenced by the size of the veins in the respective bed rock, the heights and accessibility of the pit's face, lengths of dumps, and so on, but may with fair certainty be set at 22 cents per ton of rock handled in summer time, which figures unfortunately increase in winter time, in some cases to 35 cents, and may be accepted at 25 cents for all year round work.

The second part of the operation at the asbestos mine is the dressing, or commonly called cobbing, which comprises the freeing of the asbestos veins from rock as much as possible, (the crude asbestos in the market still contains from 15% to 40% of rock, some manufacturers even claim more than that while they are negotiating new contracts), and the grading in two, three or four different grades. This operation is as a rule done by hand by little boys, with the aid of a hammer weighing about 1½ lbs. Some of the mines, however, have partially or entirely adopted the aid of machinery, and this more particularly for the transformation of the so-called cobbing stones—i.e., larger pieces of rock with a more or less valuable asbestos vein in it, a vein, however, which did not give away from the blast, and which requires the breaking away of the adhering rock by means of powerful blows, (sledge hammers), or compression, (crushers). The first to try and solve the problem was the Scottish Canadian Asbestos

Co. Unfortunately the development of the process sustained a sudden interruption by the closing of the mines in the autumn of 1888. Their plant here consists of a 50 h. p. engine, Blake rock breaker, travelling picking tables, set of Cornish rolls, revolving screens, elevators, shakers, two large blowers, and so forth. Next the American Asbestos Co. started in to experiment in the winter of 1890-91. The main object then was to do away with the somewhat indistinguishable grade of No. 2, an object, however, which was difficult to reach, unless the fibre could have been thoroughly loosened and freed from stone. The plant consisted in the main of a Blake crusher, to which the crude asbestos is conveyed by an inclined railway, and automatically dumped in front of the crusher. The jaws of the crusher are set at 11/2 inches, the crushed stuff drops on an inclined sieve in shaking motion, which separates all the loose fibre and the dust from the larger pieces of rock and asbestos veins, the former going directly to the cleaning or grading machines, the latter dropping on a revolving picking table, where the barren rock is removed by hand to one side of the table, the asbestos veins being left on the other. At the end of the table is a receiving chute which is divided into two compartments, and into which rock and asbestos are discharged respectively. The rock drops from the chute directly into a lorry and is wheeled to the dumps, while the asbestos is conveyed either to the dry kilns, as necessary in winter time or rainy weather, or to the fine crushers for further manipulation. These latter are of unique construction, of which the object is to allow particles of a certain size and loosened fibre to go through, without being further crushed, as thereby the asbestos fibre is likely to be injured. This so reduced stuff is brought to the cleaning and grading machines, consisting mainly of a set of inclined sieves in rapid shaking motion in connection with blowers, fans, etc.-remaining unbroken stone and unloosened fibre going back to a set of still finer crushers to undergo the process again. The plant at King Bros'. mines in Thetford, which was principally erected for the extraction of asbestos out of large pieces of rock on the old dumps, -works which some years ago did not warrant the expenses of block-holing and further handlingconsists of a Blake crusher, from which the stuff is conveyed on a set of Cornish rolls with the intention of having all stone reduced to powder-from there to a revolving screen of which the object was to screen out all the dust and leave the clean fibre. This object, however, has not been fully realized, owing to the failure of the rolls to break up the rock entirely, and an additional blowing and screening plant has been put in, which produces now a very clean product of one grade. The Anglo-Canadian also runs a crusher and a set of sieves, and the Johnston's Co. has recently put in a couple of crushers to overwork the old dumps. None of the processes at their present state, however, may as yet be considered complete, the main difficulties being two:-

- 1. That, if asbestos is crushed with a considerable amount of stone together until the latter is reduced to powder—the long and most valuable asbestos fibre is partially destroyed.
- 2. If the stone is not entirely reduced before grading it is nearly impossible to free the fibre from the stone, and a large amount of waste is the result.

Besides, development of this part of the industry has to stand other very trying circumstances such as the objection a good many of the manufacturers have to buy

prepared fibre; the trouble with the Customs, which is rather inclined to classify the so prepared asbestos as manufactured, and to levy a duty of 25% of value on same, and the considerable amount of low grade waste which is found very hard to dispose of.

The cost of cobbing varies, of course, considerably, according to the quality of material. While some stuff will break from the stone very easy, other requires considerable labor; then larger veins will sooner be gathered than small ones, and while some stuff occasionally may be contracted at \$3 per ton, (this, however, never includes the manipulation of cobbing stones), others may cost as high as \$15 or \$18 and more per ton. I believe that, including the breaking of the cobbing stones, \$7 is the average cost of cobbing asbestos for a ton at the leading mines of this section.

The stuff after being graded, which is, however, in the entire discretion of every particular mine, (prices of some number 2 and number 3 last year differed about 400%), is put in bags of 100 lbs. each. Cost of bags are from 5 to 6 cents each, cost of bagging, 20 to 25 cents per ton. The cost for transport to cars and loading on this section varies from 10 to 60 cents a ton, according to distance from railroad.

To complete this part of my statement I may add that in this industry there are 40 boilers with a capacity of 1825 horse power, and about 2,000 men employed. The value of plant, that is, machinery, buildings for stores and dwelling purposes, water reservoirs, roads, etc., is estimated at \$355,000.

It may be interesting to see what the average value per ton for these last ten years has been, as this is the only measure by which we can judge the industry from a national and economic as well as a business point of view. The years 1880, 1881 and 1882 brought to the asbestos miners a price of \$65 in average, while the price per ton in 1883 reached \$72. From here we find the average price steadily decreasing, owing to the large proportions of No. 3 asbestos, until it reached the lowest point in 1887 of \$49. The respective figures are a trifle over \$65 for 1884, \$58 for 1885, \$59.75 for 1886, and, as stated before, \$49 for 1887; 1888 yielded an average of \$60; 1889, \$69.75, until 1890 brought the large figure of over \$127 as an average price for every ton of asbestos, if the statements made by the Geological Survey are correct. This enormous increase in prices was due to several circumstances, chiefly relating to the state of the European market, and in particular that at the time a number of speculators had bought and kept from the market considerable amounts of stock in expectation of a further rise, while manufacturers as well were anxious to lay in as much stock as possible, under the impression that the mines had nearly reached the limit of their capacity, and that prices would be driven to the utmost if stocks should run short. The real state of affairs transpired only when speculators tried to unload. Here a reaction set in, and while manufacturers before were very anxious to buy, they then decided to first await a settlement of the affairs. This was promptly answered by slacking down in the working of the mines.

It is clear that a mineral which has been successfully exposed to a heat of 4,500 to 5,000 degrees F., which is a nonconductor of electricity and which may be spun like cotton and flax, has merits in itself and will stand on those merits. The uses of asbestos are steadily increasing. One thing though I would like to mention with

regard to the market for crude asbestos, and that is that it seems as if the American market is now rather inclined to buy as good grades as the European, while vice versa, manufacturers on the other side of the water are taking up lower grades along with first qualities—circumstances which never prevailed before. So it seems that those two main buyers of our products—America and Europe—are coming on more even terms than ever before.

There is no doubt that the industry is still on a steady and very healthy increase, and while we may have temporarily to stand a slight reaction, things will brighten up before long. The sound judgment of those men interested in our industry will soon restore the balance between demand and production and will continue to develop the asbestos industry as wonderfully as they have done so far.

### THE HISTORY OF MINING IN ONTARIO.

T is often said that Canada is a country without a history, and there is a sense in which this is true, however unpleasant it may be to have it told us by old-world men whose countries have a history which dates back to the early centuries of the Christian era. The sister Province of Quebec can boast of annals which begin to show the rime of age, for some of them relate to stirring events which happened three and a half centuries ago. From the days of Cartier down to the days of Montcalm there is an historic period of great interest, as the pages of Parkman show. But the Province of Ontario is for the most part less than half a century out of the woods, and its first century under constitutional government is just completed. Almost the only struggle in which its people have engaged has been with Nature, but in subduing the forest and changing the face of the country into cultivated fields they have shown the possession of British pluck and intelligence no less unmistakably than their forefathers have done in enterprises which have won renown in every region of the earth. The first object of the immigrant was to provide shelter, food and clothing for himself and his family, and to this end he began with felling the forest, burning off the timber and getting the land into shape to grow cereals, roots and grasses. The country was well suited to this kind of enterprise, and the settler has been well repaid for his labors. It did not for many years occur to him that any other industry was deserving of his attention, with perhaps the single exception of utilising the trees upon his land by converting them into lumber or timber instead of burning them into ashes. But as the area of farm land was extended, as settlement increased and population grew, the need of diversity in pursuits became more obvious; one new industry after another was started, the foundations of towns and cities were laid; exchange of production was seen to be profitable, and with success in trade the natural resources of the country made fresh calls upon intelligence and capital. Its stores of minerals were hardly suspected in the early days, chiefly no doubt because the parts first settled were almost exclusively agricultural, and partly also because the settlers had little or no knowledge of minerals. The frontier counties of the River St. Lawrence, as well as those bordering upon Lake Ontario and Lake Erie, showed barely a sign of any kind of ore, except at two or three places a deposit of bog iron. It was not until settlement began to push backward towards the head waters of the rivers, and lumbermen began to explore for timber in the highlands forming the divide between Georgian Bay and the St. Lawrence and Ottawa rivers, that a knowledge was gained of the existence of Minerals in the Province. The labors of Logan, begun nearly fifty years ago, put the seal of scientific certainty upon the discoveries of the pioneers, and from his time down to the present the staff of the Geological Survey has been employed in an examination of our rock formations and in mapping them out for the guidance of

all whose employment it is to search for the precious and economic minerals. work of the Survey is far from being completed in Ontario, and many years must elapse before we can hope to have all the data gathered for a complete geological map. The area to be gone over is very extensive, little of it has been thoroughly surveyed, and there are vast tracts in which no work whatever has been done. Even in Great Britain, where eminent geologists have been employed for many years, important discoveries of coal, iron and other minerals are being made at frequent intervals in regions where their presence was never indicated by surface appearance; and if surprises of this sort occur in so small a region comparatively as Great Britain, we should not be impatient at the slow progress that is being made in Ontario. It should teach us rather the need of increased effort to cover the field; and in view of the territory which the Geological Survey is expected to cover, embracing the whole of the Dominion, it would appear to be the plain duty of the Government of Ontario to provide for a careful and detailed survey of the Province upon its own account. There is little doubt that such enterprise would be speedily rewarded by new discoveries, for it is abundantly evident that in even the best settled portions there may be treasures of great value hidden away in the bowels of the earth. Less than five years ago no one believed that there was in Ontario any clay for the making of pressed brick, and the brick used in one of the largest bank buildings in the city of Toronto was imported from Ohio at a cost of \$40 per thousand. It is now well known that clay of the most suitable quality exists in great abundance within the bounds of that city, as well as in the counties of Peel, Halton, Dufferin and Grey, and pressed brick from works near Milton and Campbellville, on the line of the Credit Valley Railway, as well as in the city of Toronto, is manufactured at a cost of only \$18 per thousand. Another product, which until very recently was unknown in Ontario, is natural gas; but during recent years borings in the counties of Essex and Welland have demonstrated that we can procure it at a moderate depth over areas many square miles in extent. During the past year also valuable discoveries of silver, antimony and asbestos have been made in the northerly townships of Frontenac, a district hitherto but little known to explorers. One location in the township of Miller yields asbestos that for length and quality of fibre is not excelled, if equalled, in America. These instances illustrate what has been said of the possibilities of discovery when the geological features of the Province have been accurately determined in detail, and it needs no argument to show the economic value of a proper survey in relation to the mining industry. That industry, it must be confessed, has as little claim to a place in the history of Ontario as the Province itself has to rank in history-using that term in its largest sense. It is almost certain that the first atttempt at mining was made in the year 1800, when a small blast furnace was erected at the falls of the Gananoque river, in the county of Leeds, for the smelting of iron ore. The supply of ore for this furnace was procured at a point several miles distant, in the township of Bastard; but the quantity was not sufficient to give a profitable result, and being of inferior quality also, the enterprise ended in complete failure. A second attempt was made at the close of the American war, on the shore of Lake Erie, in the county of Norfolk-commenced by John Mason in 1815 and brought into successful operation by Joseph Van Norman in 1822. A furnace of small capacity was

erected for the smelting of bog iron ore, found in the locality, with charcoal fuel. The ore was drawn to the furnace in waggons, and for eight or nine months in the year the daily make of pig-iron was about three tons, three tons of ore producing one ton of pig. There was, however, no sale for the pig-iron, and the whole of it was made into various kinds of castings, shipped to ports along the lake shore, and taken into the interior by teams to find a retail market. In this way the new settler was furnished with sugar kettles and potash kettles, the latter for manufacturing the only article of export for which payment was received in cash. There was little money in the country in those days, and business was carried on by the exchange of commodities. Mr. Van Norman himself is authority for the statement that what the farmers of the district had to sell was brought to the furnace and exchanged for the wares or due bills of the firm; and when the home market became overstocked the wares were shipped to Buffalo and other United States ports. But owing to the scarcity of ore and fuel the furnace was blown out in 1847, after having been in successful operation for a quarter of a century. A subsequent venture to make charcoal pig-iron with bog iron ore was undertaken by Mr. Van Norman at a point farther west in the same county, in the township of Houghton, under a contract to supply pig-iron for the manufacture of car-wheels; but it was found to lack the chilling quality of good malleable iron, and the furnace was abandoned. Several efforts have been made to smelt the magnetic ores of the Hastings district, and all have failed. The first of these was begun at Marmora about 1820, where the ore smelted was obtained from the Blairton mine. This furnace was worked at intervals by various owners, among whom was Mr. Van Norman, but the business was never successfully managed, and all the capital invested in it was sunk. Another blast-furnace was erected about the year 1836 at Madoc, to smelt ore taken from the Seymour mine. It was attended by misfortune from the beginning, due in part to the want of means and in part to a lack of knowledge of the proper way to treat hard magnetic ores. For some time a supply of charcoal could not be procured, and cordwood was used in the furnace instead. The daily product of pig-iron was, however, too small for profit with this kind of fuel, and smelting with charcoal was again resumed; but the death of one of the partners, caused by an explosion in the mine, resulted in the closing of the works. With small capital and primitive methods it was not to be expected that smelting works could be managed successfully in regions so inaccessible as Marmora and Madoc were in those days, and added to these drawbacks was the lack of experience and skill in preparing magnetic ores for the furnace. With modern plant, a practical and scientific knowledge of how to treat and mix these ores, adequate capital, facilities for cheap transportation and good business management, there is no reason to doubt that the manufacture of charcoal iron might not be as successfully carried on in Ontario as in New York, Michigan or Wisconsin. Nor is it unlikely that coke iron might also be produced economically, for coke could doubtless be laid down as cheaply on Lake Ontario ports as in Chicago or Duluth, especially if it could be imported free from a custom duty. A number of mines have been opened and worked to some extent along the lines of the Central Ontario and the Kingston & Pembroke railways, as well as at several points in the County of Lanark; and there is reason to believe that were furnaces erected at convenient points in those districts, or a good market obtained elsewhere,

they might prove to be valuable properties. Recent discoveries of large ore bodies have also been made in the country west of Port Arthur, and the ore is reported to be not only very rich but of excellent quality. Lead mines have been worked in the counties of Frontenac and Lanark and in the district of Algoma, and smelting furnaces have been erected at Kingston and near Carleton Place; but none of these undertakings have been fortunate, and mines and furnaces have been closed down. Better success has attended phosphate mining in the eastern part of the Province, chiefly in Lanark and Frontenac. Numerous veins or occurrences have been worked in these counties during the past twenty years, and phosphate of rich quality has been raised and shipped to the English markets. Discoveries of an important character have recently been made in the counties of Renfrew and Haliburton, and although phosphate has nowhere in Ontario been found in such large bodies as in Quebec it is certain that we possess it in paying quantities throughout an extensive region. Works for the manufacture of superphosphate have been established at Brockville and Smith's Falls, and at the latter town the annual product of fertilizers is now about 500 tons. Several mica mines have been worked during recent years in the eastern part of the Province, the most important of which are in Lanark and Frontenac. The Smith & Lacey mine near Syden me, in the latter county, has yielded a large quantity of amber-colored mica, some c., stals of which are seven feet square. The market for it is found in Canada, the United States, England, France and Germany. Actinolite has been found in large quantities in the county of Hastings, and a mill for preparing it has been in operation at Bridgewater for a number of years. In its crushed state, when mixed with coal tar and pitch, or asphalt, it makes an excellent material for fire-proof roofing. Talc has been discovered during the past year in the township of Grimsthorpe, the veins of which are of good size. In New York State, near Gouverneur, a profitable industry has grown up during the past ten years in grinding talc for various uses in the arts, but chiefly as a filling and weighting for paper pulp. The total quantity now used for this purpose by paper mills in the United States is said to be about 50,000 tons. The gypsum quarries of the Grand river valley, in the counties of Brant and Haldimand, have been worked for more than forty years. Mills for grinding the rock have been erected at different points, and about 6,000 tons of land plaster are manufactured annually. Within the last three or four years calcining works have been established at Paris and near Cayuga, where the manufacture of calcined plaster and alabastine is carried on. In Toronto it is manufactured into material for plastering the walls of houses, for which there is a growing demand. Reference has already been made to the existence of natural gas in the counties of Essex and Welland, and to beds of clay for the manufacture of pressed brick in the district north of the western end of Lake Ontario. It is not thought that the natural gas is to be found in very great quantity. Certainly none of the wells yet put down have proved to be "gushers" like some of those which have been bored in Pennsylvania and Ohio. But the supply appears to be ample to encourage its utilization for illuminating purposes in the towns within easy reach of it, and the opinion is confidently entertained by many that it is likely to prove as lasting as even the great wells on the other side of Lake Erie. Gas for lighting the entire length of the Welland canal might be cheaply furnished from wells

bored in the vicinity of Port Colborne; and there is no reason why it should not also be utilized for factories or smelting works on this canal. Two pipe lines have been laid down by rival companies to convey the gas to Buffalo, but the wisdom of this use of it may well be questioned. A well bored for petroleum at Port Colborne in 1867 has been yielding a small supply of gas ever since, and it was the knowledge of this fact which led to the sinking of other wells in that district for gas in 1889. In Essex it was a knowledge of the fact that the Cincinnati anticlinal crosses that country which induced parties to bore for gas there, as on that anticlinal are located some of the most productive wells in Ohio. The material for pressed brick is found in great abundance below the outcrop of Medina sandstones, along the easterly escarpment of the mountain which stretches northward from Hamilton, and also in the upper beds of the Hudson River shales in the valleys of the Don and Humber Rivers. The brick is of excellent quality and color, and promises to come into extensive use for buildings of the better class. The salt beds of western Ontario cover an area of perhaps 2,000 square miles, embracing the counties of Lambton and Huron, and portions of Bruce, Middlesex and Kent and perhaps the whole of Essex. They were first discovered in 1865, at Goderich, in boring for petroleum, and since that time wells have been sunk at Clinton, Seaforth, Brussels, Blyth, Wingham, Kincardine, Port Franks, Exeter, Courtright, Windsor, and other places. In Kincardine the upper bed is reached at about 900 feet from the surface; in Goderich at 1,000 feet; in Courtright at 1,600 feet; and in Marine City, on the Michigan side of the St. Clair River, at 1,675 feet, thus showing a regular dip of the formation southward. But a well drilled at Windsor in November (1892) struck salt at a little over 1,100 feet, thus showing that apparently the deepest portion of the ancient sea-bed has been crossed. The thickness of the bed there is 40 feet. The beds are usually three in number, with an aggregate thickness of about 100 feet, and the salt is of the best quality. The annual product is about 60,000 tons, but the wells in operation have a capacity for at least five times that amount. Their market is limited to Ontario and the Northwest, as owing to the free entry of salt they are unable to compete in the Lower Provinces with English salt brought over at a nominal charge for freight. There are three areas in Ontario from which petroleum has been obtained, Petrolia and Oil Springs in the County of Lambton, and Bothwell in the County of Kent. The two former only are being worked; the latter was abandoned a quarter of a century ago, having been operated from 1860 to 1865. The existence of petroleum was known in those districts at an early period of their settlement, from its oozing out in springs, or along the banks of streams; but it was not until 1859 or 1860 that attempts to utilise it were made by sinking surface wells to a depth of 50 or 60 feet, and allowing the petroleum to collect therein. It was not until 1861 that wells were bored into the rock at Oil Springs, and then some extraordinary results were obtained. In the winter of 1861-62 flowing wells were struck which produced in some cases thousands of barrels daily. At one time there were about twenty of these flowing wells, and hardly a pump was operated. But in the course of two years they ceased to flow, and thereafter the petroleum produced at Oil Springs was raised with pumps. In 1865 the Petrolia region was opened, and in one locality flowing wells were struck which yielded for several months at the rate of 400 barrels per day.

But gradually the flow subsided, and since 1867 almost the whole of the petroleum at Oil Springs and Petrolia has been lifted with pumps, the yield gradually diminishing until at present it does not average more than half a barrel per day for each of the 4,000 wells in operation. The total yearly output of the Petrolia and Oil Springs territories is about 600,000 barrels of crude, almost all of which is now distilled at Petrolia. Formerly London was the centre of the oil-refining industry in Ontario, but experience has shown that the business can be more successfully managed where the crude oil is produced. Gold has been found in a number of localities in Ontario, but chiefly in the county of Hastings, in East Algoma and on Lake of the Woods. Numerous gold-bearing veins were discovered in Hastings more than a quarter of a century ago, and they were worked after a fashion for several years; but although the gold is believed to exist in paying quantities the methods of extracting it from the ore heretofore only resulted in loss and failure. A large amount of capital has been sunk at the Deloro gold mills, near Marmora, where the chlorination process has been tried. During the past year (1892) two or three companies have been organized and operations have been begun which appear to promise success; but the value of a new method of treating gold ore cannot be proven in a day. Of the Algoma and Lake of the Woods locations nothing can be definitely asserted, excepting that rich specimens have been obtained from them. None of the properties have yet been developed to a satisfactory extent, but in Lake of the Woods several plants have been set up in the latter part of the past year (1892). The reduction works erected at Rat Portage ended disastrously for those who were concerned in it, but this is an experience common to all mining districts. The silver veins of the Lake Superior region give promise of far better things. The Silver Islet vein, discovered in 1868 and sunk upon to a depth of 1,260 feet, has yielded ore to the value of \$3,000,000, and it is probable that the mine might be working yet but for the mistakes which characterized its management. Several other properties have been operated in the vicinity of Port Arthur. The mines which are being worked at present are situated between Rabbit Mountain and Whitefish Lake, south-west of Port Arthur, the first discovery of silver in this district having been made in 1882. The veins are found in the black shales of the Animikie formation, in widths ranging from two to six feet, and at several mines they have yielded large quantities of silver. The greater number of the properties are owned by American companies, but English capital is also being invested, and more is likely to follow in the near future. The history of copper mining in the Province is almost of a piece with that of iron mining; it is a record of failures. At Bruce Mines, at Mamainse and on Michipicoten Island operations were carried on many years ago, with varying success. At the two latter places capital was wasted under bad management, and but little ore was raised. The Bruce Mines locations were opened about the year 1854, and work continued upon them down to 1876. The ore was moderately rich, and had the business been carefully managed and economic methods used the enterprise would no doubt have succeeded fairly well. The total product of those mines is variously computed at from \$3,000,000 to \$7,000,000; but however much the ore realized in the market it seems to be certain that the cost of production was a still greater figure. Labour was dear and uncertain; scarcely any labor-saving machinery was employed; transportation was a heavy charge;

the price of copper was steadily falling; and altogether circumstances were adverse to mining operations in a frontier region thirty years ago. With the railway facilities which we now have, with rock drills and dynamite, and all the modern machinery of well equipped mines, the issue would no doubt have been different. During the seasons of 1891 and 1892 development work has been carried on upon the Sand Bay and Pancake locations on Point Mamainse and the prospects are claimed to be very bright. Several thousand feet of borings have been made with a diamond drill on five distinct veins and on a conglomerate bed, the cores of which show rich native copper. One shaft was sunk upon a contact vein to a depth of 32 feet during the past summer, and 1,600 lbs. of the ore was tested at the St. Louis testing and sampling works, the assay of which gave nearly 23 per cent. copper. Machinery and supplies have been sent in to sink the shaft to 500 feet. Another promising property is being opened up in the county of Peterborough. The discovery a few years ago of extensive ore ranges in the country north of Georgian Bay carrying nickel and copper, and especially in the vicinity of Sudbury, has given a new and strong impulse to the mining industry of the Province. The first mine at Sudbury was opened only five years ago, and now four powerful companies are operating there, taking out and smelting about part of the world are there such valuable nickel mines as here, and the results of recent experiments in metallurgy have so satisfactorily demonstrated the utility of this metal that we may with confidence regard the Sudbury region as one of the most promising of all the mining regions of Canada, if not of the world.

A. BLUE.

TORONTO.

### THE SILVER INDUSTRIES OF ALGOMA.

SILVER has been found in greater or less quantities in the mineral veins here and there throughout the District of Algoma, from the Sudbury section on the east to the Lake of the Woods on the west—a stretch of over 850 miles. But for all practical purposes, the Thunder Bay locality includes all the real producing silver mines of the district up to the present, although there are many places outside that show promising silver-bearing veins, more especially those that carry argentiferous galena and zinc-blende.

#### ASSOCIATION OF THE SILVER ..

Silver has been found in several places in combination with bismuth. On one occasion, about twenty years ago; considerable excitement was created about a discovery of bismuth rich in silver in a quartz vein in the Archean rocks about six miles to the north of Thunder Bay. Fine specimens were taken out, and the locations surveyed, by Silver Islet parties, who, after a short test, gave it up.

At another place below Sault Ste. Marie, near Echo Lake, a large mass of native bismuth rich in silver was found loose in the ground, about thirty years ago. Mr. T. W. Herrick, P.L.S., had large samples of it in his office in Toronto, and presented me with a specimen in 1867. He told me then that he and other parties had spent considerable time in searching the locality for the deposit from which it was derived, but failed to find it. It is quite probable that valuable deposits of this kind will yet be found in the district.

Silver has been found with nickel in promising quantities outside of the Thunder Bay locality. Sir William Logan mentions a promising vein of the silicate of nickel inclosed in a soft bed of amygdaloid, near North Bay, on Michipicoten Island, through which native silver and copper in small grains are thickly distributed. The test of a sample given shows, in 100 parts, silver, 2.35; copper, 18.51, and oxide of nickel, 20.85. Some mining was done on the lode, but it has not as yet led to success.

Silver in the native state is very often found with the native copper, and sometimes with the sulphurets of copper in the Keweenian rocks along the coast and on the islands of Lake Superior; as on St. Ignace Island, Simpson Island, Copper Island, Michipicoten Island, and at Mamainse, etc. But in no place does it appear to have been found in remunerative quantities. In the great copper mines of the south shore, in the same formation, native silver, in comparatively small masses, is common in association with the native copper. Sometimes it is enclosed within the solid copper, but more often attached to it. One of these masses of pure silver that was found at the National mine about 1862, weighed over 100 pounds.

The silver is associated with gold in the gold mines of the Lake of the Woods, in those west of Thunder Bay, at Jack Fish Lake, the Huronian, and on the Seine

River, the Osinawe gold veins, etc.; in those east of Nepigon Bay, viz: Jack Fish Bay, Heron Bay, Mocan gold veins, etc.; in the Ophir Gold Mine, north of the Bruce Mines; in the Vermilion Gold Mine near Sudbury; in the gold lodes in the vicinity of Lake Wahnapitae, and at other places. In some of these the silver forms an important part, as in the Huronian Mine, where it is 1 to 3 with the gold in value. In the Heron Bay Mine it is about 1 to 1, or about \$70 silver to \$70 gold to the ton, as I was told by the assayer, Mr. McDermott, who tested the ores. I have been in all these localities, and the enclosing rocks of the veins are the green schists and diorites of the Huronian series in all except the Jack Fish Bay gold vein, which intersects intrusive syenite that lies within the Huronian strata.

Outside of the Thunder Bay locality argentiferous galena and zincblende veins also are known, which may be classed as silver veins, although none of them has yet proved a paying mine. Of these I may mention the Jack Fish Bay silver location, K 115, the Elgin Silver Mine, which was worked off and on for several years by a party of mining men from the vicinity of St. Thomas, Ont. The vein is unusually flat and traverses micaceous schists which are overlaid by granite. It yielded fair samples of argentiferous ores, including native silver and glance, during operations, which finally closed about five years ago. According to Mr. John Dickie, the manager, some of the ores gave as high as \$700 in silver and \$100 in gold, to the ton (as given in the Royal Commission Report, 1890.) The Little Pic silver vein on V 49 lies about one and a half miles back from McKellar Harbor. It bears W. N.-W., cutting the highly inclined Huronian strata at a small angle, and carries argentiferous galena and zincblende, with small quantities of native silver and glance, in a gangue of bitter spar. I was in charge sinking a shaft on this vein in 1876. A depth of over 80 feet was reached with little change in the character of the ore, which change was for the better. Still, the quantity of ore in the excavation made was too small to pay for working. Portions of the ore tested yielded silver \$5, \$13, \$17, \$34, and as high as \$200 to the ton. This vein is traceable along the surface for about three miles.

The Steel River vein on locations V 3, V 4 and V 5, opposite the Slate Islands, is in the same rock formation—the Huronian—and carries argentiferous ores similar to those in the Little Pic vein. The vein on locations I and 2, near the eastern entrance into Nepigon Bay, yielded a rich bunch of argentiferous ores.

At the time of the Otter Head tin excitement in 1872 I examined promising spar veins on the coast near Julia River, eastward of Otter Head. There are three or four veins here near together and striking inland. They are similar in kind to those above mentioned, holding argentiferous zincblende and galena, and traverse the green Huronian strata. I may mention also, the Victoria and Cascade mines near Gordon River below Sault Ste. Marie, as the vein and the enclosing rock seem here also to be of similar character. I have not examined them myself, but I have seen samples of the ores and of the rock. Dr. Bell, in the Royal Commission Report, gives a value of a few ounces to 168, in silver, to the ton. They were developed by mining for some years, and concentrating mills operated on them. I see by Mr. Ingall's report that work ceased on the former in 1884, and on the latter in 1885. There are galena veins in the vicinity of Sudbury, etc. It is quite probable that some of these argentiferous lead and zinc veins above referred to will, if developed, become

paying silver mines, or at least that veins of the kind will yet be found in these and other localities that will pay; the character of the ore is good—all that is required is quantity.

What I wish to note in this connection is: 1st. That in these silver-bearing veins, the silver is associated or in combination with the ores of the inferior metals, lead, zinc, iron, etc., and that the veins lie within the greenish Huronian strata (of course the lead veins of Black Bay and Mamainse are not included in this class). 2nd. That the gold veins of the district also are found in similar Huronian strata; that the gold in them is associated with ores of the inferior metals, and in some places with platinum as at the Vermilion Mine, and that it is always in combination with silver, and occasionally with tellurium, etc., as at the Huronian Mine. 3rd. That the Huronian belt areas in which the gold class of veins prevail, and in which the silver class of veins is absent or at least rare, lie back from the coast of Lake Superior, as the Jack Fish Lake, Seine River and Lake of the Woods areas, etc. 4th. That in the Huronian belt areas along the coast, the silver class of veins prevail, viz., the Little Pic, Steel River, Three A veins, etc.; and rarely the gold class, viz., the Mocan and Heron Bay veins, etc. The Heron Bay veins seem to belong to the silver as much as to the gold class, as the two metals are about equally represented in the ore. 5th. That these coast areas referred to, in which the silver class of veins prevail, strike on their westward course, beneath the flat-lying Animikie beds of Thunder Bay, the formation and locality in which are the principal silver mines of the district.

#### THE THUNDER BAY LOCALITY:

As above stated, the past and present producing silver mines of the district are in the Thunder Bay locality. All the principal silver veins here are in the Animikie rock formation, with a few exceptions. One of these is the well known Three A silver mine near Silver Harbor. This vein traverses the green schists and diorites of the Huronian series (Archean). Few, if any, of the mines in Thunder Bay have produced finer samples of silver than has this mine. It was worked off and on from 1870 to 1874, and a depth of about 150 feet was reached. The rich ore is in bunches through the vein, not very large nor plentiful as far as the development went; still, the general conditions are favorable for a good mine. According to Mr. W. M. Curtis, as shown by Mr. Ingall, the amount of silver extracted was only \$2,000. The Point Porphyry vein is another that shows ores rich in silver. It lies eastward, and only five to six miles from Silver Islet. Here it intersects the Siver Islet diorite dyke and the Keweenian or upper portions of the Nepigon formation which overlies the Animikie rocks. The vein was mined about eight years ago to a depth of about fourteen feet with favorable results, showing a considerable amount of metallic arsenic, rich in silver, and in places well filled with grains of native silver. This test was made near the lake and the operators were much troubled with water. Subsequently a 60 feet shaft was sunk on higher ground on another vein that was expected to strike into the first a short distance down-as I was told by Captain Thos. Tretheway, who was in charge of the work. This latter shaft was sunk about two years ago, but work was stopped before a junction was reached by reason of financial difficulties.

There are other promising silver veins along the north-western fringe of the Animikie which runs along near White Fish River, about three miles to the north of White Fish Lake. I partially examined a number of these locations along here, or veins bear westerly and intersect Archean syenites with some mixed schists, but in places the lower silicious beds of the Animikie rocks butt against the vein on the south side, indicating a fault along the vein. Shafts were sunk at each of these mines 25 to 40 feet deep, showing a lot of low grade ore on the dump piles. The veins are well defined, four to eight feet wide, consisting of quartz and spar with iron and copper pyrites, and some zincblende and galena with a little argentite and native silver. The mines were idle when I was there last winter, and the richer ores found had been taken away with the exception of a few small pieces. No stamp or concentrating mills have been erected, nor, as far as I could learn, has there been proper sampling made of the ore to find out its value. I could not help thinking from the appearances that it would be strange if there are not places along the Star and Gopher vein that would pay to work. The success of these mines, or of any of them, would greatly encourage mining men to follow the veins that show silver in the upper division, or clay slates of the Animikie, down through the unfavorable lower division into the underlying Archean rocks, particularly in the case of the veins along the Western Silver Belt, as the depth to the Archean rocks there is not great as will be shown further on. These exceptions show that the rich silver ores are not exclusively confined to the Animikie rocks in Thunder Bay, and that they may exist in the veins in the other formation in the Thunder Bay locality in large quantities. Dr. Bell, however, expressed the probability that, "The enrichment of the 3A vein may have been due to the infiltration downwards of the silver from Animikie rocks, which once covered this spot as they still do the immediate vicinity, but which have since been carried away by denudation." This may be the true explanation of the derivation of the silver. I have often thought of it, but have always seen difficulties in the way, for if the silver has been so derived, the infiltration would have to pass down through the lower silicious division of the Animikie rocks (which is nowhere known to show rich bunches of silver like these in 3A) before reaching the Archean, the enclosing rocks of Again if the trappean or other beds of the Animikie were the source of the silver in these veins, I would expect to find the silver more evenly distributed among the veins within the Animikie area. We find on the contrary a great central belt about 15 miles wide, with the veins within showing little or no silver, although in it the supposed favourable beds of trap and clay slate are plentifully exposed, while belts on either side with widt of from two to three miles, viz., the Western Silver Belt and the Coast Silver Belt, with veins here and there along them, show rich silver ores in greater or less quantities. The three belts in their course across the Animikie rocks apparently conform in strike with the Huronian belt areas along the coast, in which the silver class of veins prevails, and which on their western prolongation (as above mentioned), would strike beneath these Thunder Bay Animikie rocks.

What I have called the Western Silver Belt extends in a comparatively straight line, with a width of two to three miles, from Lambert Island, Thunder Bay, on a south-westerly course through the siver mines, viz.—Beck (Silver Harbor), Three A,

Thunder Bay, Shuniah (Duncan), Lily of the Valley; Rabbit Mountain, Beaver, Badger, Palisade, Silver Mountain, Silver Glance, etc., and on past Arrow Lake to the American Boundary, a stretch of about 80 miles. There is another series of veins lying about 15 to 20 miles to the south of the Western Silver Belt, on which are situated the following silver mines, viz.—Silver Islet, McKellar Island, Spar Island, Jarvis Island, Pic Island, Prince's Bay, Cloud Lake, etc., which I have called the Coast Silver Belt. The Animikie rock formation is comparatively thin, as will be shown hereafter, along the Western Silver Belt, while along the Coast Silver Belt it is probably three to five thousand or more feet in thickness. Mr. Ingall estimates from the dip that the thickness at the coast would be 12,000 feet, but remarks that on account of faulting and the irregularity of the dip, the thickness is uncertain, or something to that effect. Dr. Bell, in the Royal Commission Report, gives a probable thickness of 2,500 to 3000 feet or more.

The Western Silver Belt lies along near or within one to four miles of the western edge of the Animikie area, and I do not think it probable that the depth to the Archean rocks at any of the mines on the belt will much exceed a thousand feet and in many places it will be much less. Therefore, the apparent comparative leanness of the veins in the lower silicious division of the Animikie would be no great obstacle in the way of mining if it were once proven that the character of the veins is good in the underlying Archean. As to the thickness of the Animikie here, in 1874, when writing about the Thunder Bay Mine in the pamphlet, "Mining on the North Shore, Lake Superior," I stated: "The Huronian, which I do not think lie over a few hundred feet from surface." Mr. W. Rolland, in "Algoma West," represents me as saying "one hundred," which is a mistake. About three to four years afterwards, the Duncan penetrated through the Animikie to the Huronian (Archean), and showed a depth of about 400 feet. Again, in 1886, when the Rabbit Mountain and Silver Mountain groups of mines were in operation, I wrote a series of letters in the Fort William Echo under the heading, "The Metalliferous Rocks of the Thunder Bay District," in which I stated in reference to the depth of the Animikie at those mines, which lie twenty-five to forty miles distant from the Duncan Mine along the western silver belt, "the depth will probably range from 400 to 1,000 feet." About three years after that, the Beaver Mine penetrated down through to the Archean, partly by mining and partly by diamond drill boring, from the top of the Beaver Mountain, and the depth is nearly, not quite, 1,000 feet, as was shown me by the superintendent, Capt. T. Hooper. He also gave me pieces of the core from the Archean rocks, a syenite, in which I afterwards detected two small grains of native silver in a quartz stringer. These two, the Duncan and Beaver Mines, are the only places where the lower Animikie beds were penetrated through. In the Duncan Mine the lower silicious division is about 400 feet thick, and in the Beaver it is about 600 to 700 feet. In the latter there has been no test made of the vein in the Archean, as there was only a diamond drill hole put down; and in the former the comparatively small test that was made by mining only demonstrated the fact that there was a good showing of low grade ores with some native silver in the vein within the underlying Archean rocks. It is not improbable that the low grade ore may be rich enough to pay well to work, in portions of the vein near where the test was made, for in no vein is every spot expected to be rich. Of

course, the work at the Duncan Mine cannot be considered a deciding test of the character of the veins in the lower Archean.

#### SILVER MINING IN THE ANIMIKIF ROCKS, THUNDER BAY.

The history of Mining in this district has been pretty thoroughly given by various writers. The early history up to 1863 was well given by Sir William Logan. In 1874 I wrote a pamphlet on the precocious mining developments in the district. Mr. W. M. Courtis and several others wrote papers or pamphlets from time to time, besides the valuable works of the members of the Geological Survey, Dr. Selwyn, Mr. Thomas Macfarlane, Dr. R. Bell, Dr. A. C. Lawson, Mr. E. Coste, M. E., E. D. Ingall, M. E., etc. Mr. Ingall was specially appointed by Dr. Selwyn, Director, to gather material for and make a detailed report on silver mining in Thunder Bay. For the most part of two seasons, 1886 and 1887, he was steadily engaged in the work, which has been well done, as will be seen by reference to Part H, Vol. 1887 and 1888, Geological Reports. Mining information is being gathered and published annually by the Geological Survey. The report of the Ontario Royal Commission, 1890, contains a great deal of valuable information about Thunder Bay, as well as about other parts of the Province. The first report of the Bureau of Mines, 1891, is lately out, and also gives much valuable information about mining, including the Thunder Bay silver mining. Therefore, I need not attempt any detailed description of these mines. In writing this report I have availed myself of information from the various sources mentioned, supplemented by my own experience, which reaches back beyond the real beginning of silver mining (1866) in Thunder Bay.

The Thunder Bay Animikie area lies between the eastern side of Thunder Bay on the east, and the American boundary on the south-west side—a stretch of eighty to ninety miles from east to west, and about twenty-five miles across in the widest part, from the north-west to the south-east. It includes the islands in front from Pigeon River to Silver Islet, and the bed of Thunder Bay, which is hollowed out of the Animikie rocks. The strata are flat-lying, and consist of argillaceous sandstones and clays, slates, dolomites, cherts, green silicious slates, with jasper and iron ores, interstratified in places with layers of dark fine grain trap, more especially in the upper part. The lower division, 400 to 700 feet in thickness, is highly silicious and holds the principal portion of the iron ores, some parts of which will most likely be valuable for iron. The locality is greatly cut up with trap dykes, especially along the coast. The veins, which are numerous, are a later set of fissures, and were filled from solutions, with spars of various kinds, quartz, ores of the inferior metals in greater or less quantities, and in places show uncommonly rich lodes of silver, both native and sulphide, etc. There are two sets of veins, the north-east and the north-west. Those on the coast silver belt belong to the latter set, viz.; Silver Islet, McKellar Island, Spar Island, Jarvis' Island, Pic Island, Prince's, Cloud Lake veins, etc., while all (with a few exceptions, as the Beaver vein) on the western silver belt belong to the former or north-east set, viz.: Silver Harbor, Three A, Thunder Bay, Duncan, Rabbit Mountain, Badger, Palisades, Crown Point, Silver Mountain veins, and a great many others. The fillings of the veins of the two sets are much alike. In some, quartz may prevail, as in the Thunder Bay vein; in others heavy spar, as at McKellar Island.

Some carry considerable silver, and some show little or none. The veins are true fissures, and are of great depth, as is indicated by the faulting of the formations, which in some cases exceeds 100 feet. The measured drop on the south side of the Duncan vein is close to 120 feet; at Silver Mountain it is about 60 feet, etc. The width of the veins in general is 18 inches to 6 feet, but in some cases they are much wider, more especially the coast veins; the McKellar Island vein, for instance, is over 50 feet from wall to wall.

The real beginning of the silver mining was made in 1867 with the Thunder Bay mine, which was discovered by myself in 1866. The Shuniah or Duncan mine was discovered in 1867, the Jarvis in 1868; also the famous Silver Islet, the McKellar Island and Pic Island in 1869, and the Silver Harbor or Beck and 3A in 1870. A considerable amount of mining was done on each of these mines and some rich ore was taken out; but with the exception of Silver Islet the expenditure far exceeded the output.

The Silver Islet mine was worked by Mr. Thos. Macfarlane, under the Montreal Mining Co., off and on from the date of discovery up to September, 1870, when it was sold with the other lands of the company to an American Company for \$225,000. The latter company worked it on continuously until the early part of 1884, and during this time there was a population of 200 to 600 people engaged on the location. The total yield of the mine was about \$3,250,000, of which the Montreal Company had taken out \$23,000. A depth of 1,230 feet was reached, with the vein still large, well defined, and carrying silver. A \$30,000 bonanza was found on the thirteenth level, depth 960 feet, as reported by Captain Trethewey. The ore was principally high grade, and occurred in great bodies of marvellous richness, yielding one to ten thousand dollars to the ton. A large steam mill (50 head) with concentrators was operated for nearly two years on the low grade ores, and, according to Mr. Ingall, \$163,835 were extracted, from which it appears that over \$3,000,000 was from high grade ores. Captain W. B. Finn was the chief actor in this great enterprise. An excellent description of this mine and its workings is given by Mr. Ingall in the Geological Report, "Mines and Mining of Lake Superior, 1888." All the producing silver mines of Thunder Bay show similar characteristics in regard to the occurrence of the ore, with the exception of size of the ore bodies. In the other mines the bunches are generally comparatively small, but the ore rich somewhat like that of Silver Islet. For example, a mass of ore, quartz and native silver, weighing about 15 pounds, gave Mr. T. W. Herrick and myself, by specific gravity calculation, a value in silver of \$118. I see by the Royal Commission Report that Mr. E. B. Barron, who was Mining Inspector, valued the same mass at over \$100. estimated yield of the Shuniah group of mines, viz., the Duncan, Thunder Bay, Three A, and Silver Harbor mines, by Messrs. Ingall and Coste, is placed at \$30,000. I think it would exceed that considerably, but there is no way of getting at the exact amount.

A number of years passed over without any important discoveries having been made until 1882, when the Rabbit Mountain vein was found by Mr. Albert Daunais. I examined it in the early spring of 1883, before mining was started, and the vein showed remarkably rich in silver, especially so in argentite for which the mine was

afterwards famous. This discovery gave renewed life to mining, as a number of other rich discoveries were made in the vicinity during the following two years, including the Porcupine and Beaver. The greatest body of ore found in any mine on the Western Silver Belt was found in the Beaver mine about the early part of 1887, the yield of which was up in the hundreds of thousands. The Badger mine, near the Beaver, was discovered about 1886. It is famous for the handsome and high grade samples of ore it has yielded. This group of mines lies about 25 miles to the W. S. W. of the Duncan mine and near the middle of the Western Silver Belt. A stamp mill, etc., was operated for a time at each of these mines, the Rabbit, the Beaver and Badger, upon the lower grade ores.

In 1884 the Silver mountain vein with its rich bodies of ore was found, about 15 miles still further west on the Western Silver Belt, near White Fish Lake. Extensive mining was done on this lode by two different companies. The East End yielded considerable ore of a high grade, but the expenditure was greater than the yield. A depth of about 750 feet had been reached when the works closed in 1891, and mining has not been resumed since. The West End has yielded large quantities of fine ore and has a good showing now, but on account of some difficulty with the company the work is not being prosecuted at present. The Crown Point and R. 83 lie immediately north of Silver Mountain, East End, on a vein three to four feet wide with a good showing of silver. Some mining has been done on each of them. All the work on R. 83 is in the upper division or black clay slates, not in the lower division as stated by Mr. W. Rolland in the Report of the Bureau of Mines, 1891, pages 225 and 226. I was in charge of the works on this lcoation myself. A great many silver discoveries have been made along this Western Silver Belt, but the most of them are undeveloped. I may mention the "Lily of the Valley" silver mine. It lies between Rabbit Mountain mine and Fort William, within 11 miles of the latter place, and shows rich in silver, native and glance. Mr. H. Parsons, the discoverer and part owner, is doing a little mining on it, but only for the purpose of selling as he has not the capital to go into proper mining himself. The discovery was made in the autumn of 1890, in the Slate River farming settlement and promises well.

I may state that only five mines, viz., the Beaver, Badger, Silver Mountain, (West End and East End), and the Rabbit Mountain can be called producers among the Rabbitt and Silver Mountain group of mines, though a few tons of ore has been sent for reduction from several other locations. The yield from these five mines has been, for the last eight years, an average of about \$100,000 a year.

There seems to be a cloud over mining matters in this district at present, but no doubt it will soon be dissipated by the discovery of some great bonanza, as has occurred on several occasions before.

#### GENERAL CONCLUSIONS.

In conclusion I would state first—That the Archean strata that must almost undoubtedly underlie the Animikie area are silver-bearing at distant points, as above shown in regard to the areas east of Nepigon Bay, and in the near vicinity as at 3 A mine and at the Star and Gopher mines. Second—That the trend of the Western and Coast Silver Belts conforms with the general bearing of the strata in those

Archean areas. Third-That along the Western Silver Belt, all the rich showings on the veins are, as far as I know, within or close to the slaty stratum that lies next above the lower silicious divisions of the Animikie and below a sheet of trap. The thickness of this stratum, as shown at the Beaver and Silver Mountain, is about 300 feet, and it consists principally of black clay slates with some dolomite and black chert in places as at the Duncan and Thunder Bay mines, etc. Fourth-That in the Coast Silver Belt similar conditions exist, but a portion of it is undoubtedly affected by the Macfarlane band, as first noticed by Mr. Macfarlane. For further information regarding it see pamphlet by the writer, 1874. Fifth-That the veins are fissure veins and penetrate the formations to a great depth, and were filled from solution. Sixth-That the filling of the fissures must, I think, have taken place under the water line; therefore that the solution, to a great extent, would be of the same composition throughout, but that the filling would be largely influenced by the varying size of the fissure and the attraction of the walls, which would vary with the nature of the formation. For this reason we might expect the irregular distribution of silver through the vein, which we actually find. I may mention, however, that if either the trap sheet or the clay slate stratum is the source from which the silver was derived, the veins in the slates throughout the central barren belt already referred to may be rich, for on account of the dip these slates are overlaid by higher beds of the formation, and are, therefore, invisible at the surface.

I may also mention that although it is known that the veins within the lower silicious division of the Animikie are less rich in high grade ores than they are in the clay slate stratum, still they are large and well defined, and carry a fair share of the low grade ores, which may in places prove good pay.

PETER MCKELLAR.

FORT WILLIAM, ONT.

# THE COAL FIELDS OF VANCOUVER ISLAND, BRITISH COLUMBIA.

"Westward the course of Empire takes its way."-BISHOP BERKELEY.

\*HE Island of Vancouver (says the graphic historian Bancroft from personal observation) presents a mountainous interior, subsiding at either end, and at places along its eastern side. The shores are exceedingly picturesque, bold rocky and rugged, broken on the western side into numerous bays and inlets, with intervening cliffs, promontories and beaches, while on the northern and eastern sides the absence of ocean indentations is remarkable. The island is generally wooded, the borders with fir, back of which are hemlock, and the mountains with cedar. Between the ridges which cross and interlace each other are small valleys, and on the southern and eastern border there are extremely fertile tracts susceptible of easy cultivation, the open spots offering the first attraction to settlers. Lakes, streams and water falls everywhere abound, though the rivers are none of them large. To the impartial and just description of the leading features of the surface of Vancouver Island, above quoted, should be added the important island dependencies, as it were, lying along the eastern shore, which outvie the island mainland in scenic beauty, and clad with many tinted foliage and verdure to the water's edge, evoke from the enraptured observer feelings akin to those of the bard who loved-

"The isles of Greece! the isles of Greece! "Where burning Sappho loved and sung."

Bancroft was fully aware of the hidden wealth of Vancouver Island, and who knows but he might have had this western isle in his mind when he adopted the motto of this sketch, slightly altered to "Westward the star of empire takes its way," as an epigraph to his magnificent "History of the United States." Whether or not, Vancouver Island claims to be the bright, wealthy and promising star of the Pacific province of the noble Dominion of Canada, a land of balmly air and Italian sky, and possessing all the elements and potentiality for the accomplishment of true national greatness. At the southern end of Vancouver Island is situated the capital city of Victoria, the most delightful place for residence on the whole Pacific coast, and whose commercial and industrial capabilities are rapidly expanding; it is only separated from the rising State of Washington by the Straits of Juan de Fuca, across which railway ferriage is projected and easily practicable, and trending in a north-westerly direction the island extends for about 300 miles, with an average breadth of 30 to 50 miles; its western shore is washed by the waters of the Pacific Ocean, tempered by the genial warmth of the North Pacific current, popularly termed the Japan stream, so that the climate is mild all along the coast of the province. The area of Vancouver Island is

about 16,000 miles, nearly equal to the peninsula of Nova Scotia. Between the eastern shore and the mainland of the province is a "magnificent water stretch" indeed, formed by the Straits of Georgia and other channels, embracing the islands before mentioned. In several parts this inland water is so narrow as to afford most easy crossings for railway ferries; thus, from the coal emporium of Nanaimo (with the adjunct of a short line of railway to the south-eastern end of Gabriola Island), the distance to the mainland at the terminal city of Vancouver is abridged to a water passage of less than 16 miles, and of this route one of the three trans-continental railways entering Vancouver city will be prompt to avail itself to ensure the nearest ocean connection with the Chinese and Japanese trade, to be found in the splendid harbours of Quatsino and other sounds on the north-west coast.

The coal fields of Vancouver Island are of the cretaceous age, bearing bituminous coal of varied structure and hardness, the best quality being pronounced equal to Welsh steam coal, and all the coals produced are of good merchantable character, and far superior to the product of any part of the mainland of the North Pacific slope. The principal of the known coal measures of the island are situated at Quatsino and along the eastern coast. Commencing on the north at Beaver Harbour, where coal was in 1835 first found, and Fort Rupert, established by the Hudson's Bay'Company, and extending southerly to Port McNeil, a distance of fourteen miles, with indications of considerable width inland; this tract including also Malcolm Island, lying to the eastward, is known as the Suquash area. The next occurrence of coal measures is after a lapse of many miles to the southward at Campbell River, the locality of the new city and Port of Duluth, the terminus of the Canada Western Railway, in connection with their ferry to the mainland, landing at Waddington Harbour at the head of Bute Inlet. This great national railway had its inception in Chicago, so far as the syndicate for securing the valuable concession from the Provincial Government of the Honorable Theodore Davie was concerned. The title of the railway is, however, in order to avoid a clashing of name with another railway undertaking, about to be changed by statute to "The British Pacific Railway Company." This railway will traverse Vancouver Island, connect with the mainland, and thence colonize and cross the continent; it is one of the most gigantic and promising enterprises of the age. From Campbell River to the Nanaimo coal field-with the exception of the lands very limited in area owned by old settlers-the minerals belong to the Esquimault and Nanaimo Railway Company and the Union Colliery Company for a distance of about 50 miles to Nanoose; the value of this vast property mounts well up into the millions; the northerly half of this field (including the Union Mine) is termed the Comox area, and the remainder to the south is frequently referred to as the Qualicum area. The field, though of considerable length, consists chiefly of a comparatively narrow belt of productive measures --excepting in the Comox proper settlement, where it largely widens -- and as at present known the area is estimated at about 300 square miles, mostly the property of the Companies mentioned; but there are goodly areas in the hands of the settlers of Comox, and in one or two hands between that and Nanoose, and in the Nanoose district itself. The measures, deep perhaps, underlying the lands of Denman and Hornby Islands, are outside of the railway belt of the E. & N. Railway Co. and may yet prove to be of commercial value, by lying at a less depth than has been pronounced by the geological surveyors who have so far reconnoitred the deposits and sections of the country in view.

Passing southwards for about ten miles, over the break in the continuity of the field caused by the older underlying rock series intruding to the shore at Nanoose, the Nanaimo coal field, at the northern extremity of the Wellington area, is reached, where, however, this area ends and the Nanaimo (proper) area begins, is not well settled, if ever it can be; the tendency of the opinion of the mining managers, from the developments in the several overlying seams now being energetically mined, is that the beds throughout are equivalent, and that the distinction of area between Nanaimo and Wellington is being effaced by the facts of production, and that the generic name of "Nanaimo" must survive, even if only by reason of the vastness of the extent of that part of the field which has so long borne the same. The Nanaimo coal field extends south of the present workings through the Cedar and Oyster areas to the town of Chemainus, twenty miles south of the City of Nanaimo, the southern five miles or so below Oyster Harbor area being very narrow, but probably continuous under the water to the several islands lying off the shore, where the measures exist, as well as in the DeCourcey group, off the shore of the Cedar and Oyster areas; and in the "big island" of Gabriola, which, with Newcastle and Protection (or Douglas) Islands, are identical with the Nanaimo area. The Nanaimo field is of considerable width from the known outcrop to the shore (with the exception of the southerly end), and is estimated at between 200 and 300 square miles, with sea room for extension for a vast area, practically inexhaustible.

South of Chemainus is an extensive break, opposite to which, however, in the "Islands" District, on the northern half of Admiral or Salt Spring Island, and on parts of Galiano and Mayne Islands, and on the whole of the other islands of the district to the small Island of Tumbo, at the south-eastern extremity of the district, all in the Straits of Georgia, the cretaceous rocks constituting the Vancouver Island coal fields are found, and are being actively explored at Tumbo.

The same rocks and indications favoring the existence of coal beds are found in the area called the Cowichan coal field, commencing at about five miles south of Chemainus, and attaining width from the mountains to the shore, proceeds southerly until within eighteen miles of the Capital City of Victoria, in the Saanich District. This field is largely belonging, as to its minerals, to the Esquimaux and Nanaimo Railway Company, and the same company owns an immense area of the mineral in the section of the Nanaimo coal field, south of the City of Nanaimo, as well as in the Wellington area. These minerals are of immense value. The Cowichan and "Islands" areas are about 200 square miles, and comprise large tracts of country in private hands or beyond the railway belt, which are open to the attacks of capitalists and energetic exploration.

Returning to the northern end of Vancouver Island, where the Quatsino coal field is worthy of special notice, it is observable that from Suquash coal area there is a valley that goes through to Quatsino Sound on the northwestern coast, about 250 miles northward from Victoria. This Sound is one vast harbour entered from the Pacific, and ramifying into a south-east arm, a west arm, and an east or Rupert arm, which (from its contiguity to Fort Rupert), nearly severs the Island. On the several harbors

and inlets of the Sound the cretaceous coal bearing rocks are found, and have in the aggregate a considerable extent—they with the Suquash area, before mentioned, form the northern coal field of the Island. The main areas are those of Winter Harbour and Forward Inlet (where at the head of a lagoon good coal has been found and boring operations would probably prove the existence of workable seams-the area is many thousand acres in extent) and Koprino area, which runs along the north shore of the Sound to the east of Forward area, with which it is connected for seven or eight miles, and is about half as wide. The measures are there and a good deal of reconnoitring has been done-sufficient to prove its great value as a future sphere of operation, and as the beds are regular and not much disturbed, skilled prospecting by boring, which is shortly to be undertaken by certain of the influential proprietors of the area, amongst them the Port McNeill Coal Mining Company, is likely to prove this coal area to be the most important on Quatsino Sound. Here will be the future Queenstown of the North-West Pacific Coast, which will be a formidable rival to Port Simpson situated further north, on the mainland, and doubtless some one at least of the great transcontinental lines of railway will secure an outlet at Quatsino harbours for the trade with Japan and Asia. As may be inferred recent attention has been directed by coal operators, and real estate speculators, to the coal prospects, and eligible situation of the country round Quatsino Sound, and thence to Cape Scott the northernmost point of Vancouver Island. The tract has been laid off by the Survey Department of the Honorable Forbes G. Vernon, the Provincial Commissioner of Lands and Works, and is known as in Rupert District. The Provincial laws with regard to disposal of Crown lands and coal privileges are most liberal and calculated to encourage the settlement and opening up of the Province, and the Koskeemo area is situated on the upper part of Quatsino Sound fronting on west arm and east (or Rupert arm) for between seven and eight miles with a width from two to three miles, having an area of about 6,000 acres, independently of its extent under sea water. This area has been at various times prospected by boring and sinking but the greatest thickness of good coal as yet proved is about four feet thick; other trials will probably give a better account of this Koskeemo area, which, after lying in abeyance for many years, must with the other coal areas of the Island be utilized to meet the increased demand for a good article of fuel that has arisen within the last decade on the Pacific Coast as well as within the Province itseli. The coal is bituminous and was often found by the explorers of excellent quality. It may be interesting to state what was pronounced by those having the research as to the character of the measures at Koskeemo. The coal strata lie on a bed of calciferous sandstone many hundreds of feet in thicknessthe last deposit being probably equivalent to the mountain limestone of older series. This coal field has peculiar stratigraphical features. While there are several beds of conglomerate through it, still two of them require particular attention and form distinctive features in the basin. The one is of an aggregate thickness of 70 feet, overlying and in contact with the calciferous sandstone, and the other entirely above the coal; the former containing finer stones and pebbles, and having a dull reddish color, owing to the presence of peroxide of iron; while the latter is coarser in its material and not so firmly cohesive, and at least 100 feet thick. These two deposits may be classed as the upper and lower conglomerate of the series, by attending to which the

explorer knows when he is above or below the coal strata. Through the whole formation consisting of coarse and fine conglomerates, sandstones, shales, fireclays and coal, are found fossiliferous beds. The contained fossils leave no doubt that the age of the beds is cretaceous. Dicotyledonous plants form the principal vegetable impressions, and calamite-like stems are common. Among other animal remains are Belemnites, Ammonites, Plagiostoma, Inocerami, Hippurites, various Chama-like shells, Trigonia, and some still more recent types as Pectunculus sublœvis, Astatrite, Natica and Paludina (several species) all these lying over the coal beds. Most of the shales are more or less bituminous and the different seams of coal are characterized by a shining cubical fracture, by a regular lamination and an almost complete exemption from sulphur in the "cutters" or vertical divisions A large penine fault cuts off the whole basin by throwing it southwards, on which side of it are to be seen at the surface the calciferous sandstone whereon the basin lies, and also the underlying metamorphic rocks; the trap does not cross the great fault. The seams of this basin are five in number and have been found in croppings in various parts of the field and in sundry small shafts sunk by way of prospecting. The dip is southwards with an average indentation of 1, 31/2, or 4 degrees. The seams of this basin are five in number, of nearly 3 feet and less in four of them; in the fifth, or so-called main seam, of four feet 6 inches thick. Whenever the Quatsino coal areas are worked, the facility of access to the Pacific, without a long inland water passage, will be a great factor in their favor. The characteristics of the coal strata do not disappear except at intervals down the whole west coast of Vancouver Island, until the cretaceous rocks are overlapped by the tertiary on the north shore of De Fuca straits. These regions afford a field for adventure, and may yield a prize of great value. In some places the rocks are highly metamorphosed and, for long distances, only gneissose rocks, crystalline limestones, or trap, are visible.

At Alberni (on Barclay Sound) the coal shales appear, and a few years since borings were made, and after some research suspended, leaving it open for future investigation.

With regard to the coal-bearing probabilities of the interior of Vancouver Island, which is as yet comparatively unexplored, there is fair ground for believing that the numerous plains, lakes and valleys (of good arable land), from one to six miles in width, lying between the mountain ranges which divide up the Island—there being no "back-bone" range of mountains—will prove to be coal-bearing of the same cretaceous horizon. The dense forest which so largely prevails in Vancouver Island will doubtless retard prospecting, and the mass of underbrush tends to conceal any but exposed sections. On even the lakes and river banks the timber and vegetation comes so close down as to be laved by the stream.

These hidden and almost unknown resources of this Britain of the Pacific are ready for the hand of man to turn them to account—for some of the teeming millions of the older countries to come and see and conquer.

The Hudson's Bay Company for some years prospected and worked in the part of the Suquash area at and near Fort Rupert, until in the spring of 1851, on the report of the discovery of the Nanaimo field--more accessible to the local and foreign market—the miners and machinery were removed to Nanaimo.

During the several years past the Suquash area, south of Fort Rupert, has been prospected by diamond and hand drilling in the interests of companies desirous of locating a tract for active mining operations. In some instances the explorers made their search under bonding rights, which have not been determined.

In the Port McNeill tract of about 5,000 acres, a most promising part of the Suquash area held by the Port McNeill Coal Mining Company, a bore now in progress presents very favorable indications, and the lucky proprietors will probably meet with a rich reward for their enterprise. The locality of this exploration is surrounded by other holdings of "coal lands," and if the Port McNeill Company's success is achieved, there will be a large amount of prospecting undertaken in that neighborhood, and Suquash will be heard from by the mining world. The fact of this northern field being outside the railway belt makes it attractive for speculation.

At Nanaimo the Hudson's Bay Company founded a trading post with the necessary buildings, and erected a bastion fortress, which stands to this day in front of the now busy city, frowning upon a harbor full of shipping, and within a stone's throw of the site of the original coal mine opened by the company in August, 1852. Before the expiration of 1853 several thousand tons of coal were shipped from Nanaimo, the first being despatched by the ship "William" for San Francisco. The company's price at Nanaimo was then \$11; at San Francisco the coal sold for \$28 a ton.

Up to the autumn of 1862 the Hudson's Bay Company had mined less than 100-000 tons, when a transfer and sale of the valuable Nanaimo estate, with its mines, townsite, sawmill and shipping wharves, including the foreshore rights and privileges, held by the company by virtue of its charter and special grant from the Crown, was made to a London company styled "The Vancouver Coal Mining and Land Company, Limited,"\* that had been formed with the object of purchasing and carrying on the coal industry, combined with the sale of land. The geological structure of the Nanaimo, as well as the Comox coal fields, have been reported upon, after careful examination by the Dominion Government Geologist (Mr. Richardson), and the annual volumes for 1871-2, 1872-3, 1873-4 and 1876-7, may be consulted for details. In the last named report a general review of the geology is given.

Up to 1876 the operations of the Vancouver Coal Company were financially successful, owing to good management and the high price obtained for the coal shippedchiefly to San Francisco, in California; but the company had many difficulties caused by faults to contend with, which, when the market price lowered, absorbed the income and increased the capital outlay, until the concern assumed by degrees quite vast dimensions. In 1884 the output rose to 103,000 tons and steadily increased year by year, and at this date the capacity 600,000 tons is attained.

The company owns about 33,000 acres of "coal lands," of which half may be said to be in the Nanaimo and Cedar areas surrounding the City of Nanaimo, although according to the old nomenclature several thousand acres, called by the company its "Northfield," would be in the Wellington area, and contain the seam mined as "New Wellington" coal. There a shaft 8x18 feet for hoisting, and an air shaft of 6x12 feet, reach the coal in 440 feet. This is equal to the Wellington coal of Messrs. Dunsmuir & Sons, whose property and mines adjoin on the north and west, but the seam has not yet developed to the same thickness; at present it is from two to four feet in thickness

<sup>\*</sup> Now the New Vancouver Coal Mining and Land Co., (Ltd.)

of good clean hard coal that is much sought for and obtains the highest price in local and foreign markets. The coal is of true bituminous character, but is called, popularly, semi-anthracite. The system of working is longwall, though the distance mined so far is not great; the pit has only been opened a few years. The output capacity is 500 tons, which will increase as the workings go ahead. The mine is ventilated by a "Murphy" fan, connected with an up-cast shaft, circulating 63,000 cubic feet per minute. There is little or no gas in the mine. The separate split system of ventilation is used. There are 350 to 400 men employed, and leases for 999 years are issued on moderate terms to the employees. Substantial buildings and improvements have been made on the townsite, where stores, hotels and other places of business are established. The coal is hauled to a shipping point at the junction of Departure Bay, with exit passage where superior and extensive wharves enable vessels of any tonnage to load two at a time. The railway is five miles long, and, as are all the railways of this company, of the standard gauge of 4 feet 81/2 inches; rails are of steel, 56 pounds per yard, finished. Three deep bores have been put down to the dip of the workings by diamond drilling under contract with the Chicago firm known as the "Diamond Prospecting Company of Chicago." The drilling done by this company both at Northfield and in the Comox area (on land bonded by the Vancouver Coal Company there) was, it need hardly be said, of first-class character, and satisfactory in every respect. One of the splendid drilling machines of the "Diamond Prospecting Company of Chicago," with complete outfit, boring to 4,000 feet, is now stored at Nanaimo ready for future action. There is a wide field for such drilling work in the Province-not that the Vancouver Coal Company are without the best diamond drilling machines; the company has since 1875 had such drills of its own at work in various parts of the Nanaimo estate and on Gabriola and other islands, piercing the measures for upwards of 2,000 feet, and literally miles of diamond-bore holes have been put down by its own The auxiliary aid of the Chicago firm was, however, deemed desirable, machines. and the management has derived all the benefit expected from such assistance.

One of the best roads in the island leads from Northfield to the Wellington colliery to the north, to Departure Bay on the east, and southwards to Nanaimo--the scenery passed through being delightfully picturesque, and the land is obtainable by purchase or lease on easy terms by actual settlers, the workingman or cultivator having the preference in the view of the Vancouver Coal Mining and Land Co.'s superintendent, Samuel M. Robins, Esq., J.P. It is well understood at Nanaimo that almost any part of the Company's immense estate is open to acquisition by bona fide settlers upon conditions of actual improvement, or by residents, at reasonable rates. This has enabled the majority of the Company's employés to acquire a homestead each, and become interested in the country as true colonists, greatly to the advantage of both employer and employed. As a consequence the city and district of Nanaimo are being closely built upon by a thriving population. The Vancouver Coal Company's No. 1 (or Esplanade) shaft, situated upon the verge of Nanaimo Harbour estuary, is firstclass in construction and massive in its proportions. The down and up-cast shafts are both circular, and lined with shaped wooden blocks; they reach the upper or Douglas seam of coal at 650 feet. The hoisting shaft is 18 feet in diameter; the air shaft being 16 feet. Coal is hoisted from No. 1 shaft by a pair of powerful engines (built in

England) of 30 inch cylinders with five feet stroke, and winding drums of 14 feet diameter, capable of raising with decked cages, 1,000 tons per shift of eight hours. Connected with No. 2, or air shaft, is a newly erected Guibal Fan, of 36 x 12 feet size, and with this fan running at 34 revolutions, 110,000 cubic feet of air per minute is circulated; the fan, however, can be speeded to 60 revolutions, which would largely increase the current. This fan has been erected to replace a similar fan destroyed in the explosion of the memorable calamity that happened on 3rd May, 1887, in this shaft, at the foot of a diagonal slope which with the workings on the south side of the main slope has ever since remained sealed and shut off. Until the recent completion of this new fan the mine has (after the accident) been ventilated by a pair of "Murphy" fans sufficiently, until the workings had got two miles from the shaft in a northerly direction. The mode of working is by pillar and stall laid out in panels. The system of haulage in the main levels is that of electricity, by three locomotives, two of 30 horse-power and one of 15 horse-power, supplied by the Edison General Electric Company. The coal cars are run at six miles per hour. The hauling power of the larger locomotive is 50 tons, and a smaller one 25 tons. The levels are also lighted by electricity. The action of the electric system has, during the several months of trial, been remarkably smooth and efficient and free from accident. The coal produced is of the well known character of the Douglas seam worked and mined at Nanaimo from the beginning of mining operations—of the best quality for gas making, and a strong fuel. The seam, by an enormous expenditure of capital and extremely skilful management, is now proved to be a most valuable and extensive property, with unlimited reserves. Of late the workings have been from Nos. 1, 2 and 3, north levels. The No. 1 level runs from the bottom of the shaft in a northerly course, going under the water of Nanaimo estuary and harbour with its windings for fully two miles, and is the hauling road for two of the electric locomotives, the track being kept in perfect order. The face of No. 1 level is beneath Protection (or Douglas Island), and is in good coal. The coal is mined from this level by pillar and stall, and averages six feet in thickness. For 15,000 yards the work has been on the west side, but much of it has not been started away from the level. On the east side it is solid. From this level there is a slope of 300 yards in good coal all the way on the east side, to connect with a shaft put down on Protection Island, and which shaft passes the entrance from the slope down to the "lower seam." From the bottom of the No. 2 (or air) shaft, where there is a winding engine, the main slope of this mine is driven, with counter slope, down 1,200 yards, but below the No. 3 level, which turns off from the main slope to the northwards, no work is being done. This main slope with the south levels will, in the mining of the coal to the south of it, be put to good future use; in the meantime these workings stand. The No. 3 level is a long way in and in good coal, corresponding no doubt to the coal won in the No. 1 above it. In this No. 3 level, the smaller of the electric locomotives will haul coal to the slope along the level, which is also to be lighted by electricity. The theory is, that this seam probably reaches northward under the straits of Georgia for a great distance, and south-easterly to and under Gabriola Island, while north-westerly it continues to the opening made in old times, and long and successfully mined, on Newcastle Island, under the name of Fitzwilliam Mine, long ago dismantled, and the further working left for the shaft under

In this view, and bearing in mind the possibility of getting at the seam southerly of the main slope beneath the estuary and the delta of Nanaimo River, and further to the Cedar area, the No. 1 shaft is a colossal undertaking and of great importance as a wealth producer. Besides there is a lower seam, now tapped by the Protection shaft, underlying all the area described. All timbering below is of the strongest kind of wood and of large dimensions--some of the caps and pillars being 15 x 15, and everything about the pit above and below is made for endurance and strength. The requisite pumps in use below are driven by compressed air levied from the surface—thus saving steam trouble at long distances. The pit-head and frame are constructed of enormous timbers, such as it would be difficult to match away from this country of extraordinary "big trees"; the cage guides are of steel wire rope. The pithead is well laid out, roomy, and well covered in from the weather. There are automatic tippler and treble screens with steam jiggers to help the screening of the coal and secure a clean article for the shipping waggons, which in five minutes are hauled by a forty-ton locomotive to the vessel's side at the Company's main coaling wharves on the city front. A patent coal washer of large capacity is busy all day preparing an excellent article of No. 1 coal, making a fuel in great demand. The Esplanade, or No. 1 shaft, is, as its name implies, in the City of Nanaimo, and distant about a mile from the wharves, to which is a railway of the construction before mentioned; the coal runs in hopper waggons of five tons capacity, in trains of twenty to thirty on a down grade until nearing the shutes. Steam and other appliances are utilized to affect the loading at all stages of the tide, without subjecting the coal to unnecessary breakage, or the despatch of loading to be delayed. At this, as well as at the Northfield wharf, the largest vessels and mail steamers can lie at low water, with ample room to spare, and in this connection it may be mentioned that Nanaimo harbour is never closed in the severest cold. The engine house, electric power house, the Guibal fan house, and the general stores and offices of the Company (under No. 1 shaft) are well defined and efficiently constructed buildings.

The Protection Island shaft calls next for notice in natural order, although it is the most recent of the company's works. This shaft is 12x19 and 740 feet to the coal of the lower seam which was found to be five feet thick and of most excellent quality; and—of the utmost importance in this "lower seam," the habits of which have proved so erratic in other parts of the seam-the coal was regular and well "bedded." The management have the utmost confidence in the superior merits of the article, which will be subjected to the test of the market by shipment to home and foreign consumers -who are the ultimate judges -as soon as the large wharves and bunkers now rapidly approaching completion will allow vessels to lay alongside. The coal shutes will be within 400 feet of the pit's mouth. Protection shaft is timbered throughout with four inch plank, and partitioned into two compartments, into one of which the slope from No. I level in No. I shaft workings was holed, and forms a return air way. Powerful double hoisting engines, made by the Hamilton Manufacturing Company, of Peterborough, Ont., with cylinders of 26 inches and 42 inch stroke will take the coal out. A large bin of coal is accumulating so that vessels will not have to wait when the wharf is ready. The mine is worked on the pillar and stall system. The outlay on this shaft has been very great, necessarily, on account of its isolation; even the needful

supply of water for boilers has had to be taken across the harbor by tubing, and all material freighted thither, by the constant maintenance of a steam ferry, yet the almost limitless quantity of first class coal in prospect is ample compensation to the company and beyond.

The labor employed at these twin pits consists of about 500 men and boys. The present limited output of No. 1 shaft, is about 900 tons, but its capacity is quite 1,500 tons which could be augmented. At the island about 200 tons of lower seam are extracted per day.

The "outsiders,"—enginemen, stokers, pithead-men, coal trimmers, blacksmiths, etc.—are about 70 in number, making a total of 570 persons employed at No. 1 and Protection shafts, which number will increase as the workings progress in this "East-field" of the company.

The city and port of Nanaimo, the seat of this great industry—besides being the locality of the Vancouver Coal Company's chief mines and workshops, machine and blacksmith, and carpenter shops, replete with engine-fitting and mechanical machinery, lathes, drills, hydraulic powers, steam hammers, saws, and every modern labor saving contrivance, the whole as well as the No. 1 pit, railway shipping wharves, lighted with gas, and supplied with water from city waterworks—possesses other industries usually established in a mining seaport town of 10,000 inhabitants; but there are few fields for enterprising capitalists that offer greater inducements for opening new manufactories than Nanaimo, with its numerous wage-earning class of consumers.

The Vancouver Coal Company, also owns several other mines in the area called by the company "Southfield," from two to four miles south of Nanaimo. Those known as No. 3 shaft, "No. 4," and Southfield mine, are only being worked to a moderate extent, but are well appointed mines, and produce a first class article; that of No 3 being a distinctive coal of very superior quality, although from the same seam, (the upper) mined as Douglas coal, but situated south of a fault; the coal is named "Chase River" from its proximity to that river; this grade of coal is what was referred to as awaiting operations from the south of the main slope of No. 1 shaft, and is a most valuable body of coal, it probably extends under and beyond the delta of Nanaimo River, and through to the Cedar area, most of which is held by the company. The E. & N. Railway Company are also large holders of adjoining "coal lands," and a Nanaimo company, "The Cambrian Coal Company" owns a large tract of "coal lands" on the south side. These latter lands are now open to purchase or bonding from the Cambrian Company (T. D. Jones, of Nanaimo, secretary), and failing speedy realization, will be opened by the proprietors and mined on their own account. There is a splendid shipping point at Boat Harbor, with an easy grade for a short line (less than two miles) of railway.

The Vancouver Coal Company's No. 5 shaft is not far from Southfield mine, but to the dip, a little north of Nanaimo River, and is reached by a branch of the company's Southfield Railway. Great hopes are entertained from the development of this pit, which is a costly and important work: the shaft is 508 feet to the coal, of 8 x 18 feet in size; is ventilated by a double fan 8 feet in diameter, speed 250 revolutions; cubic feet of air, 54,000 per minute. The seam in No. 5 produces good coal, preferred for steaming use on locomotives and swift draft furnaces, but as the workings, on

pillar and stall system, are not expanded enough to determine the future of this mine, little more can be said than that it is full of promise. The seam is variable in thickness and not yet settled down to a uniform habit. The area around has been proved by diamond drilling, and the indications were sufficient to justify the undertaking of the shaft and its railway. About 300 men are employed at these Southfield mines at and about the pits, and 600 or 700 tons of coal are put out per day. Owing to the other mines being towards the outcrop, the stress of the output of Southfield will fall ultimately on No. 5 shaft.

Beyond the Southfield and Cedar areas is the extensive area of undoubted productive coal measures of the most regular formation perhaps of any in the field known as the Oyster Harbor and Chemainus area, about eight miles north of Chemainus town, and twelve south of Nanaimo. Mr. Richardson the Dominion geologist, has stated his opinion-from examination-that the whole of this section contains coalbearing measures, which are a continuation of, and about the same formation, as are found at Nanaimo, but that the covering seems to be somewhat greater.

The views of Mr. Richardson have been sustained so far as the exploration of their area by the Oyster Harbor Coal Company, has proceeded. Diamond boring was recently carried out by Messrs. M. Bate, W. J. Goepel, and other gentlemen interested in the area. Several holes were put down at stated distances, tentatively, with the intention of renewing research in the future, by boring to greater depths in each hole, where good prospects appeared on removing the drills for other operations. This area will be fully and energetically explored by the company. Shipping facilities are of the best.

The Vancouver Coal Company owns most part of the coal measures on the islands to the south-east of Oyster, and east of Cedar and on Gabriola Islands. On this island the company bored towards the south end to upwards of 2,000 feet, well into the productive measures, when boring ceased from a mechanical difficulty.

In the Vancouver Coal Company's "Westfield," in a tract of country known as Harewood estate, a fine opening has been made into the seam worked many years ago as Harewood mine, nearly two miles south-westwardly from Nanaimo. This prospect shows a face of excellent coal four feet thick, lying more regularly than the part of the seam formerly worked. If the coal should continue good the company will have encouragement to start a mine, and construct a railway for conveyance of the coal to their Northfield wharf.

The chief part of the coal exported from the Port of Nanaimo is shipped to San Francisco, Wilmington and San Pedro, in California, and to Alaska and Hawaiian Islands; and the domestic sales are large-for household, steaming and gas-making

The Vancouver Coal Company employs about 300 hands in various outside and mechanical capacities-in charge of coal trains, loading wharves, etc., connected with the colliery, and also on their "farms" and estate improvements, making the total number of hands employed upwards of 1,500, who are paid in cash monthly, good wages. The company operates 12 miles of standard gauge steel railway, with a rolling stock, in perfect repair and efficiency, of 220 hopper waggons, five to six tons, and five

locomotives, up to 40 tons, besides lumber and ballast cars. The railway is connected at Southfield and Northfield by sidings and switches with the main line of the Esquimault and Nanaimo Railway running to Wellington, six miles northward—(from thence the Canada Western (or British Pacific) Railway Company's line will be constructed via Nanoose, Qualicum, and Comox to Duluth, on Campbell River, with probably a branch to Alberni). The E. & N. Railway, as its name implies, runs from Nanaimo to Esquimault and thence into the heart of the city of Victoria, distant by rail 73 miles. On this line coal is hauled when required, but the Vancouver Coal Company's customers in general find water carriage the most economical.

The following are coal statistics of the Vancouver Coal Company from 1890 (for those of 1889, vide "The Canadian Mining Manual" for 1890-91):

YEAR.	Output. Tons.	Tons.	Provincial Sales, etc.* Tons.
1890	389,505	292,809	98,390
1891	527,457	383,886	140,761
1892	433,298	308,149	117,685

The diminution of the output of 1892 was adopted by the management in order to ease the San Francisco market during a period of over shipments from Australia, and so maintain prices. The losses made by the Australians will prevent an over supply of the market for some time at least. The year 1893 has opened with a favourable outlook for the Vancouver Island collieries, and output and shipments are booming again.

In 1889 the Vancouver Coal Company was reconstructed, and is now represented by the New Vancouver Coal Mining and Land Company (Limited), having its head office at 12 Old Jewry Chambers, London, England. The agents of the company in the United States are the well-known firm of John Rosenfeld's Sons, 202 Sansome Street, San Francisco, and the best interests of the company in the Province of British Columbia are in the direction and control of Mr. S. M. Robins, as General Superintendent, residing at the Esplanade, Nanaimo, V.I.

The Land Department of the company is attaining large proportions. Most anxious attention has been devoted to the administration of the company's land, by lease and sale, so as to secure the best results, in proper settlement on and improvement of the land by those acquiring lots. The town lands on the city map still remaining in the hands of the company, and any other suburban or country lands on the great estate are open to lease or purchase upon reasonable terms as to price and payment, upon condition of use and improvement of the same suitable to the environments. If anything, preference is shown by the management to the workmen, and hitherto with marked advantage in all instances, but particularly in the opening up of a large area of suburban land into allotments of five acres, and the leasing of the same to workmen on liberally long terms of payment, with right of purchase conditioned upon certain annual improvement of the property. These "five acre lots" in the hands of frugal and industrious men, have contributed to their advancement and

<sup>\*</sup> These quantities include fuel used in furnaces and miners' house coal, about eight per cent. of output.

prosperity in homesteads easily made their own, and at the same time has brought about the clearing and cultivation of a large expanse adjacent to the city, up to the foothills. The demand for the allotments is ahead of the surveys, which is good evidence of the success and popularity of the land policy of the company.

A prominent eastern divine, after a recent visit to Nanaimo, thus acquits himself in the columns of a leading paper, and as the impression of an independent and accurate authority it is here submitted as a fitting conclusion to the description of the Nanaimo Colliery and its rising city: "Seventy miles north of Victoria on the east side of the Island of Vancouver, and close down to the water's edge, stands the city of Nanaimo. The streets are laid out in a rather irregular kind of a way. Whether the irregularity was caused by the nature of the ground on which the city is built, the site being a hill site, or by the eccentricity of the people who founded the city, I cannot say, but certainly the place is unique in its plan, or perhaps I should say want of plan. The irregularity of the streets, however, does not interfere with business. Nanaimo is the coal city of the coast, and so excellent is the fuel found there that it overrides all fiscal laws and more than holds its own in the markets of San Francisco and other cities. The supply seems practically unlimited. The amount of money that changes hands seems fabulous to economical eastern people, and one cannot resist the conclusion that some day Nanaimo may be the greatest money producing spot on the coast. The human family cannot do without fuel more than without food. Let any man look at the coal fields of Nanaimo and then at the wheat fields around Brandon, and say if the Almighty has not given us one of the richest countries on earth."

The Wellington colliery of Messrs. Dunsmuir & Sons, upon the area of land owned by the firm, containing about 5,000 acres, lies next and to the northwest of the land of the New Vancouver Coal Mining and Land Company, Limited; the boundaries are of irregular line, but the land lies in a compact tract. The mines of Messrs. Dunsmuir & Sons are known as North and South Wellington mines. The shipping wharves of the colliery are situated on the north shore of Departure Bay, about two and one-half miles north (and forming part) of the twin harbor of Nanaimo port. Departure Bay is one of the beautiful inlets off the Gulf of Georgia. Newcastle and Gabriola Islands lie to the southeast of the entrance to the bay, and the water is of such uniform depth that no buoys are necessary, and vessels can lie in any part of the bay with safety. A narrow gauge railway connects the wharves with Wellington, about three miles distant. There are capacious bunkers attached to the wharves, which are filled from a platform on a higher level, reached by the track at some 35 feet above the wharves. About 2,000 tons of coal can be stored in these bunkers. The shipping offices and some repair shops, and the dwellings of the officials and employes engaged in the despatch of the loading, are on the hillside, and the shores of the harbor are dotted with houses and enclosures, which, with the surrounding forest and its shrubbery and Mount Benson in the back ground, give a charming view to the beholder-more than one has remarked that it reminded him of the Bay of Naples. The north point of the bay and the fine adjacent sloping ground are bounded by high ridges of picturesque rocks from which there is an entrancing prospect of the country towards and beyond Nanaimo, straight down the magnificent sheet of water called Exit passage and over Gabriola Island, rising like a swan out of the water, with

the noble Northumberland channel laving its breast; thence to south and eastward a splendid panorama extending from Mount Baker (14,000 feet, the Mount Blanc of the State of Washington), along the mainland of British Columbia, and across Texada and Lasqueti Islands northwards, is spread before the eye. This site is destined to be the future Scarborough of the county.

At the several wharves of Dunsmuir & Sons, there are well designed shutes and means for loading without breakage (not that there is much fear of breaking up the hard blocks of Wellington coal, sent from the mines for shipment, in the process of loading), and rapid despatch of vessels. At a push 1,500 tons can be put on board per day. The water is deep enough for the largest ship at all stages of the tide alongside the wharf. At busy seasons the harbor is well occupied with shipping.

The narrow gauge railway is 45% miles long, the width being two feet six inches. From the wharves a considerable ascent has to be overcome, and in the first third of the distance the line has to make a long loop or overlap. The ascent is with the empty waggons, and the descent with full ones from the mines. The rolling stock is very efficient, and consists of six locomotives, from eight up to twenty tons, and 250 waggons, for discharging endwise, of three tons.

The old Wellington slope, now disused, at North Wellington, or Wellington (proper) was the place where, in 1869, coal was discovered by the late Hon. Robert Dunsmuir (whose ownership descended to his relict, Mrs. Joan Dunsmuir, of Dunsmuir Castle, Victoria). Before the old slope was finished it was carried down about 1,000 yards to a tenth level, and better coal was never mined, either for quality or profit, as the vast fortune accumulated by Mr. Dunsmuir testifies.

The No. I pit of Wellington colliery is near to Departure Bay, and was put down to the coal about 15 years ago, but excepting the taking of a little coal out of one of the upper seams, no mining was done. In the fall of 1891 work was resumed and is continued, the old shaft being enlarged. The seam will be prospected and the expectation is that good coal will be won. The railway is near at hand.

Nos. 3 and 4 pits are connected (No. 3 is in South Wellington). No. 3 is 17 x 7 feet and 200 feet down to the coal, which is 10 feet thick there, and averages 6 to 11 feet, all hard and good "Wellington" coal, of the description known as hard bituminous. The workings, as are all those of the mines of Messrs. Dunsmuir & Sons, are on the pillar and stall method, and in this mine are from a slope, the top of which is about 75 yards in a southerly direction from the bottom of the shaft. This slope is down 750 yards on a gentle grade with good hard coal all the way, varying in thickness from eight to ten feet. Ventilation is by a fan (the first erected in this district) on the top of the up-cast shaft. The fan is 30 feet in diameter and 10 feet wide.

No. 4 pit is on a bluff overlooking the valley, and is 633 feet deep, with a borehole at the bottom 63 feet further. In sinking this pit a seam was struck at the depth of 350 feet, but this was at the time thought not to be the Wellington seam, and the pit was continued to the greater depth, as it turned out unnecessarily, though it was useful as an exploration of the measures. The shaft is 700 yards east of No. 3 pit and about 250 yards in a northeasterly course from the foot of the slope in No. 3. A railway of one mile connects the pit with the North Wellington Railway. After over-

coming some faulty ground (that had misled them when sinking), and getting into the seam, the coal proved to be of Wellington first-class coal, varying from eight to twelve feet thick, leaving about two feet of hard coal for a roof. The workings are connected with No. 3 pit. Ventilation is by a fan and steam jet; the shaft is partitioned off, the union with the other pit obviating a second shaft. About 60,000 cubic feet of air per minute is circulated. The pit head and loading arrangements are of the best and work almost automatically. The hoisting, tippling and screening, and loading into the waggons for shipment are carried out without a hitch and with the utmost celerity and ease. The general manager of the Wellington colliery is John Bryden, M.E.; he is a thorough master of the art and science of mining and mechanical engineering and is also well versed in the geology of the island. To Mr. Bryden, with his corps of able assistants, is due the successful application of many mechanical labor-saving contrivances in the works and about the pits of this extensive and important colliery, with the satisfactory resultant of profitable returns, as well as despatch and facility in conducting the mining operations. The coal from No. 3 pit is brought up an incline to join the North Wellington Railway system. The output of these mines has from various causes latterly varied, and at the present time, partly owing to the heating of No. 3, the mines are standing idle, also to help the diminution of output during the demoralizde state of the San Francisco market. It is, however, the intention to start up again immediately, if arrangements can be effected.

No. 5 pit is in North Wellington, about 1,000 yards in a northerly direction from No. 4. The pit is 18 x 8, and is down 234 feet to coal, which was 13 feet thickhard Wellington coal; this was done on 30th August, 1885. Ventilation is by a fan of large size on top of an upcast shaft, and 90,000 cubic feet of air per minute is circulated ordinarily. The same remarks as those on pithead, etc., will apply to this pit. Here there are sidings from the E. & N. Railway, and 25 ton cars are loaded with coal for Victoria consumers and the railway engines. Messrs. James Dunsmuir and Alexander Dunsmuir, and Mr. John Bryden, in addition to Mrs, Joan Dunsmuir, are proprietors of a controlling amount of stock in the Esquimalt and Nanaimo Railway Company (including its fabulously valuable mineral lands, and several million acres of general lands on Vancouver Island, known as the "Island Railway Belt." The upset price of the land, subject to reservation of minerals, merchantable timber, quarries, etc., is \$3 an acre. The railway company also own the foreshores lying off their "belt," and the rivers, streams and lakes therein—a truly goodly heritage. Mr. Alexander Dunsmuir is president of the company, and his brother and Mr. Bryden are directors. The coal in No. 5 pit averages from four to ten feet in thickness, and the workings are very extensive.

No. 6 pit is fully 900 yards east of No. 4, and near No. 2 of the East Wellington Company's colliery. It reached the Wellington seam on the 1st May, 1889, at a depth of 340 feet from the surface. Shaft is 18 x 8 feet. Coal eight feet thick, of the best quality. This pit is connected with and has a travelling road to No. 5 pit; both pits are, however, otherwise kept independent of each other. Ventilation of No. 6 is by a Murphy fan, circulating about 40,000 cubic feet of air. The coal is proving good and hard, from six to eight feet thick in general, with a few thin places; these can be worked longwall, and will be the only workings of that kind in the colliery, as

the plan is that of pillar and stall, combined with a division of the several mines into districts and separate splits for ventilation.

Further south is a tract of mineral land held by the firm, known as "Jingle Pot," acquired by the late Hon. Mr. Dunsmuir from Sabiston and Horne, and here a slope, called No. 2 slope, has been driven. At the top the coal was soon got into, about five feet thick, good and hard, but after some distance the coal was found to be down below the line of the slope, then 150 yards in, and work was suspended.

Immediately south of the New Vancouver Coal Company's "Southfield," some years ago, a slope was driven into the sean, below a bluff, just under the E. & N. Railway track. This slope was energetically worked for a long distance, and the mine, named the "Alexandra mine," was looked to as a formidable competitor with the Southfield mine, but operations were suspended at a time when the miners declared that there were many favorable banks of coal passed through that they would like to work by contract, at rates that would be an inducement to the owners. The distance from the headquarters of Messrs. Dunsmuir & Sons at Wellington, however, who had unlimited reserves of first-class coal at hand, was, it is understood, the reason that Mr. Bryden gave for not desiring to have his attention distracted by this distant mine, and for not continuing mining there. It is not unlikely that working will be started at the Alexandra mine in 1893.

The coal statistics of the Wellington colliery since 1890 are as follows—(Vide the "Canadian Mining Manual 1890-1, for statistics of 1889, and analyses of coal):

YEAR. 1800	Output. Tons.	Exports.	Provincial sales, etc.* Tons.
1890	174,496	106,281	68,769
1891	345,182	282,452	54,734
1892	290,000	180,625	105,000

The diminution of output in 1892 was intended to check the market at San Francisco, where it was folly to send an article of the high class of Wellington coal to be sacrificed. The corner has now been turned, and the year 1893 will show a return of the Wellington colliery to its normal power of production.

The number of persons in the employ of the Wellington colliery averages from 750 to 800, a large number of whom dwell in the houses belonging to the colliery in the old town of Wellington, at moderate rentals, while a new townsite, laid out by Messrs. Dunsmuir & Sons, near to the old town, is being built upon, and stores and town institutions are springing into existence at a rapid rate. This departure from the old time policy of the utmost conservancy in dealing with their large estate may yet be applied to other parts of the estate, and thus the settlement of the country will progress in true colonistic fashion, and that without any possible detriment to the mining interests.

Although the towns at Wellington do not yet possess electric or gas lighting, as at Nanaimo, Messrs. Dunsmuir & Sons have not omitted entirely the application of

<sup>\*</sup>These quantities include fuel used in furnaces, miners' coal, etc,-about 10 per cent. of output.

electricity in their mines; pumping is to be done by electricity—by a triple 6½ inch pump, said to act like a charm—the machinery being on the point of trial, and probably further use of electricity will be made in the mines at Wellington, if its use should prove economical. Messrs. Dunsmuir & Sons own a commercial coal dealing depot and establishment in San Francisco, with large yards for storing coal when required, and the splendid steam colliers "Wellington" and "Costa Rica," and other vessels, are owned by the firm and employed in carrying Wellington coal to San Francisco.

The East Wellington mine, belonging to the East Wellington Colliery Company, principally owned by Mr. R. D. Chandler of San Francisco, is situated to the southwest of No. 6 shaft and Northfield mine. Two shafts 8 x 18 feet are down to the coal in the Millstone Valley, of 200 and 270 feet depth. Ventilation is by a Guibal fan, circulating 28,000 cubic feet per minute. The coal raised at this mine is of first class quality, none better entering the market, but the seam has, with some valuable exceptions, proved thin and expensive and difficult to mine at a profit, unless the prices rule in its favor. Still the plucky proprietors are indomitable in their exertions to get into a more productive portion of their goodly estate, and are deserving of success. About 140 men are employed in and round the mines, and an average of 150 tons of coal is put out per day when at work; the workings are entirely longwall. The coal is disposed of almost entirely at San Francisco, where Mr. Chandler carries on the coal business, his article always commanding a ready sale for domestic use at top prices. All that is needed is more coal of the same quality as that now mined to ensure immense returns. Mr. W. S. Chandler, son of the proprietor, who is a certificated manager, is in charge of the colliery. A narrow gauge railway runs the coal down to the southern shore of Departure Bay in 30 waggons, tipping endwise, of 41/2 tons.

The company own two locomotives. The wharf is commodious and well situated for shipping. The regular steamer "Empire," owned by Mr. Chandler, makes regular trips between San Francisco and Nanaimo as a collier, and with the aid of a few sailing vessels has carried the output of the mine to market. At the mine there is a steam sawmill of 12,000 feet capacity per day. The mining village, with its hotel and stores, is well ordered, and the people are doing fairly well.

The coal statistics of the colliery are as follows:-

YEAR.	Output. Tons.	Exports. Tons.	Provincial sales, etc.*
1890	44,602	35,132	8,484
1891	41,666	36,181	6,918
1892	32,000	27,761	4,000

The Union colliery, in the Comox coal area, about 60 miles north of Nanaimo, is owned and operated by the Union Colliery Company. The works were begun in the spring of 1889, in the lifetime and under the personal direction of the late Hon. Robert Dunsmuir, then president of the company, and considering the extraordinary

<sup>\*</sup> Including coal used in furnaces, etc.

difficulties he had to encounter in subduing natural obstacles presented by the country in which it was decided to open the mine and construct 12 miles of railway through the same, the success of Mr. Dunsmuir in constructing the works and opening the mine in, as he was pleased to express it, "a miner-like manner," is a lasting monument to his administrative ability. Since the decease of Mr. Dunsmuir his son, Mr. James Dunsmuir, a thoroughly practical man, has succeeded to the presidency of the company, and has continued the energetic policy of his father in the introduction of modern machinery, and not least the power of electricity, to make the Union colliery second to none on the Pacific slope for the possession of modern appliances and improvements in mining. It is impossible to do justice to the merits of the Union colliery in the limited space of an article on the general state of the coal industry. The able reports of the Government Inspector of Mines for British Columbia, Mr. Archibald Dick, made annually to the head of his department, afford most interesting details of the progress of the Union colliery from its inception in 1889 to date, and such reports can be readily obtained, together with all information relating to coal and other mining regulations in force in the province, by application to the genial and obliging Minister of Mines for British Columbia, the Hon. James Baker, of Victoria, B.C.

Two tunnels or adit levels, of 700 and 1,200 feet, have been driven into two of three seams that crop out on the face of a high bluff. The coal produced is hard and good, but thin, from two to three feet thick, with a strong sandstone roof. This mining is longwall. The ventilation is by a furnace built up at the outcrop of the coal. No. I shaft was put down and coal prospected from it. It has been standing, pending other work.

No. I slope has been driven in upwards of 2,400 feet in good hard coal, resembling Wellington coal in most respects. The workings are by levels from the slope, in some of which the coal is improving. Upon the pillar and stall system the average height of the seam is four feet. Ventilation is by Murphy Fan of 8 feet diameter on an upcast shaft, passing 25,000 cubic feet of air per minute. No. 2 slope was commenced in the summer of 1890, at a distance of a mile north of No. 1 slope. This slope, afterwards altered in name to No. 4 slope, is down 850 yards in coal varying from five to eight feet thick. The coal is hard and of like character to the "Wellington." The workings are by pillar and stall. A series of bore holes ahead of the slope show good prospects, and are verified as the slope progresses.

Ventilation is by a Guibal Fan, circulating 45,000 cubic feet running slow. The coal is worked by piliar and stall, and is cut in great part by coal mining machinery from the Jeffrey Manufacturing Company, Columbus, Ohio. This machinery is operated by electricity by a 100-horse power dynamo. There are four motors with coal cutters. A Stanley heading cutter is also used in this mine. The work done has proved a saving of powder, coal and labour, and in places where such machinery can be used, its use may be economical. The winding engines of this slope are very powerful, of 100-horse power, and equal to great future work, which will undoubtedly be required of them when the mine has developed, as intended by the management, into one of the largest concerns on the coast.

Mr. Francis D. Little, the general manager of the Union Colliery, is a man holding advanced views as to the adoption of every possible mechanical means for economizing labour and time, and facilitating the proper performance of needful work, and evidence of his skill in this respect meets the eye at all points of the works.

At the mine is a sawmill of 20,000 ft. per day. The construction of the railway involved several feats in engineering in bridge work. It is a standard gauge, and coal is conveyed to the shipping wharf, on Bayne's Sound, by cars 25 tons burden, and locomotives of 50 tons. The company owns 1,025 cars, and four powerful locomotives, two of 12-inch cylinders, one 14 inch and one 16 inch. The wharves are upon the most approved model. The immense steam colliers "San Mateo," "San Pedro," and others of 5,000 tons carrying burden are rapidly loaded.

The company own diamond drilling machinery of the most approved make and power, which is being put to good purpose in exploring the part of the Comox area owned by the company.

In consequence of the state of the San Francisco overstocked market, the Union colliery has only been worked for about half the year 1892, but now the mines are going at full power, and will be developed to their utmost capacity by the management.

The coal statistics of Union Colliery are as follows:-

YEAR.	Output. Tons.	Exports. Tons.	Provincial Sales, etc. Tons.
1890	69,537	74,048	1,481
1891	114,972	103,960	294
1892	94,000	60,535	30,000*

It may be said of the mines of Vancouver Island, that as a general thing they are remarkably free from gas; the mines throughout are worked with naked lights. The possible danger from dust is carefully studied by the Government Inspector and the mining managers, and wherever a doubt arises as to the dryness produced by the breezy ventilation of the immense fans now doing such excellent work in ventilation, causing the accumulation of dust to a dangerous degree, water is brought to bear in sprays to dampen the atmosphere and allay the dust.

The wages paid in the province to the miners and mine labourers are as high as in any coal mines on the continent, and generally the workmen are well provided with house accommodation, and have the advantage of free public schools for their children.

The outlook for the coal industry of Vancouver Island for the year 1893 is very bright indeed, and the coal owners are in good heart. The output and shipments will be augmented all round, and at the end of the year the trade will no doubt have recovered its ascendency in the market, both as to volume and prices realized, with a probable satisfactory increase.

Samples of the different coals referred to in this brief notice will be found on exhibition at the "World's Fair" in Chicago, and be subject to any test desired.

NANAIMO, B.C.

S. P. PLANTA.

<sup>\*</sup> This amount (30,000) comprises coal on hand. (For statistics for 1889, vide "The Canadian Mining Manual, 1890-1.)

## PLACER GOLD MINING IN BRITISH COLUMBIA.

T is commonly said in reference to the British Columbia gold mines, that the rich "placers" are already practically worked out. This is true only in the sense that they no longer contain the extremely rich deposits which yielded so largely under the primitive methods employed in the early days. For some years the "hydraulic" system has been employed to wash down through a flume all the sedimentary deposits of the creeks, the gold being caught in riffles and by mercury placed in the flume.

This system is now being adopted more extensively than ever, not only to work creek deposits as formerly, but is applied to the large benches and flats along the Fraser River and elsewhere. In addition to being able to work the fine gold areas profitably by this method, there is always a chance of striking an older and higher river channel, and thus finding coarse gold and better "pay." Such a channel as this is now reported to have been found near Lytton. Both at Yale and Lillooet, as well as Lytton, mining of this kind is now being carried on with good results. This work is highly creditable to the promoters and of undoubted benefit to the country, where the land so worked is unfit for agricultural purposes, but when suitable for cultivation there is a grave doubt as to the advisability of allowing it, as the ground thus worked is rendered useless for evermore. In British Columbia, and especially along the Fraser River, where the agricultural lands form such a small percentage of the whole, this argument has particular force. Years ago in California this question was argued before the courts, and this style of mining was prohibited, it being clearly shown that the returns from the soil before many years outweighed the more speedy results of the mining, besides keeping in the country many more citizens. There may be special facts in regard to British Columbia, it being a new country, where the immediate good results will go on bearing fruit and perhaps compensate for the future loss of the land. The early history of the placer mines of British Columbia is well given in the "Mineral Wealth of British Columbia," by Dr. G. M. Dawson, C.M.G., of which the following is an extract:-

"The first authenticated discovery of gold within the limits of what is now the Province of British Columbia, occurred at Mitchell or Gold Harbour, on the west coast of the Queen Charlotte Islands. The discovery created considerable interest at the time, but was in no way connected with the Fraser River excitement, and general commencement of placer mining, which occurred later. As, however, the matter is of some historical interest, and as several versions of the affair have been given, the following notes derived from Mr. J. W. McKay, who was conversant with all the circumstances, at the time, are inserted here: The first gold was a nugget accidentally found by an Indian woman on the beach in 1851. After a part had been cut off, it was taken by the Indians to Fort Simpson and sold there, weighing, as received, between four and five ounces. The nugget was then sent by the officer in charge, to

Hudson Bay headquarters at Victoria. The Company in the same year sent the brigantine Una to the place of discovery, where a quartz vein seven inches wide and traceable for eighty feet was found, and reported to contain twenty-five per cent. of gold in some places. Some of the quartz was blasted out and shipped, but the brigantine was lost on the return voyage, at Neah Bay, near Cape Flattery, in the month of December. In January, 1852, a U. S. brigantine, named the Orbit, which was on the rocks in Esquimalt Harbour, was bought by the Company, registered under the British flag, re-named the Recovery, and sent north with 30 miners in addition to the ship's company, the miners going 'on shares' in the venture. Three months were spent in getting a cargo of the quartz, which was eventually sent to England, the miners receiving \$30 a month each as the result. Meanwhile, the discovery having become known, several little vessels from San Francisco followed the Recovery to the Queen Charlotte Islands, and H. M. S. Thetis was sent from Valaparaiso to keep order. The deposit proved, however, to be quite limited, and these vessels as well as the \*Thetis, shortly left. Soon after, a vessel named the Susan Sturgiss arrived, and the captain (Rooney) collected a quantity of the quartz which had been discarded by the Una expedition, and taking it to San Francisco, realized \$1,400 on it. A second trip made by this vessel in the same year, ended disastrously, the vessel being captured by the Indians at Masset, and the crew kept as prisoners for some time until released by the Hudson Bay steamer Beaver. It would appear that gold to the value of about \$20,000 may have been obtained from this little vein, while an estimate as high as \$75,000 has been made.

"It is now difficult to ascertain under what precise circumstances the first discovery of gold placers on the mainland of British Columbia occurred. Little attention was at first given to accounts of the finding of small quantities of gold, and at a later date, when gold mining sprung into importance, numerous stories respecting its discovery were invented or exhumed.\* One statement, is to the effect that the Hudson Bay Company's agent at Kamloops had bought gold from the Indians as early as 1852, but, if correct, the amount purchased must have been very small. In 1855, a servant of the same company discovered gold near Fort Colville, a short distance south of the international boundary, and moderately rich diggings began to be worked in that vicinity. It seems certain that the epoch-making discovery of gold in Thompson River, visiting a woman of their tribe who was married to a French Canadian at Walla-Walla, spread the report that gold, like that found at Colville, occurred also in their country, and in the summer or autumn of 1857, four or five Canadians and half-breeds crossed over to the Thompson, and succeeded in finding workable placers at Nicoamen, on that river, nine miles above its mouth. On the return of these prospectors the news of the discovery of gold spread rapidly. It is also probable that their arrival on the Thompson caused the Indians to take an interest in gold mining, for we read in a despatch of Governor Sir James Douglas, that from October 6, 1857, to the end of that year, three hundred ounces of gold had passed through the hands of the Hudson Bay Company, this amount being all, so far as

<sup>\*</sup> See Bancroft's Works. vol. xxxii, chapter xx,

known to Douglas, which had been obtained. Douglas speaks of the region including the Lower Thompson, from which the gold came, as the "Couteau Country."

"Nearly ten years previously, in 1849, gold had been discovered in California, and that country was swarming with a cosmopolitan population of gold-seekers; thus when the discovery of gold in the north became known and authenticated by the exhibition of the gold itself, an extraordinary migration followed. Between March and June, 1858, from 20,000 to 23,000 persons arrived by sea from San Francisco in Victoria, and converted that place (first founded by the H. B. Company in 1843) from a quiet village of 200 or 300 inhabitants, into a city of tents. At the same time, many miners (estimated by some at 8000 in number) reached British Columbia by overland routes from the south. A large proportion of those who arrived at Victoria never got so far as the mouth of the Fraser River, their objective point, and so great were the natural difficulties and the resulting disappointment experienced, that all but about 3000 of this promiscuous migration returned to California before the following January. The inland country was entirely without routes of communication, by nature a singularly difficult one, and unprovided with means for the support of a large population. Meanwhile, by the more fortunate and energetic, the development of its wealth had been fairly inaugurated. The auriferous river-bars in the vicinity of Hope and Yale on the Lower Fraser being the most accessible, were the first to be worked, and the return of gold began to assume important dimensions. The actual shipments made from Victoria during the first five months of work in 1858, are stated as below. --\*

June	,																											*		\$	6	,00	00
July		•	٠							٠				٠		,						٠	٠								45	,00	00
August · · · · September		. ,		*				٠							٠	٠													,		45	,00	Ю
September.		•		*		٠					٠	٠				٠									*	٠	*	٠		1	64.	,00	0
October			•	•			*		*	*			٠	٠	٠	٠	٠			٠	*	٠		٠	٠	٠				2	83,	,00	0
																													-	_	-	H1000 1901	-

"It is impossible here to follow the further progress of gold discoveries in British Columbia in detail, though such facts relating to discovery and former mining, as appear still to possess importance as guides to future development, are mentioned in connection with the several districts and localities to which they relate.† A few words must suffice to indicate in a general way the progress of the army of gold miners, the outlines of the topographical features of the Province previously given, serving to acquaint those not personally familiar with it, with the salient features of the regions which were thus rapidly overspread.

"Before the close of the working season in 1858, some of the adventurers who had come overland from the south, had pushed onward in face of extraordinary

<sup>\*</sup>According to Macfie, Vancouver Island and British Columbia; London, 1865, p. 72. There are said to have been 4000 miners along the Fraser been Hope and Yale, in November, 1858. At Hope 400, and at Yale 1300.

tA mass of information respecting the historical and other features of gold-mining in the Province is contained in Bancroft's Works, vol. xxxii, History of British Columbia. The details there collected may be consulted with advantage, and have been frequently referred to in connexion with localities mentioned in later pages of this report. It must be added, however, that many of the statements quoted by Bancroft must be accepted with caution, having been derived often from the newspapers of the time, and other sources not always trustworthy, but which it has naturally been impossible for the compiler to check, and many of which call for an intimate local knowledge of the country, even to properly correlate.

difficulties—resulting not alone from the roughness of the country itself but combined with the want of supplies and occasional overt hostility of the Indians—as far as Fountain, a short distance above Lillooet on the Fraser, and by the line of the Thompson to Tranquille River on Kamloops Lake. In the following year renewed advance brought a number of miners to the Quesnel River, and in 1860 rich diggings were found at The Forks of the river and over 600 whites were at work on its length, while Antler Creek was discovered and some work done upon it by a few score men—thus fairly entered on the extremely rich central region of Cariboo. Also in this year, good placers were found on the Similkameen, in the southern part of the Province.

"The theory formed by the miners who first worked the fine 'flour' gold of the Fraser below Yale, was that this gold had its origin in richer deposits toward the sources of the great river, and though this theory was only very partially correct as regards the origin of these particular deposits, it none the less served as the impelling force which led to the opening up of the Cariboo district.

"In 1861, Williams and Lightning creeks, Cariboo, the two most celebrated in the annals of British Columbian placer-mining, were discovered, and in this and the following year most of the other rich creeks in Cariboo became known. The first gleanings from the old Cariboo steam-courses were notable. It is estimated that gold to the value of \$2,000,000 had been got out by a population not exceeding 1,500 before the end of 1861. In consequence of those finds a second important migration of miners and others towards the Province commenced before the close of 1861, which continued in greater or less volume till about 1864. A series of letters from a correspondent of the "Times" contributed largely to this result, and extended the area of interest to very wide limits, bringing adventurers from England, Canada Australia and New Zealand. A party of men even set out for Cariboo from Eastern Canada overland, in 1862. Of this party several members lost their lives in the mountains, but some eventually reached their destination.

"A further consequence of the Cariboo excitement was to depopulate almost completely the other mining camps in the Province, even those which were yielding a good average return for work, some promising localities lying untouched for years afterwards, or falling entirely into the hands of the Chinese and Indians.

"In 1863, however, rich placer deposits were found on Wild Horse Creek in the Kootanie region, the extreme south-east portion of the Province. These caused considerable local excitement at the time, and were somewhat extensively worked in the following year and thereafter, notwithstanding the attraction of Cariboo. In 1864 Leech River, in the southern part of Vancouver Island not far from Victoria, was discovered to be auriferous, and in 1865 a number of miners from the Kootonie district were prospecting and working in the neighboring Big Bend (of the Columbia) country, the report of their success resulting in the Big Bend excitement of 1866. This subsided almost as quickly as it had risen, the number of men who rushed to the place being much too great for the opportunities of work.

"Though miners from Quesnel, following the routes employed by the Hudson Bay Company, had reached and worked with some success on Peace River as early as 1861, it was not till 1869 that the richer deposits of the feeders of the Omenica Branch of that river near lat. 56° were discovered, and the Omenica excitement did not attain its height till 1871. In 1872, the rich northern mines of the Cassiar district, on the head-waters of the Dease, were brought to light and a general migration in that direction occurred, which, in 1873, led to the almost complete abandonment of Omenica.

"The discovery of the Cassiar mines carried the miners to the vicinity of the 6oth parallel, the northern boundary of the Province. Gold was next found in paying quantities on the tributaries of the Yukon, still further to the north, in 1880.\* No such rush has occurred to this district as happened in the case of some of those previously mentioned, but in 1886 the miners were at work as far north as lat. 64° 30' having found 'coarse' gold there on Forty-mile Creek.

Granite Creek, a tributary of the Similkameen, was found to yield rich diggings in 1885, and though it has not proved to be as important as at first hoped, it has led to renewed activity in this vicinity.

"While it may now be safely affirmed that gold is very generally distributed over the entire area of the province of British Columbia, so much so that there is scarcely a stream of any importance in which at least 'colors' of gold may not be found, the enumeration of the principal discoveries of important mining districts, shows very clearly that most of these are situated along the system of mountains and high plateaux which comprise the Purcell, Selkirk, Columbia and Cariboo ranges and their north-western continuations, lying to the south-west of the Rocky Mountain Range properly so called, and parallel in direction with it. Of all the gold-producing districts that of Cariboo has proved the richest and the most continuously productive.

"The first part of the annexed table, extending to the year 1875, was originally prepared in Victoria by Mr. Charles Good (then Deputy Minister of Mines and Provincial Secretary) and the writer (Dr. Dawson) in the winter of 1875-76. It was first published in the Annual Report of the Minister of Mines for 1875, and has since been republished annually in the same report, with the necessary additions. It is based throughout on the amounts of gold shipped by the banks, express and other companies from Victoria, this being the best available means of ascertaining the yearly product. It has from the first been impossible to ascertain the amount of gold annually taken away in private hands, largely by Chinese, and no account was obtained of the gold carried south from the Kootanie and Similkameen country, which did not pass through Victoria. To allow for these amounts, an addition of one-third is made to the amount actually known to have been exported, up to the year 1877. In some of the earlier years it is probable that this addition is an under-estimate, while the reverse may hold in the case of the years immediately preceding 1877. Subsequent to the year 1877, an addition of one-fifth only has been made in the British Columbian report. It will thus be apparent that the figures given can only be accepted as a near approximation to the actual yield.

<sup>\*</sup> Whymper states, however, in 1869, that gold had been found in minute specs by employees of the Hudson Bay Company before that date. Travels in Alaska and on the Yukon, 1869, p. 227.

TABLE shewing the actually known and estimated yield of gold; the number of miners employed, and the average earnings per man per year, from 1858 to 1891, in the Province of British Columbia.

YEAR.	Amount actually known to have been exported by Banks, &c.	to repr	int added esent gold d away in te hands.	Total.	Number of Miners employed.	Average yearly earnings per man
1858	\$		\$	\$		\$
(partial return)	543,000			*705,000	3,000	235
1859	1,211,304	1-3rd	403,768	1,615,072	4,000	
1860	1,671,410	11	557,133	2,228,543	1.0	403
1861	1,999,589	11	666,529	2,666,118	4,400	506
1862	1,992,677	11	664,226	2,656,903	4,200	634
1863	2,935,172	11	978,391	3,913,563	4,100	648
1864	2,801,888	11	933,962	3,735,850	4,400	889
1865	2,618,404	11	872,801	3,491,205	4,400	849
1866	1,996,580	11	665,526	2,662,106	4,294	813
1867	1,860,651	- 11	620,217	2,480,868	2,982	893
1868	1,779,729	11	593,243	2,372,972	3,044	814
1869	1,331,234	11	443,744	1,774,978	2,390	992
870	1,002,717	11	334,239		2,369	749
871	1,349,580	- 11	449,860	1,336,956	2,348	569
872	1,208,229		402,743	1,799,440	2,450	734
873	979,312		326,437	1,610,972	2,400	671
874	1,383,464		461,154	1,305,749	2,300	567
875	1,856,178		618,726	1,844,618	2,868	643
876	1,339,986		446,662	2,474,904	2,024	1,222
877	1,206,136			1,786,648	2,282	783
878	1,062,670		402,045	1,608,182	1,960	820
879	1,075,049	-		1,275,204	1,883	677
880	844,856		215,009	1,290,058	2,124	607
881	872,281		168,971	1,013,827	1,955	518
882	795,071		174,456	1,046,737	1,898	551
883	661,877		159,014	954,085	1,738	548
884	613,304		132,375	794,252	1,965	404
885	594,782		122,861	736,165	1,858	396
886			118,956	713,738	2,902	246
887	753,043		150,608	903,651	3,147	287
888	578,924		115,785	693,709	2,342+	296
889	513,943	11	102,788	616,731	2,007	307
890	490,769	"	98,154	588,923	1,929	330
891	412,029		82,406	494,436	1,342*	423
91	358,176	11	71,635	429,811	1,199	358

Total known and estimated yield of gold, 1858 to 1891.... 55,621,974

<sup>\*</sup> Waddington's estimate.

<sup>†</sup> Exclusive of a number of men working on or prospecting for quartz.



### THE

# CANADIAN MINING MANUAL.

## ACADIA COAL CO., Ltd.

Incorporated by Act of the Legislature of Nova Scotia. Authorized Capital \$4,000,000; \$3,846,100 issued unassessable. No bonds or mortgages.

### Directors:

J. W. Clendenin, President, I Broadway, New York,
Bryce J. Allan, Boston,
H. Montague Allan, Montreal,
Johnston Livingston, New York,
E. S. Sandford, New York.

Broadway, New York,
Sir George Elliot, Bart. London,
Sir James Anderson, London,
J. C. Parkison, London,
J. Pierpont Morgan, Jr., New York.

Head Office: Henry S. Poole, F.G.S., M.E., General Manager, Stellarton, N.S. J. Geo. Rutherford, M.E., Asst. General Manager.

Formed to acquire and work coal areas in the County of Pictou and elsewhere in the Province of Nova Scotia. The coal disposals for the past four years have been:—

#### Coal Sales 1880.

To	Nova Scotia		٠.									175,274	tons
66	Prince Edward Island	٠.						٠.	٠			23,541	66
66	Quebec	٠.			٠,		٠.			٠.	٠,	13,594	6.6
66	New Brunswick							 			٠.	16,371	66
	Newloundland											FO	66
	United States											mQ.	66
	Colliery employees			٠	٠.	٠,		 			٠.	5,730	"
	Total disposals	18	89.									235,346	

#### Coal Sales 1890.

	10/0.		
		Round.	Slack.
T	New Brunswick	14,260	2,615
-	Newloundland		49
	Nova Scotia	OA FFO	64,836
66	Quebec.	3,863	20,051
66	Other countries.	22,040	463
	bunker steamers	18 04F	289
66	Colliery employees	10,945	1,646
		-	1,040
	Total disposals 1890	158.772	00.085

### ACADIA COAL CO.—Continued.

Coal Sale	s 1891.		
		Round.	Slack.
To Nova Scotia		15 006	72,692 2,889
" Newfoundland " Prince Edward Island " Quebec		16,032	17,545 89
" Öther countries. " Bunker steamers. " Colliery employees.		15 010	23I 1,079
Total disposals 1891.		. 160,660	94,571
Coal Sales	1892.		
	Round.	Slack.	Total.
New Brunswick. Nova Scotia Prince Edward Island Quebec. Colliery employees. Consumed by engines. Consumed by coke ovens. Bunker steamers.	96,559 6,007 4,784 4,440 15,110 3,525	2,196 27,238 15,347 38 1,056 13,149 41,358 43	16,268 123,797 21,354 4,822 5,496 28,259 44,883 7,662
Totals		100,425	252,541 58

Acadia Colliery, at Westville, 3 miles from Stellarton. Mine Manager: James Maxwell; Overman: F. Crawford. 240 persons employed above and below ground, 1891.

Seam of 10 feet worked : dip averages 27 deg. ; slope, 3,600 ft. ; extreme vertical depth, 1,500 ft.

System of working; in lifts of 400 ft., counterbalance planes every 400 ft., with few primary narrow bords, driven inbye, followed by prompt pillar working outbye from boundaries.

Ventilation by fan, 24 ft. by 8 ft., iron casing; engine 20 in. by 20 in. cut-off; 17" water-gauge, barometer, etc.: Liveing's gas indicator.

Lamps-Mueseler and Marsaut.

Hoisting engine on slope, pair 32" cyl., 60" stroke direct; drum, 14 ft.

Pumping—Duplex compound condensing 22x11 in.x24in.; rams, 5.5 in.; column length, 2,400 ft., vertical head, 990 ft., wrought pipe, tarred, 6 in. upset ends vanishing threads, metal flanges, no leaks; steam pressure on top 105 lbs., pipe 4 in. covered with infusorial earth from a local deposit; air feeder added to air chamber; auxiliary duplex compound condensing 14 "x 8 "x 16" at bottom of pit; head 500"; total length steam pipe, 3,800 ft.

Boilers—Water tube; fuel, culm; grates, perforated plates, and Howe's raker with steam jet in ashpit.

Screens, double—Primary, 6 in.; secondary, ¾ in. apart curved; 5 sizes of coal; elevator, revolving and shaking screens; Clarke's jig.

A specimen of coal from this colliery gave :-

TT.		
Hygroscopic water	2	'IO
volatile combustible matter		173 17
Traca carbon		· [7
ASH	7'	56
Sulphur		F0

Albion Colliery, at Stellarton, on I. C. Railway; J. Dunbar, Manager; A. McDonald, Overman. 480 persons employed above and below ground, 1891; railway second built in America; locomotives include "Samson," built in 1838; exhibited at Chicago Exhibition and sold in 1891 for World's Fair; main seam, 38 ft. thick; 148 ft. lower, deep seam, 22 ft. thick; Foord pit, vertical, 900 ft. deep; sunk to main seam; scene of explosion in 1880; loss of life, 44; workings now free of water; machinery massive; hoisting engine, 38" cyls., 5 ft. stroke, 18 ft. dia. drum; Cornish pumps, 62 in cyl., 9 ft. stroke; beam 34 ft. long, 7 ft. deep in the middle; weight, 18 tons; working barrel, 18" dia.; lately equipped with a steam revolving tippler; a Briort movable screen from Drifton, Pa.; 35 ft. belt for cleaning thoroughly the coal; shaking screens; steel pit head frame 50 ft. high, and new bank head; independent condenser on hoisting engine. Fire has been in the old rise workings for 25 years and getting down to the Foord pit required the used workings to be again sealed.

Air-compressors in course of erection at time of explosion, and now not in use; steam cyls., 36"; dia., do., 40"; stroke 6 ft.; flywhcel, 22 ft. dia.; weight 20 tons; present workings in lower seams; capacity 1,000 tons per diem; ventilation by fans; the latter 30 ft. dia. by 10 feet wide; lamps, Mueseler; coal used for coking purposes; the latter 30 ft. dia. by 10 feet wide; jamps, proceed, contract the following 125 ovens; bee-hive, 10 ft. diam.; average pitch of seam, 22 degrees. The following 125 ovens; bee-hive, 10 ft. diam.; average pitch of Seam, 22 degrees. The following 125 ovens; bee-hive, 10 ft. diam.; average pitch of Seam, 22 degrees. The following 125 ovens; bee-hive, 10 ft. diam.; average pitch of Seam, 22 degrees.

Main Seam:	indisor conege, Nova Scotta :—
Hygroscopic water Volatile combustible matter	1.48
Fixed carbon	66.50
Ash Deep seam :	
Hygroscopic water	
Volatile combustible matter	2.54
	8.50
This coal cokes well, and is largely used be	oth for house and steam purposes.

Vale Colliery, 6 miles east of New Glasgow, J. W. Sutherland, Manager; James McIntosh, Overman. 240 men and boys employed in 1891; works two seams; Mc-

Bean, by slope 3,100 ft. long; dips 14° to 35°; vertical depth, 1,600 ft.

Six foot seam; slope 1,900 feet; outcrop for 500 left unworked; a new winning ventilated by compression fan, 16 ft, by 6 ft.; engine 10 in. by 16 in. An analysis of a specimen of coal from this s

Hygrosponia	CL.	 5	50	LV	C		-														
Hygroscopic water .									٠				٠				٠,		٠.		2'22
Fixed carbon Ash (white)								٠			٠	,	٠	 		٠	,		٠.		59.70
11311 (WILLE)		 ٠.																			m.Q.

## ADAMANT MANUFACTURING CO. OF AMERICA.

Authorized Capital \$500,000.

### Officers:

E. W. Parmelee, President. C. T. Rockway, Treasurer.

W. B. Cherry, Manager.

#### Head Office:

W. B. Cherry, Manager, 309 East Genesee Street, Syracuse, N.Y.

### CANADIAN OFFICE:

100 Esplanade East, Toronto.

This company owns, and works for gypsum, an area comprising 65 acres at North Cayuga, in the county of Haldimand, Province of Ontario. Small force employed. It also operates a mill for the manufacture of Adamant at Toronto, the output from which in 1891 was valued at \$10,000. The works at Syracuse, N.Y., are supplied with gypsum chiefly obtained from Nova Scotia and New Brunswick.

Superintendent: J. A. Nellis, North Cayuga, Ont.

## ALABAMA HYDRAULIC GOLD MINING CO.

A private Company, organized in 1878, and composed of the following Shareholders:—

Joseph William Williams, John Lanyon,

Joseph Mason, M.P.P., s, T. H. Flynn, M. Driscoll.

Head Office, Barkerville, B.C.

T. H. Flynn, Superintendent.

Formed to work an alluvial claim five acres in extent, and situate on Mosquito Creek, in the Cariboo district, Province of British Columbia. Eight men employed. Gold dust to the value of \$35,000 has been taken out to date.

## ALABASTINE CO. Ltd.

Incorporated 1885. Authorized Capital, \$50,000, in shares of \$100 each, of which to date, \$28,000 have been subscribed and paid up.

### Directors:

J. M. Wheeler, Paris, Ont. Herbert Haire, Grand Rapids,

M. B. Church, Grand Rapids, Mich. ris, Ont. Geo. Kranenberg, Grand Rapids, Mich., Chas. R. Haire, Holyoke, Mass.

## Head Office, J. M. Wheeler, Secretary, Paris, Ont.

This company operates extensive white rock gypsum mines in the County of Haldimand, and owns and works in Paris, Brant County, the only grey plaster mines in Ontario. A large portion of their products are used in the manufacture of Church's Cold Water Alabastine, said to be the only permanent water-color coating that can be mixed in cold water.

## ALBERTA RAILWAY AND COAL CO.

Incorporated 20th January, 1889. Authorized Capital, \$1,750,000 in fully paid ordinary shares of \$100, \$1,000,000 in fully paid 6 per cent. preference shares each, and 6 per cent first mortgage debentures for £890,000, with coupons payable January 1st and July 1st, and the principal repayable at 105 on January 1st, 1920, or earlier, at 115, at the option of the Company on six months' notice, power being reserved to purchase the debentures in the market at a price not exceeding 115. Of this £890,000 of debentures £172,400 was taken by the bond-holders of the North-Western Coal and Navigation Company, and the balance was issued to the public through the Trustees Executors and Securities Insurance Corporation, Limited, at 105 per cent.

#### Directors:

Elliot T. Galt, Lethbridge, Alta., Managing Director.

## Head Office: George Edwards, Secretary, 37 Old Jewry, London, E.C.

Formed to take over and control the lands, works, mines and railways formerly owned and operated by the North-Western Coal and Navigation Company (Limited).

The Company owns the Lethbridge Collieries, at Lethbridge, in the Province of Alberta, in the North-West Territory, and has constructed and now operates a line of railway, running from the main line of the Canadian Pacific Railway at Dunmore to Lethbridge, a distance of 110 miles, and from Lethbridge to the International Boundary, 65 miles, from which it is continued to Great Falls, Montana, a further distance of 133 miles, or an aggregate mileage of 308 miles. It also has a land grant for about 720,000 acres of farm lands. Average labor employed about 800 persons. The quantity of coal raised in 1890 was 129,000 (short) tons; in 1891, 143,000 tons; in 1892, 142,000 tons. Estimated value of engine and machinery equipment at Col-

liery, \$1,000,000.

The workings consist of entries made from the level of the valley, and four shafts sunk from the level of the prairie to the coal, a distance of about three hundred feet, and half a mile apart. From the river valley the coal can be seen cropping out along the banks, and dipping generally in a north-west direction. From the valley there have been eight double entries working out the coal; all but two have, however, been worked out to the required distance for the economical working of the coal. The principal entry now at work is a stone drift for about one hundred and fifty yards, and driven at an easy gradient to strike the coal at a lower level. The system of working the coal in this district is by driving double entries, a main and a back entry. These again are connected by ends or rooms about thirty-six feet apart, to allow the These again are connected by ends or rooms about unity-six feet apart, to allow the air to circulate freely, and continue the working of the coal on the pillar and stall system. The main and back entries are driven six feet wide, and every thirty-six feet a room is branched off right and left, driven in the solid coal for thirty feet, and then opened out into a stall about twenty feet wide. The work is now carried on in a breast, keeping the road close to the fast side of the place, the waste part of the working being partially timbered and filled in with dirt. The stalls are now worked forward at right angles to the main entry for a distance of about 250 feet; when this required distance of the stall has been reached by the miner, he opens out the full width of the place, about 36 feet, and takes out the pillar of coal to the waste of the stall, which has been previously worked to the required distance. The general section of the coal as wrought here, is: Shale; coal, 1'6"; hard rib, 3"; coal, 2'10"; hard fire clay, I' 3"; softer fire clay. The main entries are driven straight, and the roadway formed by leaving on the top coal for the roof and lifting about three feet of the fireclay. making a roadway six feet high by six feet wide, suitable for pony haulage, which is the system adopted for drawing the coal from the mine. When the rooms have been formed and the miner has opened out the stall to the required width, the coal is broken up to the full height and carried forward in a breast, as previously mentioned. The mode of ventilation used in the entries is by a furnace built on the back entry, a shaft to the surface, surmounted by a chimney about 50 feet high, giving an adequate amount of air to all the miners. The coal is drawn from the river level to the bank head up a double track incline by a geared engine lifting eight hutches at a time, and weighing in all about 12 tons, not including the rope. When the coal has been landed at the bank head, it is tipped over screens into a waggon which stands on the platform of a weighing machine, and so the amount of each hutch is registered. The bars of the screens are respectively I" and 34" apart, and the slack which passes through the screens is landed in a pit, and again elevated by buckets and passed through a revolving screen with half inch meshes. This revolving screen divides the coal into two classes, nuts and dross. Near to the bank head No. I shaft has been sunk to the coal, a depth of 275 feet, and in connection with it an air shaft has also been sunk, and to this shaft is fitted a Murphy fan 6 feet diameter. This fan will either exhaust the air from the shaft or force it down, as sometimes required by the state of the weather. The reversing of the current of air is made by opening or closing certain openings. The speed of the fan is usually about 200 revolutions per minute. engines for No. I shaft are two 20-inch cylinders, direct acting, on a spirally grooved drum and excellent brake connection. The pithead frame, screening, and general arrangements at this shaft are of the most modern type, including a safety clutch on The winding the cage, so that if the wire rope was breaking, the cage would only descend a few yards until the clutch acted on the guides of the shaft, stopping any further descent.

Nos. 2, 3 and 4 shafts sunk to the coal are all equally well equipped, so that should a greater demand take place for coal, this company could on the shortest notice increase their output to 1,500 to 2,000 tons of coal per day. The coal is of an excellent quality, and is used largely for steam raising purposes, being equally

## ALBERTA RAILWAY AND COAL CO.—Continued.

good for heating and cooking stoves. An average analyses gives: Carbon, 56.20; ash, 6.40; water, 4.90; vol. matter, 32.40.

General Manager: Elliott T. Galt, Lethbridge, Alta., N.W.T.

Mine Manager: W. Stafford.

Land Commissioner: C. A. Magrath.

### ALGOMA MINES CO.

Incorporated Jan. 1886, under the laws of the State of Michigan. Authorized Capital, \$100,000, divided into 4,000 shares, of a value of \$25 each.

### Directors:

S. L. Ballantine, President.

George R. Wallace, B. C. Farrand, S. L. Ballentine,

A. R. Ballentine, W. L. Jenks, J. H. Talbot.

## Head Office: J. H. Talbot, Secretary, Detroit, Mich.

This Company controls some 400 acres of mineral land in the Township of McTavish, near Black Bay, Lake Superior, in the Province of Ontario. Main shaft, 160' deep; drifts, 100'. Mining work was not done in 1892, but operations on an extensive scale will be commenced in the spring of 1893.

## ALICE AND EMMA CONSOLIDATED GOLD OUARTZ MINING CO.

Incorporated 2nd November, 1887. Authorized Capital, \$300,000, divided into 150,000 shares, of a value of \$2 each.

Directors:

Morris Ross, John Grant.

Jas. McB. Smith, T. S. Milligan.

E. Crow Baker.

## Head Office: James McB. Smith, Secretary, Victoria, B.C.

Formed to purchase the Alice and Emma mineral claims on the Main Lode at or near Rock Creek, in the Osoyoos Division of the District of Yale, in the Province of British Columbia, from the Registered owners thereof, for 80,000 paid-up shares of the Capital Stock of the Company, to be called *Issue A*, and \$700 in cash to be paid out of the proceeds of the sale of the first allotment of stock. Also to mine and

work the said mineral claims for the precious metals contained therein, etc.

Owing to lack of capital and the present inaccessibility of the company's property, no work has been done during the past two years.

## AMERICAN ASBESTOS CO.

Registered 18th November, 1. 9. Authorized Capital, £50,000 sterling, divided into 10,000 shares of & sterling. Number of shares taken at date of last return, 4,802; eight stockholders.

#### Directors:

Louis Wertheim, Frankfort, Germany. L. A. Heinsheimer, New York. V. Ehrmann, Frankfort. D. Gabrielson, Liverpool.

## Head Office: D. Gabrielsen, Secretary, 5 Chapels Walk, Liverpool, Eng.

Formed to acquire and work asbestos and other mineral lands in the Dominion

of Canada. In 1888, Mr. Louis Wertheim, the promoter of the Company, purchased from Dr. James Reed, Reedsdale, Que., Lots 27 and 28 (S.W. ½ of each), in Range B, Coleraine, Province of Quebec, in extent some 104 acres. The price stated was \$40,000. Mines and works situated about 1½ miles from Black Lake Station on the line of the Quebec Central Railroad. The mine is equipped with excellent accommodation, and a first-class working plant, including: one 16 x 24 Rand 7" Drill straight line compressor, 5 Rand 3" steam drills, 5 boom and cable derricks, 2 pumps (Blake and Hunt make respectively), 1 Blake crusher (9" by 15"), cobbing, cleaning and fibreizing machinery of unique design, 4 boilers (two 45 h.p., one 80 h.p., one 30 h.p.), Copeland & Bacon hoists, etc. Mill building, 30 x 82; crusher house, 30 x 25, 3 storeys; two engine houses, (one 60 x 48, the other 25 x 45); mill building, 30 x 82, driven by 25 h.p. boiler and engine, vertical 12 x 16; 13 double tenement miners' dwelling houses, 4 cottages, etc. The whole of an estimated value of \$60,000.

Resident Engineer: L. A. Klein, Black Lake, Que.

## AMHERST RED STONE QUARRY CO. Ltd.

Incorporated 1892. Authorized Capital, \$6,000, in 60 shares of a value of \$100 each.

Directors:

John McKeep, Amherst, N. S. James Donalds, Amherst, N.S. | Thos. Dunlap, Amherst, N.S.

Head Office: Amherst, N.S.

Formed to operate stone quarries in the County of Cumberland and elsewhere in the Province of Nova Scotia. Just organized.

## ANDERSON GOLD MINES.

Capital invested about \$10,000.

### Sole Owner:

John A. Anderson, Musquodoboit Harbor, Halifax Co., N.S.

These mines are situated in the Lake Catcha district, about four miles from the village of Musquodoboit Harbor, in the County of Halifax, Province of Nova Scotia. Property comprises 91 gold areas. Small force employed. Property opened by nine shafts, varying in depth from 25' to 102'; 278' of tunnels driven; surface strippings aggregate about 750'. Up to 1st November, 1892, 502 ounces of gold had been produced by the present owner. 10 stamp mill (steam-driven) and other plant, estimated to be of a value of \$6,000.

## ANGLO-AMERICAN IRON CO.

Authorized Capital, \$5,000,000. \$3,100,000 issued.

Stevenson Burke, Cleveland, O., President.

Geo. G. Allen, Akron, O. C. W. Bingham, Cleveland, O.
Geo. W. Short, Cleveland, O. H. P. McIntosh, Cleveland, O.

Head Office: H. P. McIntosh, Secretary, 201 Perry-Payne Building, 103-109 Superior Street, Cleveland, O.

This company owns a three-quarter interest in about 80,000 acres of timber and mineral lands along the line of the Central Ontario Railway, and about 3,000 acres of copper-nickel lands in Dennison Township, Province of Ontario. The iron and timber lands are located between Trenton and Coe Hill, C. O. Ry.; the copper-nickel properties near Whitefish, all in the Province of Ontario. No mining work done at date.

## ANGLO-AMERICAN MINING CO.

Incorporated 15th May, 1890. Capital Stock, \$3,000,000, in shares of \$1 each, one-fourth of which shall be known as development shares.

#### Directors:

John A. Green.

Jas. Tallyard.

Joseph Johnson.

Head Office: Yale, B.C.

Formed to work auriferous ground on the Siwash Creek, Yale District, in the Province of British Columbia; to maintain, construct, purchase, hire, improve and manage flumes, hydraulic works, crushing works, furnaces and other works which may be directly or indirectly conductive to the objects of the company, etc.

## ANGLO-CANADIAN ASBESTOS CO.

Authorized Capital £20,000 sterling, divided into shares of £1 each.

Dividend	paid	for											~		OI.	z, i cat
Dividend Dividend	paid	for	1801	٠.			٠	٠.	×			 		20	per	cent.
Dividend Dividend	paid	for	1802						٠.	•	٠.			20	per	cent.
	Petre	1171	1092						٠.	٠				20	per	cent

### Directors :

W. H. Irwin,

H. F. Watson, J. H. Armstrong,

R. T. Hopper, H. W. Paul,

English Office, 15 Poultry Chambers, London, E.C.,

### CANADIAN OFFICE:

30 St. Francois Xavier Street, Montreal.

This company owns and operates certain asbestos lands in Block A, Coleraine, in the Province of Quebec. Mines located about one quarter of a mile from Black Lake Station, on the line of the Quebec Central Railway. 125 persons employed in 1891. Engine equipment comprises: I Duplex Rand 5 drll air compressor, Ingersoll and Beatty Hoists, I Northey and I Valley Machine Co. pump, one 60 h.p. and one 35 h.p. boiler, 3 derricks, etc. Well equipped with building accommodation.

Mine Superintendent: Capt. W. Prideaux, Desjardins P.O. Que.

## ANGLO-CANADIAN PHOSPHATE CO. Ltd.

Registered 26th February, 1886.

The Preference Shares rank first for 7 per cent. and after that rate has been paid on the deferred shares, both classes rank equally on surplus profit. This preference ceases when the aggregate dividends paid on that part of the capital amount to 50 per cent. Of the preference capital, £46,510, has been issued and paid, and all the deferred shares have been issued and fully paid. The sum of £3,830 secured on mortgage at 5 per cent., is owing to the vendor (Capt. Adams, Montreal).

### Directors:

Capt. Robert C. Adams, Montreal, J. C. Reid, London, Eng.,
J. J. Reid, London, Eng.

### Head Office:

28 Gracechurch Street, London, Eng.,

### AGENT IN CANADA:

## Robert C. Adams, 41 St. Francois-Xavier Street, Montreal.

The company controls about 3,000 acres of mineral lands in Ottawa County, Que., and about 3,750 acres in Ontario, chiefly in North Burgess. Since 1888 it has discontinued work in the Province of Quebec and has been operating the Bobs Lake mines in Bedford, Ont., and the Otty Lake mines and Black Lake mines in North Burgess, Ont., for the production of phosphate and mica. The total output of phosphates of all grades, to 1st Nov., 1892, has been about 8,000 tons. Shipments for 1892, were 450 tons of phosphate and 50 tons of mica.

## ANTHRACITE AND BITUMINOUS COAL CO. Ltd.

Incorporated 9th September, 1889. Capital Stock, \$250,000, in 2,500 shares of \$100 each.

### Directors :

B. E. Chaffey, Winnipeg, Man., President,
W. Hamilton Merritt, Toronto, Ont.,
S. H. Fleming, Ottawa, Ont.,
G. F. Harman, ""

## Head Office: Frank A. Fleming, Secretary, 15 Toronto St., Toronto Ont.,

Formed to acquire and work coal lands in the Dominion of Canada. The property owned is known as the Bow River Mines, and consists of some 1,600 acres of land as under:

619'50 acres in Section 7, Twp. 26, Range 4, W. of 5th Meridian. 296'50 acres in W. ½ Section 18, Twp. 26, Range 4, W. of 5th Meridian. 372'70 acres in Section 13, N. of Bow River, Twp. 26, Range 5, W. of 5th Meridian.

220'30 acres in Section 13, S. of Bow River, Twp. 26, Range 5, W. of 5th Meridian.

91 acres surface area occupied by river and railway.

It is situated on the main line of the C.P.R. at a point about three miles west of Cochrane station. A shaft to a depth of 500 feet has been sunk and some preliminary work done on a promising 7 ft. seam of coal; but work was suspended and had not been resumed at 1st of January, 1893, pending some negotiations for the transfer of the property. About \$6,000 has been expended in plant and prospecting to date.

## ASBESTOS CLUB.

Formed in 1889.

### Officers and Council, 1892:

D. A. Brown, Boston, President; M. Penhale, Black Lake, Vice-President; R. H. Martin, New York, Vice-President; A. M. Evans, Black Lake, Secretary-Treasurer: R. Stather, Black Lake, Asst. Secretary-Treasurer; Council: L. A. Klein, Black Lake; R. T. Hopper, Montreal; John J. Penhale, Black Lake; H. J. Williams, Thetford Mines; B. J. Bennett, Black Lake, Quebec.

Club House at Black Lake, Quebec,

## ATIKOKAN MINING CO.

Incorporated under the Laws of the State of Minnesota, U.S.A., 13th January, 1892. Authorized Capital \$250,000, divided into 2,500 shares of \$100.

### Directors:

A. Snyder, Wm. Getty, M. McMoney, Samuel Meneich. E. J. McLaughlin, Wm. McRae, Jas. Gilbert. A. P. Cook.

Head Office: Wm. Getty, Secretary, 303 Burrows' Block, Duluth, Minn.

Formed to acquire certain iron mining locations in the Rainy River district, Province of Ontario. Exploration work only has been done to date.

# BADGER SILVER MINING CO., OF GILLIES, ONT.

Reconstructed 1891. Authorized Capital, \$250,000, in 50,000 shares of a value of \$5.00 each. Two dividends have been paid, amounting in all to \$37,500, the first on 5th January, 1890, of 50 cents per share, or \$25,000; the other on 5th March, 1890, of 25 cents per share, or \$12,500.

### Directors:

John M. Stowell, President. C. A. Read. Walter Read. C. Preusseur.

Head Office: Walter Read, Secretary, N. E. Corner E. Water and Mason Streets, Milwaukee, Wis.

Formed to carry on the business of exploring, mining, smelting, manufacturing and refining ores of silver, and other ores or metals in the district of Thunder Bay, Province of Ontario. The property owned and operated at date is known (1) as the Badger Mine locations, 200 and 201 T, containing 200 acres; and (2) the Porcupine Location, 96 T, containing 160 acres, all in the Township of Gillies, in the District of Thunder Bay. The mines are situate 28 miles S. E. from the Town of Port Arthur, and 21/2 miles from Silver Creek Station, on the line of the Port Arthur, Duluth and Western Railway. Official returns gave the shipments of ore and bullion up to 4th August, 1890, of a value of \$250,000. Returns of the production of ore in 1891 gave a yield of 3,500 net tons; concentrates and ore shipped, 125 net tons. 1890: men and boys employed, 125; 1891: about 65 men and boys. Plant: One stamp mill, and boys employed, 125; 1891: about 65 men and boys. Plant: One stamp mill, 28 x 92, three stories, with boiler and engine house 30 x 32; two steel tubular boilers, 4 x 16; "Conway" automatic cut-off engine 14" x 20"; Blake crusher; Strauss "Atmospheric" stamp, of a capacity of 20 tons per diem; four frue-vanners. Average daily capacity of mill, 30 tons. Plant at No. 1: boiler and engine house, 24 x 36 feet; one 4 x 16 ft. tubular boiler; one 12 x 24 reversible engine, geared to 3½ ft. drum. At No. 2: one double cylinder, 8 h. p. friction drum hoist, supplied with steam from No. 1 plant, 250 feet distant. steam from No. 1 plant, 350 feet distant.

Mine Superintendent: Capt. Herbert Shear, Port Arthur, Ont.

## BANCROFT IRON CO.

Incorporated 12th September, 1889. Authorized Capital, \$1,000,000, divided into 10,000 shares of a value of \$100 each

### Directors :

Charles J. Pusey, Irondale, Ont. M. F. Brown, Toronto, Thos. Shortiss, Toronto, Giles H. Williams, Toronto, A. F. Wood, Madoc.

## Head Office: Chas. J. Pusey, Managing Director, Irondale, Ont.

Formed to take over the property formerly owned and operated by the Toronto Iron Co. and the Hastings Iron Co., containing in all about 1,000 acres, and situate at Irondale, Counties of Hastings and Halburton, in the Province of Ontario. Only preliminary work has been done and trial shipments made. Nothing new to report in 1891.

## BATTYE FREESTONE CO. (Ltd.)

Incorporated 1890. Authorized Capital Stock \$25,000, divided into 250 shares of a value of \$100 each.

Directors:

George Battye, Wallace, N.S.
Ephraim Lombard, Boston, Mass., | John Gillies, New York.

Head Office: Wallace, Cumberland Co., N.S.

Formed to acquire and work stone quarries at Wallace and elsewhere in the Province of Nova Scotia.

## BEAMSVILLE PRESSED BRICK CO.

Organized 1870. Capital invested about \$30,000.

### Owners:

Wm. Tallman, | W. F. Tallman.

Head Office: W. F. Tallman, Superintendent, Beamsville, Ont.

The quarries and works operated by this company are situate on Lots 22 and 23, in the 1st Concession, Township of Clinton, Province of Ontario, about 1½ miles from the village of Beamsville. Forty men employed. The yearly output is estimated at 3,000,000 brick, and 5,000,000 drain tile. The works were erected in the spring of 1890, and were opened about the beginning of June in that year. The main building is 30 x 40 feet, the engine room 30 x 24, and the clay shed 60 x 102. The engine is 70 h.p., and the pressing machine is of the Simpson patent, with a capacity of 15,000 per day of ten hours. The clay is prepared for the press by grinding and sitting disc nine feet in diameter, in which runs two wheels with 18-inch face. Into this the clay is shovelled in a dry state, and being crushed under the wheels it is elevated to a sieve of 16-inch mesh, through which it falls into a hopper and thence into the press where it is moulded into shape under a pressure of fifty to one hundred tons. From the press the bricks are taken direct to the kilns, which are three in number, and are there burnt to the required hardness. The works are situated alongside the Grand Trunk Railway, where cars are loaded on a switch to be conveyed to Hamilton, Toronto, Montreal, or other market places.

## BEAVER ASBESTOS CO., Ltd.

Incorporated 1890, under Letters Patent from the Local Legislature of the Province of Quebec. Capital Stock, \$100,000, in shares of \$100 each. Fully subscribed and paid-up.

#### Directors .

R. H. Martin, New York, Col. Lucke, Sherbrooke,

Jas. S. Mitchell, Sherbrooke, H. J. Williams, Thetford,

## BEAVER ASBESTOS CO., Ltd.—Continued.

Head Office: J. W. Woodside, Secretary, Sherbrooke, Que.

Formed to acquire and work asbestos and other mineral lands in the Province of Quebec, more particularly Lots 31, 32, Range C, Coleraine, in the County of Megantic, Que. 190 men, 50 boys employed in 1892. Mines situated half a mile from Thetford Station on the Quebec Central Railway. Machinery comprises: two Boilers, 125 H.P.; one single drum and one double drum hoists and one winding engine, built by the Jenckes Machine Co.; four boom and one cable derrick; four steam drills (Rand); one Blake and two Northey steam pumps, &c. Well equipped with suitable buildings.

Mine Superintendent: H. J. Williams, Thetford, Que.

## BEAVER MINING AND MILLING CO.

Organized November, 1887.

## Principal Owners:

General Russell A. Alger, Detroit, Mich. | Col. Frank J. Hecker, Detroit, Mich.

### Head Office:

Col. Frank J. Hecker, Detroit, Mich.

### CANADIAN OFFICE:

J. W. Craig, Superintendent, Beaver Mine, Ont.

This, one of the leading silver producing companies of the Dominion, is the owner of Lots 97 T, 141 T, 95 T, 142 T, 155 T, 146 T, 57 T, 149 T, in the Township of O'Connor, and other mining locations in the district of Algoma, Province of Ontario. An average force of fifty men and boys were employed in 1891. Engine plant and machinery equipment includes; Burleigh 7 drill air compressor; 7 Rand drills; Lane Hoist (drum 51 dia.); 3 Winze hoists; sawmill; 10 stamp mill (Fraser & Chalmers), driven by 200 H.P. engine; 1 Blake crusher, 9 x 14; 1 Dodge, 6 x 10, etc., etc. The workings to date comprise: No. 11 shaft (the deepest), 530 feet; total sinkings of main shafts, winzes and air shafts, 1,700 feet, drifting on vein 6,500 feet; crosscuts, 1,870 feet. Work suspended temporarily while in good ore on 1st November, 1891. Mines are distant 1¾ miles from Silver Creek Station, on the line of the Port Arthur, Duluth & Western Railway; 11½ miles from Murillo Station on the Canadian Pacific; and 29 miles S.W. from the Town of Port Arthur.

## BEAVER OIL COMPANY.

Incorporated under Ontario Statutes 1892. Authorized Capital, \$250,000 in 5,000 shares of value of \$5.00 each.

#### Directors :

S. M. Brookfield,
Hon. S. H. Holmes,
Donald J. Keith,

S. M. Brookfield,
L. G. McKam,
Abner Nelson.

Head Office: Toronto, Ont.

Formed to buy, sell, refine and generally deal in petroleum, paint, oil, and all the by products of petroleum and other oils used for light and fuel, and to sink and work wells, &c. Not fully organized at date of publication.

## BEDFORD MINING CO.

Incorporated 3rd September, 1887. Nominal Capital Stock, \$250,000, in 10,000 shares of \$25 each.

### Directors :

R. W. Folger, President: Sir Richard Cartwright, Kingston, Ont. | Alexander Dunn, | Joseph Bawdon, | M. J. Grady.

## Head Office, Joseph Bawdon, Secretary, Kingston, Ont.

This Company was formed to acquire and work some 3,000 acres of mineral lands in the Township of Bedford, County of Frontenac, Ont., containing magnetic iron ores, red hematite ores, plumbago and phosphate of lime. At date no active operations in force.

## BELL'S ASBESTOS CO., Ltd.

Registered 4th May, 1888. Authorized Capital, £200,000 stg., in shares of £5, £120,000 stg. of which has been allotted and paid up in full. Accounts to December 31st, submitted in February. Dividends for 1888 and 1889 22½ per cent. each year; 1890, 15 per cent; 1891, 10 per cent.

### Directors:

H. A. Bell,
H. Heywood,
John Bell,
A. J. Burnett,
T. B. Lightfoot.

## Head Office: Geo. W. Giles, Secretary, Southwark Street, London, S.E.

Formed to take over the business of Messrs. John Bell & Son, and to buy and work the freehold deposits of asbestos at Thetford, Hayden and Belmina, and elsewhere in the Townships of Thetford and Coleraine, Province of Quebec. The purchase price for these properties was: Belmina £8,394, Thetford at £41,300 stg., and Hayden at £8,000 stg. The quantity of mineral produced as per statistics kindly furnished by the Company, was:—

			389			•						T	'o	011	ıs										1	8	9	0								,	Tons.
No.	I	crue										I			00			1	N	0	I	I	(	r	u	de	2.										1,486
I	II	66													00						İ	_			6	¢											635
												I	, 8	30	00	)																				2,	1121
			189																																	-	Γons.
No.									. ,		,																						 		.,		960
No.				٠	٠.										•		٠			٠.				٠	٠				٠				 				340
1101				•			*	•	•	• •	٠.			•	•	٠					٠	٠	٠	٠					٠	٠	٠	, ,	,				590
																																			-	]	,890

Mines at Thetford Station, on the Q. C. Ry.; 200 men and boys employed; engine and machinery equipment: Norwalk 6 drill air compressor; 4 Blake pumps; 1 pair twin 90 h. p. and 3 upright 30 h.p. boilers, made by the Jenckes Machine Co.; 1 double and 3 single Copeland & Bacon hoists, etc.

## BELL'S ASBESTOS CO., Ltd.—Continued.

"The Directors beg to submit to the Shareholders the Report and audited accounts for the year ended 31st December, 1891.

The result of the year's operations is a net profit of	3	5
Under the terms of paragraph 100 of the Articles of the Association, the Directors place to reserve fund 5,000	4	6
Leaving for appropriation 5,000	0	0
Leaving for appropriation	4	6

1. The payment on the 11th of March of a dividend of 7/6 per Share free of Income Tax, which, with the interim dividend paid in July last, makes a total distribution of 10 per cent. for the year.

2. To carry forward £4,538 4s. 6d.

The trade of the Company in manufactured Asbestos and Machinery shows an improvement during the past year, and the result of the working of the Company's Asbestos Mines in Canada has been favorable."

## BALANCE SHEET, 31ST DECEMBER, 1891.

s.		
s.		
S.		
		d
0		(
17	5	5
12	6	í
	0	5
4	6	
4	5	
	17	4 6

CR.						
By Cash:—						
At Bankers	£ 5,172	s. 5	d. 7	£	s.	d.
By Bills receivable on hand			_	5,279 30,499 25,070	16	4 7 6
London Asbestos Estates	42,306 1,554		9			
By Plant, Machinery, Fittings, Fixtures, and			-	43,861	3	3
Furniture				6,264	17	2
Machinery, &c., thereon.  By Goodwill, Patents, and Trade Marks of the				69,600	17	11
business of John Bell & Son				69,101 10,542		
			,	(260,220	14	5
Profit and Loss Account for the Year E.	edino 2	rst		_		
o Interest on Debentures 3,250 o o By Froi	fit at Lor	idon	and	Branch	£	s. 119 4 92 7
623,611 11 5				7		11 11

## BELMONT BESSEMER ORE CO.

Incorporated 1891. Authorized Capital, \$600,000.

Directors:

Jas. M. Ashley, Jr., Robert L. Major. John T. Sill. Wm. A. Kissam.

Head Office: R. L. Major, Secretary and General Manager, 29 Broadway, New York.

Formed to acquire, work and further develop mineral lands in the Province of Ontario, more particularly an iron ore property formerly owned by T. D. Ledyard, Toronto, and situate W ½ Lot 19, 1st Concession of Belmont, in the County of Peterborough. Twelve men employed (exclusive of men employed in construction of Ontario, Belmont and Northern Railway, which will connect mine with Central Ontario Railway.) The mining work was largely of an exploratory character in 1892, consisted at 31st December, of a shaft 5' x 8', 46 ft. deep; 100', 80', 72', 60', diamond drill holes; ore stripped, 30' x 42'; partially stripped and tested by cross-trenches and test pits 400' x 100'. Average of first 13 analyses: Iron, 66'23; phos., '013; sulp., '0161; silica, 3'88. Analyses of 100 tons shipped to Cambria Iron Co.: Iron, 61'76; phos., '023; sulp., '497; silica, 7'84. The plant at the end of the year comprised one 35 h. p. boiler, one hoisting engine, 7" cyl., 10" stroke, 24" drum; one pump (Northey make), Bullock diamond drill (Bravo type), Ingersoll steam drills, etc.

Superiutendent: G. L. Woodworth, Marmora, Ont.

## BELMONT GOLD MINES.

Organized 7th October, 1892. Capital invested at 1st January, 1893, \$50,000.

### Owners:

M. Crawford, Toronto.

John Crawford, Toronto, | A. W. Carscallen, M.P., Marmora, Ont.

Head Office: M. Crawford, Managing Owner, Marmora, Ont.

The property upon which this company operates comprises Lots 20 and S.E. ¼ Lot 21 in the 1st Concession, Township of Belmont, County of Peterborough, Province of Ontario. Mines about seven miles from Marmora. Thirty men employed. Operations begun by present company on 10th October, 1892. Shafts 115 ft. and 40'; also three from 22 ft. to 30 ft.; stripping, 300'. Equipped with 65 h. p. boiler, steam drills, hoisting engine 6 x 10, three pumps, Gate's rock breaker, and three Crawford gold mills (two 12" one 8".)

## BERTIE NATURAL GAS CO.

Incorporated 21st February, 1891. Authorized Capital, \$8,000, of which to date about \$4,000 has been paid up.

### Directors :

H. W. Hibbard.

B. M. Disher, John Young,

J. L. Pound, A. H. Killman,

Head Office: A. H. Kilman, Sec.-Treas., Ridgeway, Ont.

The operations of this company are at the village of Ridgeway, on the Buffalo and Goderich line of the Grand Trunk Railway. One well 870 feet; pipe line laid for about two miles; product entirely consumed in the village for light, heat and motive power. The first gas was found in the Clinton limestone at 725 feet; the second in red Medina sandstone at 785 feet; but the best flow was obtained at 840 to 850 feet in the white Medina. A three-inch pipe has been put down to the bottom of the well through which the gas from the second and third horizons is delivered to the service pipe. The gas from the Clinton limestone is delivered separately through the casing pipe.

## BLACK BAY MINE AND QUARRY CO.

J. Marcus Hall, President.

Michael Perron, Vice-President.

A. M. Stearns, Sec. - Treas.

Western Office: A. M. Stearns, Duluth, Minn.

Organized to acquire and work a location of jaspar and dolomitic limestone, in the Township of Dorion, near the north shore of Black Bay, Province of Ontario. No work done at date.

## BLACK JACK MINING CO.

Incorporated October 1892. Authorized Capital, \$100,000, divided in 20,000 shares of \$5.00.

### Directors :

P. Semple, President.

A. B. Upton,

A. M. Hay, E. W. Barnes.

Head Office: Edgar Brown, Sec.-Treas., 304 Chamber of Commerce Building, Duluth, Minn.

Canadian Office: E. W. Barnes, Managing Director, Rat Portage, Ont.

Formed to acquire and work certain gold areas in the Lake of the Woods district, Province of Ontario. Owns a property comprising 363 acres at a point distant from the town of Rat Portage of 15 Miles. Small force employed in 1892 opening property. Equipped at date with one 60 h.p. boiler, Northey pump, Blake orebreaker, and two Crawford gold mills. At first January a shaft 40 feet deep had been sunk.

## BLACK JACK QUARTZ MINING CO., Ltd.

Incorporated 18th March, 1890. Capital Stock, \$120,000, divided into 60,000 shares of \$2 each.

### Directors:

President, E. A. Martin, Barkerville,
John Stevenson, Barkerville, B. C.,
Charles House, Barkerville, B. C.,
A. Kelly, Barkerville, B. C.,

Head Office: W. H. Phelps, Secretary, Barkerville, B.C.

Formed for the purpose of mining quartz for precious metals and minerals in British Columbia, etc. The Company owns two locations each 1,500 feet near Barkerville, Province of British Columbia. Twelve men employed in 1892. Main shaft 124 feet deep; on the 64 feet level a drift has been driven in on the ledge, and cross-cut of 15 feet developed a body of ore seven feet thick; on the 120 foot level a drift has been continued to ledge a total distance of 80 feet. In 1892, 28 tons of ore were stoped out on the 24 foot level and a milling test gave \$4.00 free gold and \$11 in sulphurets per ton. A hoisting engine and one stamp-mill at present constitute the plant.

Managing Director: E. A. Martin, Barkerville, B.C.

## BLUE LEAD HYDRAULIC CO., Ltd.

Incorporated 1891. Authorized Capital \$100,000, in shares of \$1.00.

#### Directors:

Hon. James Reid, President :

James Wilson, | Hon. T. R. McInnes.

Head Office: Hon. James Reid, President and Managing Director, Quesnellemouth, B.C. Geo. B. Clarke Secretary.

## BLUE LEAD HYDRAULIC CO.-Continued.

Formed for the purpose of hydraulic or other processes of mining: to own and construct ditches, flumes, and other systems of water ways. The company has a ten years' lease of an alluvial claim two thousand feet in width, by one and a half miles in length, situate on Hixon Creek, at a point 42 miles north of Quesnelle in the district of Cariboo, Province of British Columbia. Small force of men employed in 1891. Estimated v. Lue of plant \$3,000. Hydraulic plant consisting of 1000 ft. 16-gauge iron pipe, 22 inches, tapering to 9 inches, with a 9-inch monitor, or what is known as a "Little Giant," with crotch pipe, water gates, air valves and a general stock of mining tools. Work done (1892) about 150 feet run in towards the hill on the left bank seeking for the old channel of Hixon Creek which is known to exist, but which has never been explored; encountered a bank of cemented clay-gravel and boulders, 15 feet thick, discontinued the piping process and now sinking a shaft in order to test the ground for pay under or beyond this cement.

Superintendent: Maurice Davis, Quesnelle, B.C.

## BONANZA MINING CO.

A private Company consisting of the following : -

### Owners:

Judge Drake,

J. McB. Smith, F. Jones,

Henry Harvey, P. H. Ward.

Head Office: E. Bell, Secretary, Clinton, B.C.

This Company owns and operates 6 mining locations each 1,500x600', or about 120 acres, situated 8 miles from the town of Lillooet, in the district of Lillcoet, in the Province of British Columbia. In a letter under date of 16th December, 1891, the Secretary writes: "We have not done much work during the past summer, but what we have done satisfies us that we have a valuable piece of property. In running a short tunnel of 35' we struck pockets of very rich ore." The property is under bond to an English syndicate.

## BOSTON GOLD MINING CO.

Incorporated under the laws of the State of Maine, U.S.A., 31st August, 1889. Registered at the Department of Mines, Halifax, 25th October, 1889. Nominal Capital Stock \$300,000 in shares of \$5 each.

#### Directors :

B. F. Whittemore, Sec.-Treas., Boston
Drias Wilson, Boston, Mass.

President: G. A. Kimball, Boston Mass,
F. K. Ballou, Boston, Mass.
Frank Leeds, ""

# Head Office: B. F. Whittemore, Secretary, Room 94, 620 Atlantic Avenue, Boston, Mass.

Formed to acquire and work 87 gold areas in the district of Malaga, Queen's County, Nova Scotia. Has a modern 10-stamp mill which has been running steadily during the year. At 1st January, 1892, the Company put in, among other plant, a five-drill Rand compressor, and is doing well. Official returns of gold yield for 1891, give 2,371 ounces, 5 dwt., from 2,624 tons, 10 cwt. of rock crushed; up to 1st November, 1892, there had been reported at the Mines office, 1,685 tons of rock crushed, yielding 1,131 ounces, 7 dwt. 19 grs. of gold.

Mine Manager: F. K. Ballou, Malaga, Queen's Co., N.S.

## BRAS D'OR LIME CO., Ltd.

Incorporated 17th July, 1888. Authorized Capital, \$50,000, in shares of \$10 each, all of which has been subscribed and paid.

### Directors:

C. F. Fraser, President.

W. C. Delaney, Halifax, Hy. Sanders, Halifax. H. H. Read, M.D., Halifax,

Head Office: A. Milne Fraser, Secretary, 161 Hollis Street, Halifax, N.S.

The Company owns 6,200 acres freehold and under lease. Output of quarries at Marble Mountain, Cape Breton, N.S., 50,000 bbls. lime and 16,000 tons limestone. Output at Bedford Basin, Halifax Co., 12,000 bbls. of lime. Forty men and boys

Quarrymaster: D. Maclachlan, Marble Mountain, C.B., N.S.

## BRAS D'OR MARBLE CO., Ltd.

Incorporated 12th June, 1890. Authorized Capital, \$200,000, in shares of \$10 each. Directors:

C. F. Fraser, President.

Henry Sanders,

Dugald Maclachlan.

Head Office: A. Milne Fraser, Secretary, 161 Hollis Street, Halifax.

Formed to acquire, work and further develop marble deposits situated at Marble Mountain, Bras D'Or Leke, near West Bay, Cape Breton, Nova Scotia. The purchase consideration to the former owners was \$55,000 in cash and 8,000 shares in the present company. The quarries have been equipped with an excellent working plant, including Wardwell channeler, portable engine and boiler, gadder, derricks, etc. The deposit is extensive and of excellent quality.

Quarrymaster: D. Maclachlan, Marble Mountain, C.B., N.S.

## BRISTOL IRON CO., Ltd.

Incorporated 1888. Capital Stock, \$100,000, fully subscribed and paid up.

Directors:

Charles Magee, Ottawa, President.

Robert Blackburn, Ottawa, Ont.,

Hiram Bobinson, Hawkesbury, Ont.

Head Office: E. McMahon, Secretary-Treasurer, Russell House Block, Canal Street, Ottawa.

The property held by this Company contains 400 acres of mineral land in Bristol Township, Pontiac County, in the Province of Quebec. Mining operations were first commenced by the former owners in 1872-3, and during the latter period some 4,000 tons of iron ore were mined; shipments were also made in 1884-5 to the amount of 4,000 tons. Active mining operations were begun by the present Company in November, 1889, from which date up to 1st July, 1890, some 10,000 tons of ore were shipped, mainly to Chatasauqua, Penn.

In 1890 the mines were leased on royalty to Messrs. Ennis & Co., Philadelphia. (See Ennis & Co.)

# BRITISH COLUMBIA COAL, PETROLEUM AND MINERAL CO., Ltd.

Incorporated January, 1893. Authorized Capital \$4,000,000, divided into 40,000 shares of \$100 each.

### Directors:

Joseph D. Pemberton, Victoria,

Lt.-Col. E. G. Prior, M.P., Victoria, Wm. Fernie, Victoria.

## Head Office: Victoria, B.C.

Formed to acquire by purchase from the Crow's Nest Coal and Mineral Company, Limited., all their real and personal property, for the sum of \$4,000,000, to be paid in fully paid up shares of the Company, and for the purpose of acquiring coal lands and lands producing coal oil, and other lands, and working the said lands in a workmanlike manner for the purpose of getting and mining coal and coal oil and other minerals therefrom, and selling or leasing the same; and also for the purpose of guaranteeing the debentures or bonds to be issued by the British Columbia Southern Railway Company for obtaining money for the construction of the said railway from Michel Creek, Crow's Nest Pass, to the international boundary, and thence to connect with some railway in Montana, U.S.A.; such guarantee to be limited to \$25,000 per mile for 170 miles of railway. (See notice of Crow's Nest Coal and Mineral Co., Limited.)

## BRITISH COLUMBIA MILLING & MINING CO., Ltd.

Incorporated 12th January, 1878. Authorized Capital, \$1,250,000, divided into 250,000 shares of a value of \$5 each.

#### Directors:

T. Earle, M.P.,

## Head Office: G. A. Sargison, Secretary, 48 Langley Street, Victoria, B. C.

Formed to acquire, work, smelt and otherwise treat ores and minerals in the Province of British Columbia. The Company's property consists of 84 acres of mineral land situate in the Cariboo district. A 20-stamp mill and saw-mill are on the property. Not in operation in 1892.

# BRITISH COLUMBIA POTTERY AND TERRA COTTA CO.

Incorporated October, 1890. Authorized Capital, \$60,000, divided into 1,000 shares of a value of \$60 each.

#### Directors:

John Nicholles,

S. C. Burris, H. D. Gerrard, J. H. McLaughlin, Joseph Hunter.

## Head Office: W. H. Bainbridge, Secretary, Victoria, B.C.

Formed to manufacture all kinds of pottery, brick, drain-pipes and terra-cotta fire-brick wares. Property covers three acres, and is situated about 1½ miles from Victoria. Forty men employed; yearly turnout of an estimated value of \$100,000. Estimated value of machinery, plant and buildings at 1st January, 1893, \$58,000.

## BRITISH PHOSPHATE CO., Ltd.

Registered 1892. Authorized Capital £20,000 Stg., divided into 4,000 shares.

### Directors :

A. Horney,

Herman Voss, W. H. Hutchinson,

Otto Trübenbach, Gustav Martens,

Head Office: 15 Leadenhall Street, London, E.C., England.

## CANADIAN OFFICE:

J. Burley Smith, M.E., Manager, Glen Almond, Quebec.

This company owns and operates the Ætha and Squaw Hill phosphate mines, situate S½ of lot 18, and N½ of lot 17 in the 12th Range of Buckingham, County of Ottawa, Province of Quebec. It has also the mining rights over lot 4, containing 100 acres in the 1st Range of the Township of Derry, County of Ottawa aforesaid. 80 to 100 men employed.

The Crystal pit (Ætna), where the principal work is being done, is 130 feet deep and still being carried down. At 50, 80 and 113 feet, levels and galleries are driven on the lead. The pit is equipped with 1 Jenckes Machine Co. boiler, 80 h.p., one Ingersoll-Sergeant compressor, one winding engine, one engineer's lathe, one 25-light 16-candle power dynamo, 5 Ingersoll rock drills, and a set of sinking and draining pumps. The pit house is 50x24 feet which includes separating and cobbing floors, there are also blacksmith and carpenter shops adjoining. It is understood that a mechanical classifying and separating machine will shortly be added to the plant. The Grant pit (Squaw Hill) is 120 feet deep. The ore is raised by a horse whim and derrick; this pit is also equipped with a good cobbing house, blacksmith and carpenter shop. The company's phosphate storage bins, wharf, store and offices are on the bank of the River Lievres, and there is also a saw mill.

## BROMPTON LAKE ASBESTOS CO.

Incorporated 1890. Capital, \$60,000, divided into 600 shares of \$100 each.

#### Directors:

E. B. Greenshields, Montreal,

Archibald H. Cook, Quebec, Andrew Thomson, Quebec,

E. J. Hale, Quebec, G. H. Thomson, Quebec.

Head Office: A. H. Cook, Secretary, Quebec, Que.

Formed to acquire and work asbestos lands in the Province of Quebec. The Company owns lot 26 and half of lot 25, in the 9th range of Brompton, in all 377 acres, situate 8 miles from the line of the Grand Trunk Railway, and 13 miles northwest of the city of Sherbrooke, Que.

Mine Superintendent: J. McCaw, Sherbrooke, Que.

## BRUCE LAND AND MINING CO., Ltd.

Registered 9th August, 1878. Nominal Capital, £5,000, in shares of £1 eac'ı, of which 2,971 have been issued, and £1,856 17s. 6d. called up, being 12s. 6d. per share.

### Directors:

R. B. Lloyd, T. C. Reynolds,

C. S. Hill,
E. J. St. John,
P. M. Taylor.

Head Office: W. H. Rowse, Secretary, 6 Queen Street Place, London, E.C.

Formed for the purpose of acquiring a freehold property containing 6,400 acres, and known as the Bruce Location, in the Province of Ontario, and working mines, etc. Annual reports to 30th September, and meetings are held in December. The accounts to 30th September, 1887, showed a balance of expenditure over receipts of £2,173; those to 30th September, 1888, £2,651 18s. 8d., an increase of £478 18s 1d.; those to 30th September, 1890, an expenditure over receipts of £4,947 18s. 4d. Cash balances, £771 11s. 9d.

## CALABOGIE MINING CO., Ltd.

Incorporated, 8th May, 1882. Capital, \$2,500,000, in 100,000 shares of \$25.00 each, of which stock to the value of \$2,000,000 has been subscribed to date.

### Directors:

J. G. Campbell, President:

Wm. Hicks, Perth, Ont.,
Peter McLaren, "
Hugh Ryan, Toronto, Ont.,

Um. Hicks, Perth, Ont.,
Edward Elliott, Perth, Ont.,
J. F. Thompson, "
J. A. Allan, "

## Sercetary: J. A. Allan, Perth, Ont.

This Company owns the east half of Lot 16, in 11th of Bagot; the west half of Lot 16 in the 9th; Lot 14 in the 7th; and the south half of Lot 16 in the 8th; in all 600 acres. Mining operations were commenced in September, 1882. The first shaft was put down 100 feet, at an angle of 30°; the width is from 8 to 20 feet. It was abandoned in 1883, but in 1886 was continued 108 feet further. A second shaft was opened in the same year to a depth of 30 feet, and mining was conducted in a good deposit of iron ore. In 1887, the property was operated, under lease, by the Kingston and Pembroke Iron Company. About 4,000 tons of ore have been mined and slupped, mainly to Cleveland, Ohio. Value of plant, about \$5,000. Operations have been suspended for four years, the Company claiming that the duty on their exports to the United States precludes successful operations.

## CALEDONIA COAL AND RAILWAY CO., Ltd.

Incorporated 1865. Authorized Capital, \$600,000, divided into 6,000 shores of a value of \$100 each.

### Di ectors :

J. W. Emery, Portsmouth, N. H., President,
Gardiner G. Hubbard, Washington, | J. H. Converse, Cambridge, Mass.,
David McKeen, M.P., Glace Bay, C.B.

# Head Office: David McKeen, M.P., Managing Director, Glace Bay, Cape Breton, N.S.

This Company holds some two square miles of coal areas, and is the owner of the Caledonia Colliery at Little Glace Bay, in Cape Breton, Province of Nova Scotia. Coal Sales 1880.

To Nova Saction Coal Sales 1886	9.			
To Nova Scotia			14,560	tons.
"New Brunswick"			5,500	66
Timee Edward Island			3,650	66
			54,750	66
			15,658	66
			6,100	66
			2,000	66
"Colliery employees			3,000	66
Total disposals 1889		70	218	
Coal Sales 1890	0		3,210	
		Round.	61	1-
To New Brunswick				ack.
Newfoundland		10,634		,211
Nova Scotta		13,291	I	,406
" Prince Edward Island		7,419	2	,359
" Quebec		644	4	,749
"West Indies		63,710	26	,056
"West Indies		384		
"Other Countries		7,698	5.	822
" Colliery Employees		269		972
Total dispession of			******	
Total disposals 1890		104,049	42,	575
Coal Sales 1891				0.0
m 11 o .		Round.	SI	ick.
To Nova Scotia		8,308		632
New Brunswick		6,729		
Trince Edward Island		761		952
		68,083		635
riewio idiand				948
United States		13,208		252
Miqueion			10,	034
"Colliery Employees"		403		50
" Colliery Consumption		729		736
, communition		1,120		930
Total disposals 1891 (tons)		00.0		
		99,341	49,	169
Coal Sales 1892.				
	nes Run.	Slack.	To	tal.
New Brunswick 4,832	2,846			578
Newfoundland 0.025	420	569	10,0	
Nova Scotia 4,085	3,737	1,508		330
Frince Edward Island	94	1,422		803
Quebec 28,626 20	9,952	14,683	73,2	
West Indies				
United States		949		
St. Pierre Miguelon 100				149
Colliery Employees 821			-	09
Consumed by Engines 1.608		1,034	1,8	
Bunker steamers 1,745		1,029	2,6	
		2,014	3,7	59
Total disposals 1892 51,138 37	7,049	23,208	171.0	0.5
, ,,,,,,,,,,,,,,,,,,,,,,,,,,,,,,,,,,,,,	,-49	23,200	111,3	95

#### CALEDONIA COAL AND RAILWAY CO .- Continued.

Caledonia Colliery, one mile from Little Glace Bay Harbour; George Scott, Underground Manager: 400 persons employed.

Seam of 7 ft. worked; dip averages I ft. in 10 ft.; vertical depth of shaft, 185 ft.; length of slope, 1,600 ft.

System of working: Pillar and bord.

Ventilation: By vertical shaft 701 ft. and two large brick furnaces. Lamps: Naked lights.

Boilers: Four plane cylindrical.

Pumps: Two bucket and lift and one No. 7 Blake.

Hoisting engines: One II-inch cylinder, 24-inch stroke, 6-foot drum; one double engine for hauling coal from deep, having 12-inch cylinder, 15-inch stroke.

Air compressor: One 20 x 30 Piston Inlet, Ingersoll make, with a capacity for 12 coal cutters; 6 Sergeant coal mining machines and necessary boilers, air receivers, piping, etc.

### CALEDONIA MINING CO.

Organized 1888, under the laws of the State of Virginia. Capital, \$500,000, in shares of \$100 each, fully subscribed and paid up.

#### Directors:

Gilbert Parker, Philadelphia, Pa.

R. D. Evans, Boston, Mass., Col. G. Turner, Wilmington, Del., G. W. Lathrop, Rochester, N.Y., Walter E. Rex, Philadelphia, Pa.

Mines and Works: Malaga, Queen's County, N.S.

The Company holds 40 gold areas under lease from the Government of Nova Lodes opened for 1,900 feet. Plant includes 10-stamp mill, Ingersoll compressor, hoisting and pumping gear, etc. Official returns of gold yield reported as follows: 1890, 992 ounces, 5 dwt. from 4,399 tons rock crushed; 1891, 1,016 ounces, 4 dwt. from 1,403 tons rock crushed.

## CAMBRIAN COAL CO., Ltd.

Incorporated 5th April, 1886. Authorized Capital, \$83,100, divided into 831 shares of a value of \$100 each.

#### Directors:

R. S. B. O'Brien,

Edward Quennell,

Thos. D. Jones.

Head Office: T. D. Jones, Secretary-Treasurer, Nanaimo, B. C.

The property owned by this Company contains 831 acres of mineral land, situate in the Cedar District, Vancouver Island, at a point about two miles from the property owned and operated by the New Vancouver Coal Mining and Land Company. The Company's property being freehold, is not subject to any Government royalty. At last report was under bond of sale to the New Vancouver Coal Mining and Land Co.

## CANADA COAL AND RAILWAY CO., Ltd.

Incorporated by Act of the Nova Scotia Legislature, 1892. Authorized Capital, \$2,000,000, in shares of \$10.

#### Directors:

James Kennedy, St. John, N. B., President,

II. F. Torrey, Montclair, N.J., Hon. John Boyd, St. John, N.B., R. Cruikshank, St. John, N.B., A. Jardine, St. John, N.B., R. G. Leckie, Londonderry, N.S.

W. C. Milner, Sackville, N.B., Secretary, H. F. Torrey, Managing Director.

Head Office: James Baird, Manager, Joggins Mines, Cumberland Co., N. S.

Formed to mine, quarry, work, win and prepare for sale, by any process, and to carry, sell and deal in coal, iron and other minerals, &c. The Company controls an area of fifteen square miles, upon which is situate the Joggins Colliery, at Joggins Mines, in the County of Cumberland, Province of Nova Scotia. 220 persons employed in 1891.

Coal Sales	1891.		
To Nova Scotia  " New Brunswick  " Quebec  " United States  " Colliery employees  " Colliery consumption		Round. 4,348 28,311 19,621 1,577½ 58	Slack. 1,827 1,435  330 463 3,772½
Coal Sales	1892.		
To New Brunswick  "Nova Scotia  "Quebec  "United States  "Colliery employees  "Consumed by engines	Round. 39,188 3,830 16,150  838 481	Slack. 2,365 1,987 347 395 844 2,742	Total. 41,553 5,817 16,497 395 1,682 3,223
	60,487	8,680	69,167

Colliery eleven miles from Maccan station, on the main line of the Intercolonial Railway, connected by a standard guage railway, also one mile from Joggins wharf, on Chignecto Bay, connected by tramway. Rolling stock comprises two locomotives, four passenger coaches, 30 box and flat cars, &c.

Seam from 6 ft. to 81/2 ft. worked; coal from 4 ft. to 51/2 ft.; clay in centre of

seam from 1' to 3'; dip, 17°; slope, 1,900 ft.

System of working—Longwall; about 2,000 ft. face operated at November, 1891. Ventilation by furnace.

Lamps: Anton; all open lights.

Boilers: Six double flue, 3 ft. dia., 30 ft. long.

Winding engines: One double 18" x 42" geared 3 to 1; one 15" x 30" operating saw-mill; one 14" x 24" hauls empty cars from pier to pit; one double 3" x 10" used in sinking; one 5" x 10", and one 7" x 16.

Pumps: Two Burrell-Johnson.

Screens: Six in use,

### CANADA COMPANY.

Incorporated 1826. Capital £891,500 in shares of £100 each. The Capital was originally in £100 shares, of which £32 10s. was paid up: £31 10s. per share has been repaid, leaving £1 per share. Accounts made up annually to 31s. December and presented in March; but the dividends are declared half-yearly at meetings held at the end of June and December, and are payable on 10th July and 10th January. The dividends paid in 1883 and 1884 amounted to £4 each year; in 1885, to £3 10s.; in 1886, to £3 10s.; in 1887, to £4; in 1888, to £2 10s.; in 1889, to £2; in 1890, to £1 10s., and in 1891, to £1 17s. 6d. (£1 in January and 17s. 6d. in July). On 31st December, 1890, the value of the lands leased (being the price at which lessees had the option of purchasing) was £95,884, and the value of the lands undisposed of, according to the valuation of December 31st, 1886, was £507,922. By the Company's Amendment Act of 1881, all income in excess of £4 per share per year is to be applied to the purchase of shares for cancellation, the number of shares not to be reduced, however, helow 4,457, which is half the original number. In 1881 60 shares were purchased; in 1882, 323; in 1883, 130; in 1884, 76; in 1885 and 1886, none, and in 1887, 7, the capital thus being reduced to 8,319 shares of £1.

#### Directors :

Sir R. Gillespie, (Governor).

P. Redpath J. P. Currie, W. W. Heygate, Hon. F. S. A. Hanbury Tracey, M.P.

### Head Office:

R. M. Steele, Secretary, East India Avenue, Leadenhall Street, London, E.C.

### CANADIAN OFFICE:

Hon. G. W. Allan, Commissioner.

Alfred Wilson, Commissioner.

#### 204 King Street East, Toronto.

The company issues, and is prepared to issue, Licenses to prospect, or to work the minerals on the following of their lands in Eastern Ontario, upon terms to be known on application to the company or its mining inspectors:—

Con.	Townships and Lots	Con.	Townships and Lots	Con.	Townships and Lots
1 2 3 4 5 6 7 8 11 12 13	ALFRED. A A 2, 3, 22, N hf 28 A S hf 5, N hf 13, E hf 15 4, W hf 16 5, S hf 15 7, 11 W hf 5, 13 4, 7 5 4 ALNWICK. N hf 21	5	ASPHODEL. E hf 19 S hf 3, E hf 16 9 W hf 19 9 ATHOL. E of \{ W \text{ pt 5}\} E L \{ W \text{ pt 5}\} BASTARD. 14 S hf 3, 16 BATHURST.	9 10 12 1 2 5 6 7 1 2 3	4 W hf 3, 8 F pt 8  BECKWITH. 22 E hf 23 NE hf 14, E hf 26 16 W hf 22 BELMONT. 3, 16, 30 5, E hf 11, 19 3, 30
6	15	8	3	4	5, 11, 19, 21, 28

Con.	Townships and Lots	Con.	Townships and Lots	Con.	Townships and Lots
5	3, 16, 24, 30	9	Shf 7, Shf 9, Rhf 21,	3	5, 11, E hf 21, 28
	W hf 5, 11, 21, 28		25, 27, 23, 29, W hf		9, E hf 16, 24
7 8	3, 16, 30		31,Shf37,Shf35,41,	5	E hf 11, 28
	11, 19, 21, 28		S hf 47.	6	3, 9
9	Whf 3, Whf 16, 24, 30		CARTWRIGHT.	7 8	5, 21
10	11, 19, 21, 28	I	4 S hf 21, 23		E hf 16, W hf 24
II	16, 24	6	W hf 5	9	5, 21, W hf B
12	11, 19, 21	9	N hf 21, N hf 23	10	E hf 3, 9, 16, 24
	BRIGHTON.	13	Rem. of N pt 23	II	11, 21, 28, B
6	W hf 3	- 3	CAVAN.	0.0	). W hf 2
	N hf 28	2	S hf 4		DALHCUSIE.
7 8	E hf 24, 30			1	4, 14, 22, 27
9	N hf 5, 28	12	N hf 15	2	3, F hf 16, 23
10	24, 30		CLARENCE.		
		I	5, 6, 11, 21	3	4, 22, 27 F hf 3, 8, W hf 23
	BURGESS N.	2	3, 9, W hf 16, 24	4	
3	14, 27	3	21 B	5	2, 14, 22, 27
4	23	4	9, E hf 16, 24		8, 16, 23
5	14, 22, 27	5	W hf 5, W hf 11, W	7 8	R hf 4, 14, 22, 27
7	4, 22		hf 21		3, SW hf 8, 16, 23
	BURGESS S.	6	W hf 9, 16, 24	9	4, 22, 27
1	14	7	11, 21	10	3, 16, 23
2	3, 23	8	3, 9, 16, 24	11	4, 14, 22, 27
3	4	9	3, 9, 16, 24 N hf B, 5, E hf 11, 21	12	3, 16, 23
	BURLEIGH.	IO	3, E hf 9, 16, 24		DARLING.
1	5	II	21	I	4, 14, 19, 22
2	3		CLARKE.	2	3, 8, 16, 23
	CALEDONIA.	9	N hf 5, N hf 11, S hf 21	3	4, 14, 19, 22
1	23, S hf 24	10	9, 16	4	3, 8, 16, 23
2	15, 18, S hf 20	10		5	4, 14, 19, 22
	11, 18, 21, 23		CRAMAHE.	6	
3	14, N hf 15, N hf 20	9	N hf 34		E hf 3, 16, 23 F hf 4, 14, 22
4	S hf 11, 23	10	30	7 8	8, 16, 19, 23
5			CROSBY N.		
7	5, 15, 20	I	11, 21, 23	9	4, 14, 22 R hf 3, 8, 16, 23
8	4, 11, 21, 23 F hf 5, 20, 15	2	5, S hf 15, N hf 20, 26	II	
		3	11, E hf 21, 23	12	E hf 4, 14, 22
9	21, 23 F bf 15 20	4	N hf 15, 20	12	3, 8, 16, 19, F pt 23
10	F hf 15, 20		11, 21, E hf 23		DARLINGTON.
	CAMBRIDGE.	5	15, 20, 25	10	3, 16
1	4, 11, 18, 26	7	21, N hf 23		Douro.
2	2, 8, 15, 23, 30	78	N hf 20, 25	I	W hf 5, 28
3	4, 11, 18, 26	9	4, 21, 23	2	E hf 3, E hf 9, 24
4	2, 8, 15, 23, 30	10	5, 20	3	21
5	4, 18, 26			4	W hf 16
5	2 E hf 8, 23, 30		CROSBY S.	5	E hf II
7	4, 18, 26	2	R hf 5	3	
7		3	R hf 4, 23		DRUMMOND.
9	2, 8, 23, 30 4, 11, W hf 18, 26	4	S hf 5, SW hf 15	3	22, 27
10	2 S hf 8, 15, 23, 30	5	4, SE pt 21	4	NE hf 3
10	2 5 111 6, 15, 23, 30		5	5	4
	CAMDEN E.	8	5	10	16
5	R hf 6	9	4, 11		DUMMER.
5	N hf 2, N hf 20, 51	10	15, 20, 25	1	E hf 21, 28
7	S hf 1, S hf 14, S hf 47		CUMBERLAND.	2	E hf 3, 16, 24 hf W
8	N hf 2, 9, 11, N hf 21, N	1	W hf 5, 14, 21, 28	3	E hf 21, 28
	hf 23, N hf 27, 51	2	9, 16, 24	4	W hf 9, W hf 24, 30
	-5,7, 5.		J,,	4	9, 11 111 24, 30

## CANADA COMPANY-Continued.

Con.	Townships and Lots	Con	. Townships and Lots	Con.	Townships and Lots
5	11, 21, 28	10	15	10	5 W pt 11
6	E hf 9, 16, W hf 30, 32	II	4	II	3, 9, N hf 16
7	11, 21	12	N hf 5	12	5
	E hf 3, 9, 16, 24, 30.		FITZROY.	13	3, 16
9	E hf 5, 11, 21	1	4	14	5, 11
10	E hf 3, 9, 16, 24	4	3	15	3, 9
H	W hf 5, 11, 21		4	16	5, 11
12	S pt 3, 9, 16, 24	5	F hf 3	17	3, 9
	EDWARDSBURG.	9	F hf 14	18	21
9	Fhf 6, Ehf 31, Shf 33	10	R hf 8	19	3, 9, 16, 24
01	30, 31, 32, 33, 35, 36,	II	4, 16		HAWKESBURY E.
	37	12	8	1 2	
	ELIZABETHTOWN	(	GLOUCESTER, O. F.	3	SW hf I, 17 S hf I
I	7, 17			5	
	ELMSLEY.	2	S hf 4, S hf 14	7	2, E hf 6, 13, S hf 20
I	20	3	13	8	S of 2, 17 W hf 3
5	W hf 4	4	4, 9	100	0
8	8, 23	5	N hf 4, 18		HAWKESBURY W.
	ELZEVIR.	7	Shi a Dhia	9	S pt 17
I	W hf 5, 21	7	S hf 3, R hf 9, 17		HOPE.
2	W hf 3, W hf 9	9	S hf 7, 13, 19 2 W hf 8, 14	7	S hf 34
3	5, 11, 21	9	2 W III 8, 14	. 4	HUNGERFORD.
4	9, E hf 16	(	GLOUCESTER, R. F.	1	S hf 9, W hf 16, 23, 3
4 5 6	N hf 5, 11	2	W hf 14, R hf 22, W	2	Whf 3, N hf 10, 17, 22
6	3, 9		hf 28	-	29
8	3	5	13, 23	3	Ehf4,Shf11,21,28,35
9	5	6	14, 22, E hf 28	4	15, E hf 20, 27, 32
	EMILY.		GOULBURN.		9, 16, S hf 23, 33
5	Nhfii	I	I4	5	N hf 22, 29, 34
78	4, 11				21, 28, 36
	5, S hf 15	5	22, E pt 27 R pt 23	7 8	S hf 20, 27, 32
9	11, 21	7	27	9	S hf 20, 27, 32 W pt 16, S hf 23, N
	20	10	N hf 8, 16	,	hf 33
I	N hf 4, 11, 21	II	4, 14	IO	E hf 17, 22, 29, 34
2	5, E hf 15	12	8, 16	II	E hf 21, 28
3	N hf 4, 11, S hf 21			12	E hf 15, 20, 27
4	S hf 15, 20		GOWER N.	13	2, E hf 16, 23, 33
	ENNISMORE.	2	NW hf 33, W pt 38	14	3, 17, 22, 29
I	4	3	R ht 8, 38		HUNTINGDON.
2	S pt 5	4	F hf 4, 9, 29, 34, 39	6	N hf 15
3	N hf 4, 9		GOWER S.	7	E hf 11
	S hf 5	7	Whfii	8	10, 17
7	N hf II	8	W hf 5	9	16
8	N hf 5, 10, 15		HALDIMAND.	10	5, 15
	ESCOTT. ·				4, 11, 19
6	17	5	N hf II		3, E, hf 10, 17
	FINCH.	0	N hf 24		9, 16
I	N hf II	7	S hf 5, 11, N hf 21		S hf 15, 20
	N hf 5	9	9 N hf 28		HUNTLY.
	N hf 4, N hf 11	9		I	22, 27
	5		HAMILTON.	2	F hf 2 22
	E hf 4, N hf 23	9	S pt 34	3	F hf 3, 23 E hf 22, 27
5	W hf 5, N hf 20		HARVEY.	1	R hf 3
	4, 11, 21, 23	4	II	4	R hf 4, 14
	15 R hf 20		9	5	3, 8, 16
	S hf 4, E hf 21, 23		9		4, 14, R hf 22
7	4,, -3	'	,	/	4, 14, 13 111 22

Con.	Townships and Lots	Con.	Townships and Lots	Con	. Townships and Lots
8	3, 16, 23		Loughboro'		MARMORA.
9	4, R hf 14, 22				
10	3, F hf 23	6	S hf 24	I	E hf 5, 11, 19, 21, 28
	3, F III 23	7	E hf 11, 21, 23	2	E hf 3, 16, 24, 30
II	14 D b c a s 6	8	W hf 5	3	19, 21, 28
12	R hf 3, 16	9	4, 11, 21, 23	4	E hf 16, 24, 30
	KITLEY.	10	5, 15, 24	5	19, 21, 28
2	S hf 23	II	4, 11, 21, 23	6	3, 24, 30
3	N hf 29	12	N pt 5, 15, 24	7	5, Whf 11, 19, 21, 28
3	S hf 16	13	4, 11, 21, 23	8	S hf 3, 16, 24, 30
7	14	14	5, 15	9	5, 11, 19, E hf 21, 28
,			3, -3		
	LANARK.		MADOC.	10	3, 16, 24, 30
I	F hf 4, 22, 27	I	5, N hf 11, 28	11	5, 11, 13, 19, 21, 28
2	23				MONOGHAN.
	E hf 14, E hf 22, 27	2	3, 9, 16, 24, 30 W hf 4, 5, W hf 11,		
3		3	W ni 4, 5, W ni 11,	5	14
4	8, W hf 16, 23		W hf 21, 28	6	W hf 4
5	27	4	W hf 3, 9, W hf 16,		MONTAGUE.
6	E pt 2, E hf 3, F hf 8,		24, 30	2	W hf 8
	23	5	E hf 5, 11		
7	1, 3, 22, 27	6	9, 16, E hf 24, 30	3	NE hf 4, E hf 14
8	I, 3, 22, 27 W pt 16, 23	7	E hf 21, 28	4	E hf 8
9	22, 27	8	F hf 16 24 20	5	NE hf 4, 22
10	16		E hf 16, 24, 30		3, 8, E hf 16, W hf 23 E hf 14, 22
II	22	9	W hf 28	7 8	E hf 14, 22
		10	3, 9, 16	8	R hf 3, E hf 16
12	23	II	5, 11, 21, 28	9	14, E hf 22, E hf 29
	LANCASTER.		MANVERS.	10	3, 8, SW hf 16, S pt of
9	6				E hf 23
	LANSDOWNE.	I	4, 11, S hf 21, 23	A	
5	A	2	N hf 5, S hf 15	11	W hf 14
7	4, Whiti	3	4, 11, 21		MOUNTAIN.
7	10, 17	4	N hf 5, 15	1	E hf 23
9	11	II	21		
		13	S hf 21, 23	3	F hf 21, 23
10	15, 20	14	N hf 5, 20	5	4, F hf 23
II	S hf II		MARCH.		W hf 5
12	3		MARCH.	8	S hf 15
	LAVANT.	I	22, 23, 25, 27	9	31
I	4	3	S hf 22	10	15, S hf 20
2	E pt 23	4	27	II	N hf 4, 11, 21
3	4, W hf 14		MARIPOSA.	12	S hf 15, 20
	3, 8, 16, 23				
5	4, 14, 22	I	N hf 23		MURRAY.
5 6	3, 8, 12, 16, 23	3	N hf 21	7	S hf 5
7	4, 14, 22	4	S hf 5	9	21
78		9	N hf II	10	9, 16
	3, 8, 16, 23	II	Shfii	10	7.7
9	4, 14, 22, 25	15	21, N hf 23		NEPEAN.
IO	3, 8 12, 16	-3		2	F hf 18
II	14		MARLBORO.	3	E hf 23, R hf 13
12	8	I	2	4	E hf 9
13	4	2	E hf 1, 3, 27, 29	5	3
	LEEDS.	3	28, 30	1	OSGOODE.
		4	13, 16, 23, 28	BF	
4			14, 22, 29	I	23, F hf 29
4	E hf 17				
5	E hf 21	5			P bf a aa
5	E hf 21 E hf 22	5	S hf 16, 23, 28	3	R hf 3, 33
5	E hf 21 E hf 22 21	7	S hf 16, 23, 28 R hf 14, 22, 29		R hf 3, 33 W hf 2, 17, W hf 22,
5	E hf 21 E hf 22	7 8	S hf 16, 23, 28 R hf 14, 22, 29 8, 23, 28	3	R hf 3, 33 W hf 2, 17, W hf 22, E hf 27, 32
5 6 7	E hf 21 E hf 22 21 E hf 11	7	S hf 16, 23, 28 R hf 14, 22, 29	3 4 5	R hf 3, 33 W hf 2, 17, W hf 22, E hf 27, 32 W hf 13, E hf 23
5 6 7	E hf 21 E hf 22 21	7 8 9 10	S hf 16, 23, 28 R hf 14, 22, 29 8, 23, 28 14, 28, 30 8, 23, 27	3 4	R hf 3, 33 W hf 2, 17, W hf 22, E hf 27, 32

### CANADA COMPANY—Continued.

Con.	Townships and Lots	Con.	Townships and Lots	Con	. Townships and Lots
8	W hf 7, W hf 13, E		3, 10, 20, 22		Scugog.
	hf 19	18	14, 19	7	S hf 4
9	2, 8, 14, F hf 28	19	10, 20, 22	II	4
10	3, 13, E hf 23, F hf 33	20	14, 19	12	5
ΙI	3, 13		PORTLAND.		SEYMOUR.
	OTANABEE.	8	N hf 17	I	4, 21, 23
		9	7, N hf 19	3	N hf 4
2	E hf 30	10	6, 17, 24	4	S hf 15
6	9, W hf 30	II	7	6	S hf 5
9	W hf 28	12	6 11 17 24	IO	5, 15, N hf 20
12	9		6, 11, 17, 24	II	4, 21, N hf 23
	OXFORD.	13	7, 19, 25		5, 20
5	I	14	W hf 6, 11, W hf 17,	13	11, 21, 23
	S hf 5		S hf 24	14	N pt 5, 15, 20
78	4		RAMSAY.	15	4, 11, 21, 23
8	I	1		13	The state of the s
	PAKENHAM.	I	R hf 4, 22, 27		SHEFFIELD.
I	4, 14	2	N hf of E hf 8	I	E hf 5, 11, 21, 28
2	3, 8, 16, 19	3	4, 14, E hf 22, 27	2	E hf 9, 24, 30
2	4, 22, 25	4	E hf 15, R hf 23	3	28
3	3. 8. 16	5	14, F hf 22, 27	4	24, 30
5	3, 8, 16 E hf 4, 14, R hf 22	5	15	. 5	21, 28
5	E hf 3, W hf 8, 16, 23	10	W hf 8, E hf 23	6	16, 24
7	14, 19, 22	II	22, 27	7	21, 28
78		12	E af 15, 23	8	3, 16, 24
	16 P bf 14 22			9	R hf 5, 11, 21, 28
9	R hf 14, 22		RAWDON.	10	3, 16, 24
10	F hf 16, W hf 23	8	15	II	5, 11, 21
12	3	9	4	12	3, 16, 24
	PALMERSTON.	10	5		5, 11, 21
9	11	11	4, S hf 11, N hf 21, 23	13	S hf 3, 16, 24
IO	W pt 9	12	5	14	
	PERCY.	13	4, N hf 11, W hf 21,23	15	5, 11, 21
2	N hf 5	14	5, 15, S hf 20	16	16, 24
3	N hf 4		Diameter		SHERBROOKE N.
7	S hf II	_	RICHMOND.	1	4, R hf 14, 22, 27
9	23	8	N hf 10	2	3, 16, 23
10	Ehf of Shf 20, Nhf 20		F hf 10, S hf 16	3	4, 14
10	E III 01 5 III 20, 14 III 20	9	3, N hf 5, N hf 7, 9, N	4	3, 8
	PLANTAGENET.		hf 14,15, N hf 16, R	5	4
1	W hf 1, 37		hf 17		SHERBROOKE S.
	E hf 15, N hf 22, 29,	10	1, 8, N hf 13, 17	I	4, 21
2		II	3, 9	2	5
	34, 36		Roxboro'.	3	21
3	21, 23	9	N hf 8, R hf 13,14,15,	4	5, 15, W hf 20
4	E pt 5, 15, 20	100	16, 17, 18, 19	5	4, 11, 21
5	4, 11, 21, 23			6	10, 15
6	15. N hf 20		RUSSELL.		F hf II
7	N hf 11, 21	I	W hf 15	7 8	
	W hf 5, 15, S hf 20	2	7		15, 20
9	Shf 4, Rhf 11, Shf 23	3	W hf 8, 13, E hf 15	9	II NELGA
10	S hf 5, W hf 20	4	7	10	SW hf 10, NE hf 15
H	4, 21, N hf 23	5	S hf 1, 8, 13, 15	11	II .
12	N hf 15, 20		16, 21,	12	R hf 15, 20
13	S hf 21, S hf 23		13, 15		SIDNEY.
14	W hf 4, 14, 19	7 8	E hf 7, 16, 21	7	S hf 2, 4, 6, 8, N hf 2
15	3, 10, 20, 22	9	W hf 8, 13, 15	8	N hf 5, E hf 13, S h
16	4, 14, 19	10	7, 16, 21		21, S hf 25

Con,	Townships and Lots	Con.	Townships and Lots	Con.	Townships and Lots
9	18, S hf 33, 37	- 1	THURLOW.		WINCHESTER.
	SMITH.	8	S hf 30	2	N hf 15
6	15	9	W hf 5	3	E hf 21, N hf 23
9	28			5	N hf 4, E hf 21
13	38		Torbolton.	6	N hf 15
14	34, 44	I	S hf 4, F hf II, F hf	7	11
15	20, 21, 38		14, 22	8	15, 20
16	22, S 38a, 44	3	NE hf 14	9	4, S hf 21, N hf 23
17	38	4	3	10	5, F hf 15
STOR	RINGTON, (Pittsburgh).	5	4, 14	ΙI	II
8		6	8	12	15, 20
9	E hf 15, 16, N hf 17		TYENDINAGA.		WOLFORD.
9	18 27, W hf 31, N hf 34, S hf 36	2	N hf 29	2	3
10	E if 15, 22, E hf 29	-		3	S hf 2 S hf 17
	5, /I, 2I, 28		VERULAM.	4	3 N hf 16
	3, 9, 16, 24, 30	19	3	4 5 8	S hf 27
	5, 11, 21, 28		WILLIAMSEURG.	8	16, 23
	3, 16	8	The state of the s		YONGE.
15	5, 11, 21	0	R hf 2, R hf 3, W hf 5	5	22

## CANADA INDUSTRIAL CO., Ltd.

Incorporated 19th May, 1883. Authorized Capital, \$50,000, in 500 shares of \$100 each.

#### Directors:

A. Ouimet,

C. B. Falardeau,

F. R. White.

#### Head Office:

C. B. Falardeau, Managing Director, Montreal.

Formed to acquire and work phosphate and other mineral lands. The property owned and operated by the Company consists of lots 9A, 16A and 28, in the 10th Range of Templeton; lots 2OA and 16B, in the 9th Range of Templeton; lots 17A, 17B and 21, of 6th Range of Templeton; lots 13, 14 and 20 in 2nd Range of Templeton, containing in all about 1,200 acres, in the County of Ottawa, Province of Quebec. Estimated value of machinery, plant, buildings, etc., about \$30,000.

## CANADA IRON FURNACE CO., Ltd.

Incorporated by Dominion charter under date of 29th November, 1889. Authorized Capital, \$200,000. To be increased at an early date to \$300,000.

#### Directors :

P. H. Griffin, Buffalo, N.Y., Presiden!.

G. E. Drummond, Montreal,
T. J. Drummond, Montreal,
J. T. McCall, Montreal.
Robert Schott, Sheffield, Eng.

#### Head Office:

G. E. Drummond, Managing Director and Treasurer, Room 502 New York Life Building, Place D'Armes Square, Montreal.

### CANADA IRON FURNACE CO .- Continued.

#### Works

John J. Drummond, M.E., General Supt., Radnor Forges, Champlain Co., Que.

Formed to acquire and work mineral lands in the Province of Quebec and elsewhere in the Dominion of Canada. At present owns an area of Bog Ore rights extending over 100,000 acres in the counties of Champlain, Gentilly, Chavigny, Lanoraie near Joliette, all in the Province of Quebec. Also Magnetic Iron deposits elsewhere. In the production of ore and fuel and manufacture of iron and in making brick about 800 men and boys are employed.

Lake ore is raised principally at Lac a la Tortue where a steam dredge of a capacity of 40 tons per day is employed. An analysis of an average sample of the ore

is as follows:-

Ferric Oxide	No. 1 (bog ore.) 60'74	No. 11 (lake ore.) 70'04
Ferrous Oxide		
Manganic Oxide	1.18	1.78
Alumina	2.29	2.50
Lime	3.47	0.35
Magnesia	0.93	0'27
Phosphoric Anhydride	0.69	0.76
Sulphuric Anhydride	0.10	0.23
Silica	13'94	7.84
Loss on ignition	16.49	16.84
	100'22	100.58
Metallic Iron	42.22	49.03
Phosphorus	0.305	0.331
Sulphur	0.048	0.003

The deposits vary somewhat in analysis; some of the bog ores used by the

Company being as low as .080 sulphur and .042 phosphorus.

The Lake iron ore is found scattered over the bottom of the lake in an unctuous light-colored mud made up of decayed vegetable matter. The ore does not appear to be found deeper than 12 or 18 in. below the surface of the bottom and is most plentiful in the upper parts of the mud. It occurs in the form of porous, flat, rounded concretions, very irregular in color. The concretions vary from ¼ to 12 in. in diameter, and from ¼ to 2 in. in thickness and closely resemble the dried excrement of cattle. The country surrounding Lac-a-la-Tortue is almost flat, being a great sandy plain underlain by stratified clays, and covered in many places by extensive swamps. The underlying sands are highly impregnated with oxide of iron derived from the decomposition of the rocks of the neighborhood which are highly charged with titaniferous iron ore. The iron in these sands is leached out by the action of acids formed, and fresh ore is being constantly formed, so much so, that paying quantities of ore have been obtained from parts of the lake bottom, which had been worked over thoroughly only a few years previously.

As the lake is quite shallow and the depth increases slowly from the shore, the whole bottom can be worked over by the dredge belonging to the company. This dredge is of the endless chain pattern, with two rows of buckets. The buckets bring up the ore mixed with large quantities of mud, which they empty into a long cylindrical sieve, having rows of water jets inside. The sieve is slowly rotated and the ore tumbling through is washed clean and discharged on scows moored alongside, and then

towed to the railway at the west end of the lake.

The company has lowered the level of the water several feet, exposing a wide margin of the deposit, which is worked by hand. This is shovelled into round iron

sieves and the ore washed out and made into heaps along the shore.

The bog iron ore found all over the country on either side of the St. Lawrence about Three Rivers, was formed in the same manner as those of Lac Tortue, and are often of great extent. It is found in patches near the surface of the soil, and varies in thickness from a few inches to several feet.

Furnace and works at Radnor Forges on the Grand Piles branch of the Canadian Pacific Ry: height, 40 ft.; bosh, 9 ft.; diameter of crucible, 5 ft.; cubical contents 1350 ft.; blown by tuyers 3½ in. opening; blowing engine, Weimer make, 16 in. x 48 x 30. Hot blast stove is on the pipe principle built over an arched combustion chamber; this was specially designed by the Superintendent John J. Drummond. Pressure of blast, four pounds; temperature of blast, 900 degrees. Power obtained from four boilers, each 25 ft. 4 x 46 in.; steam pressure, 80 lbs.; fired by water gas. Double drum steam hoisting 8 in. x 12 in. used for hoisting coal and ore.

By the old engine plant, the company produced from 22 to 271/2 gross tons

per day. With the new engines they expect to double the output.

# CANADA NORTH-WEST COAL AND LUMBER SYNDICATE, Ltd.

Registered 14th August, 1889. Authorized Capital, £70,200, £45,000 being in A shares of £100, £25,000 in B shares of £100, and £200 in founders' shares of £1. The A shares rank first for dividends up to 10 per cent. and the founders' shares take half the surplus profits after providing for 10 per cent. on the A and B shares.

#### Directors:

Sir George Baden Powell, M P.,

E. Bainbridge, Viscount Grimstone, M.P., The Earl of Norbury, T. B. H. Cochrane,

### Head Office :

J. W. Knowles, Secretary, 6 Clement's Lane, London, E.C.

#### CANADIAN OFFICE:

## T. B. H. Cochrane, Managing Director, Canmore and Mitford, Alta.

This company owns 1,280 acres of coal lands at Canmore, and 2,880 at Mitford, in the Province of Alberta. 55 men and boys employed 1891. Seam worked averages 16'; dip, 45°; slope, 270 ft.; length of tunnel, 270 ft.; gangway, east, 1,500ft.; gangway, west, 700 feet.; ventilation by Guibal fan (self-contained) 6' dia., 200 revs.; one multitubular boiler; one Polson hoist, geared, reversing, capacity 300 tons per diem; one small Blake 15 h.p. pump; Ingersoll drill; two screens, 20 ft. steel bars, nut screen, ½ inch mesh, 35°, capacity, 160 tons each; coal raised in 1890, 10,000 tons; no increase in 1891, owing to surface improvements; coal largely used on locomotives of Canadian Pacific Railway. No report for 1892 obtained.

Mine Manager: C. N. Dickinson, M.E., Canmore, Alta.

## CANADA PAINT COMPANY.

Incorporated 2nd March, 1892. Authorized Capital, \$450,000 in 4,500 shares of value of \$100 each.

#### Directors:

S. F. McKinnon, President.

W. H. Howland, W. Bell,
R. Munro, S. Trees,
H. M. Pellatt, T. Walmsley.

## Head Office: 572 William Street, Montreal.

This Company operates certain mineral properties containing iron oxide at St. Malo, Champlain County, Province of Quebec. 15 men employed. Estimated value of machinery, plant and buildings, \$25,000.

## CANADIAN ANTHRACITE COAL COMPANY, Ltd.

Incorporated 28th October, 1886. Capital Stock, \$1,000,000, fully subscribed and paid up.

#### Officers:

Hon. J. G. Thorp, Cambridge, Mass., President.

O. H, Ingram, Eau Claire, Wis., W. K. Coffin, "

Archibald Stewart, Ottawa, L. Crannell, Ottawa, Secretary,

Head Office: Union Chambers, 14 Metcalfe Street, Ottawa, Ont.

Formed to mine and extract coal, especially anthracite coal, in the Dominion of Canada, and generally to carry on the business of colliery proprietors, miners and engineers, in all their branches; and also the trade or business of carriers, by water, of coal, minerals and other freight form, to and within Canada, etc., etc. The company owns about 7,000 acres of coal lands in the district of Alberta. N.W. Territories. In 1891, the colliery and lands were leased for ten years to the H. W. McNeill company, notice of which will be found on another page.

### CANADIAN COPPER CO.

Organized 5th January, 1886. Capital Stock, \$2,500,000, fully subscribed and paid up.

#### Directors:

Hon. S. Burke, Cleveland, President,

G. G. Allan, Akron, O., C. W. Bingham, Cleveland, O., H. P. McIntosh, Cleveland, O.

### Head Office: H. P. McIntosh, Sec.-Treas., Rooms 201 and 202 Perry-Payne Building, 103 to 109 Superior Street, Cleveland, Ohio, U.S.A.

This company is the owner of mineral lands in the Townships of Blezard, Creighton, McKim and Snider, in the District of Algoma, Province of Ontario in all about 10,000 acres, and is at present operatingt he extensive nickel-copper mines known as the "Stobie," "Evans," and "Copper Cliff," at Sudbury, Ontario. Mines equipped with first-class engine and machinery equipment, including two Herreshoff furnaces, each of a capacity of 250 tons of matte per diem. When in full working order about 300 persons employed. Shipments of nickel matte mainly to United States. No reports of production obtainable for publication. The profits of the company have been equal to ten per cent., which has been spent in improvements. \$1,200,000 have been spent in construction. It has also erected refining works at South Brooklyn, near Cleveland, Ohio, at a cost of \$100,000.

On May 1st, 1886, work was started in earnest at the Copper Cliff mine, and later on in the same year both the Stobie and Evans mines were opened. The chief business of the Canadian Copper Company is done at Copper Cliff, for here they have prepared a well equipped roast yard, two smelting furnaces, laboratory and offices,

and other plant requisite for carrying on mining on an extensive scale.

The composition of ore varies according to the preponderance of either the pyrrhotite or chalcopyrite in the specimen examined. The pyrrhotite may be said roughly to be composed of 40 per cent. sulphur and 60 per cent. iron with a varying proportion of iron replaced by nickel, while the chalcopyrite contains 35 per cent. sulphur, 35 per cent. copper and 30 per cent. iron. The mines were first opened for their copper contents, and it was not until considerable work had been done that

nickel was discovered to be present in the ore. A large shipment of ore had been made to New York, and a chemist there who was making a volumetric determination of the copper contents by the Potassium Cyanide process, was struck by the great variation in its results, which led him to make a more minute examination of the ore, when he found that nickel was present. The ore has now become of more value on account of its nickel than its copper contents, and Dr. E. D. Peters (a former manager under whose direction the works were built) greatly doubted if the mines would pay to work for copper alone. The precentage of nickel and copper varies greatly as might be expected, but assays of nine samples from the different mines of the Canadian Copper Company, made in November 1888, will show the usual precentage of these metals. These assays were made by Mr. Francis L. Sperry, the company's chemist, and show a range in the percentage of nickel from 1.12 per cent. to 4.21 per cent. with an average of 2.38 per cent., while the copper varied from 4.03 per cent. to 9.98 per cent., with an average of 6.44 per cent. A minute proportion of cobalt also occurs in the pyrrhotite, usually about 1.50th as the nickel present. much as the nickel present. From assays from Mr. G. C. Hoffmann, of the Geological Survey, four showed the nickel to vary from 1.95 per cent. to 3.10 per cent., with an average of 2.25 per cent. Three of these samples contained traces of cobalt, which are included in the above percentage of nickel. The nickel is usually spoken of as replacing an equal quantity of iron in the pyrrhotite, but the discovery of undoubted crystals of millerite or sulphide of nickel 150 feet below the surface at Copper Cliff Mine, as well as the more recent recognition of Polydymite, a ferriferous sulphide of nickel, at the Vermilion Mine, in the Township of Denison, seems to justify the assumption that in the more highly nickeliferous deposits of the region at least, the nickel is also present as a sulphide, disseminated through the ore mass like the iron and

Roasting Yards.—The shaft of the Copper Cliff Mine, on an incline of 45°, has reached already a depth of nearly 600 feet. It is provided with a double skip road, the skips dumping automatically at the mouth of the breaker in the top of the rock house. Here the ore is sledged to a proper size for the 15 x 9 in. Blake crusher set to about 13/4 inches which has a capacity of nearly 20 tons an hour. It is then passed through a revolving screen where it is sized into three classes for the succeeding operation of roasting. The coarse size passes a 4 in. ring, the medium or ragging, a 134 in. ring, while the fines pass through one 34 of an inch in diameter. Each of these sizes falls into a separate bin under which a car runs. Thus the ore is loaded automatically into cars holding I/2 tons, whence it is transported to the upper story of the ore shed. There it falls into a series of bins from which it is loaded by means of inclined steel chutes into the cars and taken up a rather steep grade to a high trestle which extends the whole length of the roast yard. The only wood that can be obtained is dead pine, a good deal of the surrounding district having been burnt over about 20 years ago. This can be procured very cheaply, and although it does not roast the ores as thoroughly as hard wood, it makes very fair and economical fuel, and serves on account of its short fierce heat to ignite the pile, and this once started continues burning on account of its sulphur contents. These piles are built as follows: the place selected is first covered with about six inches of fine ore distributed as evenly as possible over the clay soil. Sticks of cord wood of nearly uniform size are placed side by side across both sides and ends of the rectangular area. The whole interior of this is filled in with old stumps, roots, ties or cord wood, but in such a way as to form a level and solid bed for the ore to rest on. Over all this is placed small wood and chips to fill up all interstices, care being taken to provide small canals filled with kindlings at intervals of 8 or 10 feet leading from the outer air to the chimneys along the centre of the heap. These chimneys which assist in rapidly kindling the whole heap are usually built of four sticks or old boards, so fixed together as to leave an opening and communicating below with the draught passages. Five or six of these chimneys suffice for each pile and they should project two feet above the upper surface of the heap, so that no pieces of ore could fall into the flue opening. The coarsest class of ore is first thrown on, then the ragging or medium, on top of which is scattered a layer of rotten wood or chips, and lastly the whole heap is covered over with fines till it reaches a height of about six feet. The whole structure should then form a shapely rectangular pile with sharp corners and as steeply sloping sides as the ore will naturally lie on without rolling (about 45°). Only a portion of the fine ore is put on at first, the rest being shovelled on after the fire is fairly started. The best way to light the pile is to

#### CANADIAN COPPER CO.—Continued.

place a quantity of ignited cotton waste saturated with coal oil down each of the chimneys. About twelve hours after firing, the whole heap should be pouring forth dense yellow fumes of sulphuric acid. Great attention is at first paid to the pile to prevent undue local heating which frequently causes partial fusion of the ore, and this can at once be prevented by covering the place with more fines. This heap should then burn from 50 to 70 days when the outer covering of raw or partially roasted ore is removed, and the remainder of the heap conveyed a few yards in wheelbarrows to a sunken railroad which runs alongside of the roast yard. When filled, the cars are pushed up another steep grade along a track running over the bins back of the smelter. The sloping sides and corners of a pile are frequently covered with almost raw ore, this evil being often remedied by placing ignited sticks of cordwood around the whole structure, or by building a new pile in the passageway between two others which have been almost burnt out, the latter plan adding very materially to the capacity of the roast yard. After this operation the ore is invariably so thoroughly roasted that it is necessary to add from 10 to 15 per cent. of raw fine ore during the smelting to prevent the matte from being too rich. Each pile usually contains about 600 tons of ore, and requires 30 cords of wood to roast it. The roast yard at Copper Cliff is nearly half a mile long by 100 feet wide, while each pile occupies a space of 40 by 80 feet, room being left to get round them, and for drains. The present capacity is about 60,000 tons, which, with a little extra work, could be increased to 90,000 tons. Working full power each roast-bed can be used four times a year, counting the time in making, roasting and clearing the beds. The yearly capacity would therefore be 240,000 tons, and by increasing the space 360,000 tons. The unroasted ore contains from 35 to 40 per cent. sulphur, and assays of a large number of samples of the roast heaps have varied from 2½ to 8 per cent. of sulphur. One analysis taken at random which may be taken as a fair sample of all the rest, gave 5.40 per cent. copper, 2.43 per cent. nickel, 7.92 per cent. sulphur and 25 per cent. iron, lime, magnesia, etc., and the residue chiefly hornblende. Up to October 1st, 1890, 56,534 tons had been taken to

the roast yard

Smelting Works. - There are two smelting furnaces at Copper Cliff, and the building which contains these is 65 feet long by 40 feet wide. Thirty-five feet of this length is on a level with the ground, while the rest of the floor is 81/2 feet higher, and it is on this upper flat that the ore and fuel bins are situated. The daily capacity of each of these furnaces is 125 tons, although one of the furnaces has reduced 187 tons of ore in one day, and the furnace manager says that 135 tons could be reduced without much forcing. The furnace itself is a steel plate water jacket of the Herreshoff patent, made in Sherbrooke, P. Q., by the Jenckes Machine Company. It is nearly oval in form, the longer diameter at the tuyeres being 6 ft. 6 in. while the shorter one is 3 ft. 3 in. There are eleven 2½ in. tuyeres through which the blast enters from a Baker's rotary blower under a pressure of about 9 oz. per square inch. It is 9 ft. high from these tuyeres to the charging door, and is an unbroken water jacket from the cast iron bottom up. It is made of rolled steel with only a 2 in. water space, and not a single brick of any description. The well is a circular, cast iron water jacketed vessel, mounted on four strong wheels for convenience of moving it when repairs are necessary, and so made that the hole in one side connects with the outlet hole of the furnace, which is also thoroughly protected by water and it is through this that the matte and slag flow out of the furnace as rapidly as formed. They thus escape the influence of the blast, and present what Vivian calls "the sole objection to blast furnaces" the so-called "sows" or "salamanders" as great masses of metallic iron which choke up the furnace and tie up large quantities of copper and other metals. The charging door is situated on the upper floor, as also the bins for roast ore and coke. The coke used is from Connellsville, Pa., and is brought by way of the Great Lakes and the Sault branch of the C. P. R. The charge for the furnace consists of 1,800 or 2,000 lbs. of ore and coke mixed, one ton of coke usually sufficing for eight tons of ore. The mass as it melts gathers at the bottom of the furnace, and flows through the outlet into the well or reservoir, where the heavier and metallic portions sink to the bottom while the lighter slag remains on the surface, running in a continuous stream over the jacketed spout into pots on wheels, which are removed when filled, an empty one always being ready to take the vacant place. The matte is drawn off at intervals of 15 or 20 minutes through a separated bronze water-cooled tap-hole casting near the bottom of the well, and which is filled as usual with a clay plug that

can readily be removed with a few blows from a steel bar. The smelting of the ores is greatly facilitated by the basic character of the accompanying gangue rock, for instead of quartz and acid silicates there is chiefly hornblende and very fusable felspars. This circumstance as well as a judicious mixture of the different qualities of ore obviates the necessity of any flux, which is a very fortunate circumstance, as limestone is somewhat distant and suitable iron ore difficult to procure. The slag buggies or pots are made as strongly and lightly as possible, are case-hardened and shaped like inverted hollow cones, and before each tap are thickly washed with clay water to prevent the matte from welding to iron mould. This matte is sampled and weighed and allowed to cool before being dumped from the pots and the slag also is sampled and assayed once every 24 hours, so that an accurate record can be kept of the composition of both. An average of two analyses of this matte in February and March, 1889, will probably give the usual composition; copper, 26'91; nickel, 14'14; iron, 31'335; sulphur, 26'95; cobalt, '935. Mr. F. L. Sperry says that platinum exists in quite appreciable quantities, so that the matter contains some ounces per ton of that rare metal, while gold and silver occur in strong traces. The first blast furnace was started on the outh December 1898 and with dight intropulous her been running ever on the 24th December, 1888, and with slight interruptions has been running ever The second furnace was built in the summer of 1889, and was started on the 4th September of the same year. On October 1st, 1890, there was about 6,500 tons of matte, and the ore on the roast beds would produce about 6,000 tons more, containing 922 and 852 tons of nickel respectively, or a total of 1,774 tons of metallic nickel, and 3,3621/2 tons of metallic copper.

General Manager: john D. Evans, C.E., Sudbury, Ont.

Mine Captains :

Copper Cliff Mine Capt. J. M Jones. Evans Mine: Capt. Alfred James. Stobie Mine: Capt. DeBlewett. Smelter: James McArthur

### CANADIAN GRANITE CO.

Incorporated 23rd February, 1885. Capital, \$50,000, fully subscribed and paid up.

Directors:

A. Maclean, Managing Director, Ottawa, J. C. Rogers, Ottawa, Macleod Stewart, Ottawa,

### Head Office: Ottawa Ont.

Formed to carry on the trade or business of carriers by water of granite and other freights from, to and within Canada: to work, quarry, raise, make merchant-

able, sell and produce granite, etc.

The company's granite quarry is situated on the east cove of Kingston Harbour. The stone obtained varies somewhat in character, sometimes having a gneissic structure, but elsewhere being quite massive. The color is generally some tint of red with grey wavy marking. It is claimed to be peculiarly adapted for decorative purposes, and is much in demand for buildings and monuments. Large quantities of paving blocks are now being prepared at the quarry. In 1885 the company established works in the city of Ottawa. These are located on the basin of the Rideau Canal, which affords easy and cheap transport by water to the Kingston quarry. The mill has been fitted up with all the most improved machinery, including a granite-turning lathe capable of turning columns, etc., up to a diameter of 3 feet and length of 20 feet; two large double polishing lathes; one marble-turning lathe; two granite polishing jennies; one vertical polishing machine; double-pendulum polishing machine; large granite polishing machine with carriage, with a surface capacity of about 84 superficial feet; one basin hole cutter and boring machine; Shortsleeve's patent gang saw, capable of sawing blocks 11 feet long by 9 feet wide, fed by one of Shortsleeve's automatic sand-feed machines; rubbing bed 11 feet in diameter with marble machine; Shortsleeve's new patent marble-moulding and counter-sinking machines, etc. The company also owns and operates a marble quarry at Renfrew, Ont. Estimated value of machinery plant at quarries and works \$30,000. Average men employed, 30.

Manager: J. C. Rogers, Ottawa.

Quarrymaster: Wm. Davey, Kingston, Foreman of Works: M. Shields, Ottawa.

## CANADIAN HOMESTAKE MINING CO. OF ON-TARIO, Ltd.

Incorporated 1892. Authorized Capital \$1,250,000 in 250,000 shares of \$5.00.

#### Directors:

David L. Mather, Keewatin, *President*,
Robert A. Mather,
Wm. T. Creighton,
James M. Stevage,
Jeff. Heildrich.

Head Office: Jas. M. Savage, Secretary, Rat Portage, Ont.

Owns certain mineral properties in the Lake of the Woods district, Province of Ontario. No report as to operations.

### CANADIAN PHOSPHATE CO. Ltd.

Registered 12th December, 1887. The authorized Capital is £110,000 in shares of £1 each, of which 73,334 shares were offered for subscription in December, 1887, The letters of allotment were issued on 23rd December, 1887, the amount offered being subscribed, and the whole of the capital is now fully paid up. The purchase consideration was £80,000, payable £36,666 in fully paid shares and the balance in cash. To November 30th, 1888, there was a credit to profit and loss of £2,576, which was carried over; in 1888-9 this balance was increased to £3,023. In November, 1890, an interim dividend of 2½ per cent. was paid.

#### Directors:

W. H. Williams, Edward Packard, Jr., *Chairman*. W. G. Couper, C. C. Hoyer Millar.

#### London Offices:

O. Michael, Secretary, 155 Fenchurch Street, London, E.C.

#### CANADIAN OFFICES:

## O. M. Harris, Atlantic Chambers, 209 Commissioner Street, Montreal, Que.

Formed to acquire and further develop the property of the Union Phosphate Mining and Land Company of New York, consisting of the Star Hill, Williams and Ruby mines, 1,286 acres in extent, situated in the Township of Portland, Ottawa County, Que. The exact quantity of ore produced during the 12 months ended November, 1889, was 6,560 tons of uncobbed ore, as compared with 4,036, produced during the 11 months ending 30th November, 1888, and the shipments to the United States, Canada and Europe during the same period amounted to 5,710 tons. The shipments of ore from the mines in 1890, were: No. I grade (80/85%), 2,034 tons; No. II grade (70/75%), 2,812 tons; No. III grade (60/65%), 703 tons; ground phosphate, 503 tons; total exports, 6,052 tons. 75 persons employed in 1891. Owing to depression in phosphate market the mines were shut down in August, 1891, and work had not been resumed at date.

From the report of the two years ended 30th November, 1891, presented at the annual meeting of shareholders, 29th February, 1892, we quote:

"It is with extreme regret that your Directors have to report that their favorable

anticipations have not been realized.

The quantity of phosphate raised during the first of the two years' working, now under review, was 7,206 tons of uncobbed ore, and during the second 2,621 tons up to August 29th, 1891, when the mining operations were discontinued. The actual cost of bringing this ore to bank was about the same as in previous years, but the amount realized by the sales was very materially less per ton than former averages. The reason of this were two-fold—

(1) Owing to the admixture of deleterious elements with the phosphate in some of the pits, and the soft nature of the ore in others, the quantity of first-class quality was very much less than the ordinary proportion to the total quantity produced.

(2) Owing principally to the competition of the phosphate from the Somme deposits, the prices obtained for second and third-class qualities in Europe fell to a

point considerable below cost of production.

Judging from the weekly reports received and basing their calculations upon the results of former years, your Directors were under the impression at the time when the resolution was passed to declare an interim dividend, that the mines were being worked at a substantial profit. It was only at the close of the season, subsequent to the payment of the dividend, that it transpired that not only was the quantity of 80 per cent, quality far short of the estimates made, but that the quality of the second grade was in most instances below the minimum percentage guaranteed, which caused the buyers to make serious deductions from the price at which the ore had been sold.

Work was continued at the mines until the end of August, 1891, the weekly reports from the Crown Hill mines being particularly favorable, but the bad results obtained from the old mines necessitated the stoppage of work in the meantime.

The influence of the new discoveries and heavy shipments of high-grade phosphate from Florida has been very prejudicial to the interests of the Canadian phosphate mining industry, but prices will no doubt improve before long.

Owing to the general outlook at the Crown Hill mines, your Directors anticipate that it will not be long before satisfactory arrangements can be entered into for the recommencement of work on this yart of the property, either on royalty or by contract. In the meantime a lumber contract has been entered into, and logs are being cut and hauled to the river's bank.

The mill at Buckingham is continuing to grind the low grade, contracts for the sale of which have been already made for delivery to western points."

# BALANCE SHEET, NOVEMBER 30TH, 1890. Liabilities.

Liavilites.						
Capital-	_					-1
110,000 Shares of £1 each Less Calls unpaid	£ 110,000 97	0	0	£		
Sundry Creditors			_	5,747		10
Profit and Loss Account—						
Balance at December 1st, 1889 Less Dividend of 6d. in the £, paid Novem-	3,023	3	10			
ber, 1st, 1890	2,747	I	9			
	276	2	1			
Loss for year ending November 30th, 1890.	6,042	13	2			
Balance as per contra	£5,766	ΙI	I			
				£115,649	14	10
Assets.						
	£	S.	d.	£	s.	d.
Property in Canada				90,000	0	0
Plant, Machinery, Buildings, &c.						
Balance at December, 1st 1889	7,613	ΙI	6			
Add amount expended to date	972	10	4	0 -00		
Davidonment Assount			-	8,586 4,906		
Development Account				996		
Carried forward				£104,489	7	11

CANADANA DESCRIPTION CO. Consissad					-	-
CANADIAN PHOSPHATE CO.—Continued.  Brought forward			,	(104.480	7	11
				3104,409	'	
Stock on Hand, valued by Montreal Agents, viz:-	2,228	12	4			
Phosphate	727	5	4			
Provisions	450		4			
Explosives, &c	582		0			
Fodder	43		I			
Bags	57	4	4			
Repairs and Renewals	242		3			
repairs and renewal				4,333	14	2
The General Phosphate Corporation, Limited-						
I Founders' Share at cost	30	O	0			
50 Ordinary Shares of £10 each, £2 only						
paid up	100	0	0			
		_		130	0	0
Office Furniture (London)				27		6
Sundry Debtors				587		. 1
Cash at Bank				151	6	4
" in hand at Montreal	157		3			
" London Office	0	6	6	16.		0
P. C. III . Asset				164		9
Profit and Loss Acount				5,766	11	1
				£115,649	14	10
					deutois	NAME OF
PROFIT AND LOSS ACCOUNT, FROM DECEMBER IS	т, 1889,	TO	No	VEMBER 3	OTI	1, 18
Dr.						
Dr.				£	S.	d.
Nov. 30-To Mining Wages and Management				9,073		3
"Transport Expenses				2,937	7	9
" Mill do. do				93	18	II
" Provisions					9	4
					2	9
" Fodder Expenses, including Explos	sives, Fu	iel,	Oil,			
Repairs and Renewals to Plant, &	.c			3,293		9
" Milling Expenses				772	8	4
" Loss on Bags				39		3
"Montreal Office Expenses				115		3
" Insurance, Fire and Marine				436		-
" Travelling Expenses				185	8	6
" London Office Expenses, including	Kent, S	bala	ries,	.0.		
Auditors' Fee, Stationery, Postage,	, relegra	ums	, ac.	280		7
" Directors Fees (part paid)	Tayor			450		9
" Rates and Taxes, including Quebec	Taxes.			154	10	9
				£ 20,800	10	3
				20,000	- /	
Cr.	_		.1	, .		
n n n 1	20 150		d.	£	S.	d.
Nov. 30—By Phosphate Sales	19,459		2			
Less Stock at December 1st, 1889	7,837	6	4			
	11,622	5	10			
Add Stock at November 30th, 1890	2,228					
Add Stock at November 30th, 1090	-,220	. 3	4	13,850	10	2
By Rents received and outstandiing				230		
"Profit on Retail Stores				675		
"Transfer Fees				2		
"Balance Loss, carried down				6,042		
Daniele 13/33, current donn't 1111				-,,-		
				£20,800	19	3
				-	_	-

## BALANCE SHEET, NOVEMBER 30TH, 1891.

Liabilitie	s.					
Capital :-						
110 000 Shares of Ar each	L	S.	d	~	S	
110,000 Shares of £1 each Sundry Creditors				110,000		
Sundry Creditors				6,649	II	5
				12466.0		
				£116,649	11	5
Assets.				Committee of the Commit		
A35615.	L	e	-1	-		-1
Property in Canada	ん	5.	U,	~	S.	
Plant, Machinery, Buildings, &c.	8,586	1	10	90,000	0	0
Less amount realized	6		2			
			_	8,579	10	8
Development Account				4,906		
Mill at Buckingham				996		4
Stock on hand, valued by Montreal				"	-	4
Agents, viz :—						
Phosphate	1,123	5	ΙI			
Retail Stores	395	11	11			
Provisions	9	3	6			
Explosives, &c	192	14	2			
Fodder	29	I	5			
Repairs and Renewals	25	7	2			
The General Phosphate Corporation, Ltd.:-			-	1,775	4	I
I Founders' Share at cost	20		0			
50 Ordinary Shares of £10 each, £2 only	30	O	0			
paid up	100	0	0			
				130	0	0
Office Furniture (London)				27	II	6
Sundry Debtors				233	16	-
Cash at Bank	48	II	9	-55		
Cash in hand	2	18	9			
D C: 17			_	51	10	6
Profit ad Loss Account :-						
Balance at December 1st, 1890	5,766	ΙI	1			
Add Loss for the year ending November						
30th, 1891	4,182	0	8			
			-	9,948	11	9
				£116,649		_
			- 1	2,110,049	11	5
Dranes and Lass Assessed P. T.						
PROFIT AND LOSS ACCOUNT, FROM DEC.	IST, 18	90, 7	o l	юу. зотн,	180	)1.
Dr.						
177.				£	0	4
N // W' ' - W 1 3/				20		u.

Dr,				
	£	S.	d.	
Nov. 30-To Mining Wages and Management	3,967	6	10	
" Transport Expenses	982 94 885 528	19	7	
Mill	94	5	8	
" Provisions	885	I	3	
"Fodder"  Mining Expenses, including Explosives, Fuel,	528	1	6	
Oil, Repairs and Renewals to Plant, &c	2,175			
"Milling Expenses	577	18	7	
" Loss on Bags	171	5	9	
Carried formand	C0-			

#### CANADIAN PHOSPHATE CO .- Continued.

	Brought forward  "Montreal Office Expenses  "Insurance, Fire and Marine  "Travelling Expenses  "London Office Expenses, incl Salaries, Auditors' Fee, Stat	luding	Ren		£9,382 102 261 175	18	4
	age, Telegrams, etc				191		6
66	Directors' fees, (not paid) Rates and Taxes, including Quebec	Taxes	• •	•	350 125		0
	Times and Takes, mending Quebec	a unco.					_
				£	10,588	18	9
	Cr.			1			
					£	S.	d.
Nov. 30—E	By Phosphate Salesess Stock at December 1st, 1890	6,733	10 13	4			
A	dd Stock at November 30th, 1891.	4,504		9			
	D . 1			-	5,628		8
В	y Rents received				172		6
66	Profit on Retail Stores Transfer Fees.				605	12	5
	D-1				4,182		8
"	Balance, Loss carried down				4,102	0	O

Mine Superintendent: Tom Lyons, High Rock P.O., Que.

## CANADIAN SMELTING AND REFINING CO., Ltd.

Incorporated January, 1891. Authorized Capital Stock, \$100,000, divided into 100,000 shares of \$1 each.

#### Directors:

Joseph R. Wyman, | E. Franklin Clements.

#### Head Office:

E. Franklin Clements, Secretary, Yarmouth, N.S.

Formed to buy, sell, prospect, operate, lease, mortgage and deal in mines, mining areas, quarries, ores, mine metals and metallic substances, etc. The properties owned are situate in Yarmouth, Digby, Annapolis and Queen's Counties, in the Province of Nova Scotia. It is proposed to erect smelting and refining works in the town of Yarmouth when the properties are more fully developed.

### CARBONATE MOUNTAIN MINING CO.

Incorporated under the Joint Stock Companies' Act of British Columbia, 1891.

Authorized Capital, \$100,000, in 100,000 of \$1.00.

#### Directors:

E. E. Rand, | James McQueen, President. | Charles Whitham, | H. Abbott.

### CANADIAN OFFICE:

## Rand Bros., Jas. England, Secretary, 100 Cordova St., Vancouver, B.C.

Formed to acquire mines, mining concessions, rights and properties in the district of Carbonate Mountain, and other parts of the Province of British Columbia. The mining claims owned are seventeen in number each 600 ft. x 1500 ft., containing principally argentiferous galenas and situate between Copper Creek and the middle fork of the Spillimicheen River, in the McMurdo country, East Kootenay, B.C.

## CARIBOO CREEK MINING CO., Ltd.

Incorporated 19th June, 1889. Capital Stock, \$10,000, divided into 1,000 shares of \$10 each.

#### Directors:

David Woolsey, | A. J. Smith, | Thos. Forrest.

Head Office: Donald, B.C.

This company owns and operates several claims in the Illecillewaet sub-division of the West Kootenay mining district, Province of British Columbia. Mining operations during the year 1891, were confined to driving a tunnel to tap the vein running through the "Maple," "Quebec" and "Corona," about 400 feet from the surface. A small force employed.

Mine Superintendent: David Woolsey, Illecillewaet, B.C.

## CAYUGA NATURAL GAS CO., Ltd.

Incorporated 1892. Authorized Capital, \$20,000, in 100 shares of \$200 each; of which, at date, \$2,600 or 13 shares had been subscribed.

#### Directors :

Joseph Johnstone, *Fresident*.

Dr. David Thompson,

J. A. Hoshal,

E. C. Campbell,

Joseph Johnstone, *Fresident*.

L. S. Barber,

J. G. Murphy,

J. F. Carmody,

## Head Office: Geogre R. Powell, Secretary, Cayuga, Ont.

This company at date of last return had drilled a well for gas to a depth of 710 ft. at Cayuga, Ont. The well has been cased to a depth of 508 ft. with 5% casing and gas was found at three levels, viz: in the Clinton limestone, in the red Medina and in the white Medina sandstones. The daily yield is estimated to be 210,000 cubic feet. Small force employed. It is the intention of the company to sink other wells in this district.

## CENTRAL LAKE MINING CO.

#### Owners:

S. P. Franchot, Buckingham, Que.,
M. W. Base, Olean, N.Y.,
N. V. V. Franchot, Olean, N.Y.

Capt. McNaughton, Buckingham, Que.

### Head Office: Buckingham, Que.

Formed to acquire and work phosphate lands, particularly lots 7, 8, 9 and 10 in the 10th Range of Portland West, County of Ottawa, P.Q. Owing to a depression in the phosphate market, it was not worked to its full capacity in 1892; only a small force being employed in 1891.

Mine Superintendent: Capt. Gilchrist.

## CENTRAL RAWDON MINING CO., Ltd.

Incorporated 1890. Capital, \$120,000, in shares of \$100 each, fully subscribed and paid.

#### Directors:

J. H. Smith, President, Windsor, N.S.

Gould Northup, Rawdon, N.S., Judson Dimock, Scotch Village, N.S. J. A. Russell, Windsor, N.S. Wm. O'Brien, Windsor, N.S. C. H. Dimock, Windsor, N.S. J. C. Geldert, Windsor, N.S.

## Head Office: J. C. Geldert, Secretary, Windsor, Hants Co., N.S.

The company holds from 150 to 200 gold areas under lease from the Government of Nova Scotia. The mines, which are at Rawdon, are equipped with 15 stamp mill, hoisting and pumping gear and other machinery. 20 men employed in 1892. Official returns for 1891 (six months only), gave 387 ounces gold from 600 tons rock crushed.

General Manager: T. B. Blois, Central Rawdon, Hants Co., Nova Scotia.

# COAL HILL KAMLOOPS MINERAL AND MINING CO., Ltd.

Registered 1892. Authorized Capital, \$150,000, in 1,500 shares of \$100 each; wit power to increase to \$500,000.

#### Directors:

II. E. Edwards, Vancouver,

John A. Webster, Vancouver,

Joseph W. Vaughan, Vancouver.

## Head Office: J. W. Vaughan, Vancouver, B.C.

Formed to purchase and acquire all rights and privileges in certain coal lands and mines owned and carried on by H. Edwards, J. A. Webster and J. W. Vaughan, at or near the town of Kamloops, in the Province of British Columbia.

## COLERAINE MINING CO., Ltd.

Incorporated 20th November, 1891. Authorized Capital, \$120,000 in 1,200 shares of \$100 each.

#### Directors:

Hon. J. A. Chapleau,
Hon. A. Desjardins, A. L. DeMartigny,
Hon. A. Lacoste,

## Head Office: Hon. A. Desjardins, Managing Director, Montreal.

Formed for the purpose of buying, selling, dealing in, and working mines and minerals, etc. The company owns a large block of asbestos and other mineral lands in the Township of Coleraine, in the Province of Quebec,

## COLUMBIA-AMERICAN MINING CO.

Incorporated October, 1890. Authorized Capital, \$500,000 in shares of \$1 each, of which 100,000 shares are set aside for development.

#### Directors:

B. C. Van Houton, President,

W. H. Lynch, F. E. Archer.

Head Office: F. E. Archer, Secretary, Spokane, Wash,

This company owns the "Kismet," Hambone," "Dora D," and a two-fifth interest in the "Retriever," argentiferous galena claims, all situate at Hot Springs, in the West Kootenay district, Province of British Columbia. Small force employed in 1891.

## COLUMBIA MINING CO, Ltd.

Incorporated 7th August, 1890. Authorized Capital, \$500,000, divided into 5,000 shares of a value of \$100 each.

#### Directors:

E. J. Brickell, President,

W. A. Donaldson, M. Thomsen, G. Pahl, O. B. Nelson,

Head Office: W. A. Donaldson, Secretary, Box 1605, Spokane, Wash.

This company owns six full mining claims consisting in the aggregate of 125 acres of land, and located at Hot Springs, in the West Kootenay district, Province of British Columbia. Small force employed in 1890, to be increased as soon as railway transportation is secured. Writing under date of 24th June, 1891, the manager writes: "We are taking out about five tons of galena ore per day from the 'Crescent' mine, one of our claims, and have a body of ore about five feet in width, at a depth of 50 feet, same mining up to 120 ounces in silver and about 60% lead. We are also running a tunnel on the 'Black Chief' mine and will top the ledge about 90 feet." No report for 1892 obtainable.

## COMMERCIAL MINING CO. OF ALGOMA, Ltd.

Incorporated 1892. Authorized Capital \$100,000.

#### Directors :

A. H. Hillyard, New York,

Charles Strickley, Binghampton,
J. W. Cheeseworth, Toronto,
F. E. Sherman, Jameston,

C. A. Muerrle, Toronto.
E. S. Hemmenway, Boston.
Major W. H. Cooper, Toronto.

F. A. Brown, Boston.

Head Office: H. A. Hillyard, Sec.-Treas. 4 Vcitoria Street Toronto.

American Office: 166 North Street, Boston, Mass.

This company owns the north half of lot 2, in the third concession of the Township of Nairn, in the Algoma district, Province of Ontario, containing 139½ acres, and is within ¾ of a mile from Nairn station, on the Sault Ste Marie branch of the Canadian Pacific Railway. Worked for nickel and copper. Small force employed in 1892, and about 300 tons of ore reported raised.

### CONSUMERS' OIL REFINING COMPANY.

Incorporated 1881. Capital Stock, \$30,000, divided into 300 shares of a value of \$100 each.

#### Directors :

John Wolfe, President.

John Wolfe, London, Ont., Wm. English, Petrolia, Ont., C. McCallum, London, Ont., F. Wolfe, Petrolia, Ont.

Head Office: F. Wolfe, Manager and Secretary, Petrolia, Ont.

The company carries on the business of oil producers and refiners at Petrolia, Ont. 18 men employed. The individual stockholders being mainly producers, the company owns and operates a number of wells. The average yearly turnout is about 75,000 barrels of refined and other oils. The first cost of machinery, plant and buildings was \$47,500.

### COTTONWOOD GOLD MINING CO., Ltd.

Registered in London, 8th January, 1889.

Authorized Capital, \$10,000 stg., in 1,000 shares of £10 each, divided into 625 A shares and 375 B shares, of which 575 A shares have been issued and the full amount paid up.

#### Directors:

W. J. Cuthill, F. T. Cuthill, John Carruthers, Henry Gale, Douglas A. Stanley.

Head Office: D. Amey, Secretary, 4 Old Jewry, London, E.C.

Formed for the purpose of purchasing from Douglas A. Stanley his interest in certain mining claims in the West Kootenay Mining District, B.C. The mines owned and operated are known as the "Eagle," "Ella," "Golden King," and "Golden Wreath," and are located on the right bank of Cottonwood Smith Creek, which empties into the west arm of Kootenay Lake, a short distance below the town of Nelson. These claims contain an immense deposit of schistose slate, over 300 feet wide, which assays \$6.70 in gold to the ton. The surface is oxidized to a depth of several feet, and is free milling in character. The principal amount of gold in the rock is associated with sulphurets, which will require concentrating to a value of \$30 per ton to render profitable. The machinery erected on the ground to date consists of two Huntingdon mills with a capacity of 12½ tons, operated by 20 horse power engine. No report or balance sheet is to be issued until the completion of negotiations (now pending) for the disposal of the property to a large company. During 1892 mining operations have, therefore, been confined to such work as was necessary to conform with the laws of the Province.

Mine Manager: Montague S. Davys, Nelson, West Kootenay Mining District, B.C.

### COWAN GOLD MINING CO.

Incorporated 1886. Authorized Capital, \$50,000, in 500 shares of \$100 each.

#### Directors:

Hon. L. F. Baker, Yarmouth, N.S.,
Jas. D. Dennis, Yarmouth, N.S.,
Thos. B. Crosby, Yarmouth, N.S.

### Head Office: Thos. B. Crosby, Yarmouth, N.S.

Formed to acquire and work certain gold areas in the Province of Nova Scotia, of which some twenty-four are held and have been worked at Kemptville in the County of Yarmouth. Mines equipped with fair plant, including 15-stamp mill, pumps, hoists, boilers, etc. The property has been bonded to an American syndicate, who have operated the mines since the spring of 1892. Official returns of the gold produced are:—

### CREIGHTON GOLD MINING CO.

Incorporated 1892. Authorized Capital \$1,000,000, in shares of \$5 each.

#### Directors :

Alex. Burritt, Ottawa, President.

E. Seybold, Ottawa,
A. W. Fraser, Ottawa.
W. A. Clarke, Ottawa,
J. M. Clarke, Toronto.

Wm. McGillivray, Ottawa,
John Burns, Ottawa,
W. D. McPherson, Toronto.

### Head Office: A. W. Fraser, Secy.-Treas., 106 Sparks Street, Ottawa.

Formed to acquire and work mineral lands in the Province of Ontario. At present operates a gold mining claim in the 4th and 5th Concessions of Creighton, district of Algoma. Mine four miles from Larchwood, on the main line of the Canadian Pacific Railway. 20 men employed. At 1st February, 1893, was being equipped with working plant including Crawford mill, Ingersoll compressor, two 50 h.p. boilers, etc.

Superintendent: J. R. Gordon, C.E., Sudbury, Ont.

## CRESCENT GOLD MINING CO. OF MARMORA, Ltd.

Incorporated 1891. Authorized Capital, \$100,000, in shares of a value of \$1 each, of which at 1st January, 1893, \$57,000 had been paid up.

#### Directors:

P. A. Peterson, Montreal, President,

Wm. G. Reid, Montreal,
John Kennedy, Montreal,
Robert Benny, Montreal,
C. R. Hosmer, Montreal.

CRESCENT GOLD MINING CO.—Continued.

Head Office: George McDougall, Manager, Malone, Ont.

Montreal Office: Thos. Watson, Secy.-Treas., Room 12, 30 St. John Street, Montreal.

Formed to acquire and work certain mineral lands covering 147 acres on lots 16 and 17, 11th concession, Township of Marmora, Province of Ontario. Mines at Malone station on the Central Ontario Railway. 40 men employed. Opened by shafts, of which at date of returns, "A" was down 92', "B" 45' and "C" 81'. Mill (Fraser & Chalmers) 67'x 26', driven by 35 h.p. engine, and boiler of 60 h.p.; ten stamps, weight 850 lbs, 80 drops per m.; capacity of from 18 to 20 tons per 24 hours; No. 40 Russia iron screens; two Tulloch automatic ore feeders; frue Vanners, etc.; about 4% of concentrates recovered. The mill is distant from main shaft about 600 feet and is connected by tram line entering mill on top. The fine ore drops through Grizzley, having an opening of 2" between bars and the larger rock is put through a 7"x 10" Blake crusher, the whole dropping into a 40 ton bin, whence it is discharged by Tulloch feeders to batteries. About 70 to 80% of gold is saved in the mortars and 20 to 30% on the plates.

## CRESCENT NICKEL MINING CO. OF ALGOMA.

Incorporated 1892. Authorized Capital, \$200,000 in 20,000 shares of \$10.

#### Directors:

J. W. Cheeseworth, Toronto,
Wm. A. Dewar,
Herbert A. Hillyard,
Herbert A. Hillyard,
Herbert A. Hillyard,

Herbert A. Hillyard,

Head Office: Toronto, Ont.

Formed to acquire, sell and dispose of, and generally deal in mining claims in the Province of Ontario.

## CROSS LAKE SILVER MINING CO., Ltd.

Incorporated 1892. Authorized Capital, \$50,000 in 5,000 shares of \$10, of which \$12,150 are reported as fully paid.

#### Directors:

James Cockburn, President, Toronto.

Walter A. Cockburn, D. J. Cockburn, Thos. Urquhart, Fred. B. James.

Head Office: Thos. Urquhart, Secretary, Toronto.

Formed to acquire and work mines in the Province of Ontario. Owns islands A and B in Cross Lake, situate 36 miles north of Sturgeon Falls, or from Cache Bay Station on the Canadian Pacific Railway. The ore is an argentiferous galena carrying by assay 75 per cent. lead and 30 oz. silver to the ton. Owing to inaccessibility was not worked in 1892.

### CROWFOOT COAL CO.

Incorporated 8th April, 1890. Nominal Capital Stock, \$125,000, in 1,250 shares of \$100 each.

#### Directors:

W. A. Allan, Ottawa,

Heber Archibald, Winnipeg, Arthur F. Eden, Winnipeg.

Head Office: J. R. Fullerton, Secretary, 180 Owen Street, Winnipeg.

Formed to acquire by purchase, lease, surrender, gift, exchange or otherwise, a tract or tracts of coal lands, or lands assumed or reported to cover or contain deposits of coal or like deposits, in Manitoba, British Columbia or the North-West Territories, of Canada and to own, hold, work, develop, sell, lease, mortgage or otherwise deal therewith, etc., etc.

### CROWN POINT MINING CO.

Incorporated 1890, under the laws of the State of Minnesota. Authorized Capital, \$600,000.

#### Directors:

H. R. Tinkham, Duluth, President.

A. D. Cummings, Duluth, C. E. Shannon, Duluth, Hon. O. P. Stearns, Duluth, Hon. J. D. Ensign, Duluth, James Billings, Duluth, Geo. F. Piper, Duluth,

E. A. Tinkham, Duluth, Minn.

Head Office: E. A. Tinkham, Secretary, Duluth, Minn.

This company controls 160 acres of mineral land in the District of Silver Mountain, situate at a point on the line of the P. A., D. & W. Railway, 40 miles distant from the town of Port Arthur. The property was formerly owned by Messrs. A. D. Cummings and W. N. Montgomery, two of the promoters of the present company, and by whom it was formerly worked. The workings to date include: Adit-levels, 788 ft., all on the vein; winzes, 129 ft.; crosscuts, 100 ft. The production to date amounts to 1,500 tons of silver milling ore of an assay value of 187 ozs. to the ton, and 28 tons of high grade smelting ore of an average value of 700 ozs. per ton. Estimated value of plant \$5,000; not worked pending negotiations for transfer to other hands

Mine Superintendent: W. N. Montgomery, Port Arthur, Ont.

## CROW'S NEST COAL AND MINERAL CO., Ltd.

Incorporated 25th March, 1889. Authorized Capital, \$2,000,000 divided into 20,000 shares of a par value of \$100 each.

#### Directors:

President: Lt.-Col. James Baker,

Joseph D. Pemberton, C.E. Wm. Fernie,

Peter C. Fernie, Edward Bray,

A. W. Vowell.

## CROW'S NEST COAL AND MINERAL CO .- Continued.

## Head Office: F. B. Pemberton, 45 Fort St., Victoria, B.C.

This company owns 11,169 acres of coal lands situate near Martin Creek, and also near Morrissey Creek, in the East Kootenay district, Province of British Columbia. On the easternmost property, near Martin Creek, containing 3,969 acres, there are fifteen seams of coal, four of which are a very valuable cannel or gas coal. The remaining seams are bituminous and admirably adapted for coking. In the westernmost property of 7,200 acres, a distance of twelve miles from the former property, there are twelve superposed seams of coal cropping out of the side of the mountain, varying from 2 to 30 feet in thickness. Up to 1st October, 1890, \$30,000 have been expended on prospecting and preliminary development, but mining on a more extensive scale will not be begun until better shipping facilities have been provided. Average men employed in 1892, 20. An analysis of a sample of fast coking gave:—

Hygroscopic water				. 1.89
Volatile combustible n	atter			30.41
Volatile combustible in Fixed carbon	atter			63.33
Ash				4.37
Asn				
				100,00
Coke, per ce	t			. 67.70
C. Assistant	dent : Wm.	Fernie, Vict	oria, B.C.	

# CUMBERLAND RAILWAY AND COAL CO.,

Incorporated 25th May, 1883. Authorized Capital, \$2,000,000. Bonds, \$1,250,000 of which \$1,000,000 have been issued.

#### Directors:

Robert Cowans, President:

Hon. G. A. Drummond, Vice-President,

David Morrice, H. R. Drummond, E. McDougall.

# Head Office: H. R. Drummond, Secretary, Imperial Building, Place d'Armes, Montreal.

Formed to acquire, work and develop coal lands, of which some 70 square miles are held under lease from the Government of Nova Scotia. The coal sales of the company during the past four years have been:—

1889.		Tons.
To Nova Scotia		99,847 1/2
46 Now Brunewick		93,527
" Onehec		9,986
" United States		2,200
" Colliery employees		3,445
. Total sales	_	272,211
1890.	n 1	Slack.
To New Brunswick	Round. 89,715 57,341 157,975	17,332 32,184 15,302
" United States Colliery employees, etc	6,368	7,734
Total tons	311,399	72,552

	189	01.			
To Quebec		Round, 144,198½ 101,545 58 67,644¾ 9,091	Slack. 19,757 <sup>1</sup> / <sub>4</sub> 22,107 8,757 42,138 <sup>1</sup> / <sub>2</sub> 43,171	Total. 163,955 123,652 8,815 109,783 52,262	3/4 1/4
Total		422,537 1/4	135,93034	458,468	3
	1892	. *			
Sold in Nova Scotia	R'nd. 47,116 33,085 16,884	47,683	47,909 15,780 17,524	Culm. 22,957 5,353 224 7,557	Total. 123,730 101,901 124,073 7.557
	97,085	142,872	81,213	36,091	357,261
Colliery Consumption, viz: -					
Locomotives & Hoisting Engines, Employees		2,746 6,971		20,701	23,477 6,971
Total output*November	97,085 and Decem	152,589 nber are estin	81,213 mated.	56,792	387,679
1	Employees	1892.			
No. 1 Slope	194 ''	40 "	coal raised	114,525 127,068 146,086	

No. 1 Slope A. D. Ferguson, manager; 177 men and 42 boys employed in 1892; coal raised 114,525 tons.

130

387,679

Seam of 8 ft. worked, dip averages 30°; slope, 2,600 ft.

Total ..... 662

System of working-Pillar and bord.

Ventilation—By blow-down fan, 20' dia.; width of blade, 8'; length of blade 6' 8"; length of shaft 11' 3"; dia. of shaft 8'.

Lamps-Marsaut.

Boilers-4 double flue 40 h.p. each ; 4 tubular 25 h.p. loco. pattern.

Hoisting engines—I double-geared winding engine, cyls. 18" x 36", drum 9 ft. dia.; I elevator engine, cyl. 9" x 18"; I electric light engine, cyl. 8" x 12"; I fan engine, cyl. 15" x 30"; I pr. Link reversing geared haulage engines, cyls. 16" x 20" with four 5 ft. drums to operate underground, haulage system.

Pumps—Two Blake, 11" x 28" x 36"; one Cameron, 9" x 22" x 30"; one Cameron,

4" x 10" x 15"

Screens—Straight steel bars 13' long, 1" sq., 34" apart.

No. 2 Slope—M. Blue, manager; 194 men and 40 boys employed in 1892; coal raised, 127,068 tons.

Seam of 10 ft. 6 in. worked; dip 30°; length of slope 3,000 ft. System of working—Pillar and bord.

Ventilation—By blow-down fan, dia. 16 ft.; length of blade 6 ft. 6 in.; width of blade 4 ft. 10. in.; dia. of shaft, 8 in.; length of shaft 10 ft. 8 in. Lamps—Marsaut.

Boilers—Eight double flue, 40 h.p. each; two Lancashire flue, 70 h.p. each; one return tubular, 45 h.p.

Hoisting engines—One double-geared winding engine, cyls. 22in. x 36in.; drum dia. 9 ft. 10 in.

Pumps—Two Allison, 14¼ in. x 30in. x 72in.; one boiler feed (Jeansville), duplex 8in. x 4in. x 8in.

Screens-Straight steel bars I in. sq., 15 ft. 10 in. long, 34 in. apart.

#### CUMBERLAND RAILWAY AND COAL CO.-Continued.

I pr. Link reversing, geared haulage engines, cyl 16" x 20", with four 5 ft. drums, to operate underground, haulage system.

I direct acting fan engine, cyl. 12" x 30".

I engine cyl. 12" x 36" for hoisting timber to bank, raising empty boxes up incline by means of endless chain, driving slack conveyors, elevators and rotary screen. Conveyor-50 ft. long, for conveying slack from stationary screens to rotary

Rotary screen—20ft. x 5ft. complete with set of 36 ft. elevators.

Set elevators -46 ft. centres for hoisting culm for boilers at Nos. 2 and 3 slopes. No. 3 Slope-W. D. Matthews, manager; 291 men and 48 boys employed in 1892; coal raised 146,086.

Seam of 10 ft. worked; dip 28°; slope, 2,600 ft. System of working-Bord and pillar and longwall.

Lamps-Marsaut.

Ventilation-By blow-down fan, 14 ft. dia.; length of blade, 3 ft. 6 in.; width 6 ft.; dia. shaft, 7½ in.; direct-acting engine, cyl. 12in. x 30in.

Boilers-Eight double flue, 40 h.p. each.

Hoisting engines -One double-geared winding engine, cyl. 15in. x 30in., dia. of drum, 9 ft. 10 in.

I pr. Link reversing, geared haulage engines, cyls. 16in. x 20in., with four 5 ft. drums to operate underground haulage.

I direct-acting fan engine, cyl 12in. x 24in.

I engine, cyl. 8¾ in. x 10in., for hoisting loaded boxes up trestle incline. Pumps—I "Jeanesville" compound duplex, cyl. 38 in. and 25 in., 10 in. plnngers, 36 in. stroke; 1 "Cameron" 4in. x 6in. x 10in.; 1 "Jeansville" boiler feed, duplex 8in. x 4in. x 8in.

No. 2 and 3 Slopes are connected by trestle, and output of both slopes shipped

from No. 2 screenhouse.

No. 4 Slope-Not worked in 1892; winding engine (single) 15in. x 48in., drum dia. 10 ft.

Boilers-Two marine return tublar boilers of 40 h.p. each. Seam of-ft.; dip 40°; length of slope at date 1,300 ft.

Machine shop fitted with necessary tools for repairs to colliery plant, including eight locomotives which are employed in hauling coal from the collieries, etc.

### J. R. Cowans, General Manager, Springhill, N.S.

E. Laflamme, Assistant to General Manager, Springhill, N.S.

A. McInnis, Manager, Springhill, N.S.

C. Hargraves, Assistant Manager, Springhill, N.S.

R. H. Cooper, Cashier, Springhill, N.S.

### DEADWOOD MINING CO.

Incorporated 20th January, 1891. Authorized Capital, \$25,000, divided into 250 shares of a value of \$100 each, of which at date of last report \$18,000 had been subscribed.

#### Directors:

A. D. Whittier, President,

W. C. Haywood, J. E. Crane,

J. A. Whittier, H. S. Sharpe.

## Head Office: W. C. Haywood, Secretary, Victoria, B.C.

Formed to purchase, work and develop gold mines and other mining properties, The property owned contains 96 acres of gravel bar on the Fraser River, near Lilloet, in the Province of British Columbia. Ten men employed,

## DE NEDERLANDSCHE PHOSPHAAT-MAATSCHAPPIJ.

Registered in Amsterdam, 1890. Authorized Capital, 500,000 Flor. (\$200,000) in shares of 1,000 Flor.

#### Directors:

D. A. Fock, Eugen Bunge, S. Piek. Dr. W. A. Van Dorp,

Head Office: F. Kogel, Secretary, Amsterdam, (Netherlands).

#### CANADIAN OFFICE:

Mr. K. Boissavain, Manager, 209 Commissioner St., Montreal.

Formed to acquire and work phosphate lands in Canada and elsewhere. In March, 1890, the company commenced mining on Lot 6 in the XI Range, 200 acres; Lot 6 B in the X Range, 100 acres; Lot 5 in the X Range, 200 acres; and Lot 5 A in the IX Range, 100 acres, altogether six hundred acres in the Township of East Templeton, County of Ottawa, Province of Quebec. Mines, six miles from Perkins' Village, and 14 miles by road from East Templeton station on the Canadian Pacific Railway. Forty men employed. At 31st December, 1891, the quantity of mineral raised amounted to 650 tons of first quality and about 200 tons seconds. Estimated value of machinery equipment, buildings, etc., at date, \$8,500.

### DITTON GOLD MINING CO.

Incorporated by Dominion Charter 1892. Authorized Capital, \$500,000, in 50,000 shares of \$10.00.

#### Directors:

J. S. Monahan, Toronto,
C. J. McCuaig, Toronto,
F. M. Gray, Toronto,
John A. McAndrew, Toronto.

Head Office: Cor. Victoria and Lombard Sts., Toronto.

Formed to acquire by lease, purchase, option, location or otherwise, a tract or tracts of mineral lands in any or all of the Provinces or Territories of the Dominion of Canada. Was not completely organized at date of going to press.

### DOMINION COAL COKE AND TRANSPORTATION CO.

Incorporated by Dominion Charter 1883. Authorized Capital, \$500,000: subscribed, \$250,000; paid, \$190,000.

#### Directors :

A. G. Yates, Rochester, N.Y.
A. Jardine, Winnipeg,
D. Adams, Winnipeg,
Louis Walsh, Port Arthur.

Head Office: D. E. Adams, Secretary, Winnipeg.

Company owns 2,000 acres of coal lands in the Province of Assiniboa. Mines at the town of Estevan, in the Souris district; connected with the Souris line of the Canadian Pacific Railway, and the main line of the Sault branch from St. Paul, connecting with the Canadian Pacific Railway at Pasqua; mining for lignite began at November, 1892; output for three months, 10,000 tons, sold altogether in Manitoba; seam averages 8 feet; opened by three side drifts 500 feet in at date; method of working, pillar and room; 85 persons employed.

## DOMINION COAL CO., Ltd.

Incorporated by Nova Scotia Charter 1893. Authorized Capital, \$15,000,000.

#### Directors :

Sir Donald Smith, K.C.M.G., Montreal.

Henry F. Diniock, New York,
Hugh McLennan, Montreal,
W. C. Van Horne, Montreal,
Alfred Winsor and Robert Winsor of Boston.

#### Officers:

Henry M. Whitney, Boston, President.
 John S. McLennan, Montreal, Treasurer.
 F. S. Pearson, Boston, Chief Engineer.
 David McKeen, M.P., Glace Bay, C.B., Resident Manager.

Canadian Office: David McKeen, M.P., Resident Manager, Glace Bay, Cape Breton, N.S.

Canadian Agents: Messrs. Kingman, Brown & Co., Custom House Square, Montreal, Que.

This company has been formed to carry on the business of mining, transporting and selling bituminous coal from the County of Cape Breton, Nova Scotia. It operates under a lease which gives it a tenure of its mining property of ninety-nine years, the royalty for the whole period being fixed at a maximum of 121/2 cents per ton, with a minimum gross amount for each year to be paid on at least as many tons as were, in the year 1891, sold by all the mines included in the new company. At 1st March, 1893, it had arranged to unite and consolidate the properties owned and operated by the Caledonia Coal and Railway Company, the International Coal Company, the Gowrie Coal Company, the Glace Bay Mining Company, the Gardiner Coal Company and the Old Bridgeport, Reserve and other Cape Breton collieries. In his report to the company Mr. Irving A. Stearns, manager of the Coal Companies of the Pennsylvannia R.R. Co., under date of 20th September, 1892, says: "The developments made show that the different seams are remarkably uniform in thickness and quality, and unusually free from faults and disturbances of any kind; and are also very free from gas and water, both of which are very important factors in the cost of mining. As all of the coal is shipped in vessels, and navigation is closed for several months during the year, these mines are compelled to suspend operations during that time or to stock whatever coal is mined. This, of course, adds largely to the cost, and materially

increases the amount of slack coal when it is put in stock. If the mines were worked steadily, the average cost of mining of all the collieries referred to, exclusive of royalty and new improvements, should not exceed eighty cents per ton, and by the use of coal-cutting machinery could be still further reduced. The different mines and colliery plants are, as a whole, in good condition.'

Dr. E. Gilpin, Jr., Inspector and Deputy Commissioner of Mines of Nova Scotia, estimates the amount of available coal on the various properties at 750,000,000

tons

Under the new organization, which proposes to immediately construct a railroad of about twenty-seven miles to Louisburg, equipping it in the most substantial manner for the carriage of the heaviest freight (its cost, including equipment, being estimated by Mr. Thomas C. Clarke, of New York, to be about \$750,000), the mines will be worked throughout the whole year, as this port is open and easily accessible all winter. The new company will apply the most modern appliances for mining, handling and shipping its product, and do the work at an economy in time and labor which should reduce the cost materially below that reached by any of the present organizations. It will be able to introduce large savings by furnishing adequate terminal facilities at principal ports and by supplying cheaper water transportation, the greater part of which is at present handled by small vessels under charter and unfitted to do the work economically. So, too, the concentration of the administration of the company will prevent the internal competition between these different companies, and will enable Cape Breton coal to meet that of other districts in the market on its merits.

It is estimated that it could put coal f.o.b. vessel at Louisburg for about \$1 a ton,

probably cheaper than coal is shipped at any port in the world.

The accountant's statement shows that the companies whose books he examined have been making during the past five years an average profit of about 40 cents per ton on their output, not including various sources of revenue, such as profits of the company stores, revenue for railroads outside of coal traffic, and profits of the steam-ship company. This profit per ton should be considerably increased by this consolidation, but even this as a basis shows an annual profit, for the combined present output (about 825,000 tons) of all the mines except the one above mentioned, operated individually, of about \$330,000.

For description of properties, plant, equipments, etc., see notices of the Caledonia Coal and Railway Co., International Coal Co., Glace Bay Mining Co., Gowrie Coal Co., Gardiner Coal Co. and Sydney and Louisburg Coal and Railway Co., published

elsewhere in this volume.

## DOMINION LIME CO.

Incorporated 1889. Authorized Capital, \$400,000, in shares of a value of \$100 each, the whole of which has been subscribed and fully paid.

#### Directors:

Hon. J. G. Robertson, Sherbrooke, Que., | W. B. Ives, M.P., Sherbrooke, Que., F. P. Buck, Sherbrooke, Que., T. J. Tuck, Sherbrooke, Que.,

Hon. Frank Jones, Portsmouth, N.H., *President*, rtson, Sherbrooke, Que., | R. H. Pope, M.P., Cookshire, Que., Sherbrooke, Que., | Chas. A. Sinclair, Boston, Mass. J. R. Woodward, Secretary, Geo. Van Dyke, Lancaster, N.H.

Head Office: Sherbrooke, Que., F. P. Buck, Managing Director and Treasurer. J. R. Woodward, Secretary.

This company owns some 2,000 acres of land in the Township of Dudswell, in the Eastern Townships of the Province of Quebec, and carries on the business of producers of lime, lumber, etc. The company's quarries are situate in the Township of Dudswell at Lime Ridge on the line of the Maine Central Railway and yield an annual production of 42,000 tons of lime. The limestone is obtained from large ledges of a

#### DOMINION LIME CO.-Continued.

dark or greyish rock, in places crystalline, which, in the upper quarry, presents a nearly vertical face of 90 feet. This is situate in close proximity to the kilns, of which there are ten in all, six in the upper or older works, and four in the lower and newer works, about half a mile distant. Each of these kilns is stated to have a daily capacity of 300 barrels of lime. The lime manufactured is remarkable for its purity, the foreign matter in the rock averaging not more than one or two per cent. An analysis by Donald gave:

Silica and Insoluble	1.20
Lime	
Carbonic Acid	
Iron Oxide	Traces.
Magnesia	Traces.

The company also turns out yearly some 2,000,000 feet of lumber and 40,000 barrels from its cooperage. Estimated value of machinery, plant and buildings, \$300,000. One hundred and twenty-five men and boys employed.

Superintendents: J. H. Barker and O. C. Bickford, Dudswell, Que.

### DOMINION MARBLE CO.

Incorporated 5th January, 1886. Authorized Capital, \$100,000, divided into 2,000 shares of a value of \$50 each, of which, to 1st November, 1890, 1,000 shares of a value of \$50,000 have been subscribed and fully paid up.

### Directors:

President: Thomas J. Tuck,
Joseph Webster, G. B. Loomis,
Wm. White.

Head Office: William White, Secretary, Sherbrooke, Que.

This company owns about 200 acres of land containing certain deposits of an excellent quality of marble, in the Township of Dudswell, County of Wolfe, Province of Quebec. Estimated value of plant, machinery, buildings, etc., \$10,000. The quarries of the company were not in active operation during the years 1891-92, but work will be resumed immediately on the completion of the extension of the Dudswell Lime Company's railway to the quarries. At 1st October, 1890, this railway had been built to a point about two miles from the company's property.

## DOMINION MINERAL CO.

Incorporated 16th April, 1889. Authorized Capital, \$100,000. By a supplementary Act assented to 24th April, 1890, the capital stock may be increased by the board of directors from time to time, to the sum in all of \$500,000, in shares of \$100 each, provided that the authorization and consent of all the shareholders of the company are previously obtained, either by their unanimous vote at a special general meeting duly called and held for that purpose, or by an instrument in writing to that effect executed by all the shareholders.

### Directors:

John M. McIntyre, Montreal, President.

James Worthington, Toronto, D. L. Lockerby, Montreal, Wm. C. McIntyre, Montreal, John Ferguson, North Bay.

Head Office: Henry Cutt, Secretary, 157 St. James St., Montreal.

This company owns and operates certain mineral lands in the Townships of Blezard, Drury and Denison, in the mining district of Algoma, in the Province of Ontario. Mining operations for copper and nickel were begun in the fall of 1889. 150 men employed in 1892. Boilers, one 90 h.p. and one 60 h.p.; Ingersoll compressor and drills; Worthington & Knowles pumps; two Copeland & Bacon, hoisting engines; Marsden rock-breaker; also equipped with complete lighting plant furnished by Edison Electric Co. Herreshoff smelters (2), of a capacity of 100 to 125 tons per 24 hours. Mines, 25 miles from the town of Sudbury on the line of the Canadian Pacific Railway, connected by branch line.

Resident Manager: J. Cameron, Sudbury, Ont. George Atwood, M.E., Consulting Engineer.

## DOMINION PHOSPHATE AND MINING CO., Ltd.

Incorporated 25th May, 1883. Capital Stock, \$125,000, in shares of \$100 each, fully subscribed and paid up.

### Directors:

President, Henry Earle, New York,
T. C. Keefer, Ottawa, | Chas. Kyte, New York.
W. H. Nicholls, New York.

Offices: 103 St. Francois-Xavier St., Montreal; 45-49 Cedar St., New York.

Formed to acquire and work phosphate and other mineral lands in the County of Ottawa, Province of Quebec. The properties owned and operated are known as the North Star and Washington mines in Township of Portland East, Ottawa County, Que. The former is held in fee-simple; the latter the company own the mining rights only. Considerable development work has been done at the North Star, from which, during the year 1889, about 8,350 tons of phosphates were exported, mainly to Europe. The mines are well equipped with buildings and a good working plant. Average men employed about 60.

Mine Superintendent: Capt. T. W. Williams, North Star Mines, via Buckingham, Que.

## DONALD GOLD MINING CO., Ltd.

Incorporated 13th May, 1889. Authorized Capital, \$10,000, divided into 10,000 shares of \$1 each.

#### Directors:

James Cullen,

John Houston, Alex. McDonald, James Wright, William Elliott.

Head Office: Donald, B.C.

Formed to purchase, lease, or otherwise acquire mining ground in the Kootenay district, British Columbia; also, to conduct a general trading business in connection with that of mining. No report.

### DON VALLEY PRESSED BRICK WORKS.

Capital invested \$100,000.

### Owning Partners:

George G. Taylor,

John F. Taylor,

Wm. T. Taylor.

Head Office: W. F. Tasker, Manager, 60 Adelaide Street, Toronto.

Controls 1,150 acres on lots 13, 14 and 15 in the 2nd, 3rd and 4th Concessions, Township of York, Province of Ontario. Quarries and works are situated directly on the lines of the Grand Trunk and Canadian Pacific railways. Experiments made with the clays of the locality resulted in showing that pressed brick of superior quality could be produced from the shale of the Hudson River formation which outcrops at the base of the bank at several points along the River Don, and early in 1891 the company started to erect works and fit them with plant of the best and most modern description. This consists of two power presses having a capacity of moulding 30,000 brick daily, one with a capacity of 10,000 and a fourth of 4,000, or a total of 44,000 per day, together with grinding and screening machinery in which the clay is prepared for the presses. These machines are driven by an engine of 175 h.p.

presses. These machines are driven by an engine of 175 h.p.
Several buildings have been erected on the premises for burning the bricks, eight kilns, which have an aggregate capacity of 1,100,000. The period of burning depends on the size of the kiln, and ranges from four or five days to three weeks. 175 men employed in 1892. Estimated value of machinery plant at buildings \$100,000.

Value of manufactured product in 1891, \$24,000; in 1892, \$50,000.

## DOUGLAS MINING CO.

Incorporated 1st May, 1888. Authorized Capital, \$100,000, divided into 100,000 shares of a value of \$1 each.

#### Directors:

O. T. Waring Jos. Bushnell, J. E. Turrell, O. W. Joslyn, George H. Vilas, Patrick S. Trainor, Edwin Hawley, M. A. Robinson, Jas. W. Musson,

Silas H. Paine, Geo. B. Wilson, R. T. Davies, John Douglas.

Head Office: Rock Creek, Osoyoos Division, Yale District, B.C.

Formed to acquire and work ores and minerals in the Province of British Columbia. Seven men employed.

## DRURY NICKEL CO.

Incorporated 6th January, 1892. Authorized Capital, \$500,000, divided into 10,000 shares of a value of \$50, of which \$250,000 is to be first preference stock.

#### Directors:

R. P. Travers, Chicago, Ill., President.

H. R. Durkee, J. A. Kruse, A. C. Pond, Thos. L. Nelson.

A. F. Mason.

Head Office: Thos. Travers, Whitefish P.O., Ont.

Formed to acquire and work nickel and other minerals in the Township of Drury and elsewhere in the Province of Ontario. Owns lot 3 in the 5th concession of Drury, district of Algoma, and operates thereon the Inez mine, about 4½ miles north from Worthington station, on the Sault Ste Marie branch of the Canadian Pacific Railway, or about 30 miles from the town of Sudbury. 90 men employed in 1892; 4,000 tons ore raised. Smelter (Herreshoff) is of the rectangular type, consisting of four 4 in. water jackets, made from ½ in. steel plates, butted and mounted on a brick base. Smelts satisfactorily over 100 tons in 24 hours, and used as it is in processes of bessemerizing gives excellent results. Equipped with fair compressor, hoisting and other working plant.

### DUFFERIN GOLD MINING CO.

Reorganized and Incorporated 1890. Authorized Capital Stock, \$500,000 divided into shares of a value of \$25 each, the whole of which has been fully subscribed and paid up.

#### Directors :

Gardner Clish, Truro, N.S.
A. Kent Archibald, Truro, N.S.,
Silas Tupper, Truro, N.S.,
Timothy Archibald, Truro, N.S.

Head Office: A. Kent Archibald, Managing Director, Truro, N.S.

Formed to mine and smelt ores in the Province of Nova Scotia. The Dufferin mines of the company are situated in the Darrs Hill district, four and a-half miles from the village of Salmon River, in the County of Halifax. The distance by water to Halifax is about 70 miles, by road 90 miles, and by a good waggon road to Shubenacadie the nearest station on the Intercolonial Railway, 68 miles. The fee simple rights cover about 1,000 acres. The property on which Mining Rights are held is in two blocks. The one on which the mines are situated, comprises 342 gold areas, each 150x250 feet, making an aggregate of 8,550 feet in length on the gold belt and 1,500 feet across it. The other block containing 14 areas is further south. The history of the mine is as follows:—"In the early spring of 1880, Mr. Geo. W. Stuart, of Truro, who has been identified with the gold industry of Nova Scotia from its beginning, had put men to prospect in the dense forests which are found surrounding the lakes from which Salmon River is fed. Much good drift and other satisfactory indications were found, but work was temporarily suspended owing to wet weather. Shortly afterwards, Mr. Stuart told Mr. Alex. Kent Archibald, now the largest shareholder in the Dufferin Company, of the good indications he had obtained, and the two arranged to have further prospecting done later in the season. Some little time after this interview, Mr. Archibald one day heard that an Indian, 'Dandy Peter' by name, had some specimens of gold quartz, and upon interviewing the Indian, ascertained that the specimens had been obtained upon the tract which he and Mr. Stuart had arranged to prospect. As the specimens the Indian had were very fine, showing coarse gold, and many persons saw them, Mr. Archibald became alive to the fact that soon there would be a brisk competition, and that immediate action was necessary. Having just 'blowed his bottom dollar' into another mining venture, Archibald was 'strapped,' as miners usually are; furthermore, his friend Stuart was away, and as good as inaccessible so far as time was of value. So he borrowed twenty dollars, and with it hired 'Dandy Peter' to go with him and show the spot where the specimens came from. Other people were watching Peter, hoping to get the desired information without paying for it, so it was necessary to be cautious in starting out. Under cover of midnight and total darkness Archibald and Peter started off, taking with them a lantern, which they took good care not to light until well in the woods. Peter's memory and woodcraft served them well, and

#### DUFFERIN GOLD MINING CO.-Continued.

long before day dawned he announced his whereabouts by saying, 'Sit down now, smoke pipe; daylight me show plenty quartz, plenty gold;' and he kept his word.

"After paying the Indian his \$20 and making his boundaries for the location of a large area of ground, Archibald returned to Salmon River settlement, got a horse and waggon and started for Halifax, some ninety miles away, to secure rights from the Mines Office. Just after starting he learned that the mail coach, which had preceded him, had on board a man bound on the same errand. Now the mail coach stopped for the night at Tangier, but Archibald, after eating his supper and having a quiet smoke, slipped out of the inn, hitched up his horse and driving all night, arrived in Halifax early in the morning and many hours ahead of Her Majesty's mail. But here he met the same difficulty as in dealing with 'Dandy Peter.' Stuart, who had funds, and whom Archibald felt in honor bound to associate with himself, was absent in a distant part of the province. There was no time however, to be lost, so Archibald went to Charles F. Mott and stated the facts. Mott refused to recognize Stuart in any way, but hastened to the Mines Office with Archibald, and a large block of areas was taken out. Shortly thereafter the lode itself was found and work begun, which has continued uninterruptedly ever since. As soon as the lode was found, suits were begun by other parties, claiming the ground on one pretext or another, and for nine years this valuable mining property could not show a clear title. At one time suits were so numerous and claimants so vigorous that Archibald and the other owners erected a tight leard fence, sixteen feet high, enclosing their works and openings, and had sentinels posted all around the stockade and at various points along the road to Salmon River village, a distance of five miles. At the death of Capt. Edward Archibald, an owner, the property was sold at public auction to settle the estate, Capt. Archibald having died intestate. The sale took place March 14th, 1889, and was bid in by the formor owners with the exception of Mr. C. F. Mott, who was left out in the cold. The price obtained was \$141,000, but was no index to the value of the property.

After paying over \$150,000 in costs for litigation, which lasted continuously for more than nine years, and which finally ended before the Privy Council, and paying for all lands, machinery, construction works and equipments, all expenses including labor and management the owners had received up to 1887 in net profits over \$300,000.

The official returns of the gold yield are as follows:

YEAR.	Tons Rock Crushed.	GOLD YI	ELD.
1881	7740 6415 5210	Oz. 1785 4315 3635 3397 4924 6509 3258 3354 1961 2070 1407 337	Dwt. 16 16 15 10 10 10 10

The machinery equipment comprises a 20 stamp mill driven by a Little Giant turbine of 96 h.p.; stamps drop 95 per min.; weight, 850 lbs.; automatic Hammond feeder; capacity 60 tons per 24 hours. There is a wire transmission of a distance of 4,067 ft., driven by Vulcan 52 in. wheel of 146 h.p., operating plunger pumps, four suction pumps, Blake rock breaker, etc. Opened by 13 shafts, the deepest of which is 300 ft. Underground works aggregate between 1,700 and 1,800 ft. Between 40 and 50 men employed in 1892.

### DU LIEVRE MILLING AND MANUFACTURING CO.

Head Office: Seabury, Basin du Lievre, Que.

The mills and property situate at Seabury, Basin du Lievre, in the Province of Quebec, formerly owned and operated by this company, for the purpose of grinding raw phosphates, etc., have been acquired by Mr. F. S. Shirley, New Bedford, Mass., U.S.A., who is now sole owner. The mills have a capacity of from forty to fifty tons per day, are equipped with a fair plant, and possess a first-class water power. At December, 1892, the property was under option of purchase to an English syndicate.

### DULUTH AND ST. PAUL MINING CO.

Incorporated 1892. Authorized Capital, \$200,000 in shares of \$100 each.

#### Directors:

	John	Graham,	Minneapolis,		
J.	McNaught, New York		N. E.	Thrall,	St. Paul,
C.	E. Long, St. Paul,		F. Wi	lsey, St.	Paul,
G.	C. Howe, Duluth,		J. H.	Upman,	Duluth.

Head Office: Duluth, Minn.

Formed to work the "Fourth" and other claims near Coffee Creek, British Columbia. No report.

### DUNNVILLE NATURAL GAS CO.

Incorporated 1891. Authorized Capital, \$20,000, in 600 new shares of a value of \$25 each.

#### Directors :

F. J. Ramsay,	J. Taylor,	I. Nichol,
G. A. McCallum,	J. H. Smith,	L. A. Congdon,
G. S. Middaugh,	R. F. Lattimore,	J. A. McIndoe,
H. Penny,	J. Brown,	W. D. Swaze.

## Head Office: Louis A. Congdon, Secretary, Dunnville, Haldimand Co., Ont.

Formed to bore and drill for natural gas, and supplying the same in the town of Dunnville, Haldimand Co., Province of Ontario. The secretary writes that at date, four wells have been sunk in the village of Dunnville, yielding approximately about 400,000 ft. of gas per day. The first show of gas was found in the Clinton formation at 612 ft., and this bed yields about one-fifth of the total flow. The second show was obtained in the white Medina sandstone, between 740 and 752 ft, but the strongest flow came from 747 ft. The boring was continued in the red shale so that it might serve as a drain or pocket to receive any fragment of sand or other rock which might fall into it. When the well was finished the gas showed a pressure of 375 lbs., and the yield was estimated at 150,000 to 200,000 cubic ft. per day, measured with an open flow. A second well was commenced immediately after on the left bank of the Grand River distant about a mile from the first and bored to a depth of 780 ft. A third and fourth well were afterwards put down. The maximum pressure is 335 lbs. but during supply it falls to 200 lbs. The daily consumption is about 100,000 cubic feet making fuel in 100 cooking stoves, about the same number of heating appliances and perhaps 50 lamps or jets. 24 miles of pipe line is owned by the company. Small force employed.

### EAGLE'S NEST GOLD MINING CO. OF ONTARIO.

Incorporated 1892. Authorized Capital, \$200,000, in 2,000 shares of \$100, of which at date \$50,000 are reported as subscribed.

#### Directors:

Alexander McArthur, President,

Reuben Millichamp, John Flett, Lt.-Col. G. A. Shaw, W. H. Hunter, Henry Lowndes.

Head Office: Henry Lowndes, Secretary, 27 Front Street West, Toronto.

Formed to acquire and work mines and mineral lands in Ontario. Has a lease-hold right over mining locations W.D. 25, W.D. 40, containing 258 acres, in timberbelt 41, on Kookagaming Lake, district of Nipissing. Mine distant 13 miles from Wahnapitae station, on the line of the C.P.R. The mine was discovered in the spring of 1892 and preliminary development was in progress during the year, giving results sufficient to warrant the erection of suitable milling plant in the spring of 1893.

Superintendent: Peter McKellar.

### EASTERN DEVELOPMENT CO., Ltd.

Incorporated by Act of the Legislature of Nova Scotia, passed in 1882, and amended in 1884. Authorized Capital, \$5,000,000, in shares of \$10 par value each. Up to January 1st, 1893, 138,000 shares had been issued, on which \$6.60 had been called in. At the annual meeting of the company, held in Boston, 4th May, 1891, the directors authorized an issue of \$1,000,000 7% twenty years' gold bonds, American Loan and Trust Co. of Boston, trustees; \$350,000 of these bonds have been exchanged for a previous issue which have been cancelled; the proceeds of the remaining \$650,000, when disposed of, will be applied to erection of concentration and smelting plant and continued underground development. The bonded indebtedness January 1st, 1893, was \$354,000—the company has no floating indebtedness and a substantial proportion of the amount of bonds needed to be sold to ensure the erection of works, have been subscribed for. Pending the completion of the subscription, the work at the mine has been curtailed, but the company expects to make considerable progress during 1893.

#### Directors:

Capt. Isaac P. Gragg, President.

Col. Albert A. Pope, Marcus Beebe, Hon. W. E. Barret, M. F. Dickinson, jr.

Head Office: Thos. Mair, Secy.-Treas., 53 State Street, Boston.

The company holds certain copper areas under lease from the Provincial Government, and is the owner of the Coxheath Copper Mines, on the Island of Cape Breton, and situate at a point about ten miles from the towns of Sydney and North Sydney, and five miles from the north-west arm of Sydney Harbor. The mines being located so near to the extensive coal fields of Cape Breton, with limestone and iron ores for fluxes in abundance, are extremely favorably situated for copper smelting operations on an extensive scale. Well equipped with necessary engine and mining plant. Dr. E. D. Peters, jr., in 1891, reported as follows:—

"The ore may be considered to consist of 50 per cent. raw ore, in lump form, and containing enough metal to yield in matte form 7 per cent. of their gross weight

in copper; and 50 per cent. concentrating ore assaying 3½ per cent, copper, which, after concentration, will yield us concentrates rich enough to produce 10 per cent. of their gross weights in copper. From the actual results of concentration experiments on a large scale in Germany, it seems to me that these figures are entirely safe, as much better results can be obtained from a regularly running concentration mill. I approach the subject of 'Smelting' with some reluctance, as the extremely cheap coal and labor, and low ocean freights, owing to deep water right at the dock of the smelter, renders this operation so much cheaper than usual, that my estimates at first sight might seem preposterous; but I am calculating from the result of years of practical work, and merely substituting the figures of Cape Breton cost for the ordinary costs. The cost of crushing, handling, and smelting the first-class ore should not exceed \$2 per ton. The cost of calcining and smelting the concentrates not over \$3 per ton.

\$350.00

or an average cost of \$2.331/3 per ton of material handled."

The report on the mine made by George Grant Francis, M.E., of London, England, in 1891, stated there was at that time 42,732 tons of ore in sight; since then the 325 ft. level of Vein B has been opened up, largely increasing the amount in sight.

the 325 ft. level of Vein B has been opened up, largely increasing the amount in sight.

"In addition to the copper properties, the company owns the coal rights of over fifteen square miles of territory, located near the Straits of Canso, at Little River, in which three veins of coal are known to exist, and a shaft is down two hundred feet in a five-foot vein of good coal, with boring machinery in position for further exploration. The new Government railroad is within two thousand feet of this shaft. The company also owns seven hundred acres of land in fee, through which the railroad runs."

The county council of Cape Breton has relieved the company from all taxes for 25 years from Jan. 1st, 1890.

General Manager: Isaac P. Gragg, Boston, Mass.

Mining Captain: Col. Brownell Granger, Coxheath, C.B., Consulting Engineer and Metallurgist: Dr. E. D. Peters, Jr., M.E.

# EAST TEMPLETON DISTRICT PHOSPHATE MINING SYNDICATE, Ltd.

Registered 29th November, 1889. Authorized Capital, £6,000 stg., in shares of £1 each. Number of shares taken, £5,347. Amount of calls received £5,340. Number of shareholders at last returns, 77.

#### Directors :

Andrew Hunter, | Boyd, G. C. Lomer.

#### CANADIAN OFFICE:

Messrs. Lomer & Co., Custom House Chambers, Custom House Square, Montreal, Que.

Formed to acquire and work certain phosphate properties, including the north half of Lot 7, and Lots 8, 9, 10 and 11 in the Eleventh Range of Templeton, in the

County of Ottawa, Province of Quebec, in all about 900 acres in extent.

Mining operations were first begun by Messrs. McLaurin and Blackburn in the year 1878, when it was worked with a small force and paid well, yielding an average yearly output of 2,000 tons, fully half of which was of high test, averaging fully 80 per cent. In 1887, McLaurin sold out his interest to Mr. Robert Blackburn, Ottawa, who continued to work it at a profit up to November, 1889, when it passed into the hands of the present company, which operates under royalty with view to ultimate purchase. 50 men employed 1892.

### EAST RIVER COAL CO.

#### Owners:

John Muir & Sons, New Glasgow, N.S.

This company is working under a sub-lease from B. G. Gray, Halifax, on an area of some two square miles, at a point on the East River about three miles from New Glasgow, in the County of Pictou, Nova Scotia. The total quantity of coal raised during the year ended 31st December, 1889, amounted to 1,545 tons; 1890, 1,360 tons; 1891, raised 3,000 tons; sold 2,125 tons. Small force employed.

### EAST WELLINGTON COAL CO.

Authorized Capital, \$1,500,000.

#### Directors:

I. Lawrence Pool, President, San Francisco, J. Eastland, Vice-President, San Francisco. Col. Mendall, *Director*, San Francisco, R. D. Chandler, *Treasurer*, San Francisco, Wm. Whitney, *Secretary*, San Francisco.

Head Office: 507-509 East Street, San Francisco, Cal.

#### CANADIAN OFFICE:

W. S. Chandler, General Manager, East Wellington, B.C.

The company owns a property containing 650 acres, and operates the East Wellington Colliery, at East Wellington, in the Province of British Columbia.

East Welling on Colliery, 4½ miles from shipping wharf, connected by standard narrow guage railway; two locomotives; 31 (4½-ton) coal cars. Underground manager; Robert Dunn. 180 persons employed 1892.

Two seams worked: lower 4½ ft.; upper 22 in.; dip irregular; opened by shafts

No. I and II, 270 ft. vertical depth.

System of working—Longwall. Ventilation—By Guibal fan, 14' dia., erected near the top of No. I pit, which is the up-cast for both No. I and No. II pits. The current is split at the bottom of No. II shaft 5,000 feet per minute going to the west side, and 15,000 to the east side, but both connect and go in one volume to the No. I pit. There is very little gas, there not being much chance for it to collect, the old works being well filled in, and every precaution taken to prevent accident.

Lamps-Protected Clanny & Williams.

Boilers—Three 54" x 33', and one 48" x 20'. Winding Engines—Two in number, one geared 3 to 1, one direct acting, 14" cyl., 36" stroke, 7' drum. Pumping-Eight in number, one (Cameron), two (Dean), one (Blake), two

(Thompson & Evans), two (Dow).

Screens—1", 36" x 36" bars.

There are also one steam pile-driver and one steam saw-mill, capacity 12,000 feet per day. Plant valued at \$1,000.

## ELARTON SALT WORKS CO., Ltd.

Incorporated 2nd July, 1885. Authorized Capital, \$10,000, divided into 100 shares of a value of \$100 each.

President: C. V. Morris.

Head Office: T. G. Morris, Sec.-Treas., Warwick West, Ont.

This company owns and operates a property 7 9-10th acres in extent, and known as the North-East corner of the east half of Lot 6, in the 3rd Concession, Township of Warwick, Lambton County, Ontario. Depth of wells, 1,200 feet. Annual output about 1000 tons. A small force of men employed.

### EL DIVIR GOLD MINE.

(A private company.)

#### Owners:

J. H. Webster, Cleveland, Ohio,

E. A. Angell, Cleveland, O.

#### CANADIAN OFFICE:

E. W. Gaylord, Manager, Rat Portage, Ont.

The property on which this mine is situated contains eighty acres and is situated near Rossland, a telegraph station on the line of the Canadian Pacific Railway and about nine miles east of the town of Rat Portage, in the Lake of the Woods district, Ontario. Shafts 85 ft. and 20 ft. at 1st October, 1892. Small force employed. Equipped with Jenckes Hoisting Engine, 45 h.p. boiler, Linn crusher and one Crawford gold mill.

## ELECTRIC MINING CO.

Incorporated 1891. Authorized Capital, \$60,000, of which at last report \$30,000 had been paid.

#### Directors:

Hector McRae.

J. W. McRae, A. Stewart.

Head Office: Hector McRae, Managing Director, 16 Metcalfe St., Ottawa.

Formed to carry on phosphate and other mining work in Ontario and Quebec. The property owned and operated at date consists of Lots 9, 10 and 11 in the 5th Range of Templeton, 600 acres in extent; S ½ of Lot 12 in the 11th Range of Templeton, containing 100 acres; Lot 24 in the 4th Range of Portland West, containing 100 acres, all in the County of Ottawa, Province of Quebec. It has also acquired the River Blanche water power with five acres of land on Lot 14, 4th Range of Templeton, distant from mines about 1½ miles. In August 1892 the company acquired Lot 6, in 11th Range, Township of Hull, mining mica, the monthly value of the output being reported to average \$500 per month to end of year. Owing to depressed phosphate market the working force on the company's phosphate properties was reduced in the beginning of the year and entirely suspended in April, at which date 385 tons of high grade had been raised (3 months). Since the company began work 1,735 tons of phosphate have been won and 850 tons shipped.

### EMERALD PHOSPHATE CO.

Incorporated under the laws of the State of New York. Authorized Capital, \$30,900, in shares of a value of \$50 each, all of which have been fully subscribed.

#### Directors:

A. P. Strong, Schenectady, N.Y. S. W. Jackson, Schenectady, S. P. Franchot, Buckingham, Que.

Head Office: S. W. Jackson, Secretary, Schenectady, N.Y.

### CANADIAN OFFICE:

S. P. Franchot, Managing Director, Buckingham, Que.

Formed to acquire and work the mines and mineral property formerly owned and operated by the Ottawa Phosphate Company, situate in the Township of Buckingham;

County of Ottawa, P.Q.

The "Emerald Mine" is situated on Lot 19 of the 12th Range of Buckingham, has been worked by the company since 1884. It lies on a hill 360 feet high, and three or four hundred yards from the Lievres River, and is distant eight miles from the Village of Buckingham. The workings consist of open cuttings at different levels, supported by the pillars that have been left standing and connected by galleries. Steam is not employed for any purpose, and all the work is done by hand. The total production of the mine since it was started may be set down at 35,000 tons. During the last three years the average production has been reduced to about 3,000 tons, and a force of about 30 men employed.

Mine Superintendent: Capt. Henwood, Glen Almond P.O., Que.

## EMPIRE CONSOLIDATED GOLD MINING CO.

Incorporated 25th July, 1890. Authorized Capital, \$500,000, in 50,000 shares of a value of \$10 each.

### Directors:

A. E. Davidson,

S. Oppenheimer, Martin Cooney, P. J. Nason, Michael Maloy,

Head Office: Martin Cooney, Secretary, Spokane Falls, Wash.

Formed to acquire and work certain mineral claims known as the "Dictator," "Thanatopsis," "Siwash Chief," "Cooney," and "Penobscap," near Hot Springs, in the Kootenay mining district, British Columbia. The secretary reports: "Nothing new in relation to either of the claims except the "Dictator." The tunnel near the north end strikes a large body of ore—so far of very low grade. Near south end we have recently found what promises to be a large body of argentiferous galena, also wire silver. Small force employed in 1892."

Superintendent: P. J. Nason, Hot Springs, B.C.

## ENGLISH PORTLAND CEMENT CO.

Incorporated 15th January, 1890. Capital, £25,000, issued and paid.

#### Directors :

Richard Morris, J.P.

Sir Henry Bennett, I.P., W. H. Irwin, John Wightman,

W. H. Irwin, A. Lindsay Lister, Paul Ewens,

R. T. Hopper.

Head Office: 15 Poultry Chambers, London, Eng.

### CANADIAN OFFICE:

30 St. Francois-Xavier St., Montreal.

Owns a property containing 200 acres at Marlbank in the County of Hastings, Ontario and has erected a works for the manufacture of Portland Cement. Fully equipped with plant for manufacturing by both wet and dry process.

### ENNIS AND CO.

Private Company.

Head Office: 420 Walnut St., Philadelphia, Pa.

This company operates, under lease, the mines and works of the Bristol Iron Co., at Billerica, in the County of Pontiac, Province of Quebec (see Bristol Iron Co.) Ore shipped in 1891, 1,400 tons; about 8,736 tons shipped 1892. Writing under date of 1st November 1892 the company advise: "We have not been willing to accept a figure which would have secured a larger sale for the ore, preferring to ship in smaller quantities for the special work of which ore is capable at a high price. Contracts are pending for the total output of 1893, and it is expected the mine will be running to its full capacity of 3000 tons per month before the New Year." Analysis of lump ore shows "Metallic Iron, 63'258; Metallic Manganese, 0'080; Silica, 7'630; Phosphorous, 0'003; Sulphur, 0'379; Titanium none; Magnesia, 3'230; Lime, 2'280. Analysis of the finest grade, magnetically separated yields: Silica, 1'210%; Alumina, 0'533; Lime, 0'160; Magnesia, 1'050; Peroxide of Iron, 65'946; Peroxide of Iron, 30'139; Sulphide of Iron, 0'695; Sulphide of Copper, 0'014; Phosphoric Acid, 0'006; Carbonic Acid, 0'135; Water of Composition, 0'175; Sulphur, 0'374; Phosphorous, 0'003; Iron, 69'928; Copper, 0'011.

Superintendent: Capt. T. M. Williams, Bristol Mines, P.O., Pontiac, Co., Que.

## ESSEX MOULDING SAND CO.

Incorporated January, 1891. Authorized Capital, \$25,000, in 250 shares of a value of \$100 each.

Directors :

G. H. Walker, P. J. Conroy, P. Mulken, A. R. Ferries,

G. E. Walker,

Head Office: London, Ont.

Formed with power to dig for, sell, and otherwise dispose of moulding sands; to quarry for stone and like minerals, and to manufacture, sell and dispose of the same.

### EUSTIS MINING CO.

#### Directors :

W. E. C. Eustis, Boston, Fresident,

John Blue, Capelton, Que.

Hugh Cochrane, Boston.

Head Office: John Blue, Capelton, Que.

This company owns and operates the Eustis mines on Lot 11, in the II Range of Ascot and situate at Capelton station, on the Boston and Maine Railway, Quebec. The mine was formerly worked by the "Orford Nickel and Copper Co." and then by the "Orford Copper and Sulphur Co.," being transferred to the present owners in 1878. The ore bed is an immense deposit of chalcopyrite, with much iron pyrites, yielding an average of four to five per cent. copper, some of the ore being very rich, and in addition contains an appreciable amount of silver; the lode varies in width from four to over fifty feet. From several assays of the ore the quantity of sulphur averages 38 to 40 per cent. Average yearly output from 25,000 to 30,000 tons. No. 1 shaft, 1,950 feet deep; No. II, 1,875 ft., each from surface and measured on incline. The mine was originally opened on the top of the hill, at a height of 600 feet over the Massawippi river. Work was begun starting from shaft No. 5 and, at a level of 400 ft. lower, an adit, 1,000 feet long, was run in to strike the lode, the development of which has been continued by means of the three shafts already mentioned and by leaving standing between them ore masses of 60 to 70 feet. These masses are from 50 to 120 feet high and constitute an important reserve, which can be drawn upon and sremoved at will. Mining work is carried on by means of compressed air drills and upports are provided for the mine by leaving pillars and putting up a few timbers; a single pump keeps down the water. As for the total output of the mine since its first working, it is difficult to estimate it, but it is believed that it cannot be far from 400,000 tons, and for the last ten years the annual output has been from 25,000 to 30,000 tons. A part of the ore extracted is treated by the company and the remainder is shipped to New York for the manufacture of sulphuric acid, for which it is admittedly well adapted. At the works near the mine, there are 50 roasting ovens with a capacity of 1,000 tons per month, and two smelting furnaces for the reduction of the ore into matte. In addition, a portion of the crude ore is roasted in the open air in piles containing as much as 250 tons and the combustion of which is kept up for two months and upwards. About 200 persons employed. Six boilers with a total of 450 h.p.; air compressors (two); I Ingersoll 20x30, 12 drill, and I Rand compound, 14x22, 12 drill capacity; 12 3 in. steam drills; Dean steam pump 8 in. cyl., 3 in. suction, 2 in. discharge (about four hours pumping done weekly in mine), I Cameron duplex, 6 in. suction, 4 in. discharge, used for pumping water from river to dressing house to supply jigs; 2 winding engines (coupled on same shaft at opposite ends); each 14 in. dia., 26 in. stroke and 6 ft. 6 in. drum; 5 double jigs for small ore, etc.

# FAIRBANKS CONSOLIDATED MINING CO. OF ONTARIO, Ltd.

Incorporated 26th June, 1890. Nominal Capital Stock, \$500,000, in shares of \$5 each.

#### Directors :

Henry Lowndes, President,

A. Rankin, Lt.-Col. G. A. Shaw, J. R. Gordon, W. G. Shaw, Jos. Barrett, O. A. Howland, Richard Caddick, R. H. Ahn. Head Office: J. L. Nichols, Room D, Yonge Street Arcade, Toronto.

Formed to acquire and work mineral lands in the Province of Ontario, more particularly 1,152½ acres in the Townships of Creighton, Fairbanks and Trill, in the Sudbury region, District of Algoma, Ont.

# FORREST ROSE AND ST. GEORGE HYDRAULIC GOLD MINING CO.

A private company, organized in 1876, and composed of the following share-holders:

James Innes, W. P. Smith, William Manson.

The company holds 114 acres of land in fee simple, and has for a number of years successfully worked alluvial ground at William's Creek in the Cariboo district, British Columbia. Eight men employed in 1891. \$25,000 expended to date in opening up the claims. The previous owners won gold to the value of \$750,000; since 1876, when this present company started, gold to the value of \$50,000 has been taken out.

Superintendent: James Innes, Barkerville; B.C.

## FOXTON PHOSPHATE MINING CO., Ltd.

Registered 19th April, 1889. Authorized Capital, £12,000, in shares of £1, all of which have heen issued and paid up.

#### Directors:

C. E. H. Moller, Chairman.

A. Hunter, Wm. Adams, G. C. Lomer.

Herd Office: J. S. Harrington, 12 Paneras Lane London, E.C.

#### CANADIAN OFFICES:

Messrs. Lomer, Rohr & Co., Custom House Square, Montreal, Que.

Formed to acquire, work, and further develop phosphate lands in Canada. The company acquired, in 1889, the property formerly owned and operated by James Foxton, Sydenham, containing 200 acres, in the Township of Sydenham, Province of Ontario. Sixty men employed. A dividend equal to 20%, per atmum, was paid in December, 1889, for the six months ending 31st October in that year; on December 31st, 1890, there was a debit to profit and loss of £1,357, this result being due to the loss of the phosphate vein; after eight months work the mineral in paying quantities was again found. Estimated value of plant, \$10,000.

## FRASER RIVER GOLD GRAVELS SYNDICATE.

Registered in London, 20th March, 1889. Authorized Capital, £7,000, divided into 30 founders' shares and 6,970 ordinary shares of £1 each.

#### Directors:

J. H. Collins, F. G. S., James Wilson, T. A. Shepherd, T. Higgin.

### Head Office: Stanley A. Burrell, Secretary, 165 Fenchurch St., London, E.C.

Formed to execute and carry into effect an agreement made between J. H. Collins, T. J. Lawrance, T. A. Shepherd and Jas. Wilson, with the object of acquiring certain mining rights on the Fraser River, B.C.; to acquire lands and mining rights in British Columbia, and to carry on the business of winning and working gold, gold quartz and other metals and minerals, and preparing same for the market, and generally to carry on the business of metallurgists, metal dealers, assayers and refiners. The property owned consists altogether of some 600 acres at or near the town of Yale.

In 1891 a small force was employed.

The following is an excerpt from the report submitted at meeting of shareholders 15th November, 1890: "From time to time circulars have been issued to the shareholders regarding the march of events, more particularly as to the transportation of the engine and boiler across the Fraser River to the 'Flat,' and it will be within the memory of the shareholders that unfortunately the boiler, when within a few yards of its destination, was lost through an accident, but it was with great satisfaction that the news of no lives having been lost was received. It is hoped that the lost boiler will be recovered early next spring. In the meantime it is the intention of your committee to order a new one and dispatch it as soon as possible, so that the gravels may be thoroughly tested without further unnecessary delay. They have every confidence that when the 'Flat' is proved by actual working, the result will be satisfactory, and in support of their views the attention of the shareholders is drawn to Mr. J. H. Collins' report, of the 13th October, in which he says:—

"I have been employed since the accident in making some tests of the gravel on a larger scale than hitherto. Up to now only pan tests on small quantities have been made and of these you will find the result stated in my printed report. I have now washed in all five cubic yards of gravel, taken from seven different points, separated from 200 to 1,000 feet from each other. The results were fairly uniform, showing

about one dwt. of gold to the yard."

Mine Engineer: Wm. Teague, Yale, B.C.

## GARDENER COAL COMPANY Ltd.

Incorporated 1892. Authorized Capital, \$200,000.

#### Directors :

James T. Burchall, J. E. Burchall, G. L. Burchall.

Head Office: James T. Burchall, Manager, Sydney, C.B.

This company purchased in the autumn of 1890, from the Merchants Bank of Canada, the property known as the Gardener Mines, containing an area of two square miles and situate about eight miles from the town of Sydney, in the County of Cape Breton, Nova Scotia. The property was first opened in 1872 by a company composed of Montreal capitalists, of which the late Sir Hugh Allan was president. It was

equipped with first-class plant and buildings with the object of making a daily output of at least 1000 tons. Depression in the coal trade and difficulties as to the carriage of the coal, however, were early encountered and ultimately an explosion of one of the boilers stopped the pumps and the pits were allowed to fill, in which state they remained until 1890 when the property was acquired by the present owners. Commencing to rennovate the property in October 1890, the mine was recovered and everything in working order by the 1st April, 1891. Over 20,000 tons were shipped before the end of the season. In 1892 the coal disposals were :—

#### Coal Sales 1892.

	Round.	Slack.	Total.
Nova Scotia	17.719	4,629	22,348
New Brunswick	2,177	130	2,307
Newfoundland	6,107	16	6,123
Prince Edward Island	1,383	1,802	3,185
Quebec	5,559		5,559
St. Pierre Miquelon	114		114
Engines and Workmen			1,999
Total tons	33,059	6,577	41,635

An analysis of the coal gives:—Gaseous matter 34'34; Fixed Carbon 63'66; Ash 2'00.

Seam worked averages 5 ft., dips 1 ft. 13 ft.; vertical depth of shaft 140 ft.

System of working: Pillar and bord, and longwall.

Ventilation: By exhaust steam.

Lamps: Naked lights.

Boilers: Two Cornish and two tubular.

Winding engines: One double hoisting engine, 20 in. dia. 4 ft., stroke, dia. of drum 8 ft.

Pumps: Two Cameron steam pumps.

Coal cutting machines: 25 h.p. engine, driving dynamo to operate Jeffrey Coal Cutting Machine.

# GENERAL MINING ASSOCIATION Ltd., OF LONDON, ENG.

Registered 1825. The Capital was £274,690 in fully paid shares of £10, but in 1874 a return of £1 per share was made, and in 1880 a further £1 per share was repaid. There is now, therefore, a capital of £219,752 in shares of £8. Accounts to December 31st, submitted in April, but an interim meeting is held in November. A dividend of 2s. 6d. per share was paid in 1877; for 1878, 4s.; for 1879, 2s. 6d.; for 1880, 4s. 6d.; for 1881 and 1882, 8s.; for 1883 a dividend of 10s. per share was paid, with a bonus of 5s. per share out of the profits derived from the sale of shares in the Spring Hill Mining Company; in 1884 a dividend of 8s.; for 1885 and 1886, 5s. each year; 1887, 7s. 6d.; 1889 and 1890, 6s.; 1891, 8s. Reserve Fund, £29,850 stg. The company holds \$429,700 shares in the Low Point, Lingan and Barrasois Company.

#### Directors:

J. D. Hill, Chairman.
Sir Charles Tupper, Bart. W. S. Cunard,
Col. W. C. Western.

#### Head Office :

E. E. Bigge, Secretary, Bloomfield House, London Wall, London, E.C., England.

#### CANADIAN OFFICE:

Messrs. Cunard & Morrow, Halifax, N.S.

#### GENERAL MINING ASSOCIATION, ETC.—Continued.

This company owns and operates certain coal areas on the Island of Cape Breton, in the Province of Nova Scotia. From 1785 to 1827 they were worked in a very irregular manner, sometimes by the Government and at others by various individuals and companies. According to Mr. Richard Brown, father of the present manager, the production during thisperiod was only 275,000 tons, or less than one-half what should have been produced from the area worked. On 1st January, 1827, the mines passed into the hands of the present company. The following is an analysis of the coal made by Dr. E. Gilpin, Jr., F.G.S., Inspector of Mines for the Province, under date of 29th December, 1890:

Moisture	. 34.962 . 59.993	Fasting Coking.  '420  37.110  57.845  4.625
Sulphur	100.00	100.00

Sydney Colliery.—Situate on the north side of Sydney Harbor; Robert Robertson, Underground Manager. Average persons employed, 595; average output, 160,000 tons per annum. Main seam 5 feet 4 inches worked; dip averages 1 in 12; shaft, 800 feet; system of working, pillar and bord, the latter 16½ feet wide.

Lamps-Muesler and naked lights.

Ventilation by Guibal fan, 30 feet diameter.

Hoisting engine having two cylinders, each 36 inches diameter, 5 feet stroke. drum, 18 feet diameter.

Pumps—One Cornish pump, 68 inch cylinder, with two lifts of pumps, each 20 inch diameter. One forcing set of 8 inch diameter, with 12 inch steam cylinder.

Boilers-Eleven egg-end cylindrical and three tubular.

1892....

Screens--Five each 5 feet wide by 24 feet long. There are also three locomotives and 220 coal waggons.

di 220 coai waggotis.		
Coal Sales 1889.		
		Tons.
To Nova Scotia		21,459
" New Brunswick		5,913
" Prince Edward Island		999
" Quebec		59,852
" Newfoundland		24,450
" United States		1,021
" Bunker steamers		11,198
" Colliery employees		3,416
,,	-	3,4.0
Total sales 1889		128,308 tons
Coal Sales 1890.		
	Round.	Slack.
To New Brunswick	5,613	
" Newfoundland	27,603	22
" Nova Scotia	32,975	33
" Cape Breton	1,3281/2	3,743
" Prince Edward Island	897	3,743
" Quebec	68,923	4,732
" West Indies		4,73~
" United States	161	786
"Bunker steamers	5,865	,,,,,,
" Colliery employees	3,003	
Total disposals, 1890	143,3651/2	9,316 tons.
Round.	Slack.	Γotal.
Coal sales, 1801 136,552	6.740 L	43.202

7,631

159,515

### EXCERPT FROM DIRECTORS REPORT.

(22nd April, 1892.)

The Directors present to the Proprietors their Annual Report, together with the Accounts for the year ending 31st December, 1891.

The sales of coal were as follows:-

	1891.	1890.	Decrease.
	Tons.	Tons.	Tons.
Sydney mines	151.584	156,042	4,458

From the Colliery worked by the Low Point, Barrasois and Lingan Mining Company:—

	Victoria mines	1891. Tons. 96,990	1890. Tons. 78,033	Increase. Tons. 18,957		
The	profit on the year's trading, Accounts, amounts to Brought forward from 1890			£10,097 1,950	4 16	4
	Out of which the Directors proper share	pose a divide	end of 8s.	£12,048	I 12	2
	Leaving balance to carry forward	ırd		£ 1,060	9	2

The season opened with a good demand for coal, and with prices, taken as a whole, on a more satisfactory basis than for some few seasons, both collieries were fully occupied with work until about the middle of October, when shipping at Sydney fell off rapidly. At Victoria, however, trade continued brisk until the close of the year.

Notwithstanding the diminished output at Sydney, the better price obtained for the coal, and moderate freights, have assisted the year's working and increased the amount available for dividend. At Victoria, although the result of 1891 shows a small profit, and, therefore, compares favorably with 1890, the rise in wages has militated against a more satisfactory return. Great efforts are being made to increase output at this colliery, the Directors fully recognizing that satisfactory results can only be attained by securing this, and it is, therefore, hoped that the quantity brought to bank this year may contrast favourably with 1891."

The Board regret to have to refer to the death, since the last meeting, of their colleague, Mr. Frederick W. Biggs, whose zealous and able co-operation in the direction of the affairs of the Association for many years they desire to acknowledge, and the loss of whose valuable assistance they deeply deplore. Steps will be taken to fill the vacancy thus caused in terms of the Articles of Association.

The Manager's report annexed gives full particulars of the working of the Sydney and Victoria Mines during the past year, and states that the collieries and machinery are in good working order and condition.

## GENERAL MINING ASSOCIATION, ETC.-Continued.

BALANCE SHEET, 31ST DECEMBER, 1891.

		BALANCE SHEET, 31ST	DEC	EMBER	, 18	91.			
	A	Liabilita	ies.						
То	Share Capita	l, viz., 27,469 Shares of £8 ea	nch.	£.	S.	d.	£ 219,752	s. O	
	At Halifax . In England . Unclaimed I	itors Dividends Return of Capital		1,226 1,269 540 244 69	7 14	0 11 2 0 0	3,350	7	I
"	Maintenance From	and Renewal Account— 1890 33,750 cs, for current year 2,500 cs	0 0	29,850 36,250		0			
66	Profit and Lo	nee					66,100	0	0
		ar, per account "B"		1,950	16	4	12,048	I	2
						£	301,250	8	3
							grant best best of the later of the		MILES OF
		Assets				d.	£	s.	d.
Ву	Pits, Railway Machin Other Prope Mining	ne Association, viz.— s, Engines, Wharves, Buildi ery, &c rty, including Real Estate, St Implements, &c., valued pe	ores, r In-	141,060					
"	Company— The Genera represente 4,297 S Valued at. Due from th rasois a ing Co	Barrasois and Lingan Mill Mining Association's Intended by—hares of \$100 each	erest,			7 11			
66	Sundry Debt	ors—					253,077	3	6
	At Halifax At the Min	es		11,68 2,06		7		4	E
		ble—		3,09 1,82					
							4,926	11	9
	Ca	rried forward				;	6271,773	19	8

Brought forward	22,221	15	6			
" Cash— At Halifax At the Mines At London Bankers and Office	2,956 1,337	17	I 5	22,383	17	0
Johnson Dankers and Office	2,798	0	I	7,092	11	7
			£	301,250	8	3
B Profit and Loss Ending 31st 1	December	·, 1	891			
To Coal Stock on hand 1st January, 1891 Sydney Colliery General Working Expenses, Railroad Expenses, Shipping Charges Royalty,	£	S.	d.	£ 1,281	s. 9	d
"Maintenance and Renewal of Plant, Railroad.				46,592	13	10
Wharves, &c  "Management Expenses at Sydney Mines  "Income Tax (average of three years)				2,500 1,453 195	18	96
Expenses of Management in London— Directors' Salaries	825 595	0	0			
Expenses  Legal Expenses  Bad debt written off  Renewal of Leases  Balance—Profit carried to Account "A"				1,954 15 979 305 10,097	3 5 5 9 4	10 0 8 8 4
				€65,375	7	5
y proceeds of Sale of 151,584 Tons of Coal and	£	S.	d.	£	s.	d.
Miscellaneous Receipts at Sydney Colliery Rents of Cottages, Lands, Royalty from				60,651	ΙΙ	9
Bridgeport Area, &c Interest and Exchange Less Interest, &c., paid	1,547 88		7 5	1,860	12	8
Transfer and other Fees			_	1,459	0	6
Profit on Real Estate Sales				313		0
'Received on Bad Debts Account 'Stock of Coal 31st December, 1891				247 838	9	4
			1	(65,375	7	5

# GENERAL MINING ASSOCIATION OF THE PROVINCE OF QUEBEC.

(Organized 23rd January, 1891.)

President: Hon. George Irvine, Q.C., Quebec. Vice-President: Capt. R. C. Adams, Montreal, John Blue, Capelton, Que., James King, M.L.A., Quebec, R. T. Hopper,

#### GENERAL MINING ASSOCIATION OF QUEBEC .-- Continued.

Montreal. Council: F. P. Buck, Sherbrooke, Que.; L. A. Klein, Black Lake, Que.; J Burley Smith, Glen Almond, Que.; George E. Drummond, Montreal; S. P. Franchot, Buckingham, Que.; John J. Penhale, Black Lake, Que.; Col. Lucke, Sherbrooke, Que.; D. A. Brown, Boston and W. H. Irwin, Montreal. A. W. Stevenson, Montreal, Treasurer; B. T. A. Bell, 17 Victoria Chambers, Ottawa, Secretary.

## GENERAL PHOSPHATE CORPORATION, Ltd.

Registered 13th June, 1890. Authorized Capital, £1,000,000 stg., divided into 99,500 ordinary shares of £10 each, and 500 founders' shares of £10 each. After the ordinary shareholders shall have received a dividend equal to 10 per cent. per annum, the holders of the founders' shares will (after provision for a reserve fund) be entitled to one half of the remaining profits in each year, and the other half will be divided among the holders of ordinary shares. All the founders' shares have been issued and £198,980 of the ordinary, with £42,196 paid up, 300 shares being fully paid, and the remainder having £2 called. In June, 1891, an issue of £100,000 in 6 per cent. debentures was offered for the purpose of discharging the mortgages and encumbrances on the properties amounting to £62,090, purchasing new properties, etc. The debentures are in sums of £100 each, with interest payable June 30th and December 30th, and the principal redeemable at par June 1st, 1896. The debentures are guaranteed both as to principle and interest by the Mortgage Insurance Corporation, Ltd., and are secured on the properties and the uncalled capital.

#### Directors:

Rt. Hon. Lord Stalbridge, *Chairman*,
J. Balfour, Hon. Cecil T. Parker.

# Head Office: L. J. Langmead, Secretary, 23 College Hill, Cannon Street, London, E.C.

Formed for the purpose of acquiring, working, developing and dealing in well selected phosphate properties in Canada and elsewhere. In 1890, the Corporation had purchased or held the controlling interest in the following properties situate in the County of Ottawa, Province of Quebec:—

"HIGH FALLS GROUP."	Acres.
Lot 6, 10th Range, Portland West: Lots 1, 2, 3, 4, 5 and 6, 4th Range, Bowman	
"Bowman Group."	
Lots 17, 18, 32 and 33, 3rd Range, Bowman; Lots 31 and 32, 2nd Range, Bowman	1,450
"Ross Mountain Group."	
Lots 5 and 6 in 6th Range, Portland West; Lots 1 and 2 in 7th Range, Portland West	454
"PETERSON GROUP."	
Lots 1, 2, 8 and 10, Gore, Templeton	556
"Murphy Lots."	
Lots 3 and 4, (south halves) 7th Range, Templeton	200
Total acres	2,660

The High Falls and Ross Mountain properties, situate on the Lievres River, in the County of Ottawa, Province of Quebec, were acquired at a cost of £95,000, and a contract entered into with one of the vendors, Mr. George Stewart, of Ottawa, by which he guaranteed an output of 10,000 tons of high grade mineral (i.e. from 70 to 80 per cent.) before 1st May, 1892, the cost of mining and transport to wharf in Montreal being limited to \$9 per ton The following excerpts are from the remarks of the chairman, Lord Stalbridge, at the annual meeting of the shareholders held in London on 20th January, 1892: "It was found that there was a great deal more work to be done owing to the virgin state of the properties, and that building accommodation had to be erected, and that the navigation of the river was blocked up, so that Mr. Stewart was unable to fulfil his contract in time. Now, undoubtedly there would have been a long and expensive litigation if the directors had strictly adhered to the contract, and therefore the latter thought it advisable to act in a liberal spirit towards Mr. Stewart, and a second agreement was drawn up, by which the previous agreement was extended three months-viz., to the 1st August, 1892, and on condition of that Mr. Stewart surrendered £10,000 in cash which was in a suspense account to be paid to him. Mr. Stewart forfeited shares pro rata for every ton not produced. The directors had no reason to complain of the qualities of the phosphate sent over by that gentleman. The bulk of it had been of a very high grade indeed, and even on the lower an ample profit could be made. Of course no phosphate could be shipped until the spring, and it was hoped that by then the navigation of the river will be completed by the Canadian Government."

#### BALANCE SHEET, 31ST OCTOBER, 1891.

	£	s.	d.	L	s.	d	. £	s.	d.
To Nominal Capital  Divided into 99,500 ordinary shares of £10 each, of which there have been issued 19,568 shares, upon which the sum of £2 per share has been called	100,000	0	0						
"And 500 founders' shares of £10 each, fully paid, 200 of which	39,196	0	0						
were issued as per contra	5,000	O	0						
" Less calls in arrear			_	44,196	0	0			
Ordinary	2,340	0	O						
Founders'	60	0	O						
		-		2,400	0	0			
66 First Mortgage Debentures							41,796		0
<ul><li>First Mortgage Debentures</li><li>Bills payable —</li></ul>							100,000	0	0
London				8,234	6	5			
Canada				584	0	0			
"Interest on Debantures "Passeure"						-	8,818	6	5
interest on Debentures Reserve							1,938	H	2
"Suspense account "Sundry creditors—							10,000	0	0
London				3,351	10	4			
Canada				3,110		9			
						-	6,462	3	I
						1	(169,065	0	8
						_		_	-

						purchase of property, including experts' and sur-
	98,863					veyors' fees, interest, charges, etc
10	7,798					North Star property deposit and expenses
		0	5	i	1,051	Registration fee
		0	0	)	2,000	contra
5	3,051	_				D - 2 - 6 2
0	10,000					Deposit re Stewart's contract
						London expenditure from 13th June, 1890, to date, viz.:
		I	3	7	237	General office expenses
		0		7	487	Office rent and salary
		0	5	7	27	Brokerage and commission
		II	16	1	721	Legal expenses
		8	16	5	695	Travelling expenses
		6	19	1	101	Printing and stationery
		0	II	3	53	Analysis
		7			15,526	Charges re issue of debentures
		0	10	7	87	Trustees' remuneration
		IO	15	1	3,714	Directors' fees
		2	II	3	1,988	Interest on debentures
		10	3	4	44	Exchange
		7	17	) ]	23,686	
						Less transfer fees£ 13 16 0
		9	10	2 1	223	Less interest
17	23,462			_		Mine expenditure from 13th June, 1890, to
						date, viz. :
		11	7		4,036	Labor
		9	9	ž.	2,032	Mining supplies
		2	I	)	1,550	Provisions
		9	5		1,190	Mine development
		10			314	Fuel
		4	-		1,242	Constructions and buildings
		0			3,892	Plant
		5		4	240	Camp furnishings
		8			126	Tools and implements
		2	2		159	Stable plant
		9	9		226	Live stock
					362	Stock, Buckingham
			0		718	Freight
		4			814	General expenses
		8	2		74	Machine shop, Buckingham
		8	19			do High Falls
		3	19			Stable
		0	16	-		Office furniture
		8	2		1,126	Salaries
			14			Insurance
		4	15			Travelling expenses
					65	Rent and taxes
		4	II	)	7	
		4	11			
		6	11	7	18,507	Less phosphate sales

By	Brought forward				£158,344	2	I
_,	London	1,856					
		-39			2,096	I	I
66	Bills receivable				1,250	0	0
	At bank	52	3	6			
	On deposit	7,300	0	0			
	Interest on deposit	22	14	0			
					7,374	17	6
					£169,065	0	8

General Manager: A. Benson, Buckingham, Que.

# GIBSON STONE QUARRIES.

Wm. Gibson, M.P., Owner, Beamsville, Ont.

The property upon which these quarries are located contains 75 acres and is situate in the Township of Clinton, County of Lincoln, Province of Ontario. The quarries were opened by the present owner in 1884 and have been worked continuously since, an average number of 150 men being employed. They are one and a half miles from the village of Beamsville and three miles from the station of that name on the Grand Trunk Railway, being connected with a tram line. In 1891, 32,316 c. yds. were raised, and to 1st November, 1892, the output was estimated to have been 15,000 c. yds. Equipped with six boilers (35 h.p., 24 h.p., three 18 h.p., and one 14 h.p.) four steam drills (three Ingersoll), five steam derricks (Beatty), etc. The stone is all cut by hand, and is used largely for the construction of bridges, culverts, tunnels and buildings on the line of the Grand Trunk Railway.

# GLACE BAY MINING CO., Ltd.

Incorporated 12th July, 1862. Authorized Capital, \$1,000,000. Paid up \$640,000 divided into 6,400 shares of \$100 each. The dividend paid in 1890 amounted to \$51,200, equal to 8 per cent. on the paid up capital. In 1892 there was a dividend amounting to \$44,800, being 7 per cent. on the paid up stock of the company.

#### Directors :

Edward P. Archbold, President,

James, R. Lithgow,
F. H. W. Archbold,
Peter Lynch,
William Lithgow.

Head Office: James R. Lithgow, Treasurer and Manager, Halifax, N.S.

This company constructed the harbor of Little Glace Bay, in close proximity to which is their colliery, which includes three and three-quarter miles of coal areas. The Caledonia colliery also ships in this harbor, paying toll to the Glace Bay Mining Co. for the privilege. A third colliery could be accommodated. Steamers drawing 19 feet water load at the piers in perfect safety. A steam tug tows vessels in and out for 5 cents per registered ton. A steam spoon dredge is owned by the company and employed deepening channel and enlarging harbor. Capable of running about 400 cubic yards daily.

#### GLACE BAY MINING CO. -Continued.

The areas owned by this company include the whole of the Hub seam, which is nearly nine feet thick and easily worked, and in quality is not surpassed by any other Cape Breton coal; but in the dull times of some fifteen years ago when the diminished output did not justify the working of two seams, the Hub pit was abandoned. It will, however, be reopened ere long. The coals now shipped are exclusively from the Harbor seam, the same as worked by the International Coal Company, whose shipping pier is at Sydney. In order to deliver their screened coal with as little breakage as possible, the company had three whale-back barges built in 1892, capacity about 480 tons each, and draft 10 ft. Each has three hatches, and they are nearly self-trimmers. They are schooner rigged, with sails enough to make a port in the event of accident to tug or tow-line.

#### Coal Sales 1889.

Suites 1869.		
		Tons.
Nova Scotia and Cape Breton		15,750
Prince Edward Island		1,626
New Brunswick		2,173
Newfoundland		3,133
Quebec		47,579
West Indies		3,658
United States		None
Bunker Steamers On	ly for	Quebec
Total		73,919
0.151.0		
Coal Sales 1890.		
To Now Down on al	ound.	Slack.
To New Brunswick	3,253 8,608	476
New Journal and		7
Trova Scotta	4,160	4,047
" Prince Edward Island	806	819
" Quebec	3,969	2,179
" Oil	3,571	
"Bunker steamers	2,119	742
" Colliery employees	3,815	
comery employees	50	600
Total disposals 1890	00,351	8,870
Coal Sales 1891.		
Cour Sines 1091.		Tons.
To Province of Quebec		59,231
" Maritime Provinces		35,567
" Newfoundland		11,704
"West Indies		2,775
" Bunker		691
" Land sales to colliery employees and others		715
	-	
Total	1	10,683
Coal Sales 1892 (Returns not complete at 1st Novem	nber,	1892.)
		Tons.
To Province of Quebec		49,074
" Maritime Provinces		34,500
"Newfoundland		5,100
"West Indies		2,650
" United States		606
" Land sales to colliery employees and others		700
		,
		93,430

Glace Bay Colliery, situated 14 miles from the town of Sydney, and half a mile from Glace Bay Harbor (owned by the company as above) from which shipments are made. 300 persons employed. *Underground Manager*: William Adamson.

Harbor seam—6 ft.; dip averages I ft. in 10 ft.; vertical depth of shaft 240 ft. System of working—Pillar and bord; coal from deep hoisted to pit bottom by a double 12 in. cylinder engine; coal from rise workings lowered to pit bottom by self-acting incline.

Ventilation--By Murphy Champion Fan, 8 ft. dia., driven at a speed of 90 revolutions per minute, giving 35,000 to 40,000 feet of air, and capable of being worked up to 80,000 cubic feet.

Lamps-Beckett-no gas in colliery.

Boilers-One flue 33ft. x 3ft., 16 h.p. steaming fan engine; six plain cylindrical 33ft. x 3ft., 66 h.p., at hoisting shaft for engines, pumps, &c.

Hoisting engines (on surface) one double drum, 18 in. cylinder, 24 in. stroke; drums 8 ft., built by Matheson, New Glasgow; (below ground) one double 12 in. cylinder, 24 in. stroke, drums, 4½ ft., built by Davis, Pictou.

Pumps—Two in number—one steam (Cameron's "special") and one double 6 in.

force. At 1st November the company was replacing the double 6 in. force pump, with one 12 in. having independent 9 in. col.

Screens-Ordinary plain parallel 3/4 stationary.

Superintendent and Agent: Charles H. Rigby, Little Glace Bay; C.B.

# GLASGOW AND MONTREAL ASBESTOS CO., Ltd.

Registered in Edinburgh, Scotland, 23rd July, 1891. Authorized Capital, £70,000 divided into 35,000 preferred and 35,000 deferred shares of £1 each. Eighty-one stockholders at last return.

## Glasgow Board:

R. E. Aitken, C.A.,

Wm. Jacks, M.P., W. H. Kidston.

#### CANADIAN BOARD:

E. Hanson, Montreal,

E. B. Greenshields, Montreal, William Ramsay, Montreal.

#### Scottish Offices:

Messrs. Mackenzie & Aitken, C.A., Secretaries, 68 St. Vincent St., Glasgow.

## CANADIAN OFFICES:

Matthew Penhale, Manager, Black Lake, Que.

Formed to adopt and carry out an agreement with Robert Easton Aitken, chartered accountant and stock broker, in Glasgow, providing for the purchase by the company of the properties, mining rights, and others, including the Martin mines, in the Township of Coleraine, Megantic County, and the Fraser mines, in the Township of Broughton, and County of Beauce, both in the Province of Quebec, with all the mining machinery, plant, tools, and other personal property, and the whole other rights, members, and appurtenances; to carry on the business of asbestos producers, manufacturers, and merchants, of a mineral or mining company in all its branches. The property owned and operated was formerly worked by the Scottish Canadian Asbestos Company. Work commenced in May, 1891, by present company, 200 persons employed. *Engine equipment*: two 60 h.p. boilers; one 16 x 24 Ingersoll straight line 7 drill air-compressor; two 8 x 12 Bacon winding engines; Blake and Cameron pumps; two small hoists, etc., etc. Mill building contains 60 h.p. boilers, horizontal Brush engine, Blake crusher, set 24 in. Cornish rolls, revolving picking tables, Sturtevant double exhaust blower, screens, etc., the whole of an estimated value of \$50,000.

# GLEN IRON MINING CO., Ltd.

Incorporated 1891. Authorized Capital, \$50,000 in 50 shares of a value of \$100.

#### Directors :

J. W. Mackay, President,

J. A. Mara, J. O. Grahame, E. A. Nash, F. J. Fulton.

Head Office: Frederick J. Fulton, Manager, Kamloops, B.C.

Formed to prospect for, acquire and work mineral claims and coal lands; the erection of the necessary plant; the operation of railway and steamship service. The property owned by the company consists of 165 acres in Sections 19 and 30. Township, 20, Range 19 west of the 6th Meridian, B.C. Small force employed, Since operations were begun in 1891 3,000 tons raised. Ore worked is magnetite and the works, which are situated contiguous to the line of the Canadian Pacific Railway, are supplied by a chute 300 ft. long and a Pickett aerial tramway of a length of 1,300 ft. The plant and buildings at date of last returns were valued at \$9,000. Estimated value of machinery and engine equipment at date \$5,000.

# GOLDEN MINING AND SMELTING CO. OF CANADA.

Incorporated 1890. Capital Stock, \$400,000, divided into 4,000 shares of \$100 each.

#### Directors :

Hon. H. B. Alexander, Calgary, Alta., George Alexander,

T. A. Lougheed, Calgary, Alta., Peter McCarthy "

Head Office: P. McCarthy, Secretary, Calgary, Alta.

Formed for the purpose of erecting, operating and owning works for smelting, refining, and otherwise treating mineral ore; also for purchasing and selling mineral ore; purchasing and holding interests in mineral claims; and of buying and selling, and otherwise dealing in the same, etc., etc. The mines at present owned and operated by the company consist of certain argentiferous galena locations situate at Field, on the line of the C.P.R., and are known as the "Caine" (on Cathedral Mountain) and the "Carleton" (on Tunnel Mountain): the latter being a continuation of the "lode" of the celebrated Monarch mines. The smelting works are at Golden, B.C. The buildings include: An assay office and laboratory 34 x 24; roast house 70 x 80; engine room and sampling building 53 x 66; furnace room 40 x 40. There is a spur from the C.P.R. running into the works, and all necessary platforms, tramways, ore bins, and coal and coke bins. The special plant was manufactured by Fraser & Chalmers, Chicago. The machinery and plant is made up as follows:

A water jacket blast furnace 33 x 72; No. 4 Root blower; Blake rock crusher,

A water jacket blast furnace 33 x 72; No. 4 Root blower; Blake rock crusher, 7 x 10; belt rolls 14 x 24; sampling mill, steam elevator, scales, etc.; one reverberatory roasting furnace; motive power consists of 35 h.p. engine and 40 h.p. boiler;

a steam pump, Northey make, capacity, 200 gals. per minute. The works have a capacity of 40 tons in 24 hours.

Superintendent: S. S. Fowler, Golden, B.C.

# GOLD QUEEN MINING COMPANY, Ltd.,

Incorporated 30th September, 1892. Authorized Capital, \$400,000, in 400 shares of \$100 each.

#### Directors:

Lewis Steager, President,

R. C. Higginson,

Le. De Champlain.

Head Office: R. C. Higginson, Secretary, New Whatcom, Wash.

Formed to acquire and operate the "Ruby," "Captain Jack," "Old Puss," "Sou Isabelle," "British Queen" and other claims situate on the Siwash Creek, Yale district, Province of British Columbia. Mines situate about eight miles from the town of Yale. Small force employed in 1892 developing the property.

Superintendent: C. W. Paton, Abbottsford, B.C.

# GOLD ROCK MINING AND MILLING COMPANY OF ALGOMA AND NIPISSING, Ltd.

Incorporated under Ontario Statutes, 1892. Authorized Capital, \$100,000, in 100,000 shares of \$1.00.

#### Directors:

William McCabe, President.

James Beatty, Q.C., W. Thos. Newman. Elmer S. Townsend,

Head Office: Jos. J. Davis, Secretary, Don Brewery, Toronto.

Formed to acquire and work mineral lands in the Province of Ontario. Owns the Gold Rock mining claim situate about twelve miles from Larchwood station, (Canadian Pacific Railway) in the district of Algoma, Province of Ontario. A small force employed developing in 1892, to be increased in 1893.

# GORDON HYDRAULIC MINING COMPANY.

Incorporated 1891. Authorized Capital, \$50,000; shares \$1.

#### Directors:

James Bennett, President,

Fred. S. Roper, J. Boyd Tones,

W. G. Stevenson, John R. Stewart.

Head Office: Fred. S. Roper, Victoria, B.C.

Formed to work certain placer diggings in the Leach River district, Province of British Columbia. Property contains 480 acres. Small force employed in 1891.

## GOWRIE COAL MINING COMPANY.

Nominal Capital Stock, \$400,000. A private company, consisting of the following:

#### Owners:

Blowers Archibald, W. H. Archibald,

Hon. T. D. Archibald,
William Purves, Charles Archibald,

### Head Office: North Sydney, Cape Breton.

The company holds an area of two square miles of coal lands, and is the owner of the Gowrie colliery, situated on the north side of Cow Bay, on the Island of Cape Breton. The coal has an excellent reputation, both for domestic and steam purposes, and though it has a considerable proportion of ash, it is not apt to form clinkers.

	Coal Sales 1889.		
	1	Round.	Slack.
To	Nova Scotia	26,688	8,750
66	New Brunswick	3,191	
66	Prince Edward Island	1,263	1,552
66	Quebec	40,691	4,534
66	Newfoundland	9,588	
66	United States		2,313
66	West Indies	1,875	
66	Colliery employees	4,000	
"	Colliery engines	5,000	
	Total tons	92,296	17,149
	Coal Sales 1890.		
		Round.	Slack.
	New Brunswick	2,531	75
66	Newfoundland	11,065	206
66	Nova Scotia and Cape Breton	30,303	6,579
66	Prince Edward Island	7,790	2,015
66	Quebec	48,700	8,969
66	West Indies	404	
66	United States		2,869
66	Bunker steamers		
66	Colliery employees	3,210	2,170
	Total sales for 1890	104,003	22,883
	Coal Sales 1891.		
		Round.	Slack.
	Nova Scotia	44,091	10,147
66	Quebec	55,157	11,989
66	New Brunswick	4,213	116
66	Newfoundland	17,730	408
6.6	West Indies	721	
66	United States	426	3,106
66	Prince Edward Island	859	3,350
66	Other countries	54	
66	Colliery employees	4,909	
"	Colliery consumption	3,421	1,750
		131,581	30,866

Control Con	200	
Carl	Salac	1892.
Cour	Saucs	1002.

		Round.	Slack.	Total.
To	Nova Scotia	29,304	3,707	33,011
66	THEW DIGHTSWICK	2,021	1,152	3,173
66	Newfoundland	7,475	376	7,851
	Prince Edward Island	1,680	2,625	4,305
66	Quebec	64,530	16,369	80,899
	West Indies	228		228
6.6	United States		1,425	1,425
66	St. Pierre Miquelon	183	150	333
66	Colliery employees	3,064	2,639	5,703
**	Consumed by engines	3,032	2,888	5,870
"	Consumed by coke ovens			4,722
	11-0	111,517	31,281	147,520

Coke sold 1892, 2,833 tons.

The coal is drawn from a perpendicular shaft 12 ft. dia., and 44 fathoms deep; the power used is direct acting engine pair of 20 x 36, the hoisting drum 8 ft. dia. Patent indicators worked by the main shaft, detached hooks, and all other modern improvements to ensure safety, are employed in connection with the hoisting of the coal.

The coal is drawn to the pit bottom by a Lidgerwood winding engine which hauls the coal from two slants or deeps, diverging from the pit bottom with a landing about two hundred yards on each side of the bottom, each drum in the engine working independently. The hauling engine is placed on the surface, a short distance from the shaft, and ropes are run down the shaft in boxes and convey to the respective sides and down the dips by pulleys. The coal at present is all worked to the dip of the main level and the average output in eight hours is eight hundred tons and could be increased to one thousand in ten hours.

The coal is worked on the pillar and room method, but differs from the ordinary system in that the rooms are driven the unusual width of 30 feet and the pillars 18 feet. The roof being good there is a great advantage to both the owner and the miners. No powder is used in this mine except in the head-ways and narrow places; the coal is simply holed or undercut about three feet, sheared on one side and brought down by the use of steel wedges. There is a large quantity of water in the seam, the greater portion of which has been cut off by a water or natural level running into the sea. The water in the main level is pumped out of an abandoned shaft on the same level as the present hoisting shaft, by a Cornish or Vbob engine, with working barrels 10 in. by 4 ft. stroke, and a large Knowles direct double acting pump, water end 9 in. x 3 ft.; the latter being capable of pumping 30,000 galls, per hour. There are three pumps in the dips pumping from different levels, delivering on the main water level which flows back to the pumps at the water shaft; three pumps are worked by steam or compressed air.

A large furnace situated about eighty feet from the bottom of the main shaft and connected by a stone drift, is used as a ventilating power, and gives on an average 40,000 cub. feet.

The coal pours over screens into three ton cars and is conveyed a mile and a half by locomotives, and is then run down on the shipping pier by a self-acting incline. The average shipment is one hundred and fifty tons per hour when the mine is in full blast. The shipping pier is conveniently arranged to accommodate two large steamers, and four smaller vessels which can load at one time. The pier is protected by a Government breakwater from east winds and a comfortable harbor for small craft is formed by the breakwater and pier. Gowrie coal is much sought after for steam purposes and has given every satisfaction for bunker use.

The coal is also an excellent coking coal and a plant of ovens has been successfully worked for some years. The output, about three thousand tons annually, has found a ready market in Newfoundland for smelting copper.

A patent fuel plant with a capacity of fifty tons per day, is in operation and working satisfactorily.

#### GRAND LAKE COAL CO.

Incorporated 22nd September, 1888. Capital Stock, \$200,000, divided into 2,000 shares of a value of \$100 each.

#### Directors:

John P. Isley, Philadelphia, President,

Louis G. de Bertram, New York,

Thos. M. Williamson, Buctouche, N.B.

Head Office: Chipman, N.B.

This company owns 5,000 acres of coal lands in the Newcastle district, and in addition 500 acres at Chipman, Queen's County, in the Province of New Brunswick. Not at present in operation.

## GRAND RIVER PLASTER CO.

Authorized Capital Stock, \$50,000, divided into shares of a value of \$100 each, the whole of which have been subscribed and fully paid.

#### Directors:

Dr. Coles,

Geo. S. Coutant, M. Albert Scull, Ernest R. Ackerman, Wm. Hamilton Merritt,

Marion S. Ackerman, Secretary, 67 William Street, New York.

Head Office: Cayuga, Haldimand Co., Ont.

This company controls the gypsum underlying 300 acres of land known as the Huff Tract, and 116 acres known as the Jones Tract, at North Cayuga, in the county of Haldimand, Ontario, upon which are situated the Merritt and Glenny gypsum quarries. The former has been worked for a period of forty-five years, and the latter some twelve years. Average yearly output, 500 tons. The company also manufactures calcined plaster, white and grey land plasters, etc. Twelve men employed.

# GRAVEL BAY MINING CO. OF ONTARIO, Ltd.

Incorporated 25th January, 1890, under the Ontario Joint Stock Companies Letters Patent Act. Nominal Capital, \$100,000, in 20,000 shares of \$5 each.

#### Directors:

Hugh Wilson, Mount Forrest, Ont., J. J. Kingsmill, Walkerton, Ont.,

F. T. Sibley, Detroit, U.S.A. W. E. Price, Montreal, Que.

W. A. Dickson, New York.

Head Office: William P. Torrance, Secretary, Toronto.

Formed to acquire, work and further develop mineral lands in the Province of Ontario, particularly mining location A, West White Fish River, Nepigon Bay, in the Thunder Bay district. Was not in operation during 1892.

# GRIMSBY QUARRY AND TRANSPORT CO.

Incorporated 1891. Authorized Capital, \$20,000 in 200 shares of \$100 each.

#### Directors:

S. Webster, Toronto, Ont., F. L. Webster, Grimsby, Ont. F. T. Webster, Toronto.

Head Office: Frederick T. Webster, Secretary, 403 Sackville St., Toronto.

Formed to acquire, lease and sell lands for quarrying purposes in the county of Lincoln, working quarries, dressing and cutting stone, and carrying on the business in all its branches. The property owned by the company covers thirty-two acres, on lots 9 and 10 of North Grimsby, in the county of Lincoln. Quarry one half mile from Grimsby station. Shipments of stone also made by tram line to wharf on Lake Ontario. Thirty men employed 1891. Two thousand cords of surface stone shipped in 1891 to Toronto for crib-filling. The ledges worked contain grey sandstone, brown and grey mottled, and limestone.

Quarrymaster: Frank L. Webster, Grimsby, Ont.

### GUARANTY SILVER MINING COMPANY.

Incorporated under the laws of the State of Minnesota, 5th June, 1891. Authorized Capital, \$500,000 in shares of \$1.00.

#### Directors:

A. C. Dunn, Chas. White, John G. Rickel, A. D. Westley, E. Robinson.

Head Office: John G. Rickel, 13 Nicollet House Block, Minneapolis, Minn.

Formed to acquire and work mines. Owns a property containing 80 acres at Silver Monntain in the district of Thunder Bay, Province of Ontario. At last report development work' was being done, a force of seven men being employed.

Superintendent: A. McEwan, Silver Mountain P.O., Ont.

# H. H. VIVIAN & CO., Ltd.

Registered 12th February, 1883. Subscribed Capital, £328,000 stg.

#### Directors:

Si H. H. Vivian Bart, M.P., Chairman.

G. W. Campbell, R. W. Lindsay, A. S. Merry,

G. W. Hastings, M.P.,

T. Lea, M.P.

#### Head Office:

9 Oueen St. Place, London, E.C., Eng.

H. H. VIVIAN & CO .- Continued.

#### CANADIAN OFFICE:

Hubert Lidgey, Manager, Sudbury, Ont.

Formed to take over nickel and cobalt works at Swansea, in Wales, German silver tolling mills at Birmignham, the nickel mine and smelting works at Senjen, in Norway. In 1889 the company acquired certain mineral properties in the townships of McKim, Blezard, and Snider, in the mining district of Algoma, Province of Ontario. Mining for copper-nickel ore was begun at the Murray mine in the same year, and has been continued steadily ever since. Equipped with suitable mining and smelting plant of an estimated value of \$40,000.

## HALIFAX ASBESTOS COMPANY, Ltd.

Incorporated 1893. Authorized Capital, \$15,000.

#### Directors:

T. R. Gue, C. E. Willis, Arthur E. Curran, Joseph H. Austen.

Head Office: 129 Hollis Street, Halifax.

Formed to acquire and work asbestos and other minerals. Holds under Crown Lease a property containing two square miles at Port-au-Port Bay, Newfoundland. Was being organized at date of going to press.

# HASTINGS MINING AND REDUCTION CO., Ltd.

Incorporated August, 1892. Authorized Capital, \$100,000, in 1,000 shares of \$100 of which at date \$55,000 have been subscribed,

#### Directors:

F. B. Allan, Toronto, President,

W. H. Wylie Dr. W. T. Parry, Alex. Keith, J. A. Wright.

Head Office: Alex. Keith, Sec.-Treas., I Toronto Street, Toronto.

Formed to acquire and work mineral lands in the counties of Peterborough, Hastings, Addington, Frontenac, Lanark and Renfrew, in the Province of Ontario. At present owns and operates certain gold locations in the Township of Marmora, County of Hastings. At 1st October was erecting a works for the treatment of their ore by the Walker-Carter process.

Superintendent: W. H. Wylie, Marmora, Ont.

# HERON BAY MINING CO.

Incorporated 19th July, 1888. Nominal Capital Stock, \$200,000, in shares of \$10 each.

#### Directors:

Nicol Kingsmill, Toronto, Ont. A. H. McDonald, Guelph, Ont. F. T. Sibley, Detroit, Mich. Donald Guthrie, Guelph, Ont.

Head Office: Nicol Kingsmill, Secretary, 17 Wellington Street West Toronto, Ont.

Formed to acquire and work mineral lands in the Province of Ontario, particularly mining locations IC, IIC, IIIC, Heron Bay, and Lot 12 Pic River, in the district of Algoma. Not in operation in 1890.

# HEYWOOD HYDRAULIC GOLD MINING CO.

## Mining Partners:

Veith Borland

Thomas Heywood.

Head Office: Alex. Campbell, Superintendent, Keithley Creek, Cariboo, B.C.

A private company operating alluvial ground at Keithley Creek, in the district of Cariboo, Province of British Columbia. Five men employed.

# HIDDEN TREASURE MINING CO., Ltd.

Incorporated 25th June, 1888. Authorized Capital, \$100,000, divided into 10,000 shares of a value of \$10 each.

#### Directors:

Morris Moss, Victoria, President,

J. S. Chase, John Morrison, Robt. McDougall, D. M. Hosker, Dr. Richard Morrison, R. E. Smith,

Head Office: R. H. Lee, Secretary, Kamloops, B.C.

Formed for the purpose of acquiring, prospecting, working and developing lodes or veins of gold or silver bearing quartz and other minerals, etc., in the Province of British Columbia.

No stockholder is individually liable for the debts or liabilities of the corporation; but the liability of a stockholder is limited to his proportion (based upon the amount of his respective shares) of which he is the holder as shown by the stockholders' register book of the corporation; and charges thereon, when taken, shall not exceed in the aggregate the amount realised for his share of the stock and company property at private or public sale.

The claims owned by the company are three in number, each measuring 600 x 1,500 feet on Cherry Creek, Okanagan District. Was not in active operation in 1889.

## HIDDEN TREASURE SILVER MINING CO.

Incorporated under the laws of the State of Minnesota, 19th December, 1891.

Authorized Capital, \$100,000.

#### Directors:

David D. McKenzie, | Neil Campbell, | L. Kimball, | F. W. Nevens, W. R. Steadman.

Head Office: W. R. Steadman, 207 Masonic Temple, Minneapolis.

Holds under lease a property comprising 160 acres, in the Thunder Bay district, Ontario. Was being opened up for silver at date of last report.

Superintendent: Neil Campbell, Beaver Mines P.O., Ont.

#### HIGHLAND MINING CO.

Incorporated 25th March, 1875. Capital, \$600,000, in 60,000 shares of \$10 each fully paid up.

#### Directors :

J. J. Vickers, Toronto, Ont., Nicol Kingsmill, Toronto. Walter McDermott, New York. M. L. Sibley, Detroit.

Head Office: Toronto, Ont.

Formed to acquire and work Mineral Location 42, near Jack Fish Lake, in the Township of Moss, in the district of Thunder Bay, Ontario, containing 160 acres. Not in active operation in 1890.

# HUNGERFORD MARBLE CO., Ltd.

Incorporated 28th April, 1888. Capital Stock, \$100,000, in 1,000 shares of \$100 each, of which to date \$90,000 has been subscribed and paid up.

#### Directors:

P. W Ellis, President,

P. G. Close, W. G. Ellis, R. Y. Ellis, M. C. Ellis.

Head Office: W. G. Ellis, Sec.-Treas., 31 Wellington Street East, Toronto, Ont.

This company owns 120 acres of mineral lands in the County of Hastings, and operates marble quarries at Madoc, and at Bridgewater, in the Province of Ontario. These are equipped with a good machinery plant, including 30-ton derrick, diamond drill, channelling machine, one Ingersoll gadder, 35 h.p. boiler, two steam pumps, etc. Estimated value of plant, \$10,000. The output has not as yet been placed on the market. A large staff of men has been employed opening up the various locations, but at 1st September, 1890, the work was suspended, and has not since been resumed.

# H. W. McNEILL CO., Ltd.

Incorporated 8th January, 1892. Authorized Capital, \$50,000, in 500 shares of \$100.

#### Directors:

F. A. Hill, Seattle, Wash. | Anthracite, N.W.T. P. P. Padden, Anthracite, N.W.T.

Head Office: H. W. McNeill, Managing Director, Anthracite, Alta.

Formed to mine and extract coal, especially anthracite coal, in the Dominion of Canada, etc. The company operates under a ten years' lease, from 22 May, 1891, the anthracite mines of the Canadian Anthracite and Coal Company, at Anthracite, on the main line of Canadian Pacific Railway, in the Province of Alberta. Seam of 10 feet worked; length of slope, 380 feet; length of tunnel, 600 feet. 70 persons employed, 1891. 4,000 tons mined in 1891. System of working, by pillar and room; ventilation by fan; Clanny safety lamps. No report received for 1892.

Mine Manager: Frank B. Smith, M.E., Anthracite, N.W.T.

Underground Manager: Philip Gill.

# HYNES TERRA COTTA AND BRICK CO., Ltd.

Incorporated 16th April, 1888. Capital, \$200,000.

#### Directors:

Michael J. Hynes,

William J. Hynes George W. Banks.

Head Office: H. W. Smith, Treasurer, Toronto.

Greenhow Banks, Secretary, Toronto.

This company owns and operates 100 acres, containing a red clay deposit, situate in the county and township of Toronto, Province of Ontario. It also manufactures terra cotta and brick in the city of Toronto. Twenty-five men employed. Estimated yearly turnout of a value of \$25,000. Machinery plant valued at \$12,000.

# INTERCOLONIAL COAL MINING CO., Ltd.

Incorporated 1867 by Act of the Legislature of Nova Scotia.

Capital.												Authorized.	Issued.
Common stock	 							 		 		 \$500,000	\$500,000
Preferred stock	 ٠.	٠.		 								 250,000	219,700
First mortgage bonds.	 		 				 			 		 250,000	250,000

#### Directors:

Jas. P. Cleghorn, President,

. Henry A. Budden.

R. B. Angus,
Hartland S. Macdougall,
W. M. Ramsay,
Peter Redpath.
Robert Anderson,
Alexander Gunn,
Thomas Wilson,

#### INTERCOLONIAL COAL MINING CO.—Continued.

Head Office: Wm. J. Nelson, Secretary, 199 Commissioner St., Montreal.

This company holds one square mile and three quarters of coal areas under lease from the Government of Nova Scotia and is the owner of the Drummond Colliery at Westville, in the County of Pictou, Nova Scotia. Ten feet seam of coal is now worked; seam dips 15° to 20°, worked by slopes now 4,500 feet long. The coal is worked on the bord and pillar system; lifts every 500 feet; counterbalance planes every 450 to 500 feet. The bords are from 9 to 12 feet wide; heads every 50 ft., 6 ft. by 6 ft.; the pillars average 50 ft. by 40 ft. The roof coal is left on and no timber, as a rule, is required until the extraction of the pillars. The main levels of each lift are first driven out to the extreme boundary before the work of opening out by bords is commenced, and the coal is then worked back towards the slopes.

Surface winding engines, pair 28 in. by 5 ft. stroke, 10 ft. drums with independent action; hauls 12 boxes, each containing 1,344 lbs. of coal up 4,000 feet in three minutes. Pair 16 in. by 24 in.; V friction geared 2 to 1; drums 8 feet dia.; work singly or connected; used for lowering and raising men, also sending down timber, materials, etc. One locomotive tank engine 14 in. by 22 in. stroke; 6 wheels coupled. One 16 in. by 28 in. stroke tender engine 4 wheels coupled. W engine underground; single compound 16 in and 28 in. by 2 ft. stroke; geared 3 to 1; fitted with Fisher's patent clutch; engine with Joyce's patent expansion valve gear; steam pipe 5 in. Tail rope engines, pair 8½ in. by 6 in. stroke; geared 7 to 1; drums 4 ft. by 2 ft. 6 in. wide; hauls 22 boxes each trip; average speed 6 miles per hour.

Pumping—3 steam pumps; one 18 in. by 8 in. by 36 in.; vertical lift 347 ft.; column 10 in. cast; independent condenser. One 8 in. by 3½ in. by 10 in.; column 2½ in cast; vertical lift 200 feet. One 14 in. by 5 in. by 12 in.; column 4 in. cast; vertical lift 600 ft. Boilers, steel, 8 egg end, 30 feet by 3 ft. 6 in., and 1 "Heine's,"

200 h.p.

Machine shop—containing lathes, drilling and screwing machines; also dynamo, used for surface lighting, 75 lights of 16 candle power.

Sawmill--containing travelling rotary saw and cross-cut, drilling and notching machine for edge rail sleepers.

Car shop for making and repair of cars.

Carpenters and blacksmith's shops, stores, fire-engine house and locomotive engine shed. There are also 20 bee-hive coke ovens.

#### Coal Sales 1889.

To	Nova Scotia New Brunswick Prince Edward Island Quebec Newfoundland Colliery employees	Tons. 54,833 7,082 5,471 54,532 101 2,099
	Total sales 1889	124,118
	Coal Sales 1890.	
		Tons.
	Nova Scotia	68,449
66	Prince Edward Island	9,036
66	New Brunswick	9,634
66	Quebec	65,470
66	Newfoundland	118
66	West Indies	358
66	Colliery employees	2,582
66	Consumed by engines	7,232
66	Consumed by coke ovens	1,491
	Total disposals 1890	164.370

Coal	Sales	1801.

To Nova Scotia	Round. 29,561	Slack. 29,627	
" Coke ovens. " New Brunswick " Prince Edward Island. " Quebec. " United States " Colliery employees. " Colliery engines.	7,848 2,426 49,291  2,573 6,231	2,084 4,714 6,907 3,459 170 83	
Total disposals 1891, (tons)	97,930	48,458	
Coal Sales 1892.			
Round.	Slack.	Total.	
New Brunswick       5,388         Nova Scotia       39,367         Prince Edward Island       2,213         Quebec       83,439         Colliery employees       2,854         Consumed by engines       3,540         Consumed by coke ovens       38	2,701 37,744 3,654 9,073 62 5,263 2,312	8,089 77,111 5,867 92,512 2,916 8,803 2,350	
Total disposals 1892 136,839	60,809	197,648 tons.	

Coke sold, 970 tons.

Mine Manager: Chas. Fergie, M.E., Drummond Colliery, Westville, N.S.

## INTERNATIONAL COAL CO., Ltd.

Incorporated 15th November, 1883. Capital Stock, \$300,000, divided into 3,000 shares of \$100 each.

#### Directors:

Hugh McLennan,

110211 141	CLicinati,
Sir Donald A. Smith	A. Kingman,
John McLennan,	T. B. Brown,
G. Cheney,	John S. McLennan,

Head Office: Custom House Square, Montreal, Que.

This company holds under lease from the Government of Nova Scotia some five square miles of coal areas in Cape Breton, operating the International and Bridgeport collieries, on the Island of Cape Breton.

International Colliery at Bridgeport, 12 miles from the town of Sydney. In 1892, 95 men and 37 boys employed on surface; below ground, 187 men and 42 boys. John Johnston, Manager; P. L. Naismith, B.A., B.Sc., Resident Engineer.

Seam worked averages 5 ft. 10 in.; dip, 1 in 12; length of slope, 2,800 ft.; vertical depth shaft, 90 ft.

System of working—Pillar and room. Ventilation—Murphy Fan, 8 ft. dia. Lamps used—Naked lights.

Winding engines—on surface—pair 16in. x 36 and 14in. x 30in.; 8 ft. drum; below ground, pair Lidgerwood 9 in. cyl., 12 in. stroke, tandem drums, 30 in. dia.

Pumps—One Knowles, 160 ft. suction, 2,300 ft. discharge.

Boilers—Five, aggregating 300 h.p.

Screens--Three oscillating.

## INTERNATIONAL COAL CO.-Continued.

Bridgeport Colliery. - Situate on north side of Lingan Bay, ten miles from town of Sydney. Robert Greenwell, Underground Manager. Shipping by International pier, Sydney Harbor, colliery being connected with International railway by a branch

one-half mile long.
Phelan seam, 6 feet worked. Dip averages I in II; shaft, 120 feet; system of

Lamps - Open.

Ventilation by furnace.

Hoisting engines-One pair Lidgerwood, 10-inch double cyl.; 5-foot drum.

Boilers—One 40 h.p. water-bottom, tubular, loco. type. Pumps—None. (Level to sea natural drainage). Boilers—One 3/8 mesh, 20 feet x 6 feet.

#### Coal Sales 1889.

NT				
Nova Scotia	 	 	 	3,417
New Brunswick	 2 2 2			5,725
Quebec	 	 	 	87,764
Newloundland	 			1,996
Prince Edward Island .	 	 	 	76
United States 1	 	 	 	3,224
Bunker steamers	 	 	 	20,861
Colliery employees	 	 	 	1,505

## Total sales 1889 .....

## Coal Sales 1890.

0.111	N C I	Round.	Slack.
Sold in	Nova Scotia	3,019	1,878
66	New Brunswick	6,753	380
66	Newfoundland	1,135	287
"	Prince Edward Island	273	113
4.6	Quebec	56,523	33,062
4.6	St. Pierre Miquelon	132	14
4.4	United States	6,898	766
6.6	Bunker steamers	20,411	
		20,411	1,432
		95,144	37,932

#### Coal Sales 1801

Out Suits 1091.			
To Nova Scotia	Round. Tons. 6,381	Run Mine. Tons. 1,697	Slack. Tons. 1,485
" New Brunswick			
" Newfoundland	2,777	969	65
" Prince Edward Island	171	48	20
" Quebec	17,102	78,431	5,351
"St. Pierre Miquelon	428		
" United States			
"Bunker steamers	10,500		
" Colliery employees	1,026	137	2,238
" Colliery and railway consumption		1,671	2,858
Total disposals 1891	38,385	82,953	12,017

# Coke sold, 176 tons.

#### Coal Sales 1892.\*

	Round.	Slack.
New Brunswick	2,729	1,379
(	1,055	90
Newfoundland	2,398	
***************************************	5, 165	

Nova Scotia	8,252	1,426
nova Beotta	3,162	156
Prince Edward Island	478	394
	1,272	160
Quebec	61,547	20,960
August	3,297	739
St. Pierre Miquelon	319	35
St. Fefre Miqueion	2,523	
Colliery employees	1,151	689
Connery employees		200
Consumed by engines	1,209	2,451
Consumed by engines		631
Consumed by coke ovens		95
Bunker steamers	3,797	1,073
	11,160	2,705
Coke sold, 101 tons.		

\* The figures in black type are the shipments from the old Bridgeport colliery, formerly leased by Mr. Henry Mitchell, from the General Mining Association, the output being sold to the company. On 31st December, 1892, this company acquired the colliery by purchase.

Managing Director: J. S. McLennan, Sydney, C.B., N.S.

# INTERNATIONAL MINING AND MILLING CO., OF BRITISH COLUMBIA, Ltd.

Incorporated 1891. Authorized Capital, \$500,000 in shares of \$1.

#### Directors:

J. L. Broe, R. A. Brown, J. L. Wilson.

Managing Director: R. A. Brown, Mareno, Stevens Co., Wash.

Mine Office: Volcanic Mountain, North Fork of Kettle River, Osoyoos Division, Yale District, B.C.

Formed to acquire and work certain mines and mining properties situate at the North Fork of Kettle River, in the Osoyoos Division, district of Yale, Province of British Columbia, known as the "Volcanic Mountain" mines and to otherwise deal in lands and claims. Eight men employed.

# INVINCIBLE MINING CO., Ltd.

Incorporated 6th March, 1889. Authorized Capital, \$50,000, divided into 10,000 shares of a value of \$5 each.

#### Directors:

John Mohrer, Richard Watkins, Robert Evans,

Head Office: Wm. Beveridge, Secretary, Nanaimo, B.C.

Formed to carry on the general business of miners, and to acquire, prospect, work, and develop lodes of gold and silver-bearing quartz and other minerals in the Province of British Columbia. Four claims on Texada Island are owned, but not worked in 1892.

## JEFFREY ASBESTOS MINE.

#### Owner:

W. H. Jeffrey, Windsor Hotel, Montreal.

The property upon which this productive asbestos mine is situate contains 75 acres on Lot VI of the III Range of Shipton, at a point about four miles from Danville station, on the line of the Grand Trunk Railway. Was acquired by the present owner in 1879 and worked by him on royalty up till 15th October, 1892, when it was purchased outright. Is equipped with an excellent working plant comprising four Jenckes winding engines, boom and cable derricks, etc. 180 men and boys employed in 1892.

Manager: Capt. Thorpe, Danville, Que.

### JOHNSONS CO.

Incorporated 1885, under letters patent from the Local Legislature of Quebec. Capital \$250,000, in shares of \$500 each, fully subscribed and paid up.

In 1888 a dividend of 23 per cent., and in 1889 a dividend of 33 per cent. was paid.

#### Directors:

Hon. George Irvine, Q.C., Quebec, *President*,
John Mooney, Inverness, Que.,
Samuel J. Johnson, Inverness, Que.,
Lawrence Lynch, Quebec.

Hon. George Irvine, Q.C., Quebec, *President*,
W. J. Johnson, Clapham, Que.,
A. S. Johnson, Thetford, Que.,
Lawrence Lynch, Quebec.

# Head Office: Lawrence Lynch, Sec.-Treas., Quebec, Que.

Formed to acquire and work asbestos and other mineral lands in the Province of Quebec, particularly Lot 27, 6th Range of Thetford, and Lots 25, 26 in the 10th Range of Ireland, also Lots 25, 29, 30 in Range 3 of the township of Coleraine, all in the county of Megantic.

Engine equipment including steam drills, horizontal and upright boilers, pumps, single and double hoisting engines, and a complete crushing and separating plant; has

been considerably augmented during 1892.

A. S. Johnson, Managing Director, Thetford, Que.

# KALADAR MINING CO.

Incorporated 1890. Capital Stock, \$120,000, in 6,000 shares, of a value of \$20 each.

#### Directors :

Wm. Millar, Napanee, Ont.
John Guina, township of Kaladar, Ont.
Dennis Guina, ""

H. M. Duroche, Napanee, Ont.
J. H. Downey, Napanee, Ont.
R. A. Helliwell, Chicago, Ill.
Fredk. Burrows, Napanee, Ont.

#### Head Office: Fredk. Burrows, Napanee, Ont.

Formed to acquire and work mineral lands in the township of Kaladar, and also in the counties of Lennox and Addington, and elsewhere in the Province of Ontario. The property owned is known as lot 25 in the 6th Concession of Kaladar, and contains 149 acres. Property has been prospected but not worked to date.

# KAMLOOPS COAL CO., Ltd.

Incorporated 1892. Authorized Capital, \$200,000.

#### Directors :

John F. Saucier. Jean B. Latremouille.

Head Office: Murdock J. McIver, Kamloops, B.C.

This company owns 1,800 acres of coal lands on Newhykwalston Creek, a tributary of the North Thompson, at a point about 50 miles north from the town of Kamloops. The measures dip S. 60° E., at an angle of 23°. Coal is bituminous in character and carries 62 per cent. of fixed carbon, and is reported to make 70 per cent. of good strong coke.

The seam when visited in July, 1892, showed in the face of the workings 38 inches from roof to pavement, with a four inch parting of sandy shale, and immediately next the pavement a similar sandy shale about four inches in thickness. It has been reported since by the man in charge of the work, that the seam now measures 42 inches with only the centre parting. The coal is very hard, compact and clean, and can be mined with very little waste, and is constantly increasing in thickness on the dip. There is also at a distance of ten feet below this seam, another which measured four feet and showed signs of running into the upper seam at no great distance on the dip. The quality, however, is not equal to the upper seam, at the cropping, although it would prove a good useful fuel.

The workings at date consist of a tunnel driven upon the strike 45 feet, well timbered and in good order. An analyses by Mr. W. Pellew Harvey, made on 4th August, 1892, gave:—

Volatile Matter. Ash. Fixed Carbon	8 25 66
rixed Carbon	0.55
	62.24 11
Sulphur	2.07 "

-1.1	1
Coke	70.69 per cent.
Adhering Water	T 45 66
Specific Gravity	1.20 44

# KEMPT GOLD MINING CO.

Incorporated 1886. Authorized Capital, \$30,000, divided into 100,000 shares of 30 cents each.

#### Directors :

Jacob Bingay, Yarmouth, N.S.

Joseph R. Wyman, Yarmouth, N.S.,
A. W. Eakins, ""

R. S. Eakins, Yarmouth, N.S.,
G. W. Johnson, ""

# Head Office: A. W. Eakins, Secretary, Yarmouth, N.S.

Formed to acquire and work certain gold areas in Yarmouth county, in the Province of Nova Scotia. Was not in active operation during the years 1889, 1890 or 1891, and the property is now understood to be for sale.

## KING BROTHERS.

A private company, consisting of the following partners:

James King, M.P.P., Charles King, E. A. King.

Head Office: 15 Bell's Lane, Quebec, Que.

This company is one of the largest producers of crude asbestos in Canada, and is the owner of some 21,000 acres of mineral lands in the townships of Thetford and Ireland. Thetford mines at Thetford station, on the line of the Quebec Central railway; on an average about 200 persons employed. Engine equipment includes Rand compressor (7-drill), three Copeland & Bacon hoisting engines, steam pumps, cable detricks, etc. Output for 1889, about 1,500 tons all grades; 1890, 1,050 tons all grades. No returns received for 1891-92.

General Superintendent: Wm. King, Thetford, Que. Resident Engineer: A. M. Evans, M.E., Black Lake, Que.

## KINGSTON AND PEMBROKE IRON MINING CO.,

Capital Stock, \$5,000,000, in \$25 shares.

#### Directors :

Henry Seibert, New York, President,

J. D. Flower, New York, N.Y, W. G. Pollock, Cleveland, Ohio, W. E. Cooper, New Jersey,

B. W. Folger, Kingston, Ont., F. A. Folger.
C. F. Gildersleeve, "

""

#### Head Office: George Osborne, Secretary, Kingston, Ont.

The Freehold and Leasehold mines of the Kingston and Pembroke Iron Mining Company, comprise, with other property, the mines formerly operated by the "Glendower," "Zanesville," "Roberts," "Mississippi," "Levant" and "Calabogie" Mining Companies. The acreage is as follows:—

TOWNSHIP OF BEDFORD, County TOWNSHIP OF LAVANT, County of

of Frontenac : Acres	Lanark:
E ½ Lot 3, 1st Con100	Acres.
Lot 4, 1st Con	E 1/2 Lot 22, 4th Con100
Part S ½ 5, 3rd Con	
TOWNSHIP OF OSO:	
NW ½ Lot 13, 6th Con	
12, 8th Con200 22, 10th Con200	NE ½ Lot 1, 6th Con
Part Lot 14, 1st Con 25	W ½ Lot 6, 6th Con100

TOWNSHIP OF PALMERSTON: W 1/2 Lot 3 and part of E 1/2 Lot	TOWNSHIP OF BAGOT, County of Renfrew:				
3, 9th Con	E ½ Lot 16, 11th Con 100 E ½ Lot 24, 10th Con 100 Lot 22, 11th Con 200 N ½ Lot 21, 7th Con 100 N ½ Lot 21, 8th Con 100 N ½ Lot 23, 9th Con 120 N ½ Lot 23, 10th Con 120				

Also 1,700 acres at Gun Flint Lake and 3,200 in township of Moss, in the Lake Superior district. These mines are now about to be actively worked.

# KINGSVILLE NATURAL GAS AND OIL CO.

Incorporated 30th October, 1890. Authorized Capital, \$40,000, all subscribed and one-ninth paid up.

#### Directors :

Dr. S. A. King, President, J. H. Smart, Dr. E. Allworth.

Head Office: S. P. Copus, Secretary, Kingsville, Ont.

This company was first known as the Kingsville Citizens' Natural Gas Oil Association. Four wells have been put down at the village of Kingsville, Ont., the average depth being 1,035 feet. Writing under date of 2nd February, 1892, the secretary reports: "We are supplying the village of Ruthven, a small place four miles east of us, and the line has been extended to the west, until at present we have upwards of ten miles of pipe line, with five reducing stations. The pipe lines vary from one to four inches. Our main high pressure line to Kingsville is three inches to the reducing station. After leaving the station the main low pressure line is four inches, from which different sized lines branch. In the village of Ruthven we carry from one-and-a-half to two pounds pressure. In Kingsville we carry from two to three pounds. We have about 350 cook stoves-attached, 175 heating stoves, 25 house furnaces, besides open grates, lights, etc. Then in addition to this we supply gas to the woollen mill, grist mill, sash and door factories, turning factory, grain elevator, the Mettawas summer resort, fruit drying establishment, the churches, halls, lodge rooms and many other places. It also furnishes the fuel for burning lime, the stone for which is brought here from Pelee Island."

# KOKSILAH QUARRY CO. Ltd.

Incorporated 1890. Capital stock, \$100,000, divided into 1,000 shares of \$100 each.

Trustees:

Joseph Hunter, Peter Dunlevy, Theodore Subbe.

Head Office: Victoria, B.C.

Formed to quarry, dress, ship, sell and otherwise dispose of marble, granite, sandstone and other stone. No report at date.

# KOOTENAY AND COLUMBIA PROSPECTING AND MINING CO., Ltd.

Incorporated 1892. Authorized Capital, \$40,000, in shares of \$100.

#### Directors :

W. A. Allan, Ottawa, Hector McRae, Ottawa, Edward Watts, Ottawa.

Head Office: Hector McRae, 14 Metcalfe Street, Ottawa, Ont.

Formed to carry on a general mining business; to buy and sell and otherwise deal in mines, mining lands and minerals; to prospect and explore for, quarry, develop, work, extract and mine throughout the provinces of the Dominion of Canada, ores and minerals of every kind, etc. Owns fourteen mineral claims in the West Kootenay district, Province of British Columbia, as follows: (1) Toad Mountain Group: comprising the "Buckingham," "Silver Tip" and "Valley of Achor" claims, situate nine miles from the town of Nelson. (2) Kaslo Group: comprising the "Wellington," "Ottawa" and "Bolderwood," situate twelve miles from the settlement of New Denver; and (3) the Johnson Creek Group: situate about 15 miles west of the village of Kaslo, and comprising the "Stanley," "Nip and Tuck" "Morning Glory," "Hidden Treasure" and "Evening Star" claims. The mineral is mainly argentiferous galena. Small force employed on the "Wellington." Equipped only with prospecting plant at date, consisting of Diamond prospecting drill, Kelly's sectional boiler, etc.

## KOOTENAY LAKE REDUCTION CO.

Registered 23rd August, 1892. Authorized Capital, \$250,000, in shares of \$100.

Head Office: Pilot Bay, Kootenay District, B.C.

Formed to carry on the business of mining, milling, smelting, concentrating, reducing and refining gold, silver, copper, lead ores, and other ores and minerals in all its branches at Kootenay Lake, in Kootenay mining district, in British Columbia, and in other mining districts in British Columbia and the United States, and to own, buy, sell and deal in gold, silver, copper, lead ores, and other ores and minerals bullion and refined metals, and to purchase or hire such real estate, and to purchase, own, work and develop such mines, mining claims and mining property as may be necessary and convenient for the transaction of said business, and to buy, sell and own all such machinery, tools and other personal property as is necessary or convenient for see in said business, and to the proper promotion and management thereof.

# KOOTENAY LUMBER AND MINING CO., Ltd.

Incorporated 19th June, 1889. Authorized Capital, \$600, divided into 120 shares of a value of \$5 each.

#### Directors:

C. H. Prescott, C. B. Bellinger, J. W. Smith.

Head Office: Ainsworth, Kootenay District, B.C.

Formed to buy, sell, lease, own, operate and control mines and mining properties within the State of Oregon and the Territories of Washington and Idaho, and also in the Province of British Columbia.

## KOOTENAY MINING AND SMELTING CO.

Registered 23rd August, 1892. Authorized Capital, \$30,000, in shares of \$25.00.

### Head Office: Pilot Bay, Kootenay District, B.C.

Formed to transact the business of mining, milling, and smelting gold, silver, copper, lead ores, and other ores and minerals in all its branches, at Kootenay Lake, in Kootenay Mining District, British Columbia, and in the Territory of Idaho, and in other mining districts of British Columbia and the United States of America; also to purchase, own, work, and develop the mines, mining claims, and mining property known as the "Blue Bell," "Silver King," "Surprise," and "Black Hawk" lodes, located at Kootenay Lake, in Kootenay Mining District, British Columbia; and to purchase, own, work, and develop other mines, mining claims, and mining property at other places; to own, buy and sell, and deal in gold, silver, copper, lead ores, and other ores and minerals; also to obtain, buy, and own the franchise and property of the toll road from Mud Slough to a point on Kootenay River near Bonner's Ferry, Idaho Territory, and to maintain and operate the same; to buy, own, and hire steamboats, and other boats, and to operate the same for the transportation of freight and passengers; to buy, own, and hire, and lease water sites and water privileges; to buy and own, lease, and construct and maintain buildings, roads, bridges, canals, flumes, and other water courses necessary or convenient for the prosecution of said business; to buy and own and hire real estate, machinery, tools and other personal property necessary or convenient for the prosecution of said business; and generally to do all things incidental to said business, and to the proper management thereof.

# KOOTENAY SMELTING AND TRADING SYNDI-CATE, Ltd.

Incorporated 21st February, 1889. Authorized Capital, £40,000, divided into 3,990 ordinary shares of £10 each, and 10 founders' shares of £10 each.

#### Directors :

M. McC. Bruce, Lionel R. C. Boyle | Richard A. Tiessen, Herbert Cecil Pelly.

# Canadian Office: F. Storer Brown, 11 Notre Dame Street, Winnipeg, Man.

Formed to crect smelting works at Revelstoke or Golden City, or other places in the Kootenay district, or elsewhere, on or near the Canadian Pacific Railway, and thereby or otherwise to obtain from the Government of the Dominion of Canada, and any government or municipal authority, or from any company or companies, or person or persons, concessions and grants of lands, rights and privileges for building and other purposes, and all bonuses, whether in the form of land or currency, or partly in land and partly in currency, that may be offered by the Government of the Dominion of Canada, or the Government of British Columbia, and generally to acquire in the said district or elsewhere, estates, properties, rights and privileges of every description. (b). To acquire mining properties and claims, or shares or other interests in such properties or claims, in the said Kootenay district or elsewhere in British Columbia, and to investigate and explore any such properties or claims before acquiring any interest therein, and to develop and work or re-sell and dispose of the same, and to act as agents for procuring and selling concessions, claims, properties and rights of all descriptions in British Columbia, etc., etc.

The company owns 320 acres of land at Revelstoke, in the Kootenay district, Province of British Columbia. The company erected smelting and sampling works in 1889, and is prepared to smelt ores at a stipulated price per ton, or will defray all charges on consignments, and after deducting therefor, pay their cash value, based on the assays obtained. The works are equipped with an excellent plant.

Superintendent: Dr. Campbell, Revelstoke, B.C.

## LAKE GERARD MICA MINING SYSTEM.

Organized 1891. Capital invested at 1st November, 1892, (including purchase of lands, labor, machinery and works) estimated at \$250,000.

#### Owners:

W. R. Elmenhorst, Montreal,

T. J. Watters, Ottawa.

Head Office: Don C. Watters, Manager, 240 Daly Avenue, Ottawa.

Extensively engaged in the production of cut and dressed mica. Operations

confined to the following properties:

\*Lake Gerard Mine\*\*—Situate in 2nd Range of Wakefield, at a point 21 miles by road from the works at Ottawa. 45 persons employed. Average monthly output in 1892, 75 tons. C. C. Symonds, Superintendent. Equipped with 35 and 55 h.p. boilers, Ingersoll compressor and drills, Cameron and Northey pumps, and suitable building accommodation.

Nellie and Blanche Mine-Situate 10th Range, Township of Hull, County of Ottawa, 11 miles by road from city of Ottawa. 40 persons employed. Average monthly output in 1892, about 50 tons. Equipped with two 35 h.p. boilers, Rand and Ingersoll steam drills, hoisting engine, derricks and suitable buildings.

Horshoe Mine--Situate in Township of Hull, 20 miles by road from city of

Ottawa. 30 persons employed.

Cutting and Dressing Works-Besserer Street, Ottawa; building, 40 x 70; equipped with nine cutting presses; operated by 9 h.p. dynamo; about 70 persons employed. C. Guertin, Superintendent,

## LA PRAIRIE PRESSED BRICK AND TERRA COTTA CO.

Registered 8th September, 1892. Authorized Capital, \$150,000, in 1,500 shares of \$100.

#### Directors :

Hugh Cameron, Toronto, A. D. Taylor, Montreal,

Dr. T. A. Brisson, La Paririe, Wm. Johnston, Montreal, T. H. Rothwell, Goderich.

Head Office: Laprairie, Que.

Formed to manufacture bricks, tiles and all other articles made from clay or shale, etc.

# LAKE LODE MINING CO.

Incorporated December, 1886, under laws of the State of Maine, U.S.A. Capital, \$75,000, fully subscribed and paid up.

#### Directors:

Henry Sawyer, President, Boston, Mass.

J. B. Spalding, Boston, Mass., L. L. Wadsworth, Boston, Mass., L. L. Tuttle, Boston, Mass., Alvin Clarke, Boston, Mass,

# Head Office: J. B. Spalding, Secretary-Treasurer, 27 Broad Street, Boston, Mass.

This company holds 175 gold areas under lease from the Government of Nova Scotia, situate in the district of Caribou. Little or no gold was produced in 1891, there being but a small force employed keeping pits clear of water. Official returns of the yield from this property are: 1887, 712 oz. 4 dwt. 9 grs. from 974 tons rock crushed; 1888, 674 oz. 14 dwt. 22 grs. from 755 tons rock crushed; 1889, 567 oz. 8 dwt. from 959 tons rock crushed; no crushing done in 1890-91-92. Work reported to be resumed in 1893.

Superintendent: L. L. Wadsworth, Caribou Gold Mines, Caribou, N.S.

# LAKE TAMAGOMING PIONEER CO., Ltd.

Incorporated 1891. Authorized Capital, \$500,000, in shares of \$100.

#### Directors:

W. B. McMurrich, President,

E. Wragge, A. Nairn, R. Jaffray, William Hendrie.

# Head Office: Julius Mills, Acting Secretary, 11, 12, 13 Toronto Chambers, Toronto Street, Toronto.

Formed for the purpose of dealing in timber lands, erecting saw mills, dealing in mining lands, operating mines, etc. It is understood that the company purpose prospecting and purchasing along the line of the Nipissing and James Bay railway, in the vicinity of Lake Tamagoming, Province of Ontario.

# LAKE VIEW MINING CO., Ltd.

Incorporated under the laws of Nova Scotia, 17th April, 1889. Capital Stock, \$500,000, in shares of \$100 each.

#### Directors:

Frank B. Allen, President, Newark, N.J.

Wm. Linn Allen, Newark, N.J., J. C. McDonald, Newark, N.J.,

Thos. W. Crooks, Newark, N.J. Edward P. Ward, Newark, N.J.

### Head Office: Wm. Linn Allen, 802 Broad Street, Newark, N.J.

This company holds 121 gold areas under lease from the Government of Nov Scotia. The mine is situated at Waverley, Halifax county, N.S., and is well equipped, with excellent accommodation for the miners, and has a first-class working plant, including engine and shaft house, boiler house, blacksmiths' shops, office, magazine, compressor house, 20-stamp quartz mill, frue-vanner house, laboratory, etc. Up to the 30th July, 1890, the main shaft had been sunk to a depth of 360 ft., and 2,700 ft. of levels driven. The yield officially reported for the year 1890 gave 349 oz. 15 dwt. of gold from 3041 tons of rock crushed. There were no returns in 1891-92.

Mine Superintendent: A. A. Hayward, Waverley, Halifax County, N.S.

# LANARK CONSOLIDATED MINING AND SMELT-ING CO., Ltd.

Incorporated 1891. Authorized Capital, \$200,000, in 8,000 shares of \$25, of which at date 8,000 shares have been subscribed.

#### Directors:

Thomas Earle, M.P.,
W. J. Goepel, | F. S. Barnard, M.P.
N. P. Snowdon.

Head Office: G. A. Sargison, 48 Langley Street, Victoria, B.C.

Formed to acquire the rights and interests of the Selkirk Mining and Smelting Co., Ltd., in and to the Lanark mine, the Sutton mine, the Red Fox, the Isabella, the Dorothy and the Sprague mining claims, and all and every the other real and personal property of the said Selkirk Mining and Smelting Co. lying at or near the town of Illecillewaet, West Kootenay district, Province of British Columbia, for the sum of \$120,000, to be paid for in fully paid shares of the company. The principal mine upon which somewhat extensive work has been done is situate about four miles from the town of Illecillewaet. About 2,000 tons of ore raised to date. Shipments of argentiferous galena reported to have yielded a profit of \$65 per ton. Small force employed in 1891 and 1892 in work of development. Value of machinery plant (estimated) \$10,000; buildings, \$5,000.

# LAURA HYDRAULIC MINING CO., Ltd.

Incorporated 6th June, 1889. Authorized Capital \$20,000, divided into 20,000 shares of \$1 each.

#### Directors:

John Grant. Morris Moss, Alex. Gilmour.

Head Office: Victoria, B. C.

Formed for the mining of gravel, sand and quartz for precious metals in the Province of British Columbia, the acquisition, by purchase or otherwise, of a sawmill and premises ct Rock Creek, district of Yale, British Columbia, etc.

# LAURIER MINING CO.

Registered in October, 1889. Capital \$25,000.

#### Directors:

Hon. W. Laurier, M.P.,
J. Lavergne, M.P.,
L. Lavergne, N.P.,
T. Baril.

Head Office: J. Lavergne, Secretary, Arthabaskaville, Que.

Formed to acquire and work asbestos and other mineral lands in the Province of Quebec. The company owns a small asbestos property adjoining the mines of the

Anglo-Canadian Asbestos Company, and the mine formerly owned by Johnson and Loomis, in the district of Black Lake; also properties in the townships of Chester, Tingwick and Ham, all in the Eastern Townships of the Province of Quebec. No work done in 1892.

# LeROI MINING AND SMELTING CO., Ltd.

Incorporated 1891. Authorized Capital, \$150,000.

Head Office: Edwin J. Kelly, Trail, B.C.

Formed to acquire and work mineral lands in the Province of British Columbia, and particularly the LeRoi mineral claim, situate on the left slope of the north fork of Trail Creek about five miles west of the Columbia River. Three shifts working in the winter of 1891-92. At last report a shaft to depth of 82 ft. had been sunk and a tunnel driven 130 ft. The returns from a ten ton shipment (argentiferous galena) averaged \$86 per ton.

## LEEDS COPPER CO.

Registered 16th January, 1891, to acquire the undertaking of the Excelsior Copper Company, at Harvey Hill, West Broughton, Que. Authorized Capital £450,000 stg., in 450,000 shares of £1 each. Shareholders in the Excelsior company are entitled to one share in this company credited with 18s. 6d. per share as paid, in exchange for each share held, subject to a payment of 3d. per share upon application.

#### Directors :

J. Armitage, M.P., Chairman,

R. Brown, R. P. Gould, George Bathison, London.

Head Office: C. Harrison Smith, Secretary, 19 Broad St. Avenue, London, E.C.

Formed to take over the Excelsior copper mines, and the property formerly owned and operated by the Excelsior Copper Co. at West Broughton, Que., containing in all 4,100 acres, of which 2,800 acres are freehold, and 1,300 acres of mining rights held in perpetuity from the Government. The following are the present depths of the various workings at the mines: "Fanny Eliza" shaft, 1,053 ft.; "American," 240 ft.; "Sayles," 240 ft.; "Whitburn," 230 ft.; "Kent," 168 ft.; "No. 2," 138 ft." "Douglas," 86 ft.; "No. 1," 82 ft.; "Harvey Hill," 70 ft.; "Fremont," 60 ft.; "Poulin," 32 ft.; "McGee" or "Hill," 23 ft.; "Centre" 22 ft. Acit extended into the hill 1,400 feet. Average men and boys employed on the books of the company, (May, 1891), 100. Mines well equipped with necessary pumping and winding engines at four shafts. Engine equipment includes: 6 steam engines, one 20 h.p., one 60 h.p., the other four from 10 to 20 h.p., with complete boiler power to drive same; one eight drill air compressor, and a complete plant to treat 100 tons of ore daily, including rolls, crushers, two stamp mills, automatic jigs, separators, buddles, etc.; also one Herreshoff water jacket smelting furnace with all necessary equipment,

## LILLOOET HYDRAULIC MINING CO., Ltd.

Incorporated 21st August, 1889. Authorized Capital, \$20,000, divided into eight shares of a value of \$2,500 each, of which to 1st September, 1890, all of which had been subscribed.

#### Directors :

A. McDonald,

Wm. Tietgen,

W. Collier.

Head Office: Lillooet, B.C.

Formed to acquire and work alluvial deposits in the Province of British Columbia. The company owns 160 acres, situate on the right bank of the Fraser River, at a point in the immediate vicinity of the town of Lillooet, B.C. Six men employed. Up to 22nd October, 1892, the quantity of gold taken out amounted to 1,040 ounces, of a value of \$16,640. Value of hydraulic pipe and monitor flumes, buildings, etc., estimated at \$2,000. Adjoining the company's lease, but on a bench 200 feet higher, is a flat of 320 acres of alluvial gold bearing gravel for which the company hold a Crown grant and for which \$4,000 was paid.

Superintendent: A. McT nald, Lillooet, B.C.

### LITTLE RAPIDS MINING CO.

A private company consisting of the following

W. A. Allan, Victoria Chambers, Ottawa, Ont. Major W. Holbech, Burnham House, Oxford, Eng.

Head Office: Victoria Chambers, Wellington Street, Ottawa, Ont.

The company owns some 600 acres of phosphate lands, in the 1st range of Portland East, in the County of Ottawa, Province of Quebec, and is the owner of the Little Rapids phosphate mines, situate at Little Rapids, on the left bank of the Lievres River, in the range, township and county aforesaid. Main shafts 210 feet and 190 feet respectively; tramways 1/8 of a mile from mines to wharf, narrow gauge, The working plant includes a Rand compressor, 3 Ingersoll and I Rand drills, winding engine, 3 boilers, Knowles pumps and other machinery plant. Well equipped with suitable accommodation for a large force of miners. A small force employed.

# LONDONDERRY IRON CO., Ltd.

Incorporated 1887 under special charter from the Federal Government. Capital Stock: Preferred, \$400,000; Ordinary, \$600,000.

#### Directors:

Lord Mount Stephen, Montreal, Sir Charles Tennant, Glasgow,

A. S. McClelland, Hon, D. McInnes, Hamilton, Ont., R. McD. Paterson, Montreal,

A. T. Paterson, Montreal, John Turnbull,

Head Office: James Phymister, Secretary, 35 St. Francois-Xavier Street, Montreal.

Formed to acquire the property, mines, telegraph lines, machinery, plant, materials and other assets of the Steel Company of Canada, Limited, for the sum of three hundred thousand dollars of preferential shares, and such amount, not exceeding four hundred thousand dollars of ordinary shares, to be used in paying off the bondholders and ordinary creditors of that company, as may be necessary for that purpose, together with such undertaking for the payment of the indebtedness incurred by the liquidator of the said Steel Company of Canada, and such minor arrangements as to details as may be finally agreed upon by the company and the liquidator of the said Steel Company of Canada, with the authority of the proper court; and, upon the completion of the arrangements for such acquisition, to issue as paid-up shares such preferred and ordinary shares as shall be required for the performance of the obligations to be assumed by the company; and as a means of providing for the expense of completing the said arrangements and of procuring the means of carrying out the same, of remunerating divers agents and others who have been engaged in negotiating the same in Canada and in England, and generally of relieving the company from all liability in respect of any and all preliminary proceedings and arrangements, the company is authorized to make and use a further issue of paid-up ordinary shares, not exceeding in all the sum of \$80,000; also to construct and operate such other roads and additions to the said railway, tramway, and telegraph line, in connection with the said mines and properties, or the rights they may have acquired, as are needed for their business; also to acquire, charter and operate vessels, steamers and other suitable craft for the transportation of the products of their business to ports in Canada or to any foreign port or ports. Annual meeting held on the second Wednesday of each year, at which the affairs of the company are submitted to the 31st December preceding. Dividends at the rate of 6 per cent. on the preferred stock have been paid for the years 1889 and 1890, dividends payable 1st March each year. The company's property covers about 36,000 acres freehold. Machinery, plant, etc., valued at \$150-000. Mining has been carried on since 1849. A charcoal furnace was erected in 1853, which was in blast at short intervals for some years. The kilns in which the carbonate ores (a mixture of sider-opelsite and ankerite) are calcined, are a modification of the gas roasting furnace first introduced by Westmann in Sweden. The total height of kiln from floor to charging door is 28 ft; diameter at top 13 ft.; diameter at base 18 ft. In the centre is a circular brick wall 13 inches thick, enclosing an air space 36 inches in diameter. This opens at the top into the chimney and assists in drawing the gases and products of combustion, laterally through the ore by twelve ports 12" x 2½", situated a little above the line of gas ports. The gas ports are 16 in number, and in front are 10" x 8", but flare back so that in the interior there is but a point of fire brick 3" wide separating them. This is divided by a fire-brick partition so as to give a more uniform distribution of gas and flame. The gas is admitted by a double opening in bottom of port, covered by a loose plate of cast iron, which can be readily moved so as to regulate admission of gas. Formerly gas was made in producers, but now waste gas from blast furnace is brought over in wrought iron pipes 18" in diameter, and distributed around the kiln by a cast iron pipe, containing openings for cleaning and removing dust carried over in gas current. The carbonate ores are used not alone for the iron contained, but also on account of their earthy constituents, which form a very desirable flux. The raw ore, when charged into the kiln, contains on an average about 23% metallic iron, and when thoroughly calcined carries about 33% after carbonic acid (CO2) has been expelled. Under normal conditions, each kiln can treat daily (24 hours) 60 tons of raw ore, but over 80 tons have been put through and perfectly calcined when good gas was employed. Two men are employed per shift on each kiln, one charging on platform and one attending to gas and drawing ore. The ore is wheeled direct to the scales and is charged into the furnace whilst still hot. The blast furnace was rebuilt in 1890, and in April of that year was blown in. It is of the ordinary type, having a height of 75 ft.; bosh 18 ft.; diameter of hearth 9 ft.; diameter at stock line 14 ft.; and of bell, 10 ft. 6 in. It is blown with 7 tuyeres, 41/2" diameter. The gas down-take is 4' 6" in diameter, and the dust

#### LONDONDERRY IRON CO.—Continued.

catcher is a circular iron chamber 25 ft. high by 10 ft. diameter. Inside it has two diaphragms, between which the gas passes downwards and then rises up behind these diaphragms to a gas conductor which on one side leads to boilers and kilns and on the other to the hot blast stoves. The gas in its travel through the dust-catcher deposits a large amount of dust, which enables the stoves to run for nine months without cleaning, instead of for three months, as was the case before its introduction. The bell of furnace is also novel. Instead of being a plain cone, the periphery is indented—that is a space 8" wide alternates with a plate 12" wide, which enables a more regular distribution of the fine and coarse ore to be made. Although the bell is 2 ft. larger in diameter than the hopper it was put in without removing it. The bell was cast in two pieces, that is, a section was cut off by an interposed slip, and after main portion had been swung into place, the cut out portion was replaced and the two bolted together by raised flanges on upper side.

East Mines—Within easy distance of works and connected by railway; 36 persons employed 1892; average monthly output about 19,000 tons; ores worked, spathic and brown hematite; ore bed 20 ft., opened by shaft 120 ft. and adit ievel. Francis Park, Superintendent. Equipped with two boilers aggregating 37 h.p., three winding

engines, Ingersoll steam drills, etc.

West Mines—Opened by three shafts, 325 ft., 285 ft. and 160 ft. deep; ores worked red hematite and spathic; ore bed averages 15 ft.; monthly output 1,400 tons; 75 persons employed. R. Boutelier, Superintendent. Equipped with two boilers, one winding engine (Copeland & Bacon) 12 in. stroke, 3 ft. drum, Cameron pumps, &c.

Lanark Lime Quarry—Situated near New Brookfield, Colchester County. Weekly output averages 300 tons; 12 persons employed. F. Park, Superintendent. Equipped with one pair engines, 8 in. cyl. 12 in. stroke, single drum, one steam and

four plunger pumps, &c.

The following statistics have been completed from returns kindly furnished by the secretary:

PIG	IRON.
1 10	THOI1.

1889—1 furnace in blast 1890—1 " " 1891—1 " " –	Pig Iron Manufactured. Short Tons.			Value at Furnace.		
	1889.	1890.	1891.	1889.	1890.	1891.
Total pig iron made Total ore charged Total fuel charged—	21,289 54,161	18,382	20,840 53,649	\$383,202 97,807	\$330,876 98,400	\$297,728 112,744
Coke	33,289 3,044	32,800	30,626 2,170	94,791 6,525	98,400 5,600	98,402 2,868
Total flux Charged Average men employed	19,922 80	17,808 80	10,098	19,709	17,500	10,268

NOTE. -In 1891 furnace not in operation from 8th March to 23th April.

ROLLING MILLS AND FORGES.

1889 Four re-heating 1890 furnaces.		anufacture		V	alue at M	ill.
1891 ) Three trains rolls	1889.	1890.	1891.	1889.	1890.	1891.
Iron, all sorts made Puddled bars consumed	7,284	7,266	2,651	\$273,150	\$270,000	\$112,667
at works	4,882	6,657	2,580	158,665	178,000	75,090
consumed at works	4,511	3,022	823	87,834	57,600	14,106
Total fuel consumed	5,792	6,053	2,285		12,241	4,209
Average men employed	100	100	160			

Note.—Rolling mill shut down from 30th August to 31st December, 1891.

IRON AND STEEL WORKS.

Six double puddling	Quanti	ity—Short	Tons.	, Va	ilue at Wor	rks.
furnaces in fire, and one single.	1889.	1890.	1891.	1889.	1890.	1891.
Production of iron Consumption of pig Consumption of iron	7,479 8,073	7,181 7,889	2,769 3,396	\$243,060 145,314	\$218,430	\$83,070 48,385
ore Consumption of fuel	3,031	3,779 10,663	1,957 5,232	6,090 20,200	9,140 24,170	4,767 10,560

## RETURNS FOR YEAR 1892—PIG IRON.

One furnace in blast.	Manufactured.  Short Tons.	Value at Furnace.
	1892.	1892.
Total Pig Iron made Total ore charged Total fuel charged—	28,052 64,430	\$363,173.52 167,106.30
Coke	41,006 1,740	127,620.86 1,797.30
Total flux charged	14,907 279	13,709.83

### LONDONDERRY IRON CO.-Continued.

#### IRON AND STEEL WORKS.

Six double puddling furnaces	Quantity—Short Tons.	Value at Works.
in fire, one single:—	1892.	1892.
Production of iron	2,667. I 2,879.15 1,485. O 4,367.16	55,365.19 31,058.95 3.413.77 8,586.26

85 men employed at works. Working only from 16th March to 3rd September during 1892.

General Manager: R. G. Leckie, Londonderry Iron Co., Londonderry, N.S.

# LOW PHOSPHORUS ORES PROPERTIES CO. OF ONTARIO, Ltd.

Incorporated 1892. Authorized Capital, \$350,000, in 3,500 shares of \$100.

Directors:

Fredk. T. Jones, New York.

Dr. Colin McDougall, New York, C. W. Gleason, Passaic, N.Y., Robert Fife, Brooklyn, T. D. Ledyard, Toronto.

Head Office: T. D. Ledyard, 56 Colborne Street, Toronto.

The operations of this company are to be carried on in the counties of Haliburton and Peterborough, and elsewhere in the Province of Ontario.

# LOW POINT, BARRALOIS AND LINGAN MINING CO., Ltd.

Incorporated 9th March, 1883, under an Act of the Legislature of Nova Scotia. Authorized Capital, \$600,000, in shares of \$100 (with power to increase it to \$1,000,000), of which \$509,100 has been issued and paid up in full. Of this amount \$200,000 is in deferred shares (allotted in part payment of the properties), but from January 1st, 1889, these were entitled to rank equally with the other shares. The vendors guaranteed that the net profits of 1884-5 should be sufficient to pay dividends of 5 per cent. per annum. The guaranteed dividends were paid; for 1886 there was no distribution; for 1887, 5 per cent. was paid on the ordinary shares other than those (\$229,700) held by the General Mining Association, that company foregoing their dividend rights; for 1888, 5 per cent. was paid on the ordinary shares held publicly, and 3½ per cent on the ordinary shares held by the General Mining Association; for 1889, 5 per cent. was paid on the ordinary shares held publicly, and 2½ per cent. on the ordinary and deferred shares held by the General Mining Association; and for 1890, there was no dividend on any of the shares.

#### Canadian Board:

W. J. Stairs, Halifax, N.S.

R. P. Starr, St. John, N.B., Thos. E. Kenny, Halifax, N.S. L. M. Smith, Halifax, N.S. Geo. E. Francklyn, Halifax, N.S.

#### Head Office:

E. E. Bigge, Secretary, Bloomfield House, London Wall, London, E.C.

### CANADIAN OFFICE:

G. E. Francklyn, Secretary, 74 Bedford Row, Halifax, N.S.

Formed to acquire and work certain coal mining properties on lease from the General Mining Association, of which some 27 miles of areas are situate on the Island of Cape Breton, in the Province of Nova Scotia.

Victoria Colliery-Situate at Low Point, on the south side of Sydney Harbor; 272 persons employed in 1891. Average yearly production, about 100,000 tons. John Weir, Underground Manager.

Ross Seam-6 ft. 7 in. worked; dip averages 25°; length slope 1,740 ft. Composition of coal (analysis by E. Gilpin, jr., F.G.S.);—

S	low Coking.	Fast Coking
Moisture Vol. comb, matter Fixed Carbon Ash	.75 26.85 68.13 4.27	75 32.13 62.85
41011	100.00	4.52
Sulphur Theoretical evaporative power	1.286 9.3	8.6

System of working-Pillar and bord; bords 18 ft. wide.

Ventilation-Murphy fan, 6 ft. dia. Lamps-Muesler and naked lights.

Hoisting engines-One horizontal engine, having two cylinders, each 22 in. dia. by 4 ft. stroke; drum 7 ft dia.

Pumps—One forcing pump, cyl. 18 in. dia. by 4 ft. stroke; pump dia., 8 in.; one Knowles cyl. 12 in. dia. by 1 ft. 3 in. stroke.

Boilers—Five cylindrical egg-end, 30 ft. long, and one multitubular.

Screens--Four, each 5 ft. wide by 20 ft. long.

There are also two locomotives and 120 waggons.

Coal	sales	1889		 						,			91,121	tons
66	66	1890											77,370	66
66	66	1891											94,744	
66	66	1892											107,312	

General Manager: R. H. Brown, Sydney Mines, Cape Breton, N.S.

Robert Robson, Low Point, C.B., Resident Engineer:

# LYNDHURST LEAD MINING CO. OF ONTARIO.

Incorporated 1891. Authorized Capital, \$100,000, in shares of \$1.00.

#### Directors:

J. B. Perkins, | A. W. Petrikin, A. A. Clough.

Head Office: H. L. Barker, Managing Director, Lyndhurst, Ont.

Formed for the purpose of exploring and mining in the county of Leeds, Province of Ontario. The property owned at date is situated on Lot III, township of Lansdowne, county of Leeds, six miles from the line of the B. and W. Railway and twelve miles from the main line of the Grand Trunk Railway. The ore is an argentiferous galena containing on analysis 72% lead and 3% silver. Some work was done with a small force in 1890, two shafts to a depth of 45 feet being sunk and a tunnel driven to connect with the vein, but owing to bad health of Mr. Barker work was stopped and the present company formed. Operations are to be resumed in the spring of 1893. Value of machinery, which includes a small furnace of a 3½ tons capacity per diem, \$2,500.

# MABOU GYPSUM CO., Ltd.

Incorporated by Act of the Nova Scotia Legislature, 19th May, 1891. Authorized Capital, \$25,000, in 250 shares of \$100 each, with power to increase it to \$100,000.

#### Directors:

C. L. Snow, President,

Lewis McKeen, | James Hudson.

Head Office: Lewis McKeen, Sec.-Treasurer, Mabou Harbor, Cape Breton, N.S.

This company owns and operates the Converse gypsum quarries, the Florence plaster mills, and the Mabou coal mines, situate at Mabou Harbor, Cape Breton county, Province of Nova Scotia. 50 persons employed. Estimated value of machinery and buildings, \$13,000. The production to 31st December, 1891, was stated as follows: gypsum, 3,000 tons; ground plaster, 600 tons; coal, 1,000 tons. Writing under date of 18th January, 1892, one of the officers of the company says: "We have been about a year at work developing our properties and have expended to date about \$32,000. Our gypsum lies in three distinct deposits: the first at the mouth of Mabou River, containing five quarries and a steam mill of a daily capacity of 15 tons. These are known as the "Converse." The second—the "Rankin"—lies on the Gulf shore about three miles from the "Converse." The hird, consisting of six quarries, and known as the "McDonald," lies about one mile and a half from the "Rankin." Our coal properties cover two square miles on the Gulf shore near the Rankin quarries, known as the Mabou coal areas, and also five square miles adjacent thereto, known as the Snow area; seams 8 ft. 3 in., 13 ft. and 17 ft.

Superintendent: James Hudson, M.E., Mabou Harbor, C.B.

# MacLAURIN PHOSPHATE MINING SYNDICATE, Ltd.

Registered 30th November, 1889. Authorized Capital, £20,000 stg., divided into 20,000 shares of £1. Shares taken, 150. Amount per share called up 10s. Number shareholders at date of last return, 15.

#### Directors:

Wm. Howard Smith, Chairman,

G. Washington Charlwood, William Adams,

Benjamin Hills, C. H. Hoare.

A. Hunter & Co., 4 Fenchurch Avenue, London, E.C., Agents in the United Kingdom.

Messrs. Lomer & Co., Custom House Chambers, Custom House Square, Montreal Que.

Formed to acquire and work 1,800 acres of freehold lands, situate in the district of East Templeton, county of Ottawa, Province of Quebec. Estmated value of machinery plant, \$5,000.

# MacNAUGHTON GOLD MINING CO.

Incorporated 1891. Authorized Capital, \$16,000, in shares of \$1.

#### Directors :

A. C. Blair,

Robert MacNaughton, J. Gordon Forbes, A. Wishart, A. McDonald.

Head Office: J. Gordon Forbes, Q.C., St. John, N.B.

Formed to mine, mill and develop gold mining on the properties owned by the company, of which 780 acres are held on lease from the Government at Seal Harbor, in the county of Guysborough, Province of Nova Scotia. 16 men employed. 15 stamp mill, hoisting, pumping, and other machinery.

Superintendent: Robert MacNaughton, Isaac's Harbor, Guysborough County, N.S.

# MALASPINA RED GRANITE QUARRY CO.

Incorporated 1889. Authorized Capital, \$10,000, in 20 shares of a value of \$500 each.

#### Directors:

J. H. Please, President,

E. Pinbury, J. Ganner, L. Manson, Major Doromé

#### MALASPINA RED GRANITE QUARRY CO.—Continued.

Head Office: W. H. Morton, Secretary, Nanaimo, B.C.

Owns a granite quarry, located on a property containing 360 acres; but no work done at last report.

## MATTAWA MINING AND SMELTING CO.

Incorporated 1891. Authorized Capital, \$300,000.

#### Directors:

B. W. Chapin, Fresident,

W. L. Turner, Vice-President,

E. Coffin, Secretary-Treasurer.

## Head Office: E. Coffin, Secretary-Treasurer, 102 Broadway, New York.

Formed to acquire and work certain mines of silver lead ore a Baie-de-Pères, in the County of Pontiac, Province of Quebec. The company owns the Temiscamingue galena mine, situate on the east side of lake Temiscamingue, in the north part of the County of Pontiac, Province of Quebec. The property consists of the following parts of lots in the 1st range of the township of Duhamel, formerly owned by George Goodwin, contractor; George P. Brophy, C.E., and E. V. Wright, lumberman, all of Ottawa, Ont.

The	broken	front	of lot	56 in	1st range,	Duhamel	-48	acres
	66	66	lot	57	"	66	48	66
	66	66	lot	58	66	66	41	66
	6.6	6.6	lot	~	6.6	66	51	66
	66	66		60	66	66	83	66
	66	6.6	lot	61	66	6.6	108	66
	66	66	lot	62	66	66	100	66
The	foresho	ore of	f lot	62	66	66	48	66

In all..... 527 acres.

In the spring of 1891 the mine was equipped with plant, and works were established for the treatment of the ore, but after some months' work operations were suspended, for reasons not stated, and have not since been resumed.

## McGREGOR LAKE PHOSPHATE AND MINING CO.

Incorporated 1891. Authorized Capital, \$60,000, in 600 shares of a value of \$100 each.

#### Directors:

James Williamson, Montreal, Que., G. R. Smith, Buckingham, Que., J. C. Smeaton, Montreal, Que.

#### Head Office: 204 St. James Street, Montreal, Que.

Formed to acquire and work phosphate and other mineral lands in the Dominion of Canada. The company owns lots 14A, in the 9th range; lot 14 in the 10th range, and lot 25 in the 13th range of Templeton, County of Ottawa, Province of Quebec, containing in all about 400 acres. Twenty-five men employed during four months in 1891, opening up the property, constructing roads, etc.

# McMILLAN, KITTREDGE & CO.

Organized 1st May, 1886. Capital, \$36,000.

#### Partners:

William Stevenson,

George Sanson, N. Rainsberry, James McMillan, H. Kittredge.

Head Office: James McMillan, Managing Partner, Petrolia, Ont.

This company carries on business as producers and refiners of petroleum. Eight wells, average depth, 460 feet; daily product of the whole, eight barrels. Average yearly turnout of crude oil, 2,400 barrels; average yearly turnout of refined oil, 18,000 barrels. Employed at works, twelve men. Estimated value of machinery plant at wells and works, \$36,000. The company's manufactures include machine, cylinder and engine oils, illuminating oils, also benzine and gasoline prepared by a patented process. The company also operates the Lambton Oil Works at Petrolia, and the Stratford Oil Works at Stratford, all in the Province of Ontario.

## MEMPHREMAGOG MINING CO.

Incorporated in 1889. Capital, \$50,000, divided into 500 shares of \$100 each

#### Directors :

President: C. C. Smith, Newport, Vt.,

Geo. E. Smith, Waterloo, Que., Thos. Bell, Magog, Que.,

Que., Lyman Libby, Dillinton, Que., T. A. Knowlton, Waterloo, Que. John Eade, Eastman, Que.,

Head Office: Thos. Bell, Secretary, Eastman, Que.,

Formed to acquire and work mineral lands in the townships of Potton and Bolton, in the county of Brome, in the Province of Quebec. The company owns some 150 acres in the township of Potton, upon which development work was begun in 1889; about 2,000 tons of copper were estimated to have been raised in 1889. In 1891, a small force was employed. The company will erect a smelting plant, but until this is done very little ore will be mined.

# MILNE, COUTTS AND CO.

Not Incorporated.

#### Partners:

A. Milne, W. Coutts,

J. D. Chipman, J. T. Whitlock, C. Johnson, Jr.

Head Office: A. Milne, St. George, N.B.

This company purchased on 5th March, 1885, the land, plant, quarries and other property formerly owned and operated by the Bay of Fundy Red Granite Co.

#### MILNE, COUTTS & CO.-Continued.

The land owned by the company is an area about sixteen hundred acres. The following description of it is from the official report made by B. C. Kenway, Esq., C.E.:

"The nature of the ground is generally rocky, and consists nearly entirely of red granite ledges and hills, with a few spurs of ordinary trap-rock, separated from one another by narrow valleys of a rich loamy soil, in almost every case traversed by streams and covered by a luxuriant growth of beech, birch, pine, hemlock and spruce, together with some cedar. The deciduous trees predominate, and the timber is generally small, averaging seven inches to fourteen inches in diameter.

"It is utterly impossible to estimate the quantity of first-rate merchantable red granite contained within the limits of the land ceded to the company. There are hundreds of ledges, the outcrops of which represent from 5,000 tons to 100,000 tons each, while as to Gray's Mountain, which I estimate at 700 feet above the lake, being half a mile long and a quarter of a mile broad, and in Granite Mountain estimated at 600 feet above the lake, one mile long and three-eights of a mile wide, you will easily credit me when I say that the mind can hardly conceive the immensity of their contents, and an estimate would be merely a useless piling up of figures.

"I may note for your information, that the granite on the land ceded to the company is perfectly free, so far as I have been able to see, from those spots and veins which occasionally disfigure the Peterhead (Scotch) granite, and that, generally speaking, the ledgest appear to be perfectly homogeneous or to lie in large rectangular slabs and blocks, generally inclined at an angle of about 30° from the north towards

the horizon.

"In only three instances when making experimental blasts (of which nearly a

hundred have been put in), have we met with seamy stone.

"There are also deposits of good quartz sand, suitable for grinding, and consisting of disintegrated granite in the shape of some twenty sandy beaches at intervals all round the lake, and extending an unknown distance under water into the lake.

"The quarries (now in active operation) are situated about three miles from the Easy access to them is obtained by the turnpike road, which passes directly in front of the western quarries, and connects with a road leading to the other quarries. In addition to the road there is a navigable river (Maguadavie) within an eighth of a mile of the western quarry, which is also the outlet for the waters of the lake. The main portion of the company's property borders the lake.

"On the north bank of the river, and adjacent to the road, the company has built a wharf with the necessary derricks, etc., from which the granite for the works at the town is loaded in boats constructed for the purpose, towed down the river to the

dock at the company's works.

"The works are situated a short distance from the main street of the the town on the eastern bank of the river, immediately over the falls (from which is derived the motive power), and cover an area of over an acre. The workshops form a quadrangle, divided into sections as follows: 1st the polishing shop; 2nd the granite cutting shop; 3rd blacksmith, machine and pattern shops; 4th offices, etc. The inner area of the quadrangle is covered by a large "traveller," that is used for carrying the granite from the cutting to the polishing shop, and for loading and unloading the granite as it arrives from the quarries, and when completed for shipment.

"The workshops are 30 feet in height (one story). The polishing shop has shafting extending through its entire length, supported by transverse beams upheld by 18 inch square posts, sunk eight feet in the ground, resting on granite blocks.

"The machinery was imported from Scotland, and has all the late in provements; it consists of two carriage of car machines (the capacity of these machines for polishing is very great), four pendulums, one boring machine, four lathes, etc., etc. In addition to these machines, the company have contracted to duplicate all of them and extend the shops to receive them. The present machinery will polish over 200 superficial feet

per day, exclusive af mouldings.

"The motive power is derived from the adjacent falls, the shafting extending from the shops to a flume built from the lower level of the falls to level of river, and is 10 feet square by 30 feet deep. The water is conveyed to the flume by a Penstock, a Leffell turbine wheel (48 inches diameter) at the bottom of the flume, giving a motive power equal to 200 horses, sufficient to drive four times the quantity (at present employed) of machinery, and can be used night and day throughout the entire year.

# MILTON PRESSED BRICK AND SEWER PIPE CO., Ltd.

Incorporated 7th Jan., 1891. Authorized Capital Stock, \$50,000, divided into fifty shares of \$1,000 each.

#### Directors:

Dr. David Robertson, President,

John S. McCannell, William Booth, George William Booth, John Cudmore.

Head Office: J. S. McCannell, Sec.-Treasurer, Milton, Ont.

Clay beds and works are situated on the main line of the Canadian Pacific Railway, near Milton, in the County of Halton, Province of Ontario. 25 persons employed. The machinery is in a large brick building 40 x 50, and the four kilns, with a capacity of over 700,000 brick, are enclosed in a shed 50 x 260. The brick press has a capacity of 20,000 brick in 10 hours. On the fancy press all kinds of ornamental brick are made. On the property there is a large quarry of fine freestone, near to the siding; also an abundance of limestone. Machinery, plant and buildings estimated at \$50,000.

## MINERVA MINING CO.

#### Owners:

Benj. Raper, James Raper, Alfred Raper, Elijah Priest, C.E.

Head Office: Elijah Priest, C.E., Nanaimo, B.C.

This company's property contains four mineral claims, two 1500' x 1500', and two 1500' x 600', carrying gold, silver and copper; also 160 acres containing a promising deposit of black and white streaked marbles. Only development work has been done to date a small force being employed.

# MINNEAPOLIS MINERAL LAND CO.

Incorporated under the laws of the State of Minnesota, 7th July, 1891. Authorized Capital, \$50,000, in 5,000 shares of \$10 each.

#### Directors:

J. S. Lane,
J. J. Best,
Otis Jones
E. N. Best,
Otis Jones
J. S. Lane,
J. J. Best,
Moses McKinney,
A. T. Irving,
J. T. Wiman.

E. J. Edwards, J. F. Calhoun, C. E. Brewston,

Head Office : E. N. Best, Secretary, New York Life Building, Minneapolis, Minn.

This company owns two silver claims, covering 421 acres in the Thunder Bay district, Province of Ontario. Only exploratory work done to date,

# MINNESOTA AND LAKE MANITOU GOLD AND SILVER MINING CO.

Incorporated under the laws of Minnesota, 11th August, 1884. Authorized Capital, \$200,000.

#### Directors:

T. Kundson, President,

George Camden, F. Bedard,

J. M. Danelz, T. J. Bergeron, T. F. Young, Aug. Morden,

Head Office: Anthon Arneson, Benson, Minn.

Formed to own and work gold and silver properties at Manitou Lake, in the district of Keewatin, Province of Ontario. Not in operation 1892.

## MOTR GRANITE CO.

Incorporated 1891. Authorized Capital, \$100,000, in shares of \$25.

#### Directors:

D. W. Moir, Stanstead, Que.

G. H. House, Beebe Plain, Que., S. Stevens, Stanstead Plain, Que., D. W. Davis, Derby Line, Vt., John T. Foster, Derby Line, Vt.

Head Office: George H. House, Secretary-Treasurer, Beebe Plain, P.Q.

Formed for the purpose of quarrying and dealing in granite and other stone, etc. The company's property at date contains two hundred acres on lot I in the 4th range, and 80 acres (on lots 3, 4,5,) in the 5th range of Stanstead, Que. 30 to 40 men employed. Quarries situate two and a half miles from Beebe Plain and Stanstead Junction, on the line of the Boston and Maine Railway. The output of granite from the quarries since they were first opened, is reported as follows:—

1888125	carloads,	equivalent to	20,000 (	cubic fee
1889175			24,000	6.6
1890350	6.6	66	49,000	66
1891695	6.6	66	100,000	. 66
1892 (to 1st Oct.)740	6.6	66	110,000	6.6

Seventy persons employed. At date a branch line is being constructed to connect the quarries with the B. & M. Ry. Machinery equipment comprises two 50 h.p. boilers, Rand steam drills, eight derricks, six steam polishing machines, one turning lathe, etc.

Superintendent: David W. Moir, Beebe Plain, Que.

# MONCTON FREESTONE CO., Ltd.

Incorporated 1892. Authorized Capital, \$10,000, of which \$5,000 had been subscribed at date of last returns.

#### Directors :

Theo. B. LeBlanc, Moncton, N.B. oncton, N.B., R. A. Borden, Moncton, N.B., T. Fitzsimmons, Moncton, N.B., Matthew Lodge, Philip D. Bourque, Moncton, N.B.

Head Office: Moncton, N.B.

Formed to quarry, manufacture and deal in stone and freestone. Quarry to be operated by company is situated at Notre Dame, in Kent County, N B.; being equipped with a working plant at last report.

### MONTAWA GOLD MINE CO.

Incorporated 1890. Authorized Capital, \$24,000, in 2,400 shares of \$10 each.

#### Directors:

Edouard Guilbault,

Adolphe Mangan, Hon. J. A. Ouimet, Joseph Henri Renaud, Joseph A. Renaud, Joseph Rivard, Joseph H. Ostigny.

Head Office: D. Desormier, Sec.-Treasurer, Joliette, Que.

Formed to prospect and work for gold, silver and other minerals, in the Province of Quebec. Property owned contains 200 acres in the township of Tracy, county of Joliette. Not operated at date.

# MONTREAL AND KOOTENAY MINING CO., Ltd.

Incorporated 1891. Authorized Capital, \$20,000.

#### Directors :

President: E. B. Greenshields,

R. T. Hopper, P. A. Peterson, W. H. Irwin, R. Wilson Smith. F. Fairman, Edwin Hanson.

Head Office: R. T. Hopper, 30 St. Francois-Xavier St., Montreal, Oue.

Formed to acquire and work mines in the Province of British Columbia and elsewhere in the Dominion. The company owns the "Tam-o'-Shanter" and "South Tam" mines situated at Hendryx Camp on the east side of Kootenay Lake opposite the town of Ainsworth, B.C. During the year 1892, on the "Tam-o' Shanter," an adit level has been driven in along the course of the main vein about 180 feet, and two shafts sunk from surface to tunnel (50) feet. A second tunnel has been started on the vein at a point 75 feet below the first. Samples of the ore taken out from the different workings run from 60 to 480 ounces of silver. A sample car-load from the surface workings treated by the Tacoma Smelting Company, ran  $82\frac{3}{10}$  ozs. to the ton. Between 300 to 400 tons of ore are ready for shipment awaiting the starting of the Pilot Bay Smelter, 10 miles distant, on the same side of the lake, which it is expected will shortly begin operations.

Mine Superintendent: Richard Irwin, M.E., Ainsworth, B.C.

## MOOSELAND GOLD MINING CO., Ltd.

Incorporated 1890. Capital Stock, \$100,000, in 10,000 shares of a value of \$10 each.

#### Directors:

President: W. J. Stewart, Halifax, N.S.,

H. G. Stemshorn, Thomas Brown, W. C. Northey, Joseph Starr, W. C. Bishop.

Head Office: W. C. Bishop, Secretary, Halifax, Nova Scotia.

Formed to acquire, work, and further develop mineral lands in the Province of Nova Scotia. The company owns a block containing 148 gold areas situate at a point about two miles from Mooseland, Tangier district, Province of Nova Scotia. In 1891 built a 5 stamp mill and erected a steam hoisting and pumping plarnt. Have a lode seven feet in width, said to give five dwts. to the ton. Official returns reported to the Mines Department (up to 1st Nov.) show a yield of 168 ounces, 6 dwt. from 411 tons rock crushed in 1892.

## MOULTON HILL AND HOWARD MINES.

Canadian Office: Benjamin Rising, Manager, Sherbrooke, Que.

These mines, which are worked for copper pyrites by an Ohio company with headquarters at Cleveland, are situated on lot V in the VI range (Howard mine) and lot 23 of the III range (Moulton Hill mine) in the township of Ascot, Sherbrooke county, Que.

# MUTUAL NATURAL GAS CO., OF PORT COL-BORNE, Ltd.

Incorporated 1891. Authorized Capital, \$20,000, in 200 shares of \$100 each, of which \$14,000 has been subscribed and paid.

#### Directors:

H. Cronmiller, *President*; De Witt Carter, *Vice-President*; E. Armstrong, Dr. J. B. Neff, J. C. Jordan.

Head Office: Frank D. Noble, Secretary, Port Colborne, Ont.

Formed to drill wells for natural gas, oil and other mineral products, to construct pipe lines, etc. The company owns twenty-five acres, situated on the west side of the Welland Canal, in the county of Welland, Province of Ontario, and to date has drilled four wells each of a depth of 830 ft., yielding a daily flow of about 3,000,000 cubic feet of gas. It supplies the village of Port Colborne, the number of consumers being about 200. Among other industrial consumers are the Erie Glass Company's factory and the Ontario Silver Company's works at Humberstone, where the gas is used for annealing, and the estimated daily consumption is 50,000 cubic feet in winter and 25,000 to 30,000 cubic feet in summer. The value of machinery plant and buildings owned by the company is estimated at \$20,000.

# NAPANEE CEMENT WORKS, Ltd.

Capital \$20,000.

#### Directors:

E. W. Rathbun,

F. S. Rathbun,

E. Walter Rathbun, | H. B. Rathbun, C. A. Millener.

Head Office: F. S. Rathbun, Secretary, Deseronto, Ont.

The company owns a property containing 200 acres and operates cement works thereon, situate at Napanee Mills, a station on the line of the Bay of Quinte Railway. The capacity of the works is 200 bbls. of native cement; 40 bbls. of Portland cement; cooperage, 300 bbls. per day. 75 persons employed. Three kilns have been erected for Portland and three for natural rock cement.

## NATIONAL OIL CO., Ltd.

Incorporated by Dominion Charter 1892. Authorized Capital, \$150,000, in shares of \$100.

#### Directors:

James Fides,

John McDonald, Charles H. Schooley.

Head Office: Petrolia, Ont.

Formed for the purchase of refineries, plant and machinery; the carrying on of the business of buying, leasing, letting and selling petroleum oil lands and other lands; buying, selling and producing oil and crude petroleum oil and other products thereof; sinking and putting down salt and oil wells, and otherwise developing salt and petroleum oil lands; working leasing, buying letting and selling oil refineries and salt works; manufacturing, buying and selling salt and petroleum oil and other products thereof; storing, tanking and warehousing refined and crude petroleum oil and other products thereof, and granting warehouse receipts for the same; constructing and operating pipe lines for the transportation of oil, and the doing of all such other things as are incidental or conducive to the attainments of the objects aforesaid throughout the Dominion of Canada.

# NAPIER MINING CO., Ltd.

Incorporated under the laws of Nova Scotia, 19th November, 1890. Authorized Capital, \$120,000, divided into 1,200 shares of \$100 each.

#### Directors:

Wm. J. Fraser, Halifax, President,

J. E. Hardman, Oldham, N.S. Frederick Taylor, Lowell, Mass,

Office and Mines: John E. Hardman, Manager, Oldham, N.S.

This company owns forty gold areas in the Oldham district, Province of Nova Scotia. The workings at date comprise a vertical shaft, 113 ft. deep, sunk on the axis

#### NAPIER MINING CO.-Continued.

of the anticlinal; cross-cuts of 100 ft. each way from the station on the 100 ft. level, and about eighty feet of drifts on the veins opened by the cross-cuts.

The machinery consists of 20 h.p. boiler with 15 h.p. Howell steam winding and pumping engine, cylinder, 9 in. x 8 in.; drum, 36 in. x 30 in., and one 3 in. bucket lift pump. Quartz is crushed by contract with the Oldham Gold Co. at its mill.

Average persons employed 12. A large plant with air compressor, is to be erected in the spring of 1893.

## NEEBISH MINING CO.

Incorporated 25th March, 1875. Capital, \$600,000, in 60,000 shares of \$10 each.

#### Directors:

J. J. Vickers, Toronto, Ont., Nicol Kingsmill, Toronto, Ont., H. L. Sibley, Detroit.

Head Office: Nicol Kingsmill, Toronto, Ont.

This company was formed to acquire and work mineral location H 3, township of Moss, near Jack Fish Lake, in the district of Thunder Bay, Ontario, containing 160 acres. Not in active operation 1890 or 1891.

# NELSON ISLAND GRANITE CO., Ltd.

Incorporated 16th October, 1889. Authorized Capital, \$30,000, divided into thirty shares of a value of \$1,000.

#### Directors:

James C. Prevost, E. J. Thain, Robt. L. Fox.

Head Office: Edward J. Thain, Secretary, P. O. Box 654, Victoria, B.C.

Formed to acquire and work the Nelson Island granite quarry, and the whole of the hereditaments whereof the quarry forms part; the acquisition and sale of land suitable for quarrying stone, for farming, and for timber, and generally for doing all such things as are conducive or incidental to the attainment of the above objects, or any of them. Property contains 320 acres, and is situate on Nelson Island, Province of British Columbia. Twenty to thirty men employed. The quarry was not opened until November, 1889; up to 1st January, 1890, 500 tons had been raised and shipped.

# NEOSHO MINING CO.

Incorporated under the laws of the State of Washington, 19th Sept., 1891. Authorized Capital, \$50,000, in shares of \$10, with power to increase to \$1,000,000.

#### Directors:

L. R. Dawson, J. P. Taylor, J. K. Basye, M. W. Wallace.

Head Office: J. P. Taylor, 5 & 6 Sullivan Block, Seattle, Wash.

This company owns and operates four mineral claims carrying silver and carbonate ores, near Hot Springs West Kootenay district, Province of British Columbia. Assays of the ore vein worked have given as high as 237 ounces to the ton. Shaft sunk 165 ft.; 235 ft. of drifts to date. Estimated value of machinery, plant and buildings at 31st Dec., 1892, \$4,000. Small force employed.

Superintendent: M. W. Wallace, Ainsworth, B.C.

## NEW BRUNSWICK SILVER AND GOLD MINING CO.

Incorporated 24th April, 1888. Authorized Capital, \$280,000, divided into 140,000 shares of \$2 each.

#### Directors:

Ed. J. Baxter, W. K. Kennard. Alex. J. Grant,

Head Office: Waterford, King's County, N.B.

Formed to purchase and hold all kinds of mineral lands and lands in which minerals are supposed to be, with land requisite and necessary to carry on a mining business and the selling, mortgaging and encumbering all or any such lands; the carry ng on of a general mining business, etc.

## NEW BRUNSWICK MINERAL DEVELOPING CO.

Incorporated 1891. Authorized Capital, \$50,000, in 5,000 shares of a value of \$10 each.

#### Directors:

J. DeWolff-Spurr, President.

G. W. Merritt,

H. A. Drury.

Head Office: G. Wetmore Merritt, Secretary, St. John, N.B.

Formed to prospect for minerals, deal in mines and mining claims, operate mines and carry on a smelting and refining business. The company holds an interest in 148 gold areas in King's county; also leases of coal and copper, covering an area of five square miles in Albert county, in the Province of New Brunswick. The president writes:

"It has not been the intention of this company, with its limited capital, to engage in active mining works, but rather to act as promoters or agents of promoters in bringing to the notice of capitalists such properties as, after due inspection, may be

deemed worthy of their notice.

"During the past season no measures have been taken for the further development of the gold bearing conglomerates of King's county. These conglomerates abound, and, beyond doubt, carry a good showing of free gold; presumably three or more pennyweights to the ton. They are more favorably situated than some well known valuable properties of like character abroad, which carry less gold and pay large dividends. Capital applied here upon these King's county conglomerates should prove equally productive.

"Attention has been given to the subject of the further development of some of the more promising veins of 'Albertite' in Albert county. In years past the Albert Mining Co. shipped many thousands of tons at \$20 per ton, to gas companies for

### NEW BRUNSWICK MINERAL DEVELOPING CO .- Continued.

enriching ordinary coal gas. Now that petroleum is available and used for the same purpose, its general use would limit the price and demand for 'Albertite.' The question is, can 'Albertite' as a material for enriching ordinary coal gas be brought

into successful competition with petroleum?

"This company has promoted and, as agents, conducted active explorations for copper ore in the parish of Alma, in Albert county, with favorable prospects. Surface boulders and bunches of very rich ore in considerable quantities, carrying 38 per cent. or more of metallic copper, have been discovered in form indicating the proximity of valuable veins. This prospect is most favorably situated on a public highway, and within one to three miles of the choice of two good harbors. Work is suspended for the winter to be resumed in the spring."

## NEW EGERTON GOLD MINING CO.

A private company, organized 1st January, 1890, consisting of the following

#### Owners:

J. A. Fraser, New Glasgow, N.S.,

R. McGregor & Son, New Glasgow, N.S.

Head Office: J. A. Fraser, Managing Director, New Glasgow, Nova Scotia.

This company holds and is overating some 96 gold areas, held under lease from the Government of Nova Scotia, situate at 15-Mile Stream, Halifax county, Nova Scotia. An average number of 50 men are employed. 15 stamp-mill, steam hoisting and pumping gear, four Ingersoll drills, Rand air compressor, etc. The official returns of the gold yield before and since it was acquired by the present company, are: 1887, 569 tons of rock crushed, yielding 299 ounces, 15 dwt.; 1888, 2,151 tons rock crushed, yielding 946 ounces, 8 dwt.; 1889, 1,417 tons rock crushed, yielding 786 ounces, 9 dwt.; 1890, 2,476 tons rock crushed, yielding 2,183 ounces, 9 dwt.; 1891, 4,263 tons rock crushed, yielding 2,446 ounces, 5 dwt.; 1892 (to 1st Nov.) 2,210 tons rock crushed, yielding 1,033 ounces gold.

Mine Manager: George McNaughton, 15-Mile Stream, Halifax, Co., N.S.

# NEW EUREKA SILVER MINING CO., Ltd.

Incorporated October, 1890. Authorized Capital, \$150,000, divided into 150,000 shares of a par value of \$1.

#### Directors :

Robt. P. Rithet, C. T. Dupont,

Hon. Hugh Nelson, Hon. C. E. Pooley, G. W. Haynes, F. S. Barnard, M.P.

Head Office: George A. Sargison, Secretary, 48 Langley Street, Victoria, B.C.

Formed to acquire the Eureka mine, and all the other real and personal property of the Eureka Silver Mining Company, (Limited.) situate near the town of Hope, in the district of Yale, in the Province of British Columbia, for the sum of \$80,000, to be paid for in fully paid up shares of the New Eureka Silver Mining Company, (Limited). No work done in 1892.

# NEWFOUNDLAND COLONIZATION AND MINING CO., Ltd.

Registered 6th May, 1889, and is a reconstruction of the Newfoundland Land Company registered on 6th June, 1873. Authorized Capital, £130,000, in shares of £1 each, of which 78,066 shares have been issued and Since date last report an issue of £10,000, 7% debentures at 75 has been made.

#### Directors:

Charles Clark, Chairman, .

Henry Wilson, W. W. Baker, W. J. Fisher, St. John's, N.F. Lord Thurlow, Agent in N.F.,

#### Head Office: A. J. Lavington, Secretary, 97 Dashwood House, London, E.C.

This company owns about 64,000 acres of land in Newfoundland, on which is the lead mine known as La Manche. The annual report submitted to the shareholders 5th April, 1892, says: "The Directors herewith submit to the Shareholders the accounts for the eighteen months ending December 31st, 1891.

A further sum of £2,261 16s. 11d. was expended on the development of the La

Manche Lead Mine to December 31st, 1890.

The Directors on the 19th day of January, 1891, sealed an agreement with the Patents Mining and Financial Trust, Limited, for the sale to the Trust of the Company's La Manche Lead Mine and Mining Rights over its 100 square miles of land, for the sum of £50,000, payable as to one moiety in fully-paid preference and ordinary shares of a company to be formed, in equal proportions, and the remaining moiety in cash or shares in terms of agreement.

The Newfoundland and Canadian Exploration Trust, Limited, the company formed to purchase inter alia the above mine and mining rights from the Patents

Mining and Financial Trust, Limited, was brought out in March, 1891.

The Directors have received the £25,000 payable in shares of the Newfoundland and Canadian Exploration Trust, Limited, but as the amount of cash payable by the Patents Mining and Financial Trust, Limited, out of the second £25,000 could not be agreed with them, the matter is in course of submission to arbitration under the terms

of the agreement. The above arrangement with the Patents Mining and Financial Trust, Limited, was entered into by the Directors in the belief that thereby sufficient funds would be obtained for the general purpose of the company, as foreshadowed in the circular of December 2nd, 1890, and if the Shareholders had responded to the circular letter of April 4th, 1891, issued by Lord Thurlow and the Chairman of this company, the company's operations could, no doubt, have been carried out on a more extended basis during the past year. But these operations have necessarily been restricted owing to the company's want of funds."

BALANCE SHEET FOR EIGHTEEN MONTHS ENDING DECEMBER, 31ST, 1891.

Liabilities. £ s. d. £ s. d. To Capital authorized £130,000, in Shares of £1 each. " Capital Issued-78,712 Shares, credited as 17s. per Share 78,571 16 o " Sundry overpaid Calls ..... 2 17 " Registration Fees ..... " Sundry Creditors ..... 1,090 4 " Sale of Mining Rights ..... 129,672 3

# NEWFOUNDLAND COLONIZATION AND MINING CO.-Continued.

NEWFOUNDLAND COLONIZATION AN	ND MI	NII	NG	COCont	inue	d.
	£	S.	d	£	S.	d.
Assets.				1		
By Purchase Account—						
In shares divided amongst Shareholders in						
old Company, to date "Sundry payments on account of old Com-				66,39	5	4 0
pany "Preliminary Expenses, as per last Balance				60		0 0
Sheet " Newfoundland Expenses				27	6	8 8
As per last Balance Sheet	5,919	10	2	2		
Salaries						
Wages						
Machinery 520 6 9						
	2,261	16	H			
" Office at St. John's—						
Salaries (including 600 fully						
paid Shares) £2,101 10 8 Passages and Travelling Expenses 101 7 11						
Sundry expenses and Petty						
Cash 130 14 8 Rent 57 11 3						
	2,391	4	6			
Purchase of Mining Rights	52		8			
Expenses of Expedition		18	6			
Clearance of Land	105	4	2			
" London Expenses— •			-	10,750	15	II
As per last Balance Sheet.	711	I	1			
Directors' Fees (18 months from May 6, 1890)	205					
Travelling Expenses of Country Director	525 17	0	0			
Secretary, Offices and Rent 18 months	1/	4	0			
from May 6, 1890)	375	0	0			
Printing and Stationery Exchange on Remittance	46		0			
Legal expenses	28 158		8			
Sundry Expenses—Auditors' Fees, Telegrams, Postages, Bank Charges and	130	10	0			
Petty Cash	. 84	10	10			
			_	1,946	19	11
Diamond Dinis, as per last Dalance Sheet.				285	9	3
" Cash at Bankers" " Newfoundland and Canadian Exploration				17	5	6
Trust, Limited, Ordinary Shares 12,-						
500 £1 Shares fully paid				12,500	0	0
Do. do. Preference,				,,,,,,		
12,500 £1 Shares fully paid "Patents Mining and Financial Trust,				12,500	0	0
LimitedBalance of Sale				24 400		-
				24,400	0	0
				£129,672	3	3
						-

# NEW GLASGOW IRON, COAL AND RAILWAY CO., Ltd.

Incorporated under the laws of Nova Scotia by special Act of the Legislature in 1888. Authorized Capital, \$1,000,000, divided into 5,000 Ordinary shares of \$100 each, and 5,000 Preference shares of \$100 each. Dividends on Ordinary shares deferred till Preference shares have been paid 8 per cent.

#### Directors:

John F. Stairs, M.P., Halifax, N.S., President,

Graham Fraser, New Glasgow, N.S., Frank Ross, Quebec, Que., John McNab, Halifax, Secretary, Geo. F. McKay, New Glasgow, N.S., J. Walter Allison, Halifax, N.S. Harvey Graham, New Glasgow, N.S.

Head Office: Graham Fraser, Managing Director, Ferrona, Pictou Co., N.S.

Formed to develop iron and coal mines, erect and work blast furnaces, with power to build railways, and do all things required in manufacturing iron and steel. The properties, mineral rights and subventions owned by the company are as follows:

I. Subvention from the Government of the Dominion of Canada of the rails and fastenings for a line of railway 13 miles long, and a guarantee to operate the same as per the letter of the late Sir John A. Macdonald, Premier and Minister of Railways for the Dominion of Canada.

2. Subvention from the Government of the Province of Nova Scotia of three thousand two hundred (3,200) dollars per mile of the above railway as per letter of Hon. W. S. Fielding, Premier and Provincial Secretary of the Province of Nova Scotia.

3. All right and title to 160 acres (more or less) of freehold land in the county of Pictou, as a furnace location and town site as per plan.

4. The plans, profiles, surveys, etc., of a line of railway about 13 miles long from the furnace location to the iron mines.

5. Deed of limestone and other mineral on the farm of Simon McDonald, comprising 75 acres (more or less.)

6. All right and title to the minerals on 100 acres (more or less), being the farm of Isaac McGillivray, free of all royalties.

7. All the right and title to the minerals on 140 acres (more or less), being the farms of John Wm. Cameron and John Samuel Cameron, free of all royalties, on which is the Cameron mine, so-called, as shown on the plan.

8. All right and title to 30 acres (more or less) of freehold land, being part of the McDonald et al property, on which is situated the McDonald mine, so-called, as shown on plan, free of all royalties.

 All right and title to the minerals on 78 acres (more or less) adjoining the last mentioned property, free of all royalties.

10. All right and title to the minerals on 80 acres (more or less) for a period of three years, from July 8, 1890, with option of purchase thereafter, being part of the Great farm, subject to a royalty 5 cents per ton, after 50,000 tons of ore are removed.

11. All right and title of 150 acres (more or less) of freehold land, being the farm of Daniel R. Fraser, free of royalties.

12. All right and title to the principles on 300 acres (more or less) adjoining the last mentioned property, being the form of James S. Fraser, free of all royalties.

## NEW GLASGOW IRON, COAL AND RAILWAY CO .- Continued.

13. One-third interest in a lease from the Provincial Government of Nova Scotia of 640 acres, on which is the Black Rock mine, as shown on the plan, subject to a royalty of five cents per ton.

14. Lease of the remaining two-thirds interest in the Black Rock, area, subject to a royalty of the lessors of twenty cents per ton; the lessors paying the Government royalty.

15. All right and title to 640 acres adjoining the Black Rock area on the opposite side of the river held under lease from the Government of Nova Scotia subject to a royalty of five cents per ton (gross) on ore sold or smelted: this area covers the "deep" of the Black Rock mine.

16. Option of purchase of all right and title to the minerals on 600 acres (more or less), being the farms of John P. McDonald, Charles Fraser, Angus McDonald (Roy), John McDonald (Roy), John McLean, Duncan Cameron, John A. Cameron and Robert Chisholm, being on the opposite side of the river from the McDonald, Grant and Fraser (Saddler) properties, and supposed to cover the deeper parts of the ore formation.

17. All rights and title to 100 acres (more or less) of mineral rights in the spathic ore district at Sutherland's River in the County of Pictou, held under lease from Jessie McKenzie, subject to a royalty of ten cents per ton gross.

18. All the right and title to the minerals on 143 acres (more or less), being the farm of Leander Nelson, at Brookfield, in the county of Colchester, on which is the Brookfield mine, so called as shown on the plans; subject to a royalty to the owner of the soil of ten (10) cents per ton and option of purchase of the freehold land in lieu of the royalty as above stated.

19. All the right and title to the minerals on 400 acres (more or less), being the farms of John Johnston, Samuel Johnston, and Smith Johnston, at Newton Mills, in the county of Colchester, subject to a royalty of eight (8) cents per ton to the owners of the soil and option of purchase of the mineral rights in lieu of the royalty above mentioned. The relative position of this property will be seen by reference to the plans.

20. Leases and mining rights on 218 acres (more or less), being the farms of John and James Sweeney, John Sullivan, James Dunn and C. F. Ells, at Selma, in the county of Hants, subject to various royalties to the owner of the soil.

21. Leases of 1280 acres of mineral lands situate in the county of Guysborough, from the Government of Nova Scotia, subject to a royalty of five (5) cents per ton on all ore sold or smelted.

22. All right and title to 60 acres (more or less) of freehold land in the county of Pictou, covering the waters of Lowden's Brook, about one mile from the works of the Nova Scotia Steel and Forge Company.

23. All right and title to 16 acres (more or less) of freehold land in the county of Pictou, as a water basin in the vicinity of the works of the Nova Scotia Steel and Forge Company.

24. The prospecting equipment, consisting of engines, boilers, pumps, tram-cars, rails, timber, tools, &c., &c., as at present on the ground or in use at the various shafts, pits or slopes or the several properties above referred to.

25. Leases of 1280 acres of coal lands (containing two coal seams of excellent quality), subject to a Government royalty of 70 cents per ton.

The furnace is situated at the forks of the east and west branches of the East River, with abundant water and flux in the vicinity, and within three miles of the Pictou coal fields. It is 65 feet high; bosh 25 feet 6 in; hearth 9 feet 6 in; capacity, 100 tons per day. The works are fitted with all modern appliances, including battery of Coppe coke ovens.

Mines at Bridgeville: Ores limonite and red hematite; 250 persons employed Shipment of ore per day since works in blast, average 200 tons; limestone 85 tons.

Mine Superintendent: R. E. Chambers, Bridgeville, N.S.

# NEWPORT PLASTER, MINING & MANU-FACTURING CO., Ltd.

Incorporated 1892. Authorized Capital, \$40,000, in 400 shares of \$100.

#### Directors:

Allen Haley, President,

Hobart Russell,

J. A. Russell,

Head Office: J. A. Russell, Secretary, Windsor, N.S.

The Company's property contains 156 acres, upon which is operated gypsum quarries at Newport, Hants County, Nova Scotia, within half-mile from Newport Station, on the Windsor & Annapolis Rrailway and six miles from shipping wharf at Windsor. In addition to the white plaster mines at Newport, the company controls the output of quarries at Mellin Creek and Walton, and a land plaster quarry known as "Grants," at Summerville; from these quarries 20,000 tons were shipped in 1891. Shipments for the Newport quarry to 1st October, 1892, amounted to 5,000 tons, operations being only commenced in that year.

Superintendent: C. B. Hobart.

## NEW ROCKLAND SLATE CO.

Capital, \$150,000, fully subscribed and paid up.

#### Directors:

Hon. G. A. Drummond, President,

James Ferrier, Sutherland Stayner, Peter Redpath, Thos. M. Taylor, F. R. Redpath, A. Dunbar Taylor,

Head Office: T. P. Bacon, Secretary, 377 St. Paul Street, Montreal.

This company owns lots 21, 22, 23 of the 4th range of Melbourne, and operates the large slate quarry situate (lot 23) at New Rockland, in the Province of Quebec. 200 men employed. Average yearly production, about 6,500 tons. The manufactures include roofing slates, billiard table tops, mantels, wash tubs, hearth-stones, tiles, etc. Quarries and works equipped with an excellent plant, with first-class water power from the Salmon River, transmitted to the works by cable, and an outfit of travelling derricks, etc. The quarry has at present a depth of over 200 feet, and is connected with the main line of the Grand Trunk Railway, four miles distant, by a narrow gauge railway, by which a great saving in the cost of transportation is effected.

Quarrymaster: Capt. Williams, New Rockland, P.O., Que.

# NEW VANCOUVER COAL MINING AND LAND CO.

Organized in 1862, and re-constructed 30th January, 1889. Authorized Capital, £215,000 in shares of £1, all of which is issued and paid. There are also 6 per cent. debentures of £100 each (with two of £150), to the amount of £70,000 maturing at various dates, the interest being payable 31st March and 30th

#### NEW VANCCUVER COAL MINING AND LAND CO .- Continued.

September. Accounts are made up to June 30 and December 31st, and submitted about November and May. The average dividend paid by the old company was at the rate of £5 per cent. per annum on the par value of the shares. The old company paid a bonus of £1 per share in April, 1889, and transferred to the present company a surplus of £20,401. Dividends of 2½ per cent. each were paid in June and December, 1889; in June, 1890, 2 per cent.; in December, 1890, 3 per cent.; in June, 1891, 3 per cent.; in December, 1891, 2½ per cent., and in June, 1892, 1½ per cent. all ree of income tax.

#### Directors:

John Galsworthy, Chairman,

John Fry, William Needham, Frederick Tendron, Edwin Andrew.

#### Head Office:

Joseph Ramsden, Secretary, 12 Old Jewry Chambers, Old Jewry, London, E.C.

#### CANADIAN OFFICE:

Samuel M. Robins, General Manager, North Corner of Farquhar Street and Esplanade, Nanaimo, B.C.

Agents at San Francisco: Messrs. John Rosenfeld's Sons.

Formed to acquire the properties of the Vancouver Coal Mining and Land Co., Limited, registered in 1862. The company owns some 32,000 acres of freehold land and operates the Nanaimo collieries, Vancouver Island, in the Province of British Columbia.

Northfield Colliery-Four miles from Departure Bay, Nanaimo; 410 persons

employed. Robert Scott, Underground Manager.

Wellington seam, averages from 3 ft. to 5 ft.; dip 6°, or about I in 10; vertical depth of shaft, 440 ft.; length of slope at foot of shaft, 500 yds.

System of working—Longwall.

Ventilation—By double fan, 8 ft. dia., 220 revolutions giving 65,000 c. ft. of air per minute.

Lamps—Naked lights.

Boilers—Four Lancaster double flue, 41/4 ft. x 25 ft., aggregate 200 h.p.

Winding engines—One high press, direct acting double horizontal at shaft, 16 in. dia., stroke, 36 in., dia of drum, 6 ft.; at head of slope, one 8 in. cyl., 12 in. stroke, drum, 2 ft. 10; at ventilation shaft, one 10 in. cyl., 12 in. stroke, 4 ft. drum.

Pumps-Four Cameron.

Screens-Two stationary, 5% in. x 34 in. mesh, length 16 feet.

Other Plant-An air compressor on surface supplying power for running small pumps below. Fire pump with necessary hose. Patent tipplers for delivering coal to screens, etc.

No. 1. Esplanade-situate half-mile from wharves Nanaimo harbor; 475 persons employed. Joseph Randle, Underground Manager.

Douglas seam, averages from 5 to 10 feet; dip 6°; hoisting and ventilating shaft 650 feet.

System of working—Pillar and Stall. Ventilation—Guibal fan 36 ft. dia., 12 ft. wide, giving 110,000 ft. per minute.

Lamps-Naked lights.

Boilers—Ten plain cylindrical, of which six are 5 ft. x 30 ft. and four 24 ft. x 4 ft. Winding engines—One high pressure direct acting double horizontal, at head of shaft, 30 in. cyl., 60 in. stroke, drum, 14 ft.; one (at head of slope) 16 in. cyl., 36 in. stroke, drum, 5 feet; one (at air shaft) 7 in. cyl., 10 in. stroke, drum, 3 feet.

Pumps-One Cameron, drawing water from shaft, with tanks under cages, 4 in. water col., dis. 70 gals. per minute.

Screens-Two, fixed; length 16 feet; 1/2 in. x 5/8 in. mesh, with tipplers for

placing coal on screen.

Electric haulage—In hauling the coal from levels, which are in from foot of shaft a distance of two miles, the company utilize three 30 ton electric motors made by the Edison General Electric Company. There is also a large power house on surface, having two double flue boilers, 41/2 feet x 25 feet; one ball engine of 150 h. p.; one kilo-watt dynamo, and all necessary equipment for lighting and generating power required.

Other plant—Air compressing plant for running underground pumps. Fire pumps with necessary hose to protect buildings on surface.

South Field Mine No. 2., situate 5 miles south east from the town of Nanaimo;

200 persons employed; Thomas Morgan, Underground Manager.

Douglas seam worked; average from 6 feet to 12 feet; dip, 8°; length of slope from surface 800 yds.; Small ventilating shaft 70 feet.

System of working-Pillar and Stall.

Ventilation—Guibal fan 14 feet dia. x 5 feet wide, running 110 feet per minute, and circulating 109,000 cubic feet of air per minute. Lamps-Naked lights.

Boilers—Six plain cylindrical egg end 5 x 30 feet, each 40 h, p.

Winding engine -One direct acting, high pressure, horizontal winding engine, 16 in. cylinder, 36 in. stroke, drum, 5 feet.

Pumps-Two Cameron; col., 5 in.; dis. 100 to 200 galls. per minute.

Screens—One stationary; ½ in. mesh, 14 feet long.
Other plant—Air compressor on surface for supplying power for pumps; small

power hoists for hauling from dip places underground.

South Field Mine No. 3-situated two miles from the port of Nanaimo: not worked in 1892, but when in operation employing 100 men. Richard Gibson, Underground Manager. Douglas seam worked; averages 6 to 10 ft.; dip 7°; length of slope from foot of shaft 400 yds.; hoisting and ventilating shafts 70 feet.

System of working-Pillar and stall.

Lamps-Naked lights.

Ventilation—Fan (double) 8 ft. dia., 220 revolutions, circulating 50,000 cubic ft. per minute.

Boilers—Two double-flue Lancaster, 4½ ft. x 25 ft., of 100 h.p.

Winding Engines-One double cyl. geared at shaft, 10 in. cylinder, 15 in. stroke, 4 ft. drum; one double cyl. geared at head of slope, having 8 in. cyl., 12 in. stroke and 3 ft. drum.
Pumps—Two Cameron, col. 3 in. dia., discharging 120 gals. per minute.

Screens.—One stationary 10 ft. long, ¾ in. mesh.

South Field Colliery No. 5 -Situated five miles from Nanaimo; 158 persous employed. Richard Gibson, Underground Manager. Douglas seam (South Feld coal), averages from 6 ft. to 18 ft.; dip 6°; vertical

depth of shaft 508 ft.

System of working-Pillar and stall.

Ventilation-Double fan (Murphy) 8 ft. dia. circulating 50,000 ft. per min.

Lamps-Naked lights.

Boilers—Two double-flue, Lancaster., 41/2 ft. dia. 25 ft. long, 100 h.p.

Winding Engines—Two double cyl. geared; one at shaft, 10 in. cyl., 15 inch stroke, 5 ft. drum; one at slope 7 in. cyl., 10 in. stroke, 2 ft. 10 in. drum.

Pumps—One Cameron, 3 in. col., discharging 40 galls. per min. Screens—One stationary, 5% in. mesh, 16 ft. long with tippler for placing coal on

Protection Island Shaft-(Nanaimo Harbor), situate 300 yds. from shipping wharf and half mile from town of Nanaimo; 125 persons employed; Robt. Jamieson, Underground Manager.

Seams worked: Douglas, upper and lower. Upper seam averages from 6 ft. to 10 ft. in thickness; dip 6°; vertical depth of shaft to seam 670 ft.; lower seam averages from 3½ ft. to 4½ ft.; dip 6°; vertical depth of shaft to seam 740 ft. No slope from foot of shafts driven to date.

#### NEW VANCOUVER COAT MINING AND LAND CO.-Continued.

System of working—Pillar and stall, same as in No. I shaft, Esplanade, across the harbor with which it is connected.

Ventilation—by fan as at No. I Esplanade shaft.

Lamps-Naked lights.

1890.

Gross output.....

Boilers-Four double flue, Lancaster, 41/2 ft. x 25 ft., 200 h.p.

Winding Engines—One in use; (and one in place for slope when started,) having 26 in. cyl., 42 in. stroke, drums 10 ft. and 10 ft. 11 in., so as to adjust ropes in hauling from both seams.

Pumps—One Cameron, 2 in. col. discharging 20 gals. per min.

Screens - Not yet in place but it is intended to put in shaking screens and travelling belts.

Harewood Estate—Several bores and trial shafts have been put down and a prospect tunnel is being driven in near the croppings where there is 5 feet of good hard coal.

hard coal.

In addition to railway and plant at mines there are five locomotives, 225 coal cars (6 tons), besides lumber and ballast cars; fitting shops with turning lathes, boring, drilling, planing, screw cutting machines, hydraulic press, steam hammer, &c., &c.; diamond boring machinery, (bores to 4,000 feet); wharves 2,000 feet frontage at which ships of the largest size can load at all stages of the tide. Estimated value of plant, \$350,000.

Coal Output.

Home consumption..... 98,340 Home consumption..... 140,761

1891.

..... 389,500 Gross output...... 527,457

Tons.

£426,054 19 10

Tons.

	ported	892, wa	is I	77,	3 263 ton	83,8 is, a	886 and
the	sales were 178,310 tons.						
	BALANCE SHEET FOR HALF YEAR ENDED 3C	тн Ји	NE,	18	92.		
		1.	14	d.	£	S.	d.
To	215,000 shares of £1 each, fully paid	~			215,000		0
	Debenture capital				65,100		0
	Insurance fund	700	0	0	3,		
66	Estate fund	13,995	19	6			
	Land sales reserve fund	16,351	8	2			
66	Reserve fund		0	0			
					51,047	7	8
66	Sundry Creditors in London	1,231	5	5	5		
66	" Colony	74,385	15	10			
					75,617	I	3
66	Profit and loss account				19,290	10	II
				£	426,054	19	10
	Cr.				-	BANK SHIP	Million of
	071	£	c	d.	£	c	d.
Rv	Estates, buildings, collieries, railway plant, rolling	25	3.	u.	25	3.	u.
Loy	stock and wharves				318,260	1	2
	Note.—The Company's estates comprise upwards of			,	310,200	4	-
	30,000 acres of freehold land.						
	Goods depot and reserve stores				14,558		
44	Coal in bin and San Francisco				39,545	4	0
"	Sundry debtors in London		19				
66	" Colony	45,891	12	7			
1		-		_	45,950	12	3
	Investment in £2,000 Metropolitan 3½% stock	. 0.			1,945	0	6
	Cash in London			4			
66	" Colony	2,922	4	6			
			-		5,795	13	10

PROFIT AND LOSS ACCOUNT FOR THE SIX MONTHS ENDED 30TH JUNE, 18	PROFIT	AND	Loss	ACCOUNT	FOR	THE	Six	MONTHS	ENDED	30ТН	JUNE,	189
--	--------	-----	------	---------	-----	-----	-----	--------	-------	------	-------	-----

PRC	FIT AND LOSS ACCOUNT FOR THE SIX MONTHS	ENDED	30	HT	JUNE,	18	92.
	Dr.						
		£	S.	d.	£	S.	d.
To	depreciation	5,539	9	7			
66	Repairs and maintenance	3,949	5	4	0.0		
			_	_	9,488	14	11
	Amount carried to insurance fund	100	0	0			
66	" land sales reserve fund	463	4	9			
66	" estate fund	2,215	15	10			-
			-	_	2,779	0	7
	Directors' fees	500	0	0			
	Auditor's fees	13	2	6			
	Office rent	50	0	0			
	Salaries	270	0	0			
••	Printing, stationery, postage, telegrams, commission	280	8	1			
	and incidental expenses	389	0	1	1,222	10	-
66	Income tax (estimated)				257		6
	Interest on debentures.	1,808	I	5	237	1/	0
	Interest on dependires	1,000	•	5			
				£	15,556	5	0
То	Balance, as per Balance sheet			•	19,290	10	-
10	balance, as per balance sheet				19,290	10	**
	Cr.						
		£	S.	d.	£	S.	d.
By	Gross profits, including £926 9 7 profit realized from						
	land sales				10,821	6	
66	Dividend on Metropolitan 3½% stock				34	2	
66	Registration fees				2	10	
	Interest ,				6	18	5
66	Balance, being net loss for half-year				4,691	7	4
				£	15,556	5	0
Bv	Balance brought forward from last Balance Sheet	(27,206	18	3	3,33	,	
209	Less Dividend paid 20th June, 1892			o			
					23,981	18	3
66	Less Balance brought down, being loss for half-year.				4,691	7	-
				,	19,290		

# NICHOLS CHEMICAL CO.

Incorporated under the laws of the State of New York. Authorized Capital, \$2,000,000.

#### Officers:

W. H. Nichols, President,

J. B. F. Herreshoff, Vice-President, | E. R. Nichols, Treasurer, George G. Teller, Auditor.

### Head Office:

G. Martin Luther, Secretary, 45-49 Cedar Street, New York.

## CANADIAN OFFICE:

S. L. Spafford, Manager, Capleton, Que.

#### NICHOLS CHEMICAL COMPANY.-Continued.

Earle C. Bacon, Consulting Engineer,

Richard Penhale, Superintendent Albert Mines,

A. W. Elkins, Superintendent Chemical Works,
Nicholas Tinkin, Superintendent Huntingdon Mines,
H. Wigglesworth, Manager Fertilizer Works.

This company's property contains some 640 acres and is situate in the township of Ascot, Sherbrooke county, and the township of Bolton, Brome county, Province of Quebec. It operates at Capleton station on the line of the Boston and Maine railroad, the Albert pyrites mine and the Capleton chemical and fertilizer works, employing in all about four hundred persons. The annual output of ore from the mines ranges from 30,000 to 40,000 tons, a portion of which is utilized at the works and the remainder shipped to New York.

## NICOLA, KAMLOOPS, SIMILKAMEEN COAL AND RAILWAY CO.

Incorporated by special Act of the British Columbia Legislature 16th April, 1891. Authorized Capital, \$1,000,000, divided into 10,000 shares of \$100 each.

#### Directors:

J. Fall Allison, Princetown, B.C.

A. E. Howse, Nicola, B.C., R. H. Lee, Kamloops, B.C., Wni. Mara, Toronto, Ont., Chas. H. Keefer, Toronto, Ont.,

Wm. Hamilton Merritt, M.E., Toronto. Sandford H. Fleming, Ottawa, Ont. Frank A. Fleming, Toronto, George F. Harman, Toronto, Ont.

C. N. Shanley, Toronto, Ont.

## Head Office: Victoria, B.C.

Formed with power to survey, construct and operate a line of railway from a point at or near the western extremity of Nicola Lake at which the terminus of the Nicola Valley railway shall be located; thence to the town of Princetown, and thence by way of Similkameen River, as far as may be deemed advisable in a southerly direction to Osoyoos Lake; also from a point near the junction of the company's railway with the Nicola Valley railway company's terminus at Nicola, in a northerly direction past Nicola and Stump Lake to the South Thompson River at some point to the eastward of Kamloops, and thence to the fown of Kamloops. Has power to operate mines and other works.

# NICOLA MINING CO., Ltd.

Registered in London, Eng., 1st July, 1887. Authorized Capital, £50,000, in £1 shares, of which £35,000 has been allotted and paid up; 12,500 shares (allotted to the vendors) being fully paid.

#### Directors:

George Hopkins, Chairman, E. C. Morgan, E. Gotto.

Head Office: Chas. Akers, Secretary, 11 Abchurch Lane, London, E.C., England.

Formed to acquire some 2,000 acres of mining properties situate on Mineral Hill, above Stump Lake, Nicola, in the Province of British Columbia. The consideration for the property was £17,713 14s., payable £12,500 in fully paid shares, and £5,213 14s. in cash. The operations of the company to date are as follows:—

Joshua.—This shaft has been sunk to a depth of 420 feet, and 3 levels run north and south, at depths of 100, 200, 300 and 400 feet respectively.

Γhe	100	foot	North	level	has been	driven	١.			 		 	120	feet.
	200	66	4.6	66	66								48	66
	300	66	66	66	66	66				 		 	155	4.6
	100	66	South	66	4.6								97	66
	200	66	66	66	66								129	66
	300	66	66	66	6.6	66						 	363	66
	400	66	66	66	6.6	66							182	66

Tubal Cain.—This shaft has been sunk 220 feet, and two levels run north and south, one at 116 feet and one at 220 feet. The 116 foot North level has been connected with the tunnel driven in the hill, making a total distance driven in this level of 500 feet. The 220 foot North level has been driven 106 feet, and the tunnel from the hill, at the same level, has been driven 360 feet.

The 116 foot South level has been driven 109 feet, and the 220 foot South level

has been driven 80 feet.

King William.—This shaft has been sunk to a depth of 175 feet, and two levels started, one at 100 feet, and the other at 175 feet. The 100 foot North level has been driven 182 feet, and the 175 foot North level 100 feet.

Gentle Annie. - A shaft has been sunk 50 feet and a short cross cut run.

Other Claims.—Prospecting and development work has also been done on the other claims in order to comply with the mining laws of the Province.

At the ordinary General Meeting of the company on 21st December, 1891, it

was reported:

"The Directors in their Report at last General Meeting stated that, in their opinion, the property was sufficiently developed to warrant the construction of plant and machinery for dealing with the ore in sight and on dump, and that this would necessitate the raising of further capital.

The Directors have been in communication with those interested in the undertaking in British Columbia, both as to the mode of finding the necessary capital and as to the best method of treatment of the ore. Experiments have been made with samples of the Company's ores, but no definite conclusion has been arrived at. The matter is still receiving the attention of the Directors and their Agents.

In the meantime operations have been suspended at the mines, one man only

being left in charge of the property and plant.

In the present depressed condition of financial affairs it would be extremely difficult to raise the necessary capital for erecting plant and continuing work, but the

Directors are advised that nothing is being lost by delay.

It would not be advisable to recommence operations during the winter, and the Directors hope that, in the spring, they will be in a position to submit some scheme to the Shareholders as to the best process to be adopted for treating the ores, and that then the markets will be in a condition more favourable for raising the additional capital which will be needed to put the mine into a paying condition."

## BALANCE SHEET, 30TH SEPTEMBER, 1891.

,000	0	d. 0	£ 36,000		
,000	0	0			
300	0	0			
150	0	0			
8	12	6			
500	0	0	958	12	6
			£36,958	12	6
	150	150 O 8 12	300 0 0 150 0 0 8 12 6 500 0 0	150 0 0 8 12 6 500 0 0 958	8 12 6

## NICOLA MINING CO.-Continued.

By Purchase of Property —  As per last Balance Sheet				£	s.	d.
" Expenditure at Mines— Per last Balance Sheet During the year	15,590	11 2	7 4	19,270		
"Expenditure in London— Per last Balance Sheet During the year— Directors' Fees, incurred but not	1,287	14	10	15,875	13	II
yet paid	368	6	9			
" Arrears of Calls. Cash Balances.			9	1,656 125 31	0	0
				£36,958	12	6

# NORTH AMERICA MINING COMPANY.

Registered 11th November, 1892. Authorized Capital, \$200,000, in shares of \$100.

Directors:

G. V. Ducharme, Alphonse Bayard, F. Bayard, A. Montreuil.

Head Office: T. Lapaline, Sec.-Treasurer, 96 François-Xavier Street, Montreal.

This Company has been organized to work a mineral property containing one hundred acres, and situate Lot 19 A, Range X, in the Parish of St. Hypolite, Township of Kilkenny, County Terrebonne, Que.

# NORTH AMERICAN PHOSPHATE CO.

Incorporated 1888. Authorized Capital, \$18,000.

#### Directors:

		J. O.	Dupuis,	Montreal.		
A.	Holden,	Montreal,	1	C. H.	Walters	Montreal,
	Gagnon,	"		John H	Reattie .	"iontical,
M.	Goldstein	n, "		S. Lac		66

Head Office: A. Gagnon, Secretary, 30 St. Francois-Xavier St., Montreal.

Formed to acquire and work phosphate lands in the Province of Quebec. The property controlled includes lots 17 and 18 in the 8th range, S ½ of 18 and 19 in the 9th, and S ½ of 18 and 19 in the 10 range, in the township of Templeton, county of Ottawa, Province of Quebec. Some development was done in 1888, but operations were suspended owing to shortage in working capital. In 1891 the mines were leased on royalty to Messrs. Lomer, Rohr & Co., Montreal, and some four hundred tons were raised with a small force. At 1st November, 1892, the Company was being reorganized, and will be in operation in the spring of 1893, with fresh capital. No work done in 1892.

## NORTH SHORE NICKEL MINING CO. OF ONTARIO.

Incorporated 1891. Authorized Capital, \$500,000, in 100,000 shares of \$5.00 each.

#### Directors :

H. N. Baird, J. Carruthers, J. Taylor.

Head Office: Toronto, Ont.,

Formed to acquire and work certain mineral lands situate in the Algoma district and elsewhere in the Province of Ontario. Not working in 1891.

## NORTHWESTERN GOLD AND SILVER MINING CO.

Registered 26th May, 1890. Capital Stock, \$1,000,000, divided into 5,000 shares of the par value of \$20 each.

Head Office: Victoria, B.C.

Formed to mine for gold and silver and other precious metals, by hydraulic and other methods, in British Columbia, and to this end to acquire all the real and personal property and water rights necessary.

# NORTHWESTERN SAMPLING AND MILLING CO., Limited.

Incorporated 1892. Authorized Capital, \$100,000, in 1,000 shares of \$100, of which at date of last return 25% had been reported paid up.

Head Office: E. C. Arnoldi, Secretary, Spokane, Wash.

J. E. Boss, Spokane, Wash., President.

The company proposes to build one or more sampling and milling works at Kaslo, in the West Kootenay district, Province of British Columbia,

# NOVA SCOTIA MIDLAND RAILWAY AND IRON CO., Ltd.

Incorporated by Act of the Nova Scotia Legislature 16th April, 1888; amended by Act dated 17th April, 1889. Authorized Capital, \$1,000,000, with power to increase to \$10,000,000, divided into shares of a value of \$100 each.

#### irectors :

Herbert Richmond, 52 Broadway, New York, President,

Hon. S. H. Holmes, Halifax, Wm. M. Walton, New York, E. P. Kennard, New York,

Hon. W. Ross, Halifax. B. W. Chipman, Halifax, H. W. Leslie, New Glasgow.

### American Office:

E. P. Kennard, Secretary, 52 Broadway, New York.

### CANADIAN OFFICE:

H. W. Leslie, General Manager, New Glasgow, N.S.

This company controls some thirty square miles of iron, coal and other mineral lands in the Province of Nova Scotia, and is at present constructing a line of railway from New Glasgow to Sunny Brae, a distance of 18½ miles, to be extended to the Atlantic coast in Guysboro' county, a total distance of about sixty miles. When this line is completed, the development of the company's mines will be proceeded with. Up to 1st September, these lands had only been prospected.

# NOVA SCOTIA MINES SYNDICATE, Ltd.

Registered 13th August, 1892. Authorized Capital, £100,000, in shares of £1 each.

Directors:

Chas. G. Palgrave,
Alfred Woodhouse, Patrick C. Don.

#### Head Office:

A. G. Wulff, Secretary, 13 St. Helen's Place, London, England.

## CANADIAN OFFICE:

W. R. Thomas, General Manager, Montagu, N.S.

Formed to acquire certain gold properties, notably the "Annand," "Lawson," "Rose" and "Montreal" gold mines, situate at Montagu, Halifax County, Nova Scotia. Mines seven miles by road from Halifax. The company entered into possession in August, 1892, and at 1st November had reported to the mines office a yield of 1,052 ounces, 6 dwt, gold from 164 tons rock crushed.

# NOVA SCOTIA SYNDICATE Ltd.

The property owned by this company was transferred to the Nova Scotia Mines Syndicate Ltd., in August, 1892. See notice above,

# OGEMA MINING AND SMELTING CO. OF THE DISTRICT OF THUNDER BAY, Ltd.

Incorporated 1891. Authorized Capital, \$150,000 in shares of \$50.

#### Directors :

J. H. Sixsmith, Camden, N.J.
C. Allen, Camden, N.J.
H. W. Cranmer, Camden, N.J.
B. Shoe.
H. B. Radcliffe.
C. Garpe, Philadelphia, Pa.
J. M. Scott, Philadelphia, Pa.

#### Head Office:

H. W. Cranmer, 325 Federal Street, Camden, N.J.

#### CANADIAN OFFICE:

John C. Smith, Superintendent, Port Arthur, Ont.

Formed to carry on an exploring, mining, smelting and refining business in silver, copper, lead, nickel, etc. The company owns a property containing 273 acres, carrying promising indications of gold and other minerals, in the Thunder Bay District, Ontario. Mine situate eight miles from the main line of the Canadian Pacific Railway, and about 30 miles from the town of Port Arthur. Thirteen men employed 1892, Mining to date, consists of a sinking of the shaft, now down 55 ft., and to be continued to a depth of 100 ft. Machinery plant and buildings estimated to be of a value of \$7,000.

## OLDHAM GOLD CO.

#### Owners:

John E. Hardman, Oldham, N.S. | Frederick Taylor, Lowell, Mass.

Head Office: John E. Hardman, M.E., S.B., Manager, Oldham, N.S.

This company controls a property containing some 96 gold areas, situate in the District of Oldham, in the County of Halifax, in the Province of Nova Scotia. Mines about three miles from Enfield station on the main line of the I. C. railway. The mines, which have been operated since 1884, have been thoroughly and systematically

developed, and at date consist of the following workings:

No. 5 shaft, 420 feet deep; No. 3 shaft, 383 feet; has three sets of levels aggregating 1,500 feet; total length of openings, 2,500 feet. Average men employed, 12. Engine and machinery equipment comprises: double hoisting and pumping gear, operated by 60 h. p. compound condensing engine; new ten-stamp mill, operated by a Pelton water wheel working under a 78 feet head; stamps weigh 860 pounds and drop 90 to the minute, crushing two and one-half tons quartz to the stamp in 24 hours; Forster rock breaker; roll feeders; also Golden Gate concentrator. Concentrates assay \$75.00 to the ton. Official returns kindly furnished by the Mines Department report the yield from this mill as follows:—

1885.. 925 tons, 6 cwt. rock crushed yielding 1,700 ounces, 6 dwt. 17 grs. 1886.. 928 " 8 " 2,164 3 11 " 1887..2,359 " 16 " " 1888..2,107 " 6 " " 66 66 2,560 8 9 " 15 " 66 46 1,699 1889. 1,393 " 2 " " 1899. 1,126 " 14 " " 1891. 1,789 " 14 " " 1892. 1,837 " 7 " " 2,705 " 4 " 18 " 66 - 66 " 0 " 20 " 2,775 19 " 0 " 66 2,447 (To 1st Nov.)

# ONEIDA QUARRY COMPANY, Ltd.

Incorporated 1892. Authorized Capital, \$50,000, in 500 shares of \$100, of which at 1st November, 1892, \$24,300 had been issued and taken.

#### Directors :

George H. Wilkes, President,

C. S. Hotchkiss, J. R. Mackintosh, Frank Wilson, W. E. Winskell, C. De Cew, W. Bowman, W. R. Hobbs, C. A. Birge.

Head Office: J. R. Mackintosh, Secretary, Brantford, Ont.

Formed to acquire and work stone quarries in the Province of Ontario. Owns what was formerly known as the De Cew quarries in the Township of Oneida, County Haldimand. The product is sandstone, limestone, lime and marble, quarries located 1¼ miles from Nelles Corners, on the Air Line of the Grand Trunk Railway, with which they are connected by tramway. Sixteen persons employed.

C. S. Hotchkiss, Manager, Nelles Corners, Ont.

# ONTARIO MINING CO., Ltd.

Incorporated 2nd August, 1889. Capital Stock, \$20,000, in 2,000 shares of \$10 each, fully subscribed and paid up.

#### Directors:

H. G. McMicken, Winnipeg, President,

John S. Ewart, Winnipeg, H. J. Belch, Winnipeg, M. Wheeler, St. Paul, Minn., M. Wheeler, St. Paul, Minn.

Head Office: J. K. Strachan, Secretary, 376 Main Street, Winnipeg.

The property owned by this company contains 400 acres, and is situate on Sultana Island, in the Lake of the Woods mining district, Province of Ontario. Thirteen men employed.

# ONTARIO NATURAL GAS CO., Ltd.

Incorporated 1889. Capital \$500,000.

#### Directors:

N. A. Coste, President, Amherstburg, Ont.

D. Coventry, Windsor, M. A. MacHugh, Windsor, Col. Atkinson, Detroit, Hiram Walker, Detroit.

Head Office: Windsor, Ont.

This company has acquired some 30,000 acres under lease in the county of Essex, Ontario. Three wells have been bored to a depth of over 1,000 feet, at a point thirty miles from the town of Windsor, yielding an estimated flow of 10,000 cubic feet,

## ONTARIO NICKEL CO.

Incorporated 1891. Authorized Capital, \$50,000, in 1,000 shares of \$50 each.

#### Directors:

G. S. Crawford,

J. Wright, A. B. Cameron.

Head Office: Toronto, Ont.

Formed to mine, smelt and refine nickel and other ores in the district of Algoma, Province of Ontario.

## ONTARIO PEAT FUEL CO.

Incorporated 1892. Authorized Capital, \$300,000, in shares of \$100.

#### Directors:

Horace T. Archibald, Toronto.

Horace Thorne, Toronto, A. A. G. F. C. Ireland, Toronto, J. R. Silliman, Toronto.

A. A. Dickson, Montreal,

A. Gunther, Toronto.

Head Office: Toronto, Ont.

Formed to acquire the right to manufacture peat fuels, or other fuels, under patent from the Dominion Government; to acquire, hold and operate peat lands, etc.

# ONTARIO SILVER AND ANTIMONY CO., Ltd.

Incorporated 1892. Authorized Capital, \$300,000.

#### Directors:

James C. Cockburn, Toronto.

Isaac M. Scott,

John Critchley.

Head Office: James C. Cockburn, Toronto, Ont.

Formed to carry on mining in the township of Barrie, County of Frontenac, and elsewhere in the Province of Ontario. Was being organized at date of last report.

# ORMSTOWN BRICK AND TERRA COTTA CO., Ltd.

Incorporated 25th August, 1888. Authorized Capital, \$50,000, divided into 500 shares of a value of \$100 each, the whole of which has been subscribed and fully paid.

#### Directors:

George McCullough, President: Ottawa, Ont.

J. H. Saw, Shawville, Que., G. W. Cameron, Montreal, Que., J. G. Butterworth, Ottawa, Ont.

R. N. Walsh, Ormstown, Que.

### ORMSTOWN BRICK AND TERRA COTTA CO.-Continued.

Head Office: W. D. Ross, Secretary, 86 Sparks St., Ottawa, Ont.

This company's property contains 28 acres of land at Ormstown, Que. During the year 1890 from 75 to 80 men were employed, and the production of brick, terra cotta tile and other materials amounted in the aggregate to 4,500,000.

Superintendent: George Vaughan, Ormstown, Que.

# OWEN SOUND PORTLAND CEMENT CO., Ltd.

Authorized Capital \$100,000, in 200 shares of a value of \$500, of which at date \$88,000 have been taken.

#### Directors :

H. B. Harrison, President,

John Lucas, R. P. Butchart, Wm. Manders, John Corbet, W. H. Pearson, S. Lloyd.

Head Office: John Corbet, Secretary, Owen Sound, Ont.

This company, originally known as the North American Chemical, Mining and Manufacturing Company, was organized in 1889. The deposit of clay owned by the company extends over an area of 500 acres and is known as Shallow Lake, in Keppel Township, County of Grey, Ontario, occupying lots 6, 7, 8 and part of 9 in the 7th Concession. The bed of the lake is covered with shell marl to depths ranging from one to six feet, the average being about four feet. Underlying the marl is a bed of clay two feet in depth, which by experiment has proven to make a strong Portland cement when mixed with the marl in definite proportions. The marl and clay used in the manufacture of cement are taken out during the dry season and carted to the works. The main building of the works is constructed of rubble stone, 270 feet by 40 feet, and was erected in 1889. They are 9 miles from Owen Sound and 2½ miles from Parkhead Station on the Grand Trunk railway. The wet process was first adopted in the manufacture of cement, the mixture being burnt in a Ransome cylinder, but it did not prove satisfactory. Operations were also delayed for some time on account of litigation between the company and the owner of the location, and when matters were finally settled it was decided to remodel the works according to the English system. For this purpose the manager of the company, Mr. Butchart, visited England and spent some time in examining a number of the best works there. He secured the service of three experienced men to have direction of the works, and after his return the improvements were commenced and carried on to completion. Kilns have been substituted for the cylinder, a new mixing machine has been constructed and an engine of 250 h.p. has been put in to drive all the machinery of the works except that used in the manufacture of heading and staves for barrels. 40 persons employed.

R. P. Butchart, Manager, Shallow Lake, Ont.

## OWEN SOUND STONE CO.

Incorporated March, 1888. Authorized Capital, \$30,000, in shares of \$100.

#### Directors:

S. T. Parker, President,

George Inglis, W. B. Stephens, P. W. Sabiston, Jas. Douglas.

Head Office: W. B. Stephens, Secretary, Owen Sound, Ont.

This company owns and operates quarries as follows: (1) Grey Limestone at Owen Sound, close to navigable water and to Canadian Pacific Railway; (2) Grey Sandstone, on main line of C.P.R., at Orangeville, Ont.; (3) Red Sandstone, on line of C.P.R. at Inglewood; (4) Grey Sandstone, in the township of Mono, County Dufferin; (5) Red Sandstone, township of Caledon, County Peel; all in Ontario. Production averages from 500 to 1,500 cars per annum. 50 men employed 1892, but in busy times the number is largely increased. The company has erected a machine shop on the tableland above the quarry in which hoisting, sawing and planing machinery have been placed, driven by a 25 h.p. engine. The saw and planing machines have been imported from Scotland, and are the same as are used in large stone quarries there. Estimated value of machinery, plant, buildings, etc., \$10,000.

P. W. Sabiston, Manager, Orangeville, Ont.

## OXFORD GOLD MINING CO.

Incorporated under the laws of of the State of New York 1882. Authorized Capital, \$125,000.

## Head Office: J. M. Reid, Manager, Musquodoboit Harbor, N.S.

This company controls some 63 gold areas situate in the Lake Catcha district, near Musquodoboit Harbor, in the Province of Nova Scotia. Engine and machinery equipment comprises:—One 5 drill duplex Rand compressor; five pumps; two 40 h.p. and one 20 h.p. boiler; four hoists; one Blake crusher, and one steam ten stamp mill, equipped with rock breaker, automatic feeders, two 40 h.p. and two 20 h.p. boilers, etc., the whole being of an estimated value of \$10,000. Thirty men employed. Official returns of the gold yield from this property are:—

Year. Rock	Crus	hed.		Gold Yi	eld.			
1882 615	tons	giving	1,017	ounces,	2	dwt.	3	grs.
1883	6.6	. 66	2,575	6.6	15	6.6	19	66
18842,287		66	2,019		19	66	_	
1885		66	1,094	6.6	14	66	_	
1886 492		66	1,683	66	18	66	15	66
1887 886		6.6	3,050	6.6	2	66	_	
1888, 1,559		66	2,161	6.6	15	46		
1889 767		6.6	588	6.6	2	6.6	-	
1890 901	66	66	779		5	66	_	
18912,177	6.6	66	580	66	8	66	****	
1892 (7 months)I,484	66	66	663	61	3	66	_	

## PACIFIC BULLION MINING CO. Ltd.

Incorporated 13th March, 1889. Authorized Capital, \$1,000,000 divided into one million shares of the par value of one dollar each; stock unassessable.

#### Directors:

L. C. Dillman, President.

John H. Stone, | W. B. Cowgill, Frank, T. McCallough.

Head Office: Frank T. McCallough, Secretary, Spokane, Wash., U.S.A.

## PACIFIC BULLION MINING CO.—Continued.

Formed for the purpose of mining, milling, smelting and working ores and minerals contained in the mines known as the Spokane and Trinket, situate at Ainsworth, in West Kootenay mining district, in the Province of British Columbia. Spokane shaft 91 feet deep; 45 feet from surface, levels have been driven 60 feet north and 50 feet south. A tunnel has been run in on the Spokane vein for a distance of 200 feet, and will develop the Spokane vein to a depth of 200 feet below the outcrop of ore. There are also several minor workings on the property. Was not in operation in 1890, pending negotiations for a transfer of stock, which was not successful. Mining was resumed in the spring of 1891. No report, 1892.

General Manager: John Wolgamot.

## PALGRAVE GOLD MINING CO.

ncorporated 30th January, 1889, under the laws of the State of Maine. Capital Stock, \$100,000, in shares of \$1 each, of which, to date, \$85,000 has been subscribed and paid up.

#### Directors:

H. K. Fisher, Isaac's Harbor, N.S., President.

T. R. Gue, Halifax, N.S., Treasurer, | W. H. Harrington, Halifax, N.S., Secretary

## Head Office: Portland, Maine.

Property situate at Isaac's Harbor, in the Stormont district, Guysboro' County, Nova Scotia. Owing to litigation mine has been idle since April, 1889. Writing under date of 27th Dec., 1892, the president of the company says: "The Company has recently obtained from the Privy Council a favorable judgment and the mine will soon be pumped out and thoroughly equipped with plant to resume work."

#### Official returns are:

1888	1,869	tons	rock	crushed,	gave	2,212	OZ.,	15	dwt.
1889	2,927	66	66	66	66	1,745	66	2	66
1890	731		66	66	66		66		
(To 5th April or	nly.)					0,			

# PENINSULA GOLD MINING CO., Ltd.

Incorporated 17th April, 1889. Capital Stock, \$50,000, divided into 1,000 shares of \$50 each.

## Directors:

Robert P. Fraser,	H. G. Ives,
John Yorston,	G. J. Mackenzi

## Head Office: New Glasgow, N.S.

Formed to acquire, hold, lease, sell and convey any mines or natural deposits of gold or gold-bearing rock, ore or earth in any gold district in Nova Scotia, and any gold mining rights or licenses, prospecting or otherwise, in, upon or over any portion of said Province. The owners control some 40 areas on the western side of Cochran Hill; have repaired a 5-stamp mill and steam hoist, and after some twelve months' idleness are again at work in a small way.

Superintendent: R. P. Fraser, Melrose, Guysboro' Co., N.S.

# PETIT ROCHER SILVER MINING CO., Ltd.

Incorporated 1893. Authorized Capital, \$750,000, in 5,000 shares of \$500.

### Directors:

Jerome Boudreau,	Joseph F. Comeau,
Jerome H. Comeau,	John Morrison,
Frdk. Comeau,	J. A. Langis.

Head Office: Jerome Boudreau, Secretary, Petit Rocher, N.B.

Formed to acquire and work the Nigadoo Silver mine, on the Nigadoo River, N.B. Was not fully organized at last report.

### PETO COMPANY.

Head Office: Robert C. Adams, Manager, 41 St. James St., Montreal.

This is a private association of Montreal and Boston capitalists for the purpose of acquiring mineral claims in British Columbia. Their interests comprise among others "Chamblet," "Britonarte," "Bon Ton," "Westland," and "Conundrum," silver claims in the Slocan and Ainsworth districts of West Kootenay; and "Hope," "Golden Fleece," "Rocket," "Freeman" and "Austin Friars" gold claims in the Okanagan District. The development of these claims will be actively proceeded with during the year 1893.

### PETROLIA CRUDE OIL AND TANKING CO.

Incorporated 1874. Capital Stock, \$50,000, divided into 1,000 shares of \$50 each, of which to date, \$49,376.36 has been subscribed and paid up.

#### Directors

Chas. Jenkins	s, President,
J. D. Noble,	J. H. Fairbank.
R. D. Noble,	C. O. Fairbank,
R. Morris,	John Fraser.

Head Office: Chas. Jenkins, President, Petrolia, Ont.

This company owns and operates thirty wells, situate on Lot 12, in the 12th and Lot 12 in the 11th Concessions of Enniskillen, Lot 11 in the 12th Concession Petrolia, and Lot 16 in 2nd Concession Oil Springs, Ont.; average depth, 470 feet; average daily capacity of each, one-half to three-fourths of a barrel. The company has 50 tanks with a storing capacity of about 300,000 barrels. Receiving stations at Oil Springs, Marthaville and three at Petrolia; owns 30 miles of pipe line. It has an oil refinery capable of turning out from five to six hundred barrels of refined oil weekly.

The following statistics have been kindly furnished by the secretary:-

	Bbls. Received.	Bbls. Shipped.
1884	255,768	184,214
1885	299,407	312,554
1886	255,022	240,134
1887	244,979	360,309
1888	285,013	240,950
1889	298,806	341,346
1890	288,330	333,052
1891	294,222	311,215

Estimated value of machinery and plant, etc., \$100,000. Seventeen men and boys employed.

### PETROLIA OIL CO.

Incorporated 31st January, 1881. Authorized Capital, \$40,000, divided into 1,000 shares of a value of \$40 each, of which \$20,040 has been subscribed and paid up.

### Directors:

John D. Noble, Charles Jenkins.

Head Office: Robert D. Noble, President, Petrolia, Ont.

This company owns ten acres of land situate in the township of Enniskillen, in the county of Lambton, in the Province of Ontario. It also operates nine wells, each of an average depth of 460 feet, and yielding in the aggregate five barrels of crude oil per diem. The total production from these wells for the year ended 30th June, 1890, amounted to 1,360 barrels. The company also manufactures the celeptated "Jacques Cartier" brand of refined oil, at Petrolia, Ont.; and they have arrangements made for barrelling oil at Peterborough, Ottawa and Montreal for distribution in those districts. They also do a large lubricating oil business. Thirteen men employed. Estimated value of machinery, plant, buildings, etc., \$7,000.

Managing Director: John D. Noble, Petrolia, Ont.

## PHOSPHATE OF LIME CO. Ltd.

Registered 7th October, 1881. Capital, £50,000 stg., in 5,000 shares of £10 each. Of this amount £35,000 has been subscribed.

### Directors:

Chairman: Augustus Abraham,

Thomas Fuller, Sir J. H. Johnson, Admiral B. C. Mayne, C.B., M.P., Charles Schiff.

### Head Office:

Fleetwood Richards, Secretary, Winchester House, Old Broad St., London.

### CANADIAN AGENTS:

Wilson & Green, 30 St. Francois Xavier Street, Montreal.

This company owns and operates the High Rock phosphate mines in the township of Portland West, Ottawa County, Province of Quebec. The property, which covers some 600 acres, is situate on lots 1 and 2 in the 8th range, and lots 5, 6 and 7 in 7th range, in the township of Portland West, and has been extensively developed. The mines are about two miles from High Rock landing on the Lievres river, connected by gravity tram line, and are distant from the town of Buckingham, on the line of the Canadian Pacific Railway, about 22 miles. They are well equipped with commodious buildings for the miners, offices, stores, etc. Machinery equipment comprises: eight boilers, two 80 h.p., two 30 h.p., three 25 h.p., and one 15 h.p.; one Ingersoll 20x30 14 drill air compressor; one 16x24 7 drill Rand compressor; seven Ingersoll Eclipse drills and two Rand sluggers; nine steam hoisting engines; seven derricks; seven pumps (Knowles, Cameron and Worthington). Owing to depression

in phosphate market the force was reduced to 60 men and boys in 1892. The following returns of the shipments from the High Rock mines are official:—

																								Tons.	
1883.				٠			 																 	4,500	,
1884.							 					 						,					 	5,000	
1885.				*						,							 ,						 	5.732	
1886.													 										 	6,360	
1887.													 										 	5,686	
1888.							 					 	 										 	6,249	
1889.							 						 										 	6,054	
1890.																							 	5,497	
1891.													 										 	3,933	
1892.										ì									ĺ					2.000	

Superintendent: Ashley P. Twidale, High Rock Mines, High Rock, via Buckingham, Ouebec.

# PHILADELPHIA GOLD MINING CO.

This company held 450 gold areas under lease from the Provincial Government, in the district of Brookfield, Queen's County, Nova Scotia; mining operations were mainly confined to Dunbrack and Nelson leads; during the year ended 31st December, 1889, the official returns reported a yield of 1,796 oz. 17 dwt. of gold from 1,472 tons of quartz crushed. In 1890, 1,966 tons of rock were crushed, yielding 1,189 ounces, 2 dwt. gold. In 1891 the mine was sold at public sale in order to wind up the company. It was bought in by a small syndicate who commenced to re-open the mine in Nov., 1891, and at 31st December there was officially reported a yield of 60 ounces, 18 dwt. from 150 tons rock crushed; up to 1st October, 1892, 280 tons of rock giving 166 ozs., 16 dwt. were reported at the Mines Office. The machinery plant comprises 20 stamp-mill, with the necessary equipment of engines and boilers, pumps, winding engines, etc.

# PICTOU CHARCOAL IRON CO., Ltd.

Incorporated under the laws of Nova Scotia, in November, 1891. Authorized Capital, \$200,000, divided into 1,000 Ordinary shares of \$100 each, and 1,000 Preference of \$100.

#### Directors:

Wm. B. Moore, President, New Glasgow, N.S.

Alfred Markham, St. John, N.B.,
J. N. W. Winslow, Woodstock, N.B.,
E. A. Sjostedt, New Glasgow, N.S.,

# Head office: D. R. Grant, Secretary, New Glasgow, N.S.

Formed to manufacture charcoal pig iron on the East River of Pictou, Pictou county, Nova Scotia, and to transact any other business in connection therewith, etc. The company controls a valuable deposit of brown hematite on the Grant farm at Bridgeville; also some 8,500 acres of heavy old-growth hardwood timber land, situate within fifteen miles of furnace site.

The buildings consist of offices, stables and store houses, carpenter and blacksmith shops, a coal shed, (with a capacity of 40,000 bushels), carting house, stack house, and engine house. The shops and furnace buildings are all covered, roof and sides, with corrugated iron, painted on both sides with mineral paint. The working plant proper consists of the following structures: The furnace stack is 50 ft. high with a II ft. bosh and 7 ft. diameter under the hill. The conventional iron shell has

#### PICTOU CHARCOAL IRON CO .- Continued .

been dispensed with and substituted by a crinoline strapping and red-brick shell. This, together with the 15 inch fire brick lining is supported by six cast iron columns, and the bosh is surrounded by a boiler plate mantel, and the hearth by a water cooling cast iron jacket. The tuyers, 6 in number, are of bronze and set in The down comer has a diameter of 36 in., and the bustle pipe 15 water coil breasts. The top of the furnace is provided with a Weimer pat. friction winch and gas seal for facilitating an even distribution of the stock, and to prevent waste of gas. The hot-blast is a modified Cooper-Durham cast iron stove, with 30 V-pipes, built in two sections and provided with two combustion chambers side by side, and so arranged that the cold inlet and the outlet of the heated blast, as well as the two combustion chambers, are placed in the same end of the stove. This arrangement was successfully adopted by the manager some years ago at Katahdin Iron Works, Besides economizing space and blast and gas connections, it facilitates maintaining the blast at a high temperature with a small amount of fuel-gas, the 2000 ft. of heating surface sufficing to keep the 3,000 cubic ft. of air per minute (engine measure) up to 750° to 800° F. The boilers are 4 in number (30 ft. x 36 in.), made of best 16 Dalzel steel, and built in sets of two with separate draft stacks, and independent steam and water connections, and provided with gas valves and combustion chambers similar to those in the hot blast, besides separate grates for wood or coal, in case of shortage of gas. The blowing engine consists of two horizontal blowing cylinders of 5 ft. diameter and 5 ft. stroke, and a pair of horizontal steam engines, 18 in. x 36 in. each, capable of performing the work in case of necessity.

The elevator comprises a double Whitney hoisting machine and two Wood & Co's safety cages. These, as well as the limestone breaker (a Forster "crusher and pulverizer") are run by belt from a horizontal steam engine of about 15 h. p. capacity. For the handling and weighing of the stock and the pig iron, Weimer patent steel charging barrows and Richle's furnace charging and pig metal scales are used.

Water supply has been provided for by building a 25 ft. dam on the Mill Brook, from which the water is conducted 700 ft. through 3 in. wooden pipes to the furnace, besides which a reservoir is built (at an elevation of 75 ft. above the foundation level of the furnace) for collecting the spring water from the hills above, as well as the water pumped from the river; in case of lack of water from the above mentioned sources, a Northey duplex steam pump  $(7\frac{1}{2}$  in. s.c. x  $4\frac{1}{2}$  in. w.c. x 10 in. st.), is performing this work and a series of iron pipes are laid to the reservoir, and to different parts of the work, and fitted with valves, hydrants and hose connections in case of fire.

For the carbonization of the wood, 19 brick kilns have been erected at different places. These are of the round (bee-hive) type, each holding 50 cords of wood, and capable of carbonizing 1,200 cords per annum, which will produce 5,000 bushels of coal. Those built in the woods are of the Plattsburg (conical) type, each holding about 30 cords, with an annual capacity of 700 cords of wood, or three thousand bushels of coal. The present coaling capacity is therefore, about 500,000 bushels per annum, requiring about 1,300 cords of wood. Three more kilns will be built in the spring of 1893, making the total capacity about 600,000 bushels of charcoal, which is the estimated requirement for producing 5,000 tons of pig iron a year.

The wood used for the charcoal making is principally yellow birch, also beach

and maple.

The iron ores on the north side of the East River of Pictou have been opened up in several places between Springville and Sunny Brae and are at present worked by the company in two places on the Grant farm at Bridgeville, and by the New Glasgow Iron, Coal and Railway company, both at Bridgeville and at Black Rock. They are contact deposits between the carboniferous limestones and the Upper Silurian measures, and consist of brown hematites, "residuel precipitated found from the disintegration of the older Silurian rocks above," more or less mixed with pyrolusite in form of nodules and mosses, mostly in the hanging wall, but also as veins or crystals in the deposits themselves. On the south side of the river there are the Weaver and Watson specular ores, but these have as yet not been worked.

The ore deposits worked by the company being situated but a few hundred feet from the furnace, on a hillside of an elevation of about 100 feet above the same, the mining and handling of the ore is rendered especially easy. Two tunnels have been driven, one on the east and one on the west side, back of the furnace. The latter, or

"A" tunnel goes through a seam or vein of gravel ore easily mined, and 10 to 15 ft. in width. After being driven in about 300 ft. a slope was driven up through the ore, at an incline of about 45° south-west, to the surface 60 ft. above, which showed up a

large body of ore, in some places 18 ft. wide.

The ore in No. 2 tunnel is of an entirely different character, being fibrous and compact, and requiring blasting. It is besides richer in metallic iron, nearly free from manganese. This ore was first worked by an open cut on the top of the hill, as it displayed a remarkable deposit of solid limonite, yielding 58% metallic iron, and three to four thousand tons were removed. About 60 feet below this cut the company has now driven a tunnel about 200 feet in the same kind of ore, besides an air shaft (at an incline with the dip of the ore of about 60° s.) and three different levels, all in ore from

The following analyses will serve to give an intelligent idea of the above men-

tioned ores.

cu ores.	Gravel ore from No. 1 tunnel.	Gravel ore from No. 2 tunnel.				
Insoluble matter	12.80 6.75	 8.58				
Metallic Iron	45.05 23.41	 54.83	56.57			
Metallic Manganese	1.29 1.88	 0.50	0.50			
Comb Water	9.45 11.02	 10.00	10,00			
Sulphur	0.02 0.04	 0'41	0.00			
Phosphorous	0'12 0'02	 0.03	0.51			

The variation in manganese and sulphur is, however, even more marked than the above figures indicate, as crystals of pyrolusite and barite are met with here and there among the ore, without any regularity or warning. The intention of the company is to wash and roast the ore before using it in the furnace; but at present it is simply heap-roasted, with wood and charcoal braize at the end of the tunnel track. From here it is afterwards carried on the tramway tracks to the chute above the stockhouse; and being here dumped on iron rails, placed about 2 inches apart, and broken sufficiently to pass through these, it falls in a wire netting (10 gauge 3 x 3 mesh) down

in the stack-house, whereby the dry clay to a large extent is screened through the ore.

The limestone used for flux is quarried at Springville, and is hauled (3 miles) to furnace, costing about 85 cents per gross ton delivered. It contains about 94.0% carbonate of lime; 2.5% carbonate of magnesia; 2.0% insoluble matter.

Ernest A. Sjostedt, General Manager.

# POPE MANGANESE CO.

Incorporated 1889. Subscribed Capital, \$75,000.

#### Directors:

Chas. H. Converse, Newton, Mass., W. C. Pope, Boston, Mass. Alex. Pope, Boston, Mass.

Head Office: Markhamville, N.B.

Formed to buy, lease, sell, own, manage mines and mining lands, property and machinery, and to mine and sell manganese and other ores, minerals and metals, and to do whatever may be necessary therefor or incidental thereto. It controls 1,000 acres of land, situate in the parishes of Sussex and Hammond, in King's county, Province of New Brunswick. The output for 1890 was estimated at 1,800 tons. All high class ores are shipped to company's headquarters at Boston, Mass., for distribution to Canadian and United States points. Furnace ore shipped to Jersey City, for use of Pennsylvania steel-makers. Fifty-four men and boys employed in 1890. Force reduced in 1891. Operations confined largely to prospecting with diamond drill and exploratory work.

### PREMIER OIL CO.

Incorporated 1890. Capital Stock, \$150,000, divided into 1,500 shares of \$100 each, of which, to 1st September, 1890, \$135,000 had been subscribed and paid up.

### Directors:

F. W. Mitchell, Franklin, Pa., President.

J. M. Binham, Toledo, Ohio, Seymour Cunningham, Washington, D.C. R. K. Thomas, Montreal, Que.,

George T. Carter, Pittsburg, Pa., Robert Reid, Montreal, Que., Duncan Robertson, Montreal, Que.

# Head Office: Thomas Kelly, Secretary, Petrolia, Ont.

Formed to manufacture, buy, sell and deal in oil producers and oil refiners' supplies; to sink for natural gas, and to lay down and maintain pipe lines for the transportation of such gas; to put down and work pipe lines for carrying petroleum, etc., etc. The company purchased in June 1890, the property and plant formerly owned and operated by the Producer's Oil Company, of Petrolia. Estimated value of machinery plant, \$9000. Twenty-five persons employed.

General Manager: R. E. Menzie, Petrolia, Ont.

## PRODUCERS TANKING CO.

Incorporated 1884. Capital Stock, \$50,000, divided into 500 shares of \$100 each, of which, to date, \$25,328.63, has been subscribed and paid up.

### Directors:

W. H. Hammond, President.

John Kerr,
J. H. Fairbank,
Jas. McCort,
John Walker.

D. Trotter,
Robt. Morris,
A. T. Gurd,

Head Office: W. H. Hammond, Secretary, Petrolia Ont.

This company owns and operates some nineteen oil wells at Petrolia, in the Province of Ontario; average depth of each 470 feet; average yearly production about 2,000 bbls. The company also carries on the business of storers for the other producers; capacity of tanks about 82,000 bbls. It also owns a pipe line extending for a distance of seven miles around the corporation. Machinery plant includes Northey, McKee and Marwick pumps, engine and boiler, etc. Six men and boys employed.

# PROVINCIAL NATURAL GAS AND FUEL CO. OF ONTARIO, Ltd.

Incorporated 1890, under letters patent from the Federal Government of Canada. Authorized Capital, \$600,000, in shares of \$100 each, with power to increase the amount to \$1,000,000. In March, 1892, there was a quarterly dividend of 1½ per cent. the remaining quarters yielding 1% each; on 1st Jan., 1893, 1% was paid, and it was expected that the March quarter would yield 2%, besides placing an amount carried forward to reserve.

### Directors:

Hon. Peter McLaren, Perth, Ont., President,

N. A. Coste, Amherstburg, Daniel O'Dea, New York, C. N. Payne, Oil City, Pa., John F. Wood, M.P., Brockville, Samuel Rogers, Toronto, E. Strong, Oil City, Pa.

Head Office: T. S. McFarland, Secy.-Treas., 51 Coal and Iron Exchange Bdg., Buffalo, N.Y.; E. M. Coste, M.E., Manager.

The company holds some 72,000 acres under lease in the county of Welland, Ont. To May, 1891, wells had been drilled capable of producing at the mouth of the wells, 30 million cubic feet of gas per day. At that date the company had built an 8 inch pipe line to Buffalo, N.Y., and was delivering gas into a large plant in that city.

Small quantities of the gas yielded by the wells of the company are supplied to consumers in the locality, and at the village of Victoria on the Niagara river, but the great bulk of it is delivered through pipe lines to the Buffalo Natural Gas Fuel Co. This company was organized in 1886, and it has a pipe line 90 miles long from the Bethlehem field in Pennsylvania to the city of Buffalo. But owing to the low pressure in that district, which has been gradually falling, the company turned its attention to the Ontario field, and a contract was made with the Provincial Natural Gas and Fuel Co. under which pipe connection was made with Buffalo in January, 1891, and now this is the chief source of that city's supply of natural gas. The Buffalo company charges consumers 25 cents per 1,000 cubic feet as indicated by house meters; and under the contract terms the Provincial Co. receives 50 per cent. of the rates, which has enabled it to pay dividends as above.

The rock pressure varies in the wells, ranging from 500 to 550 lb., while the yield ranges from 300,000 to 12,500,000 cubic feet per day of 24 hours. The average of fifteen wells supplying the main pipe line is 2,500,000 cubic feet per day as measured in the open air, but it must be much less at the point of consumption, owing to the effect of friction. At Victoria the gas is delivered to consumers under a pressure of 4 to 5 oz.

# QUEENSTON CEMENT QUARRIES.

Capital Invested \$20,000.

#### Owners:

Messrs. Isaac Usher & Sons, Thorold, Ont.

The quarries are located on a property containing ten acres near the village of St. Davids, township of Niagara, County of Lincoln, Province of Ontario. 16 men employed. Average yearly turnout estimated at 24,000 bbls.

The quarry was formerly worked for building stone, but a bed of cement rock underlying the blue limestone having been exposed by the removal of the latter it was found that a new industry could be profitably established. The cement bed varies in thickness from two feet on the west to six feet on the east side of the quarry, but the proportion of lime is too great in the upper part of it so that care has to be taken to cull it out. Messrs. Usher & Sons are lessees of the quarry, but the works are carried on by Mr. Edwin Tyler, who manufactures for them at a fixed price per barrel. The plant is maintained by Usher & Son and consists of two burning kilns and a mill of two run of stones to grind the rock. After being ground it is run through a cylindrical screen of rolled steel of 55 mesh for which Mr. Tyler has obtained a patent. This screen has a capacity of 150 barrels per day, but is run at a 100 barrels. The kilns and grinding mill have a capacity of 600 barrels per day.

# QUEENSTON STONE QUARRIES.

Capital invested to date, \$11,000.

### Owners:

Messrs. P. A. Johnson & Co., Queenston, Ont.

The limestone quarries operated are situate on lot 47, Township of Niagara, Ont. Eighty persons employed. Output 1891, 7,000 yds., 1892, (to 1st Nov.) 6,200 yds. Estimated value of machinery at quarry and works, \$5,000.

# QUESNELLE QUARTZ MINING CO., Ltd.

Incorporated 20th August, 1878. Authorized Capital, \$600,000, divided into 600,000 shares of a value of \$1 each.

### Directors:

Hon. James Reid,
Jas. Mason,
W. A. Johnston,
D. W. McDonald,
Robt. McLeese.

Head Office: W. A. Johnston, Secretary, Quesnelle, B.C.

This company owns 103 acres of mineral land, situate on Hixon Creek, in the Cariboo district, in the Province of British Columbia. A good deal of preliminary work has been done on the claim, but further operations were suspended during 1890, and have not yet been resumed. Estimated value of plant, \$17,485.

# RABBIT MOUNTAIN MINING CO.

Fred. W. Wieland, Superintendent, Beaver Mines, Ont.

Owns mining locations 39 T and 40 T in the Thunder Bay District, Ont. Mines situate five miles from Stanley Station on the Port Arthur, Duluth and Western R. R., and 25 miles from the town of Port Arthur. Equipped with two double drum hoisting engines; one 80 h.p. and one 70 h.p. boiler; one 16 x 24 Ingersoll compressor; four Ingersoll drills; Worthington and Blake pumps; Blake rock-breaker; 10 stamp mill, etc. Mine had changed to present owners at date of report, and a force of men were at work making ready for active development.

# RATHBUN COMPANY.

Incorported by Dominion charter 1883. Authorized Capital, \$2,000,000, of which \$1,500,000 has been subscribed and paid.

### Directors:

F. S. Ratbun, E. W. Rathbun, H. B. Rathbun.

Head Office: E. W. Rathbun, Managing Director, Deseronto, Ont.

While extensively engaged in other lines of business this company operates works for the manufacture of porous and ornamental terra cotta, common brick, drain tile and other products at Descronto, Ontario. Clay is furnished from the properties of the Napanee Cement Works, at Napanee, (a branch of the same company.) 38 persons employed. The average yearly output is estimated at: 1,000,000 common brick; 400 tons terra cotta; 100,000 drain tile.

# RAWDON ANTIMONY MINING CO., Ltd.

Incorporated 1890. Capital Stock, \$50,000, in 5,000 shares of a value of \$10 each.

### Directors:

Robert McNaughton, Truro, N.S., B. F. Pearson, Halifax, N.S., | Charles Annand, Halifax, N.S.

Head Office: B. F. Pearson, Secretary, Halifax, N.S.

Formed for the purpose of acquiring, holding, working, leasing, selling and conveying, any mines in the Province of Nova Scotia, and any mining rights or licenses, prospecting or otherwise, in, upon, or over any portion of said Province. The property is situate at South Rawdon, in Hants county, Province of Nova Scotia, and contains about thirty acres. Four shafts have been sunk, the deepest being thirty feet. After taking out a fair quantity of ore of good grade, the mine was shut down in the summer of 1891 pending negotiations for its transfer to a New York syndicate and up to date has not been re-opened.

Mine Superintendent: Robert McNaughton, Truro, N.S.

# REED ASBESTOS CO.

### Sole Owner:

Dr. James Reed, Reedsdale, Que.

The properties owned cover three hundred acres, and are known as lots 27, 28 and 29, range A, Coleraine, Que. Fifteen men were employed during five months in 1891. The output during that period was as follows: No. I grade, 10 tons; No. 2, 60 tons; No. 3, 70 tons. The engine and machinery equipment at date includes: two 60 h.p. boilers; one 16 x 24 Ingersoll air compressor; seven 3½ in. Ingersoll rock drills; one double-drum Ingersoll hoisting engine; and the necessary pumps, air receivers and attachments to make the plant complete, the whole being of a value of \$12,000.

# REVELSTOKE MINING CO., Ltd.

Incorporated 27th November, 1889. Authorized Capital, £40,000, divided into 4,000 shares of a value of £10 each. Number of shareholders at last return, seven.

### Directors:

Lionel R. M. Doyle, H. Cecil Pelly.

### REVELSTOKE MINING CO.—Continued.

### Head Office:

Wm. Bailey, Secretary, 80 Lombard Street, London, E.C.

### CANADIAN OFFICE:

F. Storer Brown, Secretary, 11 Notre Dame Street, Winnipeg.

The company owns and operates the "United" and "No. 1" silver lead mines, two miles from Hot Springs, (or Ainsworth,) in the Kootenay district, British Columbia, Twenty men employed.

Superintendent: J. Campbell, Revelstoke, B.C.

## RHODE ISLAND MINING CO.

Organized 30 December, 1891.

Up to date has sunk a shaft 200 feet, and expect to be equipped with mining plant in 1893. Ten men employed, 1892.

Manager: Norman Logan, Oldham, Nova Scotia.

# RICHARDSON GOLD MINING CO.

Organized 1892.

### Directors:

A. N. Wintman, W. A. Hewitt, W. L. Lowell, G. A. Pyke, C. F. Andrews,

Thos. Spry, S. R. Griffin.

Head Office: C. F. Andrews, Manager, Isaac's Harbor, N.S.

Owns 126 gold areas at Gold Brook, in the Stormont district, Nova Scotia. 37 persons employed 1892. Equipped with 30 h. p. boiler, winding engine, (3 drums, one 36 in., two 30 in.; two Ball bucket pumps; mill building 33 ft. x 50 ft.; 15 stamps, 750 lbs, driven by a 40 h. p. compound condensing engine. No crushing was done in 1892, but at date of last return, 450 tons were on surface ready for mill.

# RICHMOND SLATE QUARRYING AND MANUFACTURING AND ASBESTOS CO., Ltd.

Incorporated 1890. Authorized Capital, \$150,000, divided into 3,000 shares of a value of \$50 each.

#### Directors :

Joseph Bedard, President, | Thomas Logan, | George Bedard, | L. Jutras, John C. Bedard, | John W. Jones, | J. U. Messier, | W. E. Jones,

Head Office: E. J. Bedard, Secretary, Richmond, Que.

Formed to develop the Richmond Slate Quarry and other property, situate on lots 5 and 6, in the 11th and 15th Ranges of the Township of Cleveland, in the County of Richmond, Province of Quebec, containing in all five hundred and eighty acres. The property is located at a point three miles from the town of Richmond, and is situated directly on the main line of the Grand Trunk Railway, which has a side-track for loading and unloading within a quarter of a mile from the quarry. Several good buildings have been erected, together with machinery for quarrying the slate, including 30 h.p. engine and boiler for hoisting and pumping purposes. Twenty men employed.

### RIVER GILBERT GOLD MINES.

### Owner:

W. P. Lockwood, River Gilbert, Beauce Co., Que.

Owns 60,000 acres of mining rights in the Seigniory of Rigaud, Parish of St. Francis, Beauce Co., Province of Quebec. Property formerly owned by the Canada Gold Co., Ltd. Some of the properties have been worked since 1863. Fifty men employed in 1892, but no returns of gold yield obtainable. Operations mainly confined to the alluvial gravels of the River Gilbert.

# RIVER HEBERT MINING CO., Ltd.

Incorporated 1892. Authorized Capital, \$9,900, in 99 shares of a value of \$100.

### Directors :

Amos Seaman, Gilbert Blenkhorn, Rufus S. Hibbard,

David W. Robb, Harvey Pipe.

Head Office: Harvey Pipe, Secretary, Amherst, N.S.

Formed to mine, quarry, etc., in the Province of Nova Scotia, and to take over the property formerly owned and operated by the Minudie Mining and Transportation Company at River Hebert, Cumberland County. At date of report, was pumping out mine preparatory to beginning work.

Superintendent: Amos Seaman, Lower Cove, Cumberland Co., N.S.

# R. J. DOYLE MANUFACTURING CO. OF ONTARIO, Limited.

Incorporated 1802. Authorized Capital, \$100,000, in 2,000 shares of \$50 each.

### Directors:

R. J. Doyle, President,

R. J. Doyle, Jr., | Robert A. Stark, | T. C. Morgan, | D. C. McDonald,

### R. J. DOYLE MANUFACTURING CO.—Continued.

Head Office: R. A. Stark, Secretary, Owen Sound, Ont.

Operates certain clay beds in the township of Keppel, County of Gray, Ontario, and a works for the manufacture of cement and fire-proof paint near Parkhead station, on the line of the Grand Trunk Railway. (For description of beds see Owen Sound Portland Cement Co.)

# ROCKLAND GOLD MINING AND MILLING CO., Ltd.

### Sole Owner:

H. K. Fisher, Isaacs Harbor, N.S.

The property acquired by Mr. Fisher was formerly owned and operated by the Gallahar Gold Mining and Milling Co., and is situate in the Stormont district, Queen's county, in the Province of Nova Scotia. Only prospecting work done lately. The stamp mill, however, does a great deal of crushing for adjacent mines.

# ROSEDALE PRESSED BRICK AND TERRA COTTA CO., Ltd.

Incorporated 1892. Authorized Capital, \$30,000, in 300 shares of \$100 each.

### Directors:

W. P. Jennings, C.E., Thos. Parker, L. Hine,
D. C. Ridout,
J. D. Edgar.

Head Office: Thos. Parker, Managing Director, Toronto.

Not fully organized at date of printing.

# ROYAL GOLD MINING CO.

Incorporated January, 1891. Authorized Capital Stock, \$50,000, in 500 shares of \$100 each.

#### Directors :

Charles Brown, Boston,

A. Curtis, Boston, J. E. Cushing, Caledonia, G. W. Johnston, Yarmouth, Thos. Parker, Caledonia.

### CANADIAN OFFICE:

Whiteburn, Queen's County, N.S.

### American Office:

Chas. Brown, 839 Albany Street, Boston, Mass.

Formed to mine and smelt gold ores, etc., in the Province of Nova Scotia. Mines at Whiteburn, Queen's Co., N.S. Nothing done in 1892,

## SAANICH LIME CO., Ltd.

Incorporated April, 1890. Capital, \$50,000, in shares of \$100 each.

### Trustees:

Joseph Wriglesworth, Wm. Fernie, Peter C. Fernie.

Head Office: Victoria, B.C.

Formed to acquire by purchase, operate and carry on, and extend the lime-kilns situate on Tod Creek and Highland district, now being carried on at the above-named places, and the purchase of other lands on Vancouver Island, or in the Province of British Columbia.

# SAINT NICHOLAS NICKEL MINING CO., OF ONTARIO.

Incorporated 1892. Authorized Capital, \$500,000, in shares of \$10.

### Directors:

H. W. C. Meyer, Q.C., Wingham, John Legsworth, Toronto.
Henry Lowndes, Toronto, A. W. Harrison, Toronto.
Richard Caddick, Toronto,

Head Office: Toronto, Ont.

Formed to explore for, mine, smelt, treat and refine, sell and export copper, gold, silver, nickel and other minerals, in the Province of Ontario.

# SALISBURY GOLD MINING CO.

Incorporated 1892. Authorized Capital, \$10,000.

### Directors:

W. R. Butler, F. W. Borden, M.P., Barclay Webster, M.P.P.

Head Office: W. D. Sutherland, Secretary, Windsor, N.S.

Formed to acquire and work a property containing fifty gold areas, in the Montagu district, county of Halifax, Province of Nova Scotia. Ross lode: shaft 70 ft.; at a depth of 50 ft., tunnels driven east and west a distance of 70 ft.; width of lode in the drifts from four to seven inches. Skerry lode: Shaft 45 ft.; lode from two to five inches in width. Maynard lode: shaft 50 ft.; lode from three to eight inches. Equipped with five stamp mill and other plant.

Superintendent: Chas. P. Maynard, Montagu, Halifax County, N.S.

# SALT SPRING ISLAND MINING CO., Ltd.

Incorporated 6th May, 1889. Authorized Capital, \$40,000, divided into 8,000 shares of a value of \$5 each.

### Directors :

John Braden,
J. Brethour,
J. L. Stamford,

# Head Office: L. Dickinson, Secretary, 113 Douglas Street, Victoria, B.C.

Formed to work and develop mines, and acquire lands, water rights, etc., on Salt Spring Island and to do all acts and things requisite or convenient for effecting the purposes aforesaid. The time of the existence of the company is fixed at forty-nine years. The property owned consists of some twenty-one acres of mineral land, situate on Salt Spring Island, Province of British Columbia. During 1890 and 1891 a small force (6 men) was at work doing preliminary work. Machinery will be put in the spring of 1892 when more extended operations will be commenced.

Superintendent: H. Eden.

# SARNIA SALT CO., Ltd.

Incorporated 28th July 1892. Authorized Capital, \$20,000, in 400 shares of \$50 each.

### Directors:

Martin J. Woodward, Petrolia, Henry H. Green, Ty. or Moore, Harrison Corey, Petrolia. Wm. Kenleyside, Sarnia. J. H. Kittemaster, Tp. of Moore.

## Head Office: Sarnia, Ont.

Formed to acquire the plant, premises, business, stock-in-trade, credits and assets of every kind and description of the Sarnia Salt Co., and to carry on the business of the said company in the production and manufacture of salt and all other articles that may be made therefrom. To sink and work artesian wells; to procure salt, petroleum oil, natural gas or other minerals; and with the consent of the parties interested to lay down and work pipe lines for carrying and conveying brine, petroleum oils, natural gas and other fluids; and, for the purposes aforesaid, to manufacture barrels and to buy, sell, or deal in any, or all of the articles aforesaid; and to enter into contracts and do all such other matters and things as are necessary, incidental or conductive to the due attainment of the said objects or any of them.

# SAULT STE. MARIE NICKEL MINING AND CONTRACT CO.

Incorporated 1891, under the laws of the Province of Ontario. Authorized Capital, \$45,000, in 9,000 shares of \$5 each.

#### Directors:

John McKay, Sault Ste. Marie, Ont., President,

J. Dawson,
D. M. Brodie,
E. S. B. Sutton,
L. F. Bedford.

Head Office: D. M. Brodie, Secretary, Sault Ste. Marie, Ont.

Formed to explore, develop and treat nickel and other minerals, and to establish agencies in the United States and Great Britain for the sale of mineral, timber, agricultural and other lands, etc. Holds the north east quarter of lot 6, concession 8, in the township of Drury under option until November 1892. Expect to do some mining work in the spring of 1893.

# SHAFER GOLD AND SILVER MINING CO.

Registered 16th December, 1892 Authorized Capital, \$400,000.

Head Office: Ainsworth, B.C.

Formed to carry on the business of mining for gold, silver, copper, lead, zinc and other minerals in British Columbia, the State of Washington, and at other places in the United States and in British North America.

### SHEBANDOWAN MINING CO.

Incorporated under the Ontario Joint Stock Companies Letters Patent Act, 25th March, 1875. Capital, \$1,000,000, in 100,000 shares of \$10 each, fully paid up.

#### Directors:

J. J. Vickers, President, Toronto,

Walter McDermott, New York, M. L. Sibley, Detroit,

Nicol Kingsmill, Sec.-Treasurer, Toronto.

Head Office: Toronto, Ont..

The property owned by this company consists of mineral locations: A1, containing 228 acres; A2, 320 acres; A3 302 acres; A4 and A5, 462 acres. A6, 379 acres; A7, 300 acres; 26 B, 180 acres; 27 B, 323 acres; 28 and 25 B, 404 acres; 29 B, 321 acres; 30 B, 320 acres; 31 B, 320 acres; 32 B, 320 acres; 33 B, 160 acres; 34 B, 160 acres; 4 H, 160 acres; 5 H, 320 acres; 6 H, 160 acres; 7 H, 320 acres; 8 H, 320 acres; 9 H, 80 acres; containing in all 5,859 acres, situate near Jack Fish Lake, in the township of Moss, in the district of Thunder Bay, Ont. Not in active operation 1892.

# SILVER CENTRE MINING CO., OF ONTARIO, Ltd.

Incorporated 20th June, 1890. Nominal Capital Stock, \$300,000, in shares of \$10 each. Of the \$300,000 Capital Stock, \$200,000 have been allotted to the owners of the location R 64 in consideration of conveyance of same to the company.

### SILVER CENTRE MINING CO .-- Continued.

### Directors:

John Flett, Fresident,

Lt.-Col. G. A. Shaw,
Henry Lowndes,
S. C. Duncan Clark,
Robert McClain,

S. J. Dawson,
O. A. Howland,
R. Caddick,
W. H. Hunter,

Thomas Claxton.

# Head Office: W. H. Hunter, Secretary, 17 Equity Chambers, Toronto, Ont., Cor. Adelaide and Victoria Streets.

Formed to acquire, work, and further develop mineral lands in the Province of Ontario, more particularly mining location R 64, in the township of Lybster, in the district of Thunder Bay. The property contains 160 acres freehold, situated in the Silver Mountain region of Thunder Bay district, and is within 40 miles of Port Arthur, the head of navigation on Lake Superior. It is about a mile from the Port Arthur, Duluth & Western Railway; is well watered and contains an abundance of timber suitable for mining operations. The government waggon road passes through the location. In 1891 the Company expended \$1,000 in further prospecting the property of the company. The results were satisfactory and the company is now negotiating for a working capital,

# SILVER CHIEF MINING CO.

Incorporated under the laws of the State of Minnesota, 1892. Authorized Capital, \$500,000, in shares of \$1.

### Directors:

M. N. Price, C. L. Mandel, Fred. M. Hutchinson, F. E. Mix, B. F. Moore, F. M. Hutchinson, F. L. Faver, W. B. Thayer,

# Head Office: F. M. Hutchinson, Secretary.

Owns 70 acres of mineral land, in the district of Thunder Bay, Ontario, on which some prospecting has been done for silver.

# SILVER LAKE MINING CO.

Incorporated under the laws of the State of Minnesota, 23rd April, 1888. Authorized Capital, \$2,000,000, in shares of \$10.

#### Directors:

H. R. Tinkham, A. D. Cummings, Emery Tinkham, J. H. Hillyer.

# Head Office: Emery Tinkham, Secretary, 216 E. 4th Street, Duluth, Minn.

Formed to acquire and develop a property containing eighty acres of mineral land in the district of Thunder Bay, Ontario, on which some prospecting for silver has been done to date.

# SILVER QUEEN MINING CO.

Incorporated 1892. Authorised Capital, \$500,000, in shares of \$100.

### Directors :

G. W. Stephens, Montreal,

Wm. Dalby, Victoria B.C., Wm. Strachan, Montreal, Dr. Lefevre, Vancouver, B.C., F. J. Claxton, Victoria, B.C.

Western Office: Fred. J. Claxton, Secretary, Victoria, B.C.

Head Office: G. W. Stephens, President, 18 St. Alexis St., Montreal.

Formed to purchase and carry on mining on the Silver Queen mining claim, situate on Toad Mountain, in the Kootenai District, British Columbia. Mine distant by waggon road from the town of Nelson, six miles. Fifteen men employed 1892.

Managing Director: j. E. Boss, Spokane, Wash.

### SIWASH CREEK BEDROCK FLUME CO., Ltd.

Incorporated March, 1893. Authorized Capital, \$50,000, in shares of \$10.

### Directors :

Henry T. Ceperley,

George de Wolff, J. M. Buxton, Johann Wulffsohn, Edward Mahon.

Head Office: Vancouver, B.C.

Formed to take over and acquire three mining leases know as the "Siwash Creek Syndicate Leases," situate on Siwash Creek, Yale district, B.C., granted to J. T. Nelson, B. F. Dunn and W. H. McLaren; to carry on the business of hydraulic or other process or processes of mining; to own and construct ditches, flumes, or other systems of water-ways; to purchase, own, operate, lease and sell or lease mines, minerals, and water and water-ways; to acquire water leases and water rights from the Government, etc.

### SLOUGH CREEK MINING CO.

Incorporated under the laws of the State of Washington, in January, 1892. Authorized Capital, \$500,000, divided into 500,000 shares of a value of \$1 each.

### Directors :

W. H. Fife, President,

W. J. Magee, Hon. Henry Drum, Hon. John Grant, J. D. Caughran, E. N. Ouimette, Charles Ramos.

# SLOUGH CREEK MINING CO.—Continued.

Head Office: Hon. Henry Drum, Secretary, Fife Block, Cor oth Street and Pacific Ave., Tacoma, Wash., U.S.A.

Formed for the purpose of acquiring and developing mines, principally the auriferous alluvial deposits in the Cariboo district, Province of British Columbia, The company controls a fifteen-year' lease of a grant from the local Government, embracing an area three miles in length, by one-half mile in width, of the bed or valley of Slough Creek. The following is an excerpt from the directors Report submitted to the shareholders on 21st September, 1892:

"As has been explained to the shareholders personally, the company originally purchased a Jetting Process machine with which to sink the prospect holes. Other machinery and material have been purchased from time to time as required and as the work progressed.

Mr. Charles Ramos, General Superintendent, reports that after the preliminary work of setting up the machinery and obtaining water, the work of boring was begun upon the first hole in July, bed rock being reached at a depth of 41 feet. Some delay was caused in sinking the first hole owing to the omission of steel shoes, which should have been forwarded with the Jetting machine from the factory.

August 1st, the second hole was begun and bed rock reached August 11th, at a depth of 43 feet. August 13th, the third hole was begun and bed rock reached August 19, at depth of 45 feet. As will be observed up to this time the slope of bed rock was very gradual. August 22nd, the fourth hole was begun and bed rock reached September 15th, at a depth of 245 feet. This depth leads the Superintendent and Trustees to believe that the old channel has been reached and as this is the desired object and purpose of prospecting and as the season is late, winter setting in early in Cariboo, it has been decided to sink a shaft at a point selected for its eligibility near No. 4 prospect hole."

# SOUTH FORKS HYDRAULIC AND MINING CO.

Incorporated 1892. Authorized Capital, \$150,000 in 150,000, shares of \$1.

### Directors :

W. Polleys, John K. Barker, John R. Smith,

Head Office: Quesnelle Forks, B.C.

Formed to operate Hydraulic or other process or processes of mining; to own and construct ditches, flumes or other systems of water-ways; to purchase or otherwise acquire, own, operate and sell or lease mines, minerals, water and water-ways; to do and perform all such other acts and things as are incidental or conducive to the attainment of the above objects, or any of them.

# SOUTH UNIACKE GOLD MINING CO.

Organized 1892. A private company as follows:

### Owners:

George E. Forsyth, Halifax, N. S. erley, N.S., J. H. Austen, Halifax, N.S. A. A. Hayward, Waverley, N.S.,

Head Office: 124 Hollis St. Halifax, N.S.

This company controls some 60 gold areas at South Uniacke, in the county of Hants, Province of Nova Scotia. Mine situate about I mile from South Uniacke siding on the line of the Windsor and Annapolis railway. Adjoins the Thompson and Quirk property, returns from which are published elsewhere in this issue. Work to be begun in spring of 1893.

# SPOKANE AND GREAT NORTHERN MINING CO.

Incorporated under laws of the State of Washington, 1892. Authorized Capital, \$2,000,000; Supplementary article to be fyled January, 1893, increasing Capital to \$5,000,000.

### Directors :

H. C. Walters, President, A. B. Keeler, Vice-Fres., and Treas., H. W. Hoyt, Sec. etary,

Chester F. Lee, Manager.

Head Office: 320 Rookery, Spokane, Wash.

Formed to operate in the Pacific North-West. Owns in Boundary Creek camp, Osooyos Division, Yale District of British Columbia: -- Gold Claims: "Mountain Osooyos Division, Yale District of British Columbia:—Gold Claims: "Mountain Chief," "Great Northern," and half the Goid Bar. Silver Claims:—"Providence," "Number 8," "Stanton," "Ellensburgh," "Opher," "World's Fair," one half. "Silver-Lead":—"American Boy," three quarters; "American Girl," one third; "Yankee," one third; "Uncle Sam," one half; "Black Bess." Placer ground on Boundary Creek, 160 acres. In Fairview Camp, Osooyos Division of Yale District, B.C.:—Gold: "Valley View," one half.

Operations for season of 1892 consisted of sinking shaft on the Mountain Chief to death of forty-two feet and running an open cut for two hundred feet; also shaft of

to depth of forty-two feet and running an open cut for two hundred feet; also shaft of twenty feet and several short open cuts. On the other claims of the company the assessment work only was done, but a considerable amount was also expended on road making and building houses.

A Tremain steam stamp-mill was erected at Boundary Falls, having a capacity of five tons per twenty-four hours. Experimental runs were made with this mill on the gold ores of several claims. An experimental plant for concentration of silver-\$5,000. It is intended to add to this in 1893. The immense water-power afforded by the falls of Boundary Creek will be developed as soon as the power can be utilized. These falls and their approaches are on the "Great Northern" mining claim. The average number of men employed during the season has been ten. It is the policy of the company to develop each claim, at least enough to obtain a Crown grant or patent and as a means of knowing where permanent and systematic development will give the best results.

# STADACONA SILVER-COPPER MINING CO.

Incorporated 1891. Authorized Capital, \$100,000.

### Directors :

Wm. Wllson, President,

John Grant, P. C Dunlevy, F. J. Claxton, W. H. Ellis.

# STADACONA SILVER-COPPER MINING CO.—Continued.

Head Office: F. J. Claxton, Secretary, Victoria, B.C.

Manager: J. E. Boss, Nelson, B.C. (resides Spokane, Washington, U.S.A.)

This company owns and operates the "Grizzly Bear" mining claim, located on Toad Mountain in the Rootenay district, Province of British Columbia. The ore is the same in character and value as that of the "Silver King." It is estimated that the first-class ore will run about 200 oz. in silver, and from 18% to 20% in copper; the second class, 80 oz. in silver and from 10% to 15% in copper. The ore bodies average from 4 to 5 ft. of this character of ore. Writing under date of 16th November, 1892, Mr. Boss, says,—

"The company has done in development work during the past year, about 410 ft. tunnelling along the vein, and about 100 ft. in winzes and cross-cuttings; the property is looking very well indeed. Operations were suspended the 1st of November until the spring, awaiting transportation facilities when the company will commence shipping ore."

# STANDARD ASBESTOS CO., Ltd.

Incorporated October, 1890. Authorized Capital, \$100,000, divided into 100 shares of \$100 each.

### Directors:

Hon. J. E. Campbell, Hamilton, Ohio, F. J. Falding, Cleveland, Ohio.

D. Ufford Jennings, New York, R. H. Martin, Brooklyn, N.Y.

Head Office . D. U. Jennings, Secretary, 59 Broadway, New York.

Formed to acquire by purchase, lease, location or otherwise, and hold asbestos and other mineral lands, locations, mining rights, limits or any interest therein; or lands supposed to contain minerals or any interest therein. The property acquired contains 200 acres, and is situate in the the township of Elzevir, in the county of Hastings, Province of Ontario. No work had been done up to January, 1893.

# STANDARD GOLD CO.

(See also Oldham Gold Company).

Organized 1891. A private company consisting of the following:

### Owners:

John E. Hardman, M.E., Oldham, N.S., | Frederick Taylor, Lowell, Mass.

Head Office: John, E. Hardman, M.E., Oldham, Nova Scotia.

This company holds a property containing 384 gold areas, situate in the district of Oldham, Halifax county, Province of Nova Scotia. Mines situate about three miles

from Enfield station on the main line of the I. C. Railway. Property operated since 1884. East shaft (Dunbrack lode), 470 feet; main shaft, 480 feet, connected with East shaft by 450 ft and 350 ft. levels. Levels have been driven for over 3,000 ft. on the vein. Aggregate openings 5,000 feet. Average persons employed 35. Plant comprises; steam winding engine, 15 h.p., cylinder 9 x 8, drum 36 x 30; Rand compressor operating two drills; one pumping engine operating 5 in. Cornish pump. Quartz is crushed by contract with the Oldham Gold Co. at its mill.

# STANLEY GOLD MINING CO., Ltd.

Incorporated 23rd August, 1890. Capital Stock, \$40,000, in 400 shares of \$100 each, of which, to 1st September, 1890, 200 shares of a value of \$20,000 had been subscribed and paid.

### Directors:

John Bryson, M.P., Fort Coulonge, Que. John McDougald, M.P., Westville, N.S., | Duncan McCuaig, 15-Mile Stream, N.S.

## Head Office Westville, Pictou County, N.S.

Objects: (a) Acquiring, holding, working, mining, leasing, selling and conveying any mines or natural deposits of gold, or gold-bearing rock, ore or earth at Ffteen Mile Stream gold district, in the county of Halifax, and elsewhere in Nova Scotia, and any gold mining rights or licenses, prospecting or otherwise, in, upon, or over, any portion of said Province. Official returns are as follows: 1890, 549 tons rock crushed, yielding 121 ounces 13 dwt. 8 grs. gold; 1891, 572 tons rock crushed, yielding 98 dwt. 3 grs. 25 men employed in 1890, but force reduced and little or nothing done in 1891 and 1892. Equipped with 10-stamp mill (water power); steam hoisting and pumping gear and other plant.

### STAR GOLD MINES.

# E. B. Haycock, Owner, 46 Sparks Street, Ottawa.

These mines are situate on a property extending over 1,500 acres, on the banks of the River Du Loup, and are situate about one mile from the village of Jersey Mills, and twelve miles from St. Francis station, on the line of the Quebec Central Railway. Mining on the alluvial gravels of the Du Loup was begun in the summer of 1892, a force of sixteen men being employed. Over two miles of steel piping have been laid, and there has been built a drainage dam 250 ft. long, 8 ft. high, with a face 24 ft. Several quartz veins have also been uncovered on the banks of the stream; was being equipped with suitable working plant at date of report. The machinery comprises engine and boiler, three stamp prospecting mill etc.

Manager: Louis Gendreau, Jersey Mills, Beauce Co., Que.

# STEADMAN QUARTZ MINING CO., Ltd.

Incorporated 16th December, 1886. Authorized Capital, \$200,000, divided into 200,000 shares of a value of \$1 each.

### Directors :

Hon. James Reid,
J. H. St. Laurent, Joseph Mason,
W. A. Johnston, P. C. Dunlevy.

# STEADMAN QUARTZ MINING CO.—Continued.

Head Office: W. A. Johnston, Secretary, Quesnelle, B.C.

Formed to acquire and work lodes or veins of gold and other minerals in the Province of British Columbia. Company owns a mineral claim 1,500 by 600 feet in extent. No work done in 1890, pending negotiations with an English syndicate to whom it has been bonded. Writing under date of 30th May, 1891, the secretary says: "Our geographical position is very much against the development of the mines (which are believed to be paying ones), owing to the distance from railway facilities and consequent cost of machinery required to prove their worth."

# STEVESTON NATURAL GAS & DEVELOPMENT CO.

Incorporated 1891. Authorized Capital, \$50,000, in 500 shares of a value of \$100 each.

### Directors:

A. M. Beattie, J. W. Vaughan, H. F. Keefer, D. McGillivray,

Head Office: J. W. Vaughan, C.E., Vancouver, B.C.

Formed with power to dig, bore and mine in and about the townsite of Steveston at the mouth of the Fraser River and elsewhere in the Province of British Columbia. A number of test holes to a depth of 50 feet have been put down, but no systematic drilling for gas has been done yet pending reports upon the venture.

# STRAIGHT LAKE MINING CO.

Incorporated 11th November, 1891. Authorized Capital, \$300,000, in shares of \$5.

#### Directors:

W. B. McMurrich, Q.C., President,

James Todhunter,
W. D. Wilson,
John Bruce,

Dr. A. R. Gordon,
Dr. T. H. Graham,
W. S. Tennant.

Head Office: Harry Vigeon, Sec.-Treas., 15 King Street West, Toronto.

Formed for the purpose of carrying on mining operations in the district of Algoma in the vicinity of Straight Lake and elsewhere, in the Province of Ontario. The property owned is known as lot IX in the 6th concession, township of Moncrieff, 155½ acres in extent. Operations to be commenced in spring of 1893.

### STRATHYRE MINING CO.

Incorporated by Dominion Charter 1893. Authorized Capital, \$125,000, in shares

### Directors:

Duncan McIntyre, Montreal, ntreal, W. C. Van Horne, Montreal, Toronto, Chas. R. Hosmer, Montreal, Richard B. Angus, Montreal, Herbert C. Hammond, Toronto, Louis J. Forget, Montreal,

T. G. Shaughnessy, Montreal.

Head Office: G. Atwood, M.E., F.G.S., Fairview Camp, Vernon, B.C.

Formed to acquire by purchase, location or otherwise, a tract of mineral lands in the Province of British Columbia and elsewhere, in the Dominion of Canada, and to work and develop the resources of the same. In 1892 owned and operated four claims at Fairview Camp, Osoyoos district, Okanagan Valley, B.C., known as the "Brown Bear," "Rattler," "Ontario," "Wynn M." Equipped with ten stamp-mill, sawmill, 20-h.p. engine and other plant to be increased in 1893. Small force employed.

### STYLES MINING CO., Ltd.

Incorporated 1874, Capital Stock, \$500,000, divided into shares of \$50 each, of which to date \$300,000 has been subscribed and paid up.

### Directors:

Lt.-Col. Chas. J. Stewart, President, Halifax, N.S.,

Hon. Judge Townshend, Halifax, N.S., J. S. Hickman, Amherst, N.S. J. Robson Lamy, Amherst, N.S.

Head Office: J. N. Sharpe (Interim Sec.), Amherst, N.S.

This company holds under lease some five square miles of coal areas at Stanley, Cumberland county, Province of Nova Scotia. Mr. John Rutherford, formerly In-

spector of Mines for the Province, reports on the property as follows :-

"With respect to the seams of coal on the Styles property, as I have personally examined those that have been opened, I can speak with confidence as regards their general character. I have subjected the coal from two of the seams to practical test, and I find the quality of the coal excellent. It possesses great heating properties, is fairly free from sulphur, leaves a reddish ash of moderate proportion, and can be worked of merchantable size. Another feature of importance in view of the prospective development of the iron industry in Nova Scotia, is its adaption to the production of coke. I submitted some of the coal to experimental trial in a coke oven, and I was pleased to have, as a result, a clean, compact and strong looking coke." Present depth of shafts: Robinson, 70 ft. vertical; Robinson Slope, 137 ft.; West Slope, 140 ft.; levels aggregate 350 ft. About 490 tons raised to date. Not opened in 1892.

# SUDBURY MINING CO., Ltd.

Incorporated 28th December, 1888. Capital Stock, \$100,000, in 10,000 shares of \$10 each, payable 25 per cent. on allotment, 25 per cent. in thirty days, and balance on call of not less than thirty days.

### Directors:

D. George Ross, President, R. McClain, Vice-President.

Head Office: Geo. Dunstan, Sec.-Treasurer, 104 Bay St., Toronto, Ont.

Formed to acquire and work the north half of lot 6, 3rd concession, township of Denison, in the Province of Ontario, consisting of 160 acres. Some prospecting was done in 1891, but no mining in 1892.

### SUDBURY NICKEL CO.

Incorporated 1891. Authorized Capital, \$500,000, in shares of \$50.

### Directors:

J. Wright, Toronto, Ont.
G. S. Crawford, W. M. Richards,
W. M. Richards, A. B. Cameron,
W. S. McK. Lindsey.

Head Office: A. B. Cameron, Secretary, Toronto, Ont.

Formed to explore and work nickel and other minerals in the Province of Ontario. Not in operation 1892.

# SYDENHAM MICA AND MINING CO.

Incorporated 10th May, 1889. Capital Stock, \$250,000.

#### Directors:

Isaiah Smith, Sydenham, Ont., President,

J. P. Lacey, Sydenham, Ont Dr. R. L. Burrage, Newark, N.J., H. S. Dunn, Newark, N.J.

Head Office: Jonathan P. Lacey, Sec-Treas., Sydenham, Ont.

This company acquired the mineral properties formerly owned and operated by Messrs. Isaiah Smith & Co., of Sydenham, and now carry on the business of miners, shippers and dealers in mica, phosphate and other minerals. The company operates the Eel Lake and other mines in the township of Loughboro' Ont. Men employed at mines and works, from 20 to 30.

# SYDNEY AND LOUISBURG COAL AND RY. CO., Ltd.

Registered 13th April, 1885. The Capital consists of £50,000, in 10 per cent. cumulative first preference shares of \$10, with £30,000, or £6 per share called up; £14,560 in fully paid 6 per cent. non-cumulative second preference shares of £10; and £250,000 in fully paid ordinary shares of £10. After the full preferential dividends have been paid, two thirds of the balance of net profits are to go to the ordinary shareholders, and one third to the first preference shareholders. Out of the accumulated net earnings to 31st December, 1883, the arrear dividend on the first preference shares to 31st December, 1882, was paid; out of the net profits of 1884, one half year's dividend on the first preference capital was paid; for the next four years there was no dividend; in respect of 1889, 15 per cent. was paid on the first preference shares, and for 1890, 10 per cent.; 1891, 5 per cent.

### Directors:

G. W. Medley, Chairman,

J. G. Mills, T. G. Mills, C. J. Russell, E. A. Smith,

### Head Office:

W. Roland Hart, Secretary, 43 Lothbury, London E.C.

### CANADIAN OFFICE:

# D. J. Kennelly, Agent and General Manager, Sydney, C.B., N.S.; James McVey, Manager; C. S. Keefe, Accountant.

Formed to take over the property of the Cape Breton Company, Limited, (registered 20th November, 1873,) and to carry on the business of mine and coal owners, etc. At date the company holds under lease, and otherwise, an area containing sixteen square miles of coal lands, near Sydney, in the county of Cape Breton, Province of Nova Scotia, upon which are situated the "Schooner Pond," "Lorway," and "Emery" collieries.

Reserve Colliery—Situated at Bridgeport Basin, two and one half miles from Glace Bay; average yearly output, 131,000 tons; 134 persons employed. Norman McKenzie, Underground Manager.

Phalen seam, averages 8 ft. 8 in.; dip, I in I3; worked by two slopes, of which the "Main" is 2,500 ft., and the "French," 3580 ft. long; vertical depth about 267 feet.

System of working-Pillar and room.

Ventilation—By furnace.

Lamps in use---Monongahela.

Hoisting engines—Two winding engines 22 in. cyl., 3½ ft. stroke; geared 2: 1; drum, 4 ft. dia.

Pumps—One pumping engine, 15 in. cyl., 8 in. water cyl., 24 in. stroke; one Cameron pump, 14 in. steam cyl., 8 in. water cylinder, 18 in. stroke; one plunger double, 6 in. diameter, 8 in. stroke.

Boilers -Nine boilers 3ft. dia., 30 ft. long, flash flues.

Screens -Three in use, 20 ft. long.

Emery Colliery—Situate beteen the Lorway and Reserve mines; ouput for seven months working in 1891, amounted to 47,414 tons, and for 1892, 57,080 tons. 93 men and 19 boys employed. Samuel Lee, *Underground Manager*.

Ross seam worked, averages 5 ft.; dip, 1 in 12; shaft, 80 ft. deep.

System of working-Pillar and room.

Ventilation-Natural.

Lamps in use -Monongahela,

# SYDNEY AND LOUISBURG COAL AND RAILWAY CO .- Continued.

Winding engine—One engine, 2 levelling cyl., 15 in. stroke, 3: 1 running. Pumps—One No. 6 Cameron, long stroke; one No. 5, long stroke; one No 4. Boilers—Three, 3 ft. dia., 30 ft. long, flash flues.

Screens—Two, each 20 ft. long, by 6 ft. wide.

Compressors—One 20 x 30 piston inlet Ingersoll compressor, with a capacity for twelve Sergeant coal cutters; eight Sergeant coal mining machines; two Sergeant coal drills, complete with augers and attachments, and a complete plant in the shape of boilers, air receivers, piping etc. Winding engine in the pit driven by air.

At the Annual General Meeting of the Company held in 1892, the Chairman explained the operations for the previous year as follows: - "You will see that last year we raised 170,863 tons as against 155,907 in 1890, and 121,660 tons in 1889. That is the largest quantity ever raised by this company, and under ordinary circumstances we should have had a very fair profit to show, but owing to causes which I shall tell you about, the anticipated profits though made could not be kept in the coffers of the company, but had to a large extent to be disbursed. I will now tell you how that came about. In the first place the general repairs and construction cost £1,328 more than in the previous year, and the reason is this—there was an accident to the Sydney Pier in April, 1891, from a heavy impact of running ice. Of course repairs had to be made, but the outlay was increased by the discovery of a large amount of dry rot in the timbers of the pier. A report was obtained from the provincial engineer, and the repairs were effected as far as could be done, and there is still some small work to do on this account. Then we had to meet a rise in wages of £1,200. • A demand had been made from the working miners in Cape Breton for an increase of wages, in some cases amounting to 15 per cent, on all the collieries. That was 6 cents or 3d. a ton, but negotiations resulted in this, that a concession by all the collieries was made to give 3 cents or  $1\frac{1}{2}$ d. or  $7\frac{1}{2}$  cts. per ton. Then we had the heavy item of £439 for new piping for water supply. The supply of water at the mines was failing, and increasingly so year by year. The Emery was found unfit on account of its victous action on the boilers, beside being insufficient during the summer months and having to be hauled by carts, and a Fox-Walker locomotive. A heavy charge was involved, and the conclusion was come to to lay a 3-inch pipe for 3,200 ft. from a brook giving a supply which was continued to where the Emery boilers were placed. These three sums, gentlemen, make a total of £2,967 off the year's profit. But as the report tells you there were other charges on the revenue of the year. The first to which I shall call attention was £1,968 by way of depreciation. £1,762 was charged as shown in the statement presented last year, but as you are now aware we are acquiring a fresh coal area, having to a great extent exhausted one of the areas now in our possession. We bought that new area for £3,000 and the payments for it are spread over five years, about £600 every year. We are writing off one-third of all the payments we make until the whole of that £3,000 is exhausted, and if we add to the  $\mathcal{L}_{1,762}$  of which I told you  $\mathcal{L}_{206}$ , a third of the  $\mathcal{L}_{600}$ , you will find that comes to about  $\mathcal{L}_{1,968}$  for depreciation, as shown in the accounts. Then that  $\mathcal{L}_{1,762}$  arises from our writing off the payments on account of the stone drift and the new cars. This is the second year that amount has been written off. After that this charge will disappear from the accounts. Then, again, we, in extending our operations, opened up the Emery Mine, and £845 is charged against revenue account this year for that. That also is a charge which has been spread over three years, and after the current year, that is to say 1892, payments on this account will also cease. These two charges of £2,813 and £2,967, make a total of £5,780 against this year's revenue account, which will fully account for the small balance left of £1,120. Then the question is what are we to do with that amount. Of course, we wish to divide it in the shape of dividend, and, adding it to the amount brought forward last year (£554) we are enabled to pay 5 per cent, and absorb £1,500 of the £1,670 which stands at the credit of revenue account."

# SYMON-KAYE SYNDICATE, Ltd.

Incorporated August, 1892. Authorized Capital, £12,000 stg., in £1 shares.

### Directors :

C. O. Rogers, Patrick C. Don,
Alfred Woodhouse.

Head Office: 5 Lawrence, Pounteny Hill, London, E.C., England.

### CANADIAN OFFICE:

Alfred Woodhouse, F.G.S., Managing Director, Montagu, N.S.; A. P. Mc-Quarrie, Manager; Lucius J. Boyd, Consulting Engineer.

The company controls 108 gold areas in the Montagu district, Halifax county, Nova Scotia. Mines at Montagu, five miles by road from the city of Halifax. Property was being opened and equipped with plant at date of last report.

### TACHE GOLD MINING CO. OF ONTARIO,

Incorporated 1892. Authorized Capital, \$500,000, in shares of \$1.

### Directors:

S. Barfoot, Chatham, Ont.

J. S. Butler, Chatham, Ont. | George C. Scott, Chatham, Ont.

### Head Office: Chatham, Ont.

Formed to acquire and work mineral lands within the district of Rainy River, Province of Ontario. Was being organized at date of report.

## TEMPLETON ASBESTOS MINING CO., Ltd.

Registered 1891. Authorized Capital, £25,390 stg., in 2,500 ordinary shares of £10, and 390 founders' shares of £1.

### Directors :

R. Wissmann, Dulwich, England, Iresident,

J. Werner, Richmond, England, E. Schwaste, London, England. C. R. Hammer, London, England, H. Meyer, London, England.

Head Office: 4 Hercules Passage, Threadneedle Street, London, E.C.

### CANADIAN OFFICE:

C. Circkel, Resident Engineer and Manager, East Templeton, Que. (Perkins Village P.O.)

Formed to acquire asbestos mines, mining rights and land containing, or likely to contain, asbestos, in the township of Templeton, county of Ottawa, Province of Quebec; and with a view thereto to carry into effect an agreement made between Carl Koenig and the company. An average force of 25 men employed in 1892. Property contains 150 acres, situate on Lot 11 in the 8th range, township of Buckingham, Que. Mines situate by road seven miles from East Templeton station.

### Estimated Mineral Raised to 1st August, 1892.

60	tons,	run of mine, at	\$17	0.			. ,							. 5	\$10,200
175	66	small fibre at	3												5,250
250	66	serpentine at	2	8.		٠,					٠			٠	2,000
														- 97	\$17,450

Machinery estimated to be a value of \$2,500.

# TEMPLETON AND NORTH OTTAWA MINING CO., Limited.

Registered 14th June, 1888.

Authorized Capital, £50,000, in shares of £10 each.

### Directors:

J. Blackwood Greenshields,
George Moffatt,
J. J. Greenshields,
A. T. Paterson,
J. Blackwood Greenshields,
Wm. S.
James

Wm. Smith, James A. Gillespie, E. S. Clouston.

### Head Office:

Messrs. Wm. Smith & Co., 10 Corn St., Bristol, England.

### CANADIAN OFFICE:

A. T. Paterson, St. Francois Xavier St., Montreal, Que,

Formed for the purpose of adopting an agreement between Wm. Smith & Co., of the first part, the Bank of Montreal of the third part, and the Templeton and North Ottawa Mining Co. of the fourth part; for the purpose of acquiring phosphate lands in the Templeton district, Ottawa County, in the Province of Quebec, in all 3,748 acres in extent. The consideration for the property was £25,000, in fully paid shares. In 1886 steam machinery was introduced at the "Sheppard Pit," lot 8, in 10th range, and mining carried on for about 16 months. During that period 574 tons of phosphate were raised, a large proportion of which showed high test, but the want of more efficient management being felt, and the proprietors being engaged in other lines of business which prevented their personal attention to the work, it was deemed advisable to suspend operations. In 1892, certain portions of the company's property were leased and worked on royalty, for mica.

# TENNYCAPE MANGANESE CO.

Incorporated by an Act of the Legislature of Nova Scotia, passed 15th April, 1890.

Authorized Capital, \$200,000, in 200,000 shares of \$1 each.

Head Office: D. W. McVicar, Manager, Tennycape, Hants County, N.S.

Formed to prospect and work manganese at Tennycape, in the County of Hants and elsewhere in the Province of Nova Scotia. No particulars obtainable.

# TEXADA GOLD AND SILVER MINING CO.

### Directors:

Joseph W. Stirton, J.P., President, Nanaimo, B.C.

Alfred Raper, Nanaimo, B.C., E. A. Praeger, M.D., Nanaimo, B.C., Elijah Priest, C.E., Nanaimo, B.C.

# Head Office, Alfred Raper Secretary, Box 21, Nanaimo, B.C.

This company's property consists of 800 acres of land, on Texada Island, B.C. The property adjoins the well known Puget Sound iron mine, and contains veins of silver, copper, gold and other ores. Limestone and black marble of a superior quality ts also found thereon. A small force being employed. At date of last report the property had been bonded to an American syndicate for \$250,000.

Mine Superintendent: Elijah Priest, C.E., Texada Island, B.C.

### TEXADA LIME CO.

Incorporated 9th July, 1889. Authorized Capital, \$20,000, divided into 400 shares of a value of \$50 each.

### Directors :

Thomas H. Lee,
Donald Menzies, | Robt. Mathison, jr.

Head Office: Thos. H. Lee, Vancouver, B.C.

Formed to erect and maintain kilns, wharves and store-houses on Texada Island; and to quarry lime, stone, and the making, composing, preparing, selling and disposing of lime and cement, etc. Property situate on the N.W. end of Texada Island in the Province of British Columbia. The output in 1890 was 6,000 bbls.; in 1891, 9,000 tons; and to 1st Oct., 1892, 12,000 tons; an average force of twelve men employed. Estimated value of buildings, \$5,000.

# THETFORD ASBESTOS MINING CO.

Incorporated March, 1889, under Letters Patent from the Government of the Province of Quebec. Capital Stock, \$200,000, in shares of \$100 each, fully subscribed and paid up.

### Directors:

A. H. Murphy, Montreal, Que.,
W. S. Patterson, Montreal,
J. T. Wilson, Montreal,
J. C. Eno, Quebec,

Head Office: Thetford, Que.

The company owns lots 30 and 31 in range A, lot 32 in range B, and lot 28 in the 6th range, all in the township of Coleraine, Province of Quebec, in all about 500 acres of mineral bearing lands.

# THOMPSON AND QUIRK GOLD CO.

A private company, organized to work certain gold areas at South Uniacke, in the county of Hants, Province of Nova Scotia. Official returns of the gold yield from October, 1889, to 31st December, 1891, report 3,201 ounces 15 dwt. gold from 298 tons rock crushed. A small force employed.

# THOS. NIGHTINGALE PRESSED BRICK CO. OF TORONTO.

Incorporated 1892. Authorized Capital, \$50,000, in 1,000 shares of \$50 each.

### Directors:

M. Nightingale, Toronto, Wm. V. Cook, Toronto, Charles Henderson.

Head Office: Carson C. Cook, Manager, 67 Adelaide Street East, Toronto.

The operations of the company are to be carried on in the counties of York and Peel, and the City of Toronto and elsewhere in Ontario. The works are at Port Credit, Ont.; 20 men employed; but not being fully organized no particulars obtainable at last report.

# THUNDER BAY LAND AND MINING CO.

Incorporated under Letters Patent from the Ontario Government 11th December, 1883. Capital Stock, \$40,000, in shares of \$1 each, of which \$37,512 has been subscribed and paid up.

### Directors :

Hon. G. A. Drummond, Montreal, President,

Francis Stephen, Sir Donald A. Smith,

Lord Mount Stephen, John Turnbull.

Head Office: Ottawa, Ont.; Robt. Turnbull, Secretary, P.O. Drawer 2,132 Montreal.

This company owns some 1,700 acres of mineral lands in the Thunder Bay district in the Province of Ontario, formerly the property of the Thunder Bay Silver Mining Company, and worked by them for several years. A considerable amount of capital was spent on plant and buildings during a period when no railway communication existed, but the promoters evidently became discouraged, for they abandoned operations before the property was to any extent developed. The present owners, who were also in the first company, are now seeking a purchaser for the property, and no mining operations are at present going on.

# THUNDER HILL MINING CO.

Incorporated 2nd February, 1892. Authorized Capital, \$500,000, in shares of \$10 each.

#### Directors :

W. J. Taylor, Victoria,

J. S. Bowker, Victoria, F. T. Childs, Victoria,

J. M. Browning, Vancouver,

J. Nicholles, Victoria, B.C., W. F. Bullen, Victoria, Foster Macgurn, Victoria,

D. R. Kerr, Victoria.

Geo. Heywood, Gardner, Mass.

# Head Office: W. H. Bainbridge, Secretary, Victoria, B.C.

This company holds seven mineral claims under lease and one freehold containing in all about two hundred acres, near Golden, in the East Kootenay district, Province of British Columbia. Claims carry silver, lead and gold ores. 20 persons employed 1892 developing property and erecting concentrating plant. Machinery, plant and buildings at date estimated to be of a value of \$30,000.

Superintendent: James Brady, Thunder Hill Mine, Golden, B.C.

# TILT COVE COPPER CO., Ltd.

Registered 4th April, 1888. Authorized Capital, £200,000, in shares of £2, £160,000 being ordinary, and the balance 10 per cent. preference. All the ordinary and £13,478 preference, have been issued and paid. There are also 5½ per cent. debentures for £80,000, redeemable only at the option of the company. In 1888-9 there was a deficit, after providing for debenture interest of £15,575, and in 1889-90, this debit was increased to £25,991. In June, 1890, the properties were leased for 99 years to the Cape Copper Company, Limited, at a rental of £4,400 per annum—sufficient to cover the debenture charges—the Cape Copper Co. having power to determine the lease at any time on giving twelve months' notice. The Cape Copper Co. were to advance £15,000 by way of loan to the Tilt Cove Company at 5 per cent. interest, and the whole of this amount has been paid; the loan is to be repaid out of profits, surplus profits thereafter to be divided equally between the two companies.

### Directors:

Thomas Cory,	J. C. Leaver,	John Taylor,
J. R. Francis,	John Reeves,	Col. J. W. Young.

### Head Office:

E. C. Leaver, Secretary, 9 Queen Street Place, Upper Thames Street, London, E.C.

### NEWFOUNDLAND OFFICE:

## W. R. Toms, Tilt Cove, Newfoundland.

Formed to acquire certain copper and other mineral properties at Tilt Cove, Newfoundland. The following is excerpted from the annual report presented to the shareholders 1st July, 1892:—

"The Revenue and Expenditure Account shows a debit balance of £34,379 8s.

"The depressed condition of the copper market which ruled during the period under review, had an unfavourable effect upon the realization of the ores left over from the previous year, and their assays proved lower than was anticipated; this latter circumstance doubtless arising from the fact that as the piles are cleared off the accumulations of the ore extracted from the upper workings of the mine are proving to be poorer than was reported by the mining agent at the time of their extraction.

"The Cape Copper Company have continued to vigorously push the operations at the mines and smelting works, but from the difficulties inherent in what is practically in this instance re-establishing works in a distant country, the progress towards success has been slow. The chief difficulty encountered has been with the officials at the smelting works. Trials with the ores of Tilt Cove at the Briton Ferry smelting works of the Cape Copper Company have demonstrated over and over again that these ores can, if operated upon with care and intelligence, be smelted with absolute success. The late manager has completely failed to obtain this. He has now been discharged and another appointed. This latter official has previously visited

### TILT COVE COPPER CO.-Continued.

the Tilt Cove Works. He has had considerable experience in Cupola Smelting in America under an eminent Metallurgist, and has spent some time at the Briton Ferry Works. A new set of foremen have been appointed to work under him, and it is hoped that this fresh effort will meet with success.

"The ore now being extracted from the East Mine continues of fair quality, and the quantity already laid open in the mine is sufficient to provide a good extraction for several years.

"The reduction in costs, not withstanding the difficulties with the smelting opera-

tions, continues to make good progress.

"The improvement in the work of landing and shipping at Tilt Cove is affording regular and improved despatch, and steamers on time charter are now obtained on reasonable terms. They are loaded and discharged with rapidity, and follow each other in regular succession. This course is leading to considerable reduction in the cost of the conveyance of the fuel and materials to Tilt Cove and the ore and regulus homewards.

"All copper undertakings are suffering greatly from the low prices ruling in the copper market, but it is confidently anticipated that this depression is only temporary, and that rates will rally as has always been the case on previous like occasions."

# TOAD MOUNTAIN MINING CO.

Incorporated 1892. Authorized Capital, \$1,500,000, in shares of \$1.00.

### Directors :

Aaron H. Kelly, Nelson, B.C.,

C. Van Ness, Nelson,Frank Fletcher, Nelson,A. C. Muir, Nelson,J. N. Glover, Spokane, Wash.,

H. O. Brown, Nelson, F. B. Morse, Spokane, Wash., E. D. Ide, Spokane, Wash.,

N. McLean, Spokane, Wash.

### Head Office: Nelson, B.C.

Formed to buy, sell, lease, let, handle, manage and control and prospect for mines and mineral claims of iron, gold, silver and other minerals in British Columbia. Was being formed at date of report.

# TORBROOK IRON CO., Ltd.

Incorporated by Act of the Legislature of Nova Scotia, assented to 19th May, 1891.

Authorized Capital, \$100,000, in 10,000 shares of \$10, with power to increase the same to \$250,000.

### Directors:

Hon. Alexander Macfarlane, Wallace, N.S., President,

Chas. E. Stayner, Halifax, N.S.,
J. Medley Townshend, Amherst, N.S.,
R. G. Leckie, Londonderry, N.S.,
R. G. E. Leckie, Torbrook, N.S.

# Head Office: R. G. E. Leckie, General Manager, Torbrook, N.S.; G. DeBlois, Secretary, Londonderry, N.S.

The company holds in fee simple and under lease an area containing 2,000 acres of mineral lands, traversed by beds of iron ore, in Annapolis county, Province of Nova Scotia.

Torbrook Mines: situate at Torbrook; connected by branch line with the Windsor and Annapolis Railway at Wilmot station; ninety persons employed 1892; monthly output, 2,700 tons; ore bed averages six feet; opened by four shafts, each 100 ft., 125 ft., 105 ft. and 70 ft. deep; analyses give 55 per cent. metallic iron.

Machinery equipment comprises two 75 h.p. and one 20 h.p. boilers; one Ingersoll four drill compressor; four drum (2 ft. 2 in. each), friction hoisting plant, and one single drum winding engine, stroke 2 ft., dia. of drum, 3 ft.; Rand and Ingersoll air drills; four Blake pumps, 2 in. water col., discharging 52 gals. per min.; one 6 in. Cornish plunger pump, 4 ft. stroke, 5 in. water col., discharging 100 gals. per min.; one four in. Cornish plunger pump, 4 ft. stroke, 5 in. water col.; one 30 h.p. horizontal engine operating pump; and one 20 h.p. horizontal engine operating friction gear.

# TORONTO CHEMICAL SMELTING CO., Ltd.

Incorporated 1892. Authorized Capital, \$100,000, in shares of \$50, of which \$40,000 had been subscribed and \$30,000 paid at date of distribution.

### Directors:

James Scott, Toronto, President,

O. B. Shepherd, Toronto, Henry Shepherd, Orillia, Ont., | C. G. Richardson, Toronto, W. H. Russell, Waubaushene, Ont.

Head Office: C. P. Stocking, Secretary, Toronto; C. G. Richardson, Chemical Engineer, 56 Colborne St., Toronto; A. B. English, C.E., General Manager, Port Colborne.

Formed to carry on the business of purchasing and treating all manner of ores, and their by-products, and to carry on in all its details the business of smelting and refining of nickel and copper ores. Works being erected at Port Colborne for the purpose of testing certain process of refining and separating these metals, and if successful, larger and more complete works will be erected in 1893.

## TORONTO GRANITE CO.

Incorporated Sept., 1891. Authorized Capital, \$45,000, in 900 shares of \$50 each, of which, at date of last return, \$13,000 had been subscribed and \$10,000 paid.

### Directors:

N. F. Anderson, | A. W. Anderson, | E. Van Zant, A. Anderson, | H. Anderson.

Head Office: N. F. Anderson, Secretary, 204 Jarvis Street, Toronto, Ont.

Formed to quarry, manufacture and deal in granite, etc. The property owned by the company consists of two lots (No. 4 and 5), at Oshawa, and one at the village of Flesherton, in the township of East Whitby, Province of Ontario. Small working force employed in 1891. Estimated value of machinery, buildings, etc., at last report \$3,000.

# TORONTO LIME CO., Ltd.

Incorporated 1885. Authorized Capital, \$70,500, in shares of \$100.

### Directors:

Thos. Gowdy, George Farquhar, John Damp, Richard Snilling, John Moore.

Fred. D. Brown, William Bell,

Head Office: W. L. Scott, Secretary, 118 Esplanade St., Toronto.

Owns and operates a property containing 58 acres at Limehouse township, county of Halton, Ontario. Small force employed. Equipped with machinery and buildings of an estimated value of \$30,000.

Superintendent: John Moore, Limehouse, Ont.

# TORONTO PRESSED BRICK AND TERRACOTTACO.

Incorporated 1888.

Hewson Murray, Q.C., Toronto, President.

Head Office: H. N. Dancy, Managing Director, 52 Adelaide Street East, Toronto.

This is the oldest company of its kind in Ontario; carries on operations near Milton on the line of the Credit Valley Railway, Ontario. The company has an extensive plant, consisting of an engine and boiler of 105 h. p., grinding and refining machinery, three power presses, five hand presses for fancy brick and tile, pug mills to prepare clay for terra-cotta work, and seven kilns with a total capacity of 750,000. The average capacity of the presses is 30,000 per day of ten hours.

The average capacity of the presses is 30,000 per day of ten hours.

The product of the work is chiefly pressed brick, red, brown, buff and white in colors; but a specialty is also made of moulded and ornamental brick, terra-cotta in pattern for walls and interior decorations, and tile for roofing, including in the latter finials, hips, valleys and angles. 60 men employed.

# TORONTO AND ORILLIA STONE QUARRY CO.

Incorporated January, 1893.

### Directors:

Wm. Britnall, C. A. Masten,

Joseph Tait, M.P.P., Toronto, itnall, E. C. Wainwright, lasten, A. Tait.

Head Office: Orillia, Ont.

At date of report was being organized to acquire and work a limestone quarry, situate on the westerly shore of Lake St. Jean, in the township of Ramas, Ont., owned by Mr. A. Tait of Orillia.

# TOUQUOY GOLD MINE.

Estimated capital invested to date including purchase of property, machinery, erection of buildings, development of mine, labor, etc., \$50,000.

### Owner:

Damas Touquoy, Moose River Gold Mines, Mid. Musquodoboit Harbor, Halifax County, N.S.

Owns and operates the Touquoy gold mines, in the Caribou district, Halifax Co., Nova Scotia, containing a lease-hold from the Crown covering 55 gold areas. Mines worked since 1877; the present owner reports that during the past seven years he has won gold to the value of \$110,000. Equipped with 15 stamp mill driven by a Little Giant turbine, 40 h.p.; stamps weigh 675 lbs; drop, 50 to 60 per m., and other plant.

# TREASURE GOLD MINE CO.

Organized 1892. A private company.

### Owners:

J. H. Webster, Cleveland, Ohio, E. A. Angell, Cleveland, | E. W. Gaylord, Rat Portage, Ont.

Canadian Office: E. W. Gaylord, Mine Manager, Rat Portage, Ont.

Formed to acquire and work certain mineral properties in the Lake of the Woods district, Ontario. In 1892 acquired the Treasure gold mine, situate at a point about two miles south of Rossland station, on the line of the Canadian Pacific Railway and nine miles from the town of Rat Portage. The property was being opened at date of writing, a force of ten men being employed. Expect to equip mine with working plant, including Crawford mill, in 1893.

# TRURO COAL MINING CO.

Incorporated 1892. Authorized Capital, \$49,000, in shares of \$50.

### Officers:

T. G. McMullen, Truro, President,

A. R. Fulton, Truro, Treasurer, George Ross, Truro, Secretary.

Head Office: George Ross, Secretary, Truro.

This company is a reconstruction of the Colchester Coal Co. (Ltd.) and has been formed to operate certain coal areas, and particularly those situate at North River, near Onslow, in Colchester County, Nova Scotia. Was not fully organized at date of report.

# TRURO GOLD MINING CO.

Incorporated 1892. Authorized Capital, \$100,000, in shares of \$100.

### Directors:

G. W. Stuart, Truro, Gardner Clish, Truro, Silas R. Tupper, Truro,

Thos. G. McMullen, Truro, N.S.,
D. McDonald, Truro,
Jos. J. Snook, Truro,
Dr. J. H. McKay, Truro,
W. H. Cooper, Toronto.

Wm. G. Fraser, Truro, L. B. Crowe, Truro, J. B. Neily, Truro.

# Head Office: Gardner Clish, Secretary, Truro, N.S.

Formed to acquire, hold and occupy by lease from the Crown, directly or intermediately, gold mining areas in the district of Caribou and elsewhere in the Province of Nova Scotia, etc. The property owned at date contains 101 gold areas each measuring 250 x 150 feet, the whole covering 90 acres, and extending 5,550 feet on the course of the lodes, also some 300 acres of timber land. Mine situate at Caribou, in the County of Halifax, distant from the town of Truro 33 miles, by good road, and about 32 miles from Shubenacadie station, on the line of the Intercolonial Railway. 20 persons employed 1892.

In his report to the shareholders under date of 10th January, 1892, Mr. G. W. Stuart, managing director, says: "The tribute lease was purchased and the mine formally taken over on the first day of October, 1892. I found the entire plant, machinery in particular, in very bad order, and the most of it inadequate for the work required. To ascertain the prospective value of your mine, I determined to struggle through a month without much expense, which I succeeded in doing with much difficulty from numerous breakdowns. I succeeded in getting 248½ days work under ground, and raising 22 tons of quartz, which yielded 272½ oz. of gold. This result warranted my conclusions to reconstruct your entire surface plant, for which I made as rapid preparations as possible, continuing mining operations in rather a desultory manner until the 17th of November, when I shut down.

"After removing the old machinery I set, by plans furnished me by J. E. Hardman, S.B., a 40 h.p tubular boiler; a new 30 h.p. engine, on eight feet of solid masonry; built a new amalgamating room, and reconstructed all amalgamating appliances; put in a new friction hoist pulley; erected a new smithy; built a new shaft house, and a manager's office building, and other various changes and improvements. On the 7th of October, the new engine and pumps were in motion. On the 14th, the mine was again unwatered and mining resumed. On the 3oth, after running 140 hours with five stamps, I cleaned up and smelted 750 oz. of gold from 30 tons of quartz, mined from 1st November until 17th, and from December 14th until 3oth, 29 working days of 16 men under ground, representing 462 days labor.

working days of 16 men under ground, representing 462 days labor.

I must tell you the chief part of this gold came from the rich strike cut at a depth of 75 feet in your East Shaft which is 180 feet on the lode from your Mill Shaft, which is now 115 ft. deep. The strike is dipping west toward the Mill Shaft, at an angle of 45°; the lode below the strike is poor, as far as we have proved it. To continne sinking the East Shaft and stopping below the strike, which you will readily understand would require to be done, would be a waste of money; when by sinking the Main Shaft 136 feet below its present depth the strike will be cut, which will give you about 220 feet of it to work upon, the advantage of which I need not mention. I therefore propose to cease work on the strike in the East Shaft, and push down the Mill Shaft, and the Mill Shaft stopes in which the quartz has lately materially improved. This course I shall pursue unless otherwise directed by your Board.

The early extraordinary severity of the winter prevented me erecting a shaft house, and putting in a pump in the open pit on the lode, 200 feet west of the Mill Shaft, where the lode is large and shows much stronger indications of great richness, than it showed in your East Shaft above the rich strike we have in it. Immediately the spring opens I propose putting this shaft in operation.

I herewith hand you all vouchers, receipts, etc., of expenditures and Bank returns for gold, all of which I trust you will find correct :-

NET MINT RETURNS AFTER DEDUCTING MINT AND BANK CHARGES.

1893, Jan. 7th, Gold Bar, 272'50 ounces			\$ 5,075	-
Stock in hand, viz.:—	\$ 1,955	50	\$18,982	06
Wood, tools, oils, lumber, etc Expense of new buildings, machinery and con-	697	82		
struction	2,125	00	\$4,758	32
Add wood, etc., on hand as above	697	82	\$14,223	74
New buildings, etc	2,125		2,822	82
Profit since Oct. 1st, 1892			\$17,046	56
Managing Director: George W. Stuart,	Truro,	N.S	S.	

### TRURO MANGANESE CO.

Formerly known as the Montreal Manganese Mining Company; reorganized and in-corporated under the laws of New Brunswick in 1891. Authorized Capital, \$100,000.

### Directors:

John H. Harding, St.	John, N.B., President,
Hon. David McLellan, St. John,	H. T. Harding, Truro, N.S.,
William L. Busby, St. John,	Donald Archibald, Halifax.

Head Office: Charles McDonald, Sec-Treas., St. John, N.B.

Owns a property containing a high grade of pyrolusite, and situate at East Mountain, Onslow, in Colchester county, Province of Nova Scotia. Had not undertaken active work at 31st January 1892.

## TUMBO ISLAND COAL MINING CO.

A private company consisting of the following

Owners:

W. P. Sayward, F. W. Foster, T. B. Hall, Chas. Gabriel.

Head Office: Chas. Gabriel, Secretary, Tumbo Island, via Plumper Pass, Mayne Island, B.C.

K. McKenzie, Resident Engineer.

This company has been formed to prospect and work for coal on Tumbo Island, lying at the southeast entrance of the Straits of Georgia. Operations were commenced in 1889, during which period a shaft to a depth of 600 feet was sunk; but too much water was encountered and the working at this point was abandoned. During 1891, boring was being continued on other portions of the property. Twenty men employed, The mine is equipped with steam engine, pit head gear and other appliances,

## UNITED ASBESTOS CO., Ltd.

Registered Ist No. 1880. The Capital is £9,970, in fully paid 10 per cent. non-cumulative preference shares of £10, £49,875 in fully paid ordinary (A) shares of £5, and £50,000 in fully paid deferred (B) shares of £5. The "B" shares were issued as fully paid up to the subscribers of "A" shares. All the shares were originally of £10, but at the end of 1883 it was decided to write off £5 per share from the ordinary and deferred capital (the preference not having then been issued). After payment of the preference dividend the ordinary shares rank first for a cumulative dividend of 14 per cent. per annum. The deferred shares then take 14 per cent., surplus profits to be divided equally between the ordinary and deferred. There are also loans on mortgages, etc., to the amount of £55,280. In 1888 there was a profit, after providing for interest, of £1,222, and a debit to profit and loss brought forward was thereby reduced to £2,272, while in 1889, there was a profit of £2,501, a credit balance of £229 being thus carried forward. In 1890 this balance was increased to £3,879, out of which a dividend of 10 per cent. was paid on the preference shares, and £2,882 was carried forward. For the year 1891, after providing for interest and sinking fund on mortgages, a dividend of 10 per cent. on the preference shares and 5 per cent. on the ordinary shares, leaving a credit balance of £3,068 to be carried forward.

### Directors:

H. A. Allport, | E. Elias, | J. P. Hurst.

### Head Office :

J. A. Fisher, General Manager, Dock House, Billiter Street, London, E.C.

### CANADIAN OFFICE:

John J. Penhale, Superintendent, Black Lake, Que.

Formed in 1880 to take over the business of the Italo-English Pure Asbestos Company, Limited, the asbestos mines and business of Messrs. Furse Bros. & Co., of Rome, the Patent Asbestos Manufacturing Company, and to acquire and work asbestos estates in Italy, Canada, and elsewhere. In 1889 it purchased the property formerly worked by the Frechette Mining Company, containing some 75 acres of asbestos lands situate in Block A, townsnip of Coleraine, Province of Quebec. Mine located about one quarter of a mile from Black Lake Station, on the line of the Quebec Central Railway. An average force of 150 men and boys employed. Engine and machinery equipment comprises: Two 70 h. p. and one 25 h. p. boilers; one 16 x 24 straight line Rand compressor with the necessary equipment; two 7 in. x 10 in. duplex double drum Bacon winding engines; 7 in. x 12 in. x 15 in. duplex double drum, Beatty hoisting engine. The Bacon winding engine operates tramway 3,800 feet on the main and tail rope system; tram line was built in 1892 to carry off the dumps to rear of property; Ingersoll and Rand drills; Blake and Cameron pumps, four derricks etc.

# UNION COLLIERY CO. OF BRITISH COLUMBIA, Limited.

Incorporated 25th July, 1888. Authorized Capital, \$1,000,000, divided into 10,000 shares of a value of \$100 each.

#### Directors :

James Dunsmuir, President, Robert Dunsmuir, John Bryden.

### Head Office: Francis D. Little, General Manager, Comox, B.C.

This company owns a property containing 3,000 acres of coal lands and operates the Union collicry, near Comox, on Vancouver Island, British Columbia.

Union Colliery, eleven miles from shipping wharf, connected by standard gauge railway. Rolling stock includes four locomotives (Baldwin), of 45, 30, 25 and 15 tons

respectively; 100 25 ton coal cars, etc.; 585 persons employed 1892.

Two seams worked, averaging 3 ft. and 5 ft. respectively; dip, 1 ft. in 6 ft. (north), No. I slope, 700 yds.; No. II slope, 1,000 yds.; adit level in upper seam,

System of working-Longwall in upper seam; pillar and and stall in lower.

Ventilation--No. I slope by Murphy fan, 8 ft. dia., 200 rev.; No. 4 slope by Guibal fan, 14 ft. dia.; adit level by Fairman fan. Ventilated on the separate split system, the intake being the slope; the air afterwards is split in two divisions, one for No. 4 level and the other for No. 3: after going around the working places it unites in one volume and goes along the air-way and out at the upcast shaft.

Lamps—Naked lights.

Boilers-No. I slope: two, 24 ft. x 48 in. each; return flues, 80 lbs. press.; at No. 2 slope there are four boilers same size and style as at No. 1. There are also three upright tubular boilers 7 ft. x 42 in. for prospecting engines.

Winding engines—Three in place, at No. 1 slope, one direct acting, 16 in. cyl. dble., 36 in. stroke, drums 6 ft.: No. 4 slope, tail-rope, four drums, geared, 16 in. cyl., 24 in. stroke, drums 6 ft.; at No. 2 (prospecting) one geared, 8 in. cyl., 12 in. stroke, dia. of drum 4 ft.

Pumps-Six in. place; three Worthington; one fly-wheel pump; and one Gould electric pump with Jeffrey motor.

Screens—I in. main screen 12 feet long. At date of report the company was completing a Shepard Washer having a capacity of 300 tons per day.

Coal Cutters—Four Jeffrey electric coal cutting machines. In his report (1892) Mr. A. Dick, Inspector of Mines, says: "Either one or all four can be used as required, and at any place, just to suit where work is wanted to be done. They do good work, and, what is about the hardest to do, viz., undermining, this being the work that they are made for. The machines, when at work, stand on to the face of the coal, with the cutter bar three feet three inches long; this at regular distances from each other is set with teeth, so that there is four inches cut, neither more nor less. After the machine is set in motion, in four minutes it has undermined a hole close to the floor three feet three inches wide, six feet in the face and four inches high; when it has done this work it comes out again, and then it is put over for another cut, which takes about five minutes, and so on until the place is all undermined, when a shot in each corner will bring all the coal down that is undermined. About one of the best day's work that one of these machines has done here was to undermine ninety feet long and six feet deep: this must have been a great saving in powder and coal, not to say anything in the saving of labour.

Other plant—This includes a diamond drill; one steam pile driver; and a sawmill having a capacity of 10,000 feet per day.

Official Returns of Outbut

	Officent	neurns of Output.	
	t at 31st Dec.	Exported.	Home consumption.
1889	31,204 tons.	23,790 tons.	100 tons.
1890	69,537 "	74,048 "	1,481 "
1891	114,792 "	103,960 "	294 "

## VANCOUVER BRICK AND TILE CO.

Incorporated 15th April, 1887. Authorized Capital, \$25,000, divided into 250 shares of a value of \$100 each.

#### Directors:

David Oppenheimer,

Isaac Oppenheimer, Samuel Brighouse, George Black, W. H. Armstrong.

## VANCOUVER BRICK AND TILE CO.—Continued.

Head Office: M. B. Wilkinson, Secretary, Vancouver, B.C.

Formed for the purpose of manufacturing bricks, tiles, vetrified pipes, sewer pipes, drain pipes, lime, cement, etc. Property consists of 20 acres. 750,000 brick made in 1889; but nothing was done in 1890 or 1891.

## VANCOUVER ENTERPRISE MINING CO., Ltd.

Incorporated 8th March, 1889. Authorized Capital, \$25,000, divided into 250 shares of \$100 each.

### Directors:

Ma	co	m	M	C	Leod	L

John M. Stewart, A. H. Cameron, Wm. Cargill, R. A. Anderson, J. W. Robinson, R. E. Palmer,

William Sloan.

Head Office: J. W. Robinson, Secretary, Vancouver, B.C.

Formed to acquire and work lodes and veins of gold and silver bearing quartz, and alluvial deposits of gold and other minerals, except coal, on Cayoosh Creek, in the Province of British Columbia. No report.

## VANCOUVER SAN JUAN LIME CO., Ltd.

Incorporated 24th January, 1887. Authorized Capital, \$30,000, divided into 600 shares of a value of \$50 each.

#### Directors:

John M. Spinks,

Robert W. Gordon,

Francis L. Carter Cotton.

Head Office: Vancouver, B.C.

Formed to erect and maintain kilns, wharves and storehouses on the shore of False Creek and Burrard Islet, and for the purpose of manufacturing lime in the city of Vancouver, Province of British Columbia.

## VANCOUVER SMELTING AND MINING CO., Ltd.

Incorporated November, 1890. Authorized Capital Stock, \$250,000, divided into 10,000 shares of \$25 each.

### Directors:

David Oppenheimer,

Henry T. Ceperley, Henry McKee,

Thomas Dunn, George de Wolff.

Head Office: H. T. Ceperley, Sec.-Treasurer, Vancouver, B.C.

Formed to carry on the business of smelters, refiners, founders, assayers, dealers in bullion, metals and products of smelting of every nature and description; to carry on the business of miners, and to obtain by purchase or otherwise, mine and work ores, minerals and metallic substances and compounds of all kinds. Owns the "Monarch," "Cornucopia," "Mogul" and "Alpha" mines, situate at Field, B.C. A small force is employed. Has a 60-ton smelter at Vancouver; not in operation.

# VANCOUVER STONE QUARRYING, MINING AND TRANSPORTATION CO.

Incorporated 1891. Authorized Capital, \$25,000, in 2,500 shares of \$10 each.

### Directors :

J. W. Vaughan, J. T. Carrol, J. A. Green.

Head Office: J. W. Vaughan, Managing Director, Cordova Street, Vancouver, B.C.

Formed with the object of searching for and mining stone, coal and other minerals, etc. The freestone quarries owned and operated by the company are situate at the terminus of the Canadian Pacific Railway, on English Bay, Burrard Island, at a point about two miles distant from the city of Vancouver. Small force employed.

# VAN WINKLE CONSOLIDATED HYDRAULIC MINING CO.

Incorporated January, 1893. Authorized Capital, \$500 000, in 50,000 shares of \$10.

Directors:

R. G. Tatlow, H. T. Ceperley, George de Wolff.

J. M. Buxton, E. Mahon,

Head Office: Vancouver, B.C.

Formed to take over and acquire mining leases of the lands known as the Van Winkle bar, in Yale district, in British Columbia, and also certain grants and water rights, dated the 27th day of October, A.D. 1892, granted to Frances Helen de Wolf (number of mining certificate 34,572) and to William Munroe (number of mining certificate 43,119), and to acquire all the rights and interest of all the parties interested in what is known as the Van Winkle bar, and the water privileges in connection therewith. To carry on the business of hydraulic or other process or processes of mining; to own and construct ditches, flumes, or other systems of water-ways; to purchase, own, operate, lease and sell or lease mines, minerals and water and waterways; to acquire water leases and water rights from the Government or any other person; to build, own and operate mills and machines, or other processes for the reduction of ores, and to sell the same.

## VERMILLION MINING CO.

Incorporated 21st February, 1888. Authorized Capital, \$240,000.

### Directors:

Stevenson Burke, President,

C. W. Bingham, Henry B. Payne, John D. Evans,

### VERMILLION MINING CO.—Continued.

Head Office: H. P. McIntosh, Sec.-Treas., Rooms 201 and 202 Perry Payne Building, 103-9 Superior Street, Cleveland, Ohio.

Owns certain mineral lands, covering 2,880 acres in the township of Denison, in the Province of Ontario; not at present worked. Some development work was done in 1887 and 1888.

## VICTORIA GYPSUM MINING AND MANUFACTUR-ING CO., Ltd.

Incorporated by an Act of Nova Scotia Legislature, assented to 15th April, 1890, and amended by an Act dated 19th May, 1891. Authorized Capital, \$100,000, divided into 2,000 shares of a value of \$50 each.

### Directors:

D. C. Fraser, M.P., New Glasgow, President,

H. P. Blanchard, Baddeck, C.B., W. F. McCurdy, Baddeck, C.B., Kenneth J. McKay, Baddeck, C.B.,

Hon. Gardiner G. Hubbard, Wash. Hon. David McCurdy, Baddeck, C.B. H. H. McCurdy, Antigonish, N.S.

### Head Office: W. F. McCurdy, Baddeck, Cape Breton, N.S., Managing Director.

Formed to mine and quarry gypsum on the Island of Cape Breton and elsewhere in the Province of Nova Scotia. The properties, a portion of which is held under lease, are all situate in Victoria county, N.S., and comprise the following parcels of land :-

730 acres at North Gut, St. Ann's.

" South Gut and Munroe's Point. 725

66 " Goose Cove. 1,300

" Port Bevis.
" Red Head. 66 1,400

400 66 400

" Gillies Point. " Grand Narrows. 800 66

808 " Jamesville.

66 " Little Narrows. 419

400 66 " McAskill's Rear.

66 " Washabuck River.

In the fall of 1891, the company opened an extensive deposit of gypsum on its Port Bevis property, at a point about eight miles east of the town of Baddeck, and by the end of the year about three thousand tons of the mineral were shipped. There has been built a line of railway one and one-half miles from quarries to wharf, equipped with locomotives, cars, etc., the whole estimated to have cost in the vicinity of \$20,000. The wharf at Port Bevis can accommodate vessels drawing 23 feet of water. 75 men employed. From Port Bevis the company has shipped during the season of 1892 for the manufacture of plaster of Paris, 10,000 tons which has proved a very superior quality being very white, pure and fine grained.

The company has also at North Gut, St. Ann's harbor, two fine quarries, almost at the water's edge; two good wharves, at one of which there is a depth of fifteen feet of water at low tide, and at the other twenty-one feet, from which was shipped in the season of 1892 about 2,000 tons for land plaster. These quarries are situate about eight miles from the quarries at Port Bevis. Both the harbours of St. Ann's and Port Bevis are very easy of access and may be called perfect harbours for large or small vessels,

## VICTORIA HYDRAULIC MINING CO.

Incorporated October, 1890. Authorized Capital, \$100,000, divided into 100,000 shares of \$1 each.

### Directors:

William Wilson, D. E. Campbell,

T. J. Jones, William Dalby.

Head Ocffie: W. D. McGregor, Sec.-Treas., 30 Broad St., Victoria, B.C.

The company owns a property containing 320 acres on Coquette Creek, Quesnelle Forks, in the district of Cariboo, B.C. 1,200 inches of water available for hydraulicing during the whole year. Has expended some \$3,000 in opening a second property at Keithly Point in same district, and is prospecting on three claims on Cedar Creek. Has expended to date in permanent improvements, ditch, etc., \$4,000. Small force employed. Returns of yield had not been forwarded at date of going to press.

## VILLENEUVE MICA MINE.

### Owner:

S. P. Franchot, Buckingham, Que.

The property upon which this mine is situate, contains 160 acres, on lots 30 and 31, township of Villeneuve, County of Ottawa. Is three miles distant by road from the mica mine landing on the Lievres River, and about 25 miles from the town of Buckingham, Que. Formerly owned and worked for Muscovite of a superior quality, by the British and Canadian Mica and Mining Company and acquired by the present owner in 1888. Equipped with one 60 h.p. boiler, Ingersoll steam drills, Knowles pump and other plant, and has excellent accommodation for a large force. Worked by open cuts and shaft 60 feet.

## WALKER MINING CO.

Capital invested to date (acquisition of lands, erection of plant and works, and mining to date) estimated at \$250,000.

### Principal Owner:

W. H. Walker, Ottawa.

Head Office: 5 Central Chambers, Elgin Street, Ottawa.

Property formerly owned and operated by the Dominion of Canada Plumbago Co., contains 1,250 acres as follows: N ½ of lot 19, N ½ lot 21, lots 23 and 24, in the VII range; S ¾ of lot 19 and S ½ of lots 20 and 21, in the VIII range; S ½ 19 and lot 21, in IX range; all in the township of Buckingham, County of Ottawa, Province of Quebec. Mines situated one and a half miles from McCullough's Landing on the Lievres River, and six miles by road from the village of Buckingham. 50 men and boys employed. The quality of the graphite mined by the company is excellent. From experiments made in the laboratory of the Geological Survey, Mr. G. C. Hoffmann, F.C.S., considers that in respect to incombustibility it may claim perfect equality with that of Ceylon, and that it is in no wise inferior to the latter as a material for the manufacture of crucibles. Mill building, 30 x 20, 3½ storeys, contains

### WALKER MINING CO .- Continued.

a battery of 20 stamps (weight, 850 lbs., drops to min., 60, to be increased to 90) driven by an engine of 100 h.p. capacity; eight separating and dressing buddles, drying furnace, dryer, three runs of stones for grinding, besides blowers, mixers, bolts and accessories, the whole of a capacity of 20 tons per 24 hours. Improvements now being made will greatly increase the capacity. The company owns a saw mill, barrel-making shop, etc. At 31st December, 1892, the property was being merged into a joint stock company.

## WALTON GOLD MINING CO.

Incorporated 1892. Authorized Capital, \$20,000.

### Directors:

J. F. Fraser, Rothesay, N.B, Shubenacadie, N.S., F. Pitfield, St. John, N.B.

Head Office: Rothesay, King's County, N.B.

Formed to acquire and work gold and other mineral lands in the Province of Nova Scotia. No report,

## WAVERLEY HYDRAULIC MINING CO., Ltd.

Incorporated 14th July, 1879. Authorized Capital, \$100,000, divided into 1,000 shares of a value of \$100 each.

#### Directors :

Wm. Forrest, John Bibby, W. A. Jones, Andrew Kelly.

Head Oceffi: James Stone, Secretary, Barkerville, B.C.

This company owns 110 acres in fee simple, and operates an alluvial claim at Grouse Creek, in the Barkerville division of the Caribou mining district, in the Province of British Columbia. About \$50,000 have been expended in preliminary workings; it is hoped that "bed-rock" will be struck before the end of the present season (1891), when it is expected good pay-ground will be reached. Twelve men employed. Gold dust to the value of \$1,396 was taken out in 1890 (to 1st October); since operations began by present company the value of the gold produced has been \$5,287.

Superintendent: John Pomeroy, Grouse Creek, Barkerville, B.C.

## WEARTS PLUMBAGO MINE.

### Owner:

Iacob Wearts, 76 Montgomery Street, Jersey City, N.J.

Manager: G. A. Donaldson, Buckingham, Que.

This mine, which employed sixteen persons in 1892, is situate on lot 27, in the township of Buckingham, County of Ottawa, Que., or seven miles by road and river from the town of Buckingham. Equipped with 50 h.p and 8 h.p. boilers, Ingersoll drills and hoisting engine, stamp-mill, &c. Shipments mainly to works in Jersey City.

## WELLINGTON COLLIERY CO.

### Owners:

Robert Dunsmuir & Sons, Wellington, B.C.,

General Manager: John Bryden, General Overman: Alexander Sharp.

Head Office: Wellington Colliery, Wellington, B.C.

This company owns and operates the Wellington colliery, situate at Wellington, Vancouver Island, British Columbia. During the year ended 31st December, 1889, the total output of coal amounted to 273,383 tons, 14 cwt. Of this quantity, there were exported 197,510 tons; sold for home consumption, 76,524 tons; and there were unsold, including coal in stock at 1st January, 1890, 3,050 tons, 1 cwt. Total men employed, 862, including 750 whites, 12 boys, and 100 Chinese. Returns for 1890:—Output of coal for twelve months ended 31st December, 1890, 174,496 tons; sold for home consumption 68,769 tons, 15 cwt.; sold for exportation 106,281 tons, I cwt.; 1891, output for twelve months 345,182 tons; exported 282,452 tons; home consumption 54,724 tons. 957 persons employed 1891. Name of seam—Wellington.

Value of plant-\$150,000.

Workings-Operated by four shafts with necessary slopes, airways and levels; three air shafts.

Tramway plant and rolling stock—Five miles of railway, with sidings and branches; six locomotives; 250 coal cars; 13 stationary engines; 9 steam pumps; 4 wharves for loading vessels, etc.

## WENTWORTH GYPSUM CO.

Incorporated by Act of the Nova Scotia Legislature, passed 19th May, 1891. Authorized Capital, \$200,000, divided into 2,000 shares of \$100 each.

### Directors :

Edward W. Dimock, President, Windsor, N.S.

Clarence H. Dimock, Windsor, N.S., E. Norman Dimock, Windsor, N.S.

Head Office: Clarence Dimock, Secretary, Windsor, N.S.

Formed to search and prospect for, to quarry, mine, work, win, manufacture and prepare for use and sale by any process, and carry, move, sell, ship and deal in gypsum, plaster of Paris, lime, limestone, building stone, etc., in the Province of Nova Scotia and Island of Cape Breton. Owns a property containing about 1,000 acres at Wentworth, in the township of Windsor, Hants county, Province of Nova Scotia. Quarries situate one and a half miles from Windsor station, on the Windsor and Annapolis railway. 250 persons employed. The output of gypsum for 1891, amounted to 120,000 tons.

## WEST END MINING CO. OF ONTARIO., Ltd.

Incorporated 28th June, 1889. Authorized Capital, \$2,000,000, divided into 200,000 shares of a value of \$100 each, the whole of which has been subscribed and fully paid.

### Directors :

Herbert N. Nichols, *President*,
S. B. McConnell, C. E. Dickerman,
F. S. Wiley.

Head Ocffie: S. B. McConnell, Secretary, Port Arthur, Ont.

This company owns some 240 acres of mineral land situated on the line of the P.A., D. & W. railway, at a point 38 miles distant from the town of Port Arthur. Present workings: shaft 260 ft. (sinking); levels, drifts and cross-cuts, 1750 ft. Machinery plant includes steam hoisting and pumping gear. Ore of an estimated value of \$32,000 raised to date.

## WESTERN CONSOLIDATED MINING CO.

Incorporated under the laws of the State of Washington, U.S.A., February, 1891. Authorized Capital, \$1,000,000, in shares of \$1.

### Directors :

C. M. Parker, J. B. Sargent, W. H. Lynch, N. A. Parent, A. J. Lynch.

Head Office: A. J. Lynch, Secretary, Spokane, Wash.

Formed to acquire and work certain mineral lands and mines, and particularly the "Club," "Monday," "Della" mining claims, situate at Hot Springs, West Kootenay district, Province of British Columbia. It also controls a one-half interest in the "Kate," and a  $\frac{7}{12}$  interest in the "B.B.B." claims at Hot Springs; also a one-half of the "Yakima" on Toad Mountain, near the town of Nelson, B.C. Only development done to date.

## WEST ISLES MINING CO.

Incorporated 1892. Authorized Capital, \$1,000,000, divided into shares of \$10.

### Directors:

J. M. Lord, West Isles, N.B. | F. P. Greenwood, Boston.

Head Office: St. Stephen, County Charlotte, N.B.

Formed to acquire and work mineral properties in New Brunswick. No report.

## WEST KOOTENAY MINING CO.

Incorporated under the laws of the State of Washington, U.S.A., December, 1890. Authorized Capital, \$1,000,000, in 100,000 shares of \$10.

### Directors:

J. B. Sargeant, President,

W. H. Lynch, J. H. Spalding,

W. H. Lancaster, C. M. Parker.

Head Office: W. H. Lancaster, Secretary, Spokane, Wash.

Formed to acquire and work mineral lands and particularly the argentiferous galena mining claims known as the "Thor," "Top" and "Lookout," situate at Warm Springs, in the West Kootenay district, Province of British Columbia. Only development done to date.

# WEST KOOTENAY MINING DEVELOPMENT SYNDICATE.

Incorporated 1892. Authorized Capital, £10,000, in £9,800 ordinary shares of £1 each and 100 founders' shares of £2 each.

#### Directors :

W. Pellew Harvey, Golden, B.C., Peter McCarthy, Calgary, Alta., A. Mowbray Waite, London, Eng.

### English Office:

W. Littaur, Secretary, 16 St. Helen's Place, London.

### CANADIAN OFFICE:

W. Pellew Harvey, Managing Director, Golden, B.C.

Formed to lease, purchase, or otherwise, mineral properties in British Columbia, or elsewhere, and to develop the same with a view to reselling them to existing companies, or forming other companies to work the same. The company has obtained a concession in respect to the Gladstone mineral claim, situate about three miles from Illecillewaet in the East Kootenay district, B.C., which on analyses gave:—

panies, or forming other companies to work the same. The company has obtained a concession in respect to the Gladstone mineral claim, situate about three miles from Illecillewaet in the East Kootenay district, B.C., which on analyses gave:

No. 1 Galena, out of tunnel—Silver, 93 ozs. per ton, gold, \$9, lead, 70'31%;
No. 2 Galena, out of shaft at bottom—Silver, 293'95 ozs. per ton, gold, nil, lead, 68'72%; No. 3 Galena, from main lode—Silver, 70 ozs. per ton, gold, \$3, lead 70%;
No. 4, Grey Copper, forming stringer to lode in shaft—Silver, 58'7 ozs. per ton, gold, \$2.50, lead, 11.54%.

## WESTMINSTER SLATE CO., Ltd.

Incorporated 18th March, 1891. Authorized Capital \$100,000 in shares \$100 each. By its charter the company has power to increase the amount to \$250,000.

### Directors :

H. E. Edmonds, President.

A. G. Gamble,

H. Fiennes Clinton,

Head Office: A. G. Gamble, Secretary, Columbia St., New Westminster, B.C.

Formed for the purpose of purchasing and carrying on the Jervis Inlet Slate mine and the acquiring and working other mineral claims, mines and stone quarries. Owns 160 acres and has a forty years' lease of a property containing 304 acres, situate at Jervis Inlet, at a point about 90 miles from the city of Vancouver, in the Province of British Columbia. Forty men employed. Machinery and plant comprises one 90 h. p. boiler, 16x9; one boom derrick, winding engine, Ingersoll and Burleigh steam drills, three slate dressers, saw table, &c., the whole valued at \$7,500. Average turnout about 150 squares per week, to be increased as development proceeds.

Manager: John J. Jones.

## WEST YORK NATURAL GAS AND MINING CO.

Incorporated 1892. Authorised Capital, \$500,000, in shares of \$100.

#### Directors.

Jos. E. Stonage, Weston, Ont.

J. P. Jackson, Weston, Ont. E. Eagle, Weston, Ont.

F. A. Fleming, Toronto. E. Heaton, Toronto Junction, Ont.

Head Office: J. P. Jackson, Secretary, cor. Bay and Richmond Streets, Toronto, Ont.

Formed to hold and operate land containing natural gas, oil and mineral waters. Was being organised at date of report.

## WEST WAVERLEY GOLD CO.

Incorporated 1891. Authorized Capital, \$60,000, divided into 6,000 shares of a value of \$10 each.

#### Directors :

James C. Aer, President, New York,

John E. Hardman, Oldham, N.S. | E. L. Newcombe, Halifax, N.S.

Head Office: John E. Hardman, M.E., Managing Director, Waverley, N.S.

This company controls under lease from the local government, a property containing 43 gold areas, situate in the Waverley district, Halifax county, Province of Nova Scotia. Mine ten miles from the city of Halifax. 35 men employed. 20 stamp mill, driven by compound condensing steam engine; one compound condensing duplex 10 drill Rand compressor; one double cylindered, double drum winding engine built by the Jenckes Machine Co., (cyl. 8in. x 12in., drum 42in. x 36in.); one 12in. x 24in. Forster ore breaker, with a capacity of 120 tons in 10 hours; two 50 h.p. horizontal tubular boilers, and one upright 25 h.p. boiler; stamp mill equipped with Golden Gate concentrator; plant lighted by electricity, etc. Up to 1st November, 1892, returns reported to the Mines Office gave 899 ounces, 12 dwt., from 3,129 tons rock crushed.

## WHITEBURN MINING CO.

Canadian Office: G. J. Partington, Superintendent, Whiteburn, Queen's County, N.S.

This is a private company organized to mine, smelt and otherwise work gold ores in the Whiteburn district, Queen's County, Nova Scotia. Holds under lease from the local Government 103 gold areas. Official returns of gold yield reported by the Mines Department, are as follows:—

Rock Crushed,				G	olo	l Viel	d.	
1888. 1889. 1890.	1,510	, yielding	1,412	OZ.	8	dwt. dwt.	13	grs.

Mines shut down from 1st July, 1890, to 1st April, 1891, when work was resumed, an average force of 30 men being employed. Plant consists of 10-stamp mill, hoisting and pumping gear, etc.

## WHITEWATER MINING CO.

W. J. Goepel, Managing Director, Victoria, B.C.

This company owns and operates the Whitewater mine, situated at the head waters of Rover Creek, in the West Kootenay district, Province of British Columbia. Mine seven miles from Wardville and twenty-one miles from Nelson. The returns of the yield in 1891, give \$1,540 in free gold, and \$1,625 sulphurets (estimated). Machinery plant valued at \$5,000.

Mine Superintendent: M. S. Davys, Nelson, B.C.

## WINDSOR GOLD CO., Ltd.

Incorporated October, 1890. Authorized Capital, \$100,000, divided into 40,000 shares of a value of \$2.50 per share.

#### Directors:

J. H. Harding, Truro, N.S., W. R. Stockbridge, Boston, Mass., D. W. Clarke, St. John, N.B., Gideon Havenor, St. John, N.B.

Henry G. Hardy, Boston.

## Head Office: F. J. Harding, St. John, N.B.

Formed to purchase, work and develop gold mines and other mining properties; to prospect, negotiate for, take up, license or lease, acquire, buy and sell the same, and do a general mining business. Holds under lease 36 gold areas at Ardoise, in Hants county, Province of Nova Scotia. No crushing done in 1892.

## Y-ONE MINING COMPANY.

Incorporated under the laws of the State of Illinois, 18th April, 1872. Authorized Capital, \$5,000,000, in shares of a value of \$10 each.

### Directors.

Col. J. S. Morgan, President.

P. N. Taylor,
J. T. Huntingdon,
J. M. Lewis,
H. S. Sprague.

Head Office: J. W. Lewis, Sec.-Treas., Room 28, Benedict Block, 29 Euclid Ave., Cleveland Ohio.

Formed to acquire and work mineral lands more particularly a property containing 135 acres, known as the V-One and Silver Creek mines, and situate in the township of O'Connor, Province of Ontario. Property adjoins the well known Beaver and Badger silver mines, and is distant from the town of Port Arthur about 26 miles. At last report (17th November, 1892), was running in tunnel to intersect main vein and had gone in about 40 ft.



## ABSTRACT

OF

# THE STATUTORY PROVISIONS

IN FORCE IN

THE DOMINION OF CANADA AND THE SEVERAL PROVINCES RESPECTING THE

FORMATION AND ORGANIZATION

OF

JOINT STOCK COMPANIES

J. A. GEMMILL, BARRISTER-AT-LAW, OTTAWA.

## DOMINION OF CANADA.

Under the provisions of "The Companies Act,"\* Revised Statutes of Canada, 1886, chapter 119, incorporation may be thus obtained:

Purposes. - Sec. 3. - The Governor-in-Council may, by letters patent under the Great Seal, grant a charter to any number of persons, not less than five, who petition therefor, constituting such persons, and others who thereafter become shareholders in the company thereby created, a body corporate and politic, for any of the purposes or objects to which the Legislative authority of the Parliament of Canada extends, except the construction and working of railways, or the business of banking and the issue of paper money, or the business of insurance.

Notice to be given. - Sec. 4. - One calendar month's notice must be given in the CANADA GAZETTE of intention to apply, stating therein :-

(a) The proposed corporate name of the company;

(b) The purposes for which its incorporation is sought;

(c) The chief place of business within Canada;

(d) The proposed amount of capital stock;
(e) The number of shares and the amount of each share;
(f) Names in full and the address and calling of each applicant, with special mention of not less than three and not more than fifteen of their number who are to be the first or provisional directors of the company, and the majority of whom must be residents of Canada.

Petition .-- Sec 5 .- Within a month after last publication of such notice, applicants may petition the Governor-in-Council for the issue of such letters patent :

(a) The petition must state the facts set forth in the notice, the amount of stock taken by each applicant, the amount paid in upon the stock of each applicant, and the manner in which it is held for the company;

(b) At least one half of the total amount of the proposed capital stock of the company must be subscribed;

(c) At least 10 per cent. of the stock so taken must be paid up thereon;

(d) The amount thus paid up must be paid into the credit of the company or of trustees therefor, and stand at such credit in some chartered bank in Canada, unless the object of the company is one requiring that it should own real estate, in which case any portion, not exceeding one half of the amount to be paid up may be taken as paid in, if bona fide invested in real estate suitable to such object, duly held by trustees for the company, and being of the required value over and above all incumbrances thereon.

Powers of the Company. - Sec. 24. - Every company incorporated under this Act may aquire, hold, sell and convey any real estate requisite for the carrying on of the undertaking of such company, and shall forthwith become and be vested with all property and rights, real and personal, theretofore held by or for it under any trust created with a view to its incorporation, and with all the powers, privileges and immunities requisite or incidental to the carrying on of its undertaking, as if it was incorporated by a special Act of Parliament, embodying the provisions of this Act and of the Letters patent.

Shares to be Paid in Cash. - Sec. 27. - Every share in the company shall, subject to the provisions of sub-section d of section 5 of this Act, be deemed to have been issued and to be held subject to the payment of the whole amount thereof in cash, unless the same has been otherwise agreed upon or determined by a contract duly made in writing and filed with the Secretary of State at or before the issue of such shares.

<sup>\*</sup> The advantage of obtaining a charter from the Dominion Government under this Act is that the company may carry on business in any part of Canada. The powers conferred by a provincial charter are limited to the province in which the charter may be granted.

Directors.—Sec. 28.—Board of Directors shall not be more than fifteen and not less than three.

Directors' Qualification. - Sec. 30. - A director must be a shareholder, owning stock absolutely in his own right, and to the amount required by the by-laws of the company, and not in arrear in respect of any call thereon. The majority of directors must be residents in Canada.

Increase or Decrease of Number. - Sec. 31. - The number of directors may be increased or decreased by by-law.

Powers of Directors.—Sec. 35.—The Directors of the company may administer the affairs of the company in all things and make or cause to be made for the company any description of contract which the company may by law enter into; and may, from time to time, make by-laws, not contrary to law or to the letters patent of the company, or to this Act, for the following purposes :-

(a) The regulating of the allotment of stock, the making of calls thereon, the payment thereof, the issue and registration of certificates of stock, the forfeiture of stock for non-payment, the disposal of forfeited stock and of the proceeds thereof, and the transfer of stock;

(b) The declaration and payment of dividends;

(c) The number of directors, their term of service, the amount of their stock qualification, and their remuneration, if any;

(d) The appointment, functions, duties and removal of all agents, officers and servants of the company, the security to be given by them to the company, and their

(e) The time and place for the holding of the annual meeting of the company, the calling of meetings, regular and special, of the board of directors and of the company, the quorum, the requirements as to proxies, and the procedure in all things at such meetings;

(f) The imposition and recovery of all penalties and forfeitures which admit of regulation by by-law.

(g) The conduct in all other particulars of the affairs of the company;

And the directors may, from time to time, repeal, amend or re-enact the same; but every such by-law and every repeal, amendment or re-enactment thereof, unless in the meantime confirmed at a general meeting of the company, duly called for that purpose, shall only have force until the next annual meeting of the company, and in default of confirmation thereat, shall, at and from that time only, cease to have

2. No by-law for the issue, allotment or sale of any portion of the unissued stock at any greater discount, or at any less premium than that which has been previously authorized at a general meeting, and no by-law for the remuneration of the president or any director, shall be valid or acted upon until the same has been confirmed at a general meeting.

Issue of Bonds. - Sec. 37 .- The directors may, when authorized by a by-law for that purpose, passed and approved of by the votes of shareholders representing at least two-thirds in value of the subscribed stock of the company represented at a special general meeting, duly called for considering the by-law :-

(a) Borrow money upon the credit of the company, and issue bonds, debentures, or other securities for any sums borrowed, at such prices as are deemed necessary or expedient; but no such debenture shall be for a less sum than one hundred dollars;

(b) Hypothecate or pledge the real or personal property of the company to secure any sums borrowed by the company;

But the amount borrowed shall not, at any time, be greater than seventy-five per cent. of the actual paid up stock of the company; but the limitation made by this section shall not apply to commercial paper discounted by the company.

Calls. -Sec. 38. -The directors may, from time to time, make such calls upon the shareholders in respect of all moneys unpaid upon their respective shares as they think fit, at such times and at such places and in such payments or instalments as the letters patent, or this Act, or the by laws of the company, require or allow,

### TARIFF OF FEES.

The following is the schedule of the fees payable :-		
<ol> <li>When the proposed capital stock of the company is \$500,000 and upwards.</li> </ol>		
and upwards, and less than \$500,000	\$200	00
less than \$200,000	150	
4. When the proposed capital stock is less than \$100,000.	100	00
of their the proposed capital stock is \$40,000 or loss the	50	00
\$40,000 ir less than	30	00

### FORMS.

[The following forms have been extracted from Mr. W. E. Hodgins' work on the Incorporation of Joint Stock Companies, Canada. 1888.]

# Notice of Intention to Apply for Letters Patent of Incorporation, to be Inserted in the "Canada Gazette."

Notice is hereby given that within one month after the last publication of this notice in the Canada Gasette, application will be made to His Excellency the Governor-General in Council for a charter of incorporation by letters patent, under the provisions of the "Companies' Act," Revised Statutes of Canada, chapter 119, incorporation the application and such subscript the application of the statement of the continuous statement of the continu porating the applicants, and such other persons as may become shareholders in the proposed company, a body corporate and politic, under the name and for the purpose hereinafter mentioned :-

- (1) The proposed corporate name of the company is "The Company," (Limited.)
- (2) The purposes within the purview of the Act, for which incorporation is sought,
- (3) The chief place of business of the said company is to be the of in the Province of
  - (4) The intended amount of the capital stock is dollars.
- (5) The number of shares is to be , and the amount of each share is to be of the value of dollars.
- (6) The names in full, and the address and calling of each of the applicants, are as follows :of whom the said are to be the

first or provisional directors of the said company.

Dated at , this day of , A.D. 18

Solicitors for the Applicants,

## Declaration Verifying Insertion in the "Canada Gazette" of Notice of Intention to Apply for Letters Patent of Incorporation.

Province of County of To wit: . In the matter of the application of incorporation as "The Company" (Limited).

I, of the of

I. That I have searched the files of the Canada Gazette and find that notice of the intention of the petitioners therein mentioned to make application for letters patent of incorporation, as "The Copy of which is hereto annexed, marked "A," was duly inserted in the issues of the Canada Gazette of the dates following, that is to say, 18

And I make this solemn declaration conscientiously believing the same to be true, and by virtue of the "Act Respecting Extra Judicial Oaths."

Declared before me at the of in the this day of A.D., 18

### 3. Petition for Incorporation.

To His Excellency

The Governor-General-in-Council:

The petition of

humbly sheweth:

- (1) That your petitioners are desirous of obtaining a charter of incorporation by letters patent under the provisions of "The Companies' Act," Revised Statutes of Canada, chapter 119, incorporating your petitioners and such others as may become shareholders in the company thereby created a body corporate and politic, under the name of "The Company" (Limited), which is not the name of any other known company, incorporated or unincorporated, or liable to be confounded therewith, or otherwise on public gronnds objectionable.
- (a) Here insert names in full, address, and calling or occupation of each of the applicants.
- (2) That your petitioners have given one month's previous notice of their intention to apply for the said letters patent by inserting the same in the issues of the Canada Gazette of the following dates, 18, viz.:—
- (3) That the purposes or objects of the said company within the purview of the Act for which incorporation is desired, are
  - (4) That the operations of the said company are to be carried on at , and elsewhere throughout the Dominion of Canada.
- (5) That the chief place of business of the said company is to be at , of , in the Province of , in the Dominion of Canada aforesaid.
- (6) That the amount of the capital stock of the said company is to be dollars.
- (7) That the said stock is to be divided into shares of the value of dollars each.

(8) That the said first or provisional directors of the said company.

are to be the

(9) That your petitioners have taken the amount of stock, and paid in thereon the several amounts thereon set opposite to their respective names, as follows,—

Petioner's Names in Full.	Number of Shares Taken.	Amount of Stock subscribed for.	Amount Paid in on Stock Subscribed.	How Paid
1				

(10) The agregate of stock so taken amounts to dollars, one half of the total amount of the stock of the company, and the aggregate paid in on the stock so taken amounts to dollars, per cent thereof; such aggregate has been paid to the credit of the of and is now standing at such credit in the Bank, in the of agrees by the certificate of manager of the said bank at aforesaid, which is hereto annexed.

There has been invested in real estate, suitable to the objects of the company, the sum of dollars.

The said real estate consists of dollars over and above all incumbrances thereon, being sufficient, with the sum so paid in as aforesaid, to make and is duly held by per cent. of the aggregate of the stock so taken, and company.†

Your petitioners therefore pray,

That your Excellency will be pleased to grant a charter of incorporation, by letters patent under the Great Seal, to your petitioners, and such others as may become shareholders in the company thereby created a body corporate and politic, for the purposes and objects aforesaid, under the name of "The Company" (Limited.)

<sup>\*</sup> Here state if paid in to the credit of the company, or of trustees for the company, giving the names of such trustees.

<sup>†</sup> This clause is only to be inserted when necessary.

And your petitioners, as in duty bound, will ever pray.

Dated at the of in the of day of this A.D., 18

Signed and executed) in the presence of

## Declaration Verifying Signatures to Petition Praying for Letters Patent of Incorporation.

CANADA. In the matter of application Province of and others for letters patent County of of incorporation as "The To wit: Company" (Limited).

I, of the of in the County of and Province of do solemnly declare:

I. That I was personally present and did see sign their respective names to the petition (hereunto annexed) praying for letters patent of incorporation as "The Company" (Limited).

2. That I know the said

3. That the signatures the proper handwriting of the said parties respectively. are of

And I make this solemn declaration conscientiously believing the same to be true, and by virtue of the "Act Respecting Extra Judicial Oaths."

Declared before me at the of in the of this day of , A.D. 18 .

### Declaration Verifying Truth of Petition as to Proposed Corporate Name.

CANADA. In the matter of the application of Province of and others for letters patent of incorporation as "The County of Company " (limited). To wit:

I, of the of in the and Province of do solemnly declare:

(1) That the several allegations and statements made and contained in the petition for incorporation of "The (Limited), hereunto annexed, are, to the best of my knowledge and belief, true and correct.

(2) The proposed corporate name, "The (Limited), is not, as I verily believe, the name of any other known company, incor-Company" porated or unincorporated, or liable to be confounded therewith, or otherwise on public grounds objectionable,

And I make this solemn declaration conscientiously believing the same to be true, and by virtue of the "Act Respecting Extra Judicial Oaths."

Declared before me at the of in the of this A.D., 18

## 6. Bank Manager's Certificate.

In the matter of the application of and others, for letters patent of incorporation as "The Company " (Limited). at the in the and Province of do hereby certify: That there is deposited in this bank at the credit of\* Company" (Limited), the sum of and the said sum is now remaining at such credit. dollars. aforesaid, this day of A.D., 18 Manager (or agent). Witness.

## Declaration Verifying Signature of Bank Manager to Certificate of Deposit.

CANADA.
Province of
County of
To wit:

I,
County of
solemnly declare:

In the matter of the application of and others for letters patent of incorporation as "The Company"

(Limited),
of the of in the and Province of do

(1) That I was personally present and did see the annexed certificate of deposit who is the manager (agent or cashier) of Bank of aforesaid.

b

sh

pt

bu

(2) That I know the said

(3) That I am the subscribing witness to the said document.

And I make this solemn declaration conscientiously believing the same to be true, and by virtue of the "Act Respecting Extra Judicial Oaths."

Declared before me at the of in the of this day of A.D., 18

<sup>\*</sup>Here state if the amount be deposited to the credit of the company or of trustees thereof.

## 3. Form of Letters Patent.

### CANADA.

VICTORIA, by the Grace of God, of the United Kingdom of Great Britain and Ireland, Queen, Defender of the Faith, etc., etc.

To all to whom these presents shall come, or whom the same may in any wise concern:

WHEREAS, in and by "The Revised Statutes of Canada," chapter 119, known as "The Companies' Act," it is amongst other things in effect enacted that the Governor in Council may, by letters patent under the Great Seal, grant a charter to any number of persons not less than five who petitition therefor, constituting such persons, and others who thereafter become shareholders in the company thereby created, a body corporate and politic for any of the purposes or objects to which the legisla-tive authority of the Parliament of Canada extends, except the construction and working of railways, or the business of banking and issuing of paper money, or the business of insurance, upon the applicants therefor establishing to the satisfaction of the Secretary of State, or of such other officer as may be charged by the Governor-in-Council to report thereon, due compliance with the several conditions and terms in and by the said Act set forth and thereby made conditions precedent to the granting of such charter.

And whereas have petitioned for a charter under the Act, constituting them, and such others as may become shareholders in the company thereby created, a body corporate and politic, under the name of purposes hereinafter mentioned, and have established to the satisfaction of the Secre-, for the tary of State for Canada (no other officer having been charged by the Governor-General-in-Council to report thereon), due compliance with the several conditions and terms above referred to.

And whereas, among other things, it is in the notice of this application and in the said petition averred, and it has been established that the amount of the capital stock of the intended company is dollars, divided into shares of dollars each.

That the said has taken shares of said stock, and has paid in thereon the sum of dollars.

That the said has taken shares of said stock, and has paid in thereon the sum of dollars.

That the said has taken shares of the said stock, and has paid in thereon the sum of dollars.

That the aggregate of the capital stock taken is the aggregate paid in thereon is dollars, and dollars; such aggregate has been paid into the credit of the said company in the in the being a chartered bank in Canada, and is now standing at such credit.

Now Know Ye, that, by and with the advice of our Privy Council for Canada, and under the authority of the hereinbefore in part recited Act, and of any other power and authority whatsoever in us vested in this behalf, we do, by these our letters patent, constitute the said , and all others who may become shareholders in the said company, a body corporate and politic, by the name of with all the rights and powers given by the said Act and for the

purposes of

That the place within the Dominion of Canada which is to be the chief place of business of the said company is

The capital stock of the said company shall be dollars, divided into dollars each, subject to the increase of such capital stock under the provisions of the said Act,

That the said the company.

are to be the first or provisional directors of

Provided always that nothing in these presents, expressed or contained, shall be taken to authorize the construction or working of railways, the business of banking, or the issue of paper money, or of insurance, by the said company.

In testimony whereof, etc.

(Great Seal.)

## PROVINCE OF ONTARIO.

Under the provisions of "The Ontario Joint Stock Companies Letters Patent Act," Revised Statutes of Ontario, 1886, chapter 157.

Certain Powers May be Granted by Letters Patent to Companies Incorporated in Britain.—Sec. 3.—Any corporation now or hereafter incorporated under Imperial Statutes may be authorized by the Lieutenant-Governor-in-Council, by letters patent under the Great Seal of the Province, to carry on any of its business in the Province of Ontario. A verified copy of the Act of Parliament, charter or other instrument incorporating such company must first be deposited with the Provincial Secretary.

Charters for Other Purposes.—Sec. 4.—A charter of incorporation may be granted to any number of persons, not less than five, for any purposes or objects to which the legislative authority of the Legislature extends, except the construction and working of railways, and the business of insurance.

Notice to be Given.—Sec. 6.—Four consecutive weeks' notice of intention to apply must be given in the *Ontario Gazette*. The notice should give information similar to that required under Sec. 4 of the Dominion Act. See page 500.

Petition.—Sec. 7.—Within a month after the last publication of the notice the applicants may petition the Lieutenant-Governor, through the Provincial Secretary, for the issue of the letters patent;

(2) The petition should in every respect correspond with the notice in the Gazette, and in addition state the amount of cak taken by each applicant, and also the amount, if any, paid in upon the stock of each applicant;\* (3) Also whether the amount is paid in cash or by transfer of property, or how otherwise.

(4) The petition should be signed by each of the applicants personally, but if in any case it is signed by attorney the power of attorney should accompany it.

General Powers.—Sec. 16.—Are similar to those under Sec. 24 of the Dominion Act. See page 500.

**Directors.**—Sec. 29.—The affairs of the company shall be managed by a board of not less than three directors.

Qualification.—Sec. 31.—A director must be a shareholder owning stock absolutely in his own right and not in arrear in respect of any call thereon.

Calls.—Sec. 45.—Not less than ten per cent. upon the allotted stock of the company shall, by means of one or more calls, be called in and made payable within one year from the incorporation of the company; the residue when and as the by-laws of the company direct.

<sup>\*</sup>The subscriptions for stock are proved by producing the company's stock book with the signatures of each subscriber duly verified,

Power to Issue Bonds, Etc.—Sec. 38.—(1) In case a by-law authorizing the same is sanctioned by a vote of not less than two-thirds in value of the shareholders then present in person or by proxy at a general meeting duly called for considering the by-law, the directors may borrow money upon the credit of the company, and issue the bonds, debentures or other securities of the company, and may sell the said bonds, debentures, or other securities at such prices as may be deemed expedient or be necessary; but no such debentures shall be for a less sum than \$100.

(2) The directors may, under like sanction, hypothecate, mortgage or pledge the real or personal property of the company to secure any sum or sums borrowed for the purposes thereof.

**Preferential Stock.**—Sec. 25.—(1) The directors may make a by-law for creating and issuing any part of the capital stock as preference stock, giving the same such preference and priority as respects dividends and otherwise, over ordinary stock as may be declared by the by-law.

(2) The by-law may provide that the holders of such preference shares shall have the right to select a certain stated proportion of the board of directors, or may give them such other control over the affairs of the company as may be considered expedient.

(3) No such by-law shall have any force or effect whatever until after it has been unanimously sanctioned by the vote of the shareholders, present in persor or by proxy, at a general meeting of the company, duly called for considering the same, or unanimously sanctioned in writing by the shareholders of the company.

(4) Holders of such preference stock shall be shareholders within the meaning of this Act, and shall in all respects possess the rights and be subject to the liabilities of shareholders within the meaning of this Act, provided however, that in respect of dividends and otherwise they shall, as against the original or ordinary shareholders, be entitled to the preference given by any by-law as aforesaid.

(5) Nothing in this section shall affect or impair the rights or credits of any

### Tariff of Fees.

For a charter when the proposed capital of the company is \$200,000 or	
when it is \$100,000, but is less than \$200,000.  When it is \$50,000, but is less than \$200,000.	\$60.00
	50.00
	40.00
When it is \$3,000 or less	30.00
	10.00

## PROVINCE OF QUEBEC.

Under the provisions of the Revised Statutes of Quebec, 1888.

Purposes.—Article 4696.—A charter of incorporation may be granted to any number of persons, not less than five, for any of the purposes within the jurisdiction of the Legislature of the Province except for the construction and working of railways and the business of insurance.

Notice.—Article 4697.—Four weeks' notice of application to be given in the Quebec Gazette. Number of directors to be not less than three and not more than nine, of whom the major part shall be resident in Canada and be British subjects. See Form of Notice, page 511.

Petition.—Article 4698.—Within a month of last publication of notice, petition may be sent in to the Lieutenant-Governor for issue of letters patent.

- (2) The petition is ust recite the facts set forth in the notice and the amount of stock taken by each applicant and by all other persons therein named and the amount paid in upon the stock of each applicant and the manner in which the same has been paid in and is held for the company.
- (3) Aggregate of stock taken must be at least one-half of the total amount of the stock of the company.
- (4) The aggregate paid in thereon must be at least ten per cent. thereof, or five per cent. of the total capital, unless such exceed \$500,000, in which case the aggregate paid in upon such excess must be at least two per cent. thereof.
- (5) Such aggregate must have been paid in to the credit of the company or of trustees therefor, and must be standing at such credit in some chartered bank within the Province unless the object of the company is one requiring that it should own real estate, in which case not more than one half thereof may be so taken as invested in real estate suitable to such object, duly held by trustees therefor, and being fully of the full value over and above all incumbrances thereon.

Capital Stock.—Article 4722.—(1) The capital stock must consist of that portion of the amount authorized by the charter which shall have been bona fide subscribed for and allotted, and must be paid in cash.

- (2) The property accounts of a company must represent only the amount of the actual bona fide outlay necessary for the undertaking. No stock shall be issued to represent the increased value of any property, and any such issue shall be null and void.
  - (3) Watering of stock is prohibited, and all stock so issued shall be null and void.
- (4) The capitalization of surplus earnings and the issue of stock to represent such capitalized surplus are also void, and all stock so issued shall be null and void, and the directors consenting to such issue of stock shall be jointly and severally liable to the holders thereof for the reimbursement of the amount paid for such stock.
- (5) Every form and manner of fictitious capitalization of stock, or the issuing of stock which is not represented by a legitimate and necessary expenditure in the interest of the company, and not represented by an amount in each paid into the treasury of the company which has been expended for the promotion of the objects of the company, is prohibited, and such stock is null and void.

Corporation Under Imperial Statutes.—Article 4764.—In case a corporation incorporated under Imperial statutes carries on or desires to carry on any of its business within the Province, letters patent may be granted to such company, and the company may thenceforth exercise within the Province any powers, privileges and rights set forth in the letters patent. Article 4765.—A certified true copy of the Act of Parliament, charter or other instrument incorporating the company must be deposited with the Provincial Secretary before the letters patent will issue.

### Tariff of Fees.

1.	When the capital shall not exceed \$10,000 a fee of	\$25.00
2.	From \$10,000 to \$50,000,	30.00
3.	From \$50,000 to \$100,000	40.00
4.	From \$100,000 to \$200,000 From \$200,000 and over	50.00
3.	a tom paoo, ooo and orer	60.00

## Form of Notice of Application, Quebec.

Notice is hereby given that manufacturer contractor

grocer, contractor

machinist, merchant

merchant, all of the of the in the Province of Quebec, intend to apply for letters patent in virtue of section 4696 and following of the Revised Statutes of the said Province, to constitute them, and other persons who may become shareholders, a body politic and corporate in virtue of the said Statutes, under the name of "The Company."

The object of the said company will be the

The chief office and place of business of the said company will be in the of in the Province of Quebec.

The amount of capital stock of the said company will be thousand dollars, divided into shares of dollars cash. The above named persons, all subjects of Her Majesty, and residing in Canada, are to be provisional directors of the said company.

Date

Attorney for Petitioners,

## NOVA SCOTIA.

Under the provisions of the "Nova Scotia Joint Stock Companies' Act," Revised Statutes of Nova Scotia, 1884, cap. 79, incorporation is granted for the same purposes and subject to the same conditions of procedure and form as prevail under the "Dominion of Canada Joint Stock Companies' Act," ante page 500.

### Tariff of Fees.

When the capital stock is \$10,000 and under.  When the capital stock is up to \$50,000.  When the capital stock is up to \$100,000.	\$20.00
When the capital stock is up to \$100,000.  When the capital stock is up to \$250,000.	30.00
When the capital stock is up to \$250,000.  When the capital stock is up to \$50,000.	40.00
When the capital stock is up to \$500,000	50.00
When the capital stock is up to \$500,000.  When the capital stock is over \$500,000.	60.00
4,500,000	70.00

## NEW BRUNSWICK.

Under the provisions of the "New Brunswick Joint Stock Companies' Letters Patent Act," 48 Vic., (1885.) cap. 9.

Purposes.—Sec. 3.—The Lieutenant-Governor-in-Council may grant a charter to any number of persons, not less than five, who shall petition therefor, constituting such persons, and others who may become shareholders in the company thereby created, a body corporate and politic for any purposes or objects to which the legislative authority of the Legislature of New Brunswick extends, except the construction and working of railways and the business of insurance, or the management

of trades unions, friendly societies, building societies or other associations of like character.

Notice to be Given. -Sec. 4.—Two weeks' previous notice must be given in the Royal Gazette of intention to apply, and the notice must state:

- (a) Proposed corporate name of the company;
- (b) The object for which its incorporation is sought;
- (c) The town in New Brunswick in which the chief place of business is to be;
- (d) The amount of capital stock, which shall not be less than \$2,000 actually subscribed;
  - (e) The number of shares and amount of each share;
- (f) The names, address and calling of each of the applicants, with special mention of not less than three of their number who are to be the first or provisional directors of the company.

**Petition.**—Sec. 5.—Within a month applicants may petition the Lieutenant-Governor, through the Provincial Secretary, for issue of such letters patent.

- (a) Such petition must recite the facts set forth in the notice, and most further state the amount of stock taken by each applicant and the amount, if any, paid in upon the stock of each applicant;
- (b) The aggregate of the stock so taken must be at least one-half of the total stock of the company;
- (c) The petition must also state whether such amount is paid in cash or by transfer of property, or how otherwise.
- (d) In case the petition is not signed by all the shareholders whose names are proposed to be inserted in letters patent, it shall be accompanied by a memorandum of association, signed by all the persons whose names are to be so inserted, or by their attorneys, duly authorized in writing, and such memorandum shall contain the particulars required by the next preceding section and may be in the form A in the schedule of this Act. See page 517.
- (e) Any payments which shall have been made in cash on account of the stock must have been paid in to the credit of the company or of trustees therefor, and must be standing at such credit in some chartered bank in the Province.

When Publication not Necessary.—Sec. 7.—Publication of notice is not necessary when capital stock does not exceed \$5,000.

**Directors.**—Sec. 19.—The affairs of every company shall be managed by a board of not less than three directors.

**Directors' Qualification.**—Sec. 21.—A director must be a shareholder owning stock in his own right to the amount required by the by-laws of the company, and not in arrear in respect of calls.

First Call.—Sec. 43.—Not less than ten per cent. upon the allotted stock of the company shall by means of one or more calls be made payable and called in within one year from the incorporation of the company.

Restriction.—Sec. 69.—No company shall issue stock to represent the increased value of any property of the company, nor shall the watering of stock be allowed. The issue of stock prohibited is null and void.

Issue of Shares.—Sec. 83.—Every share in the company shall be deemed and taken to have been issued, and to be held subject to the payment of the whole amount thereof in cash, unless the same shall have been otherwise determined by a contract duly made in writing and filed with the Provincial Secretary at or before the issue of the shares.

What Prospectus Must Contain.—Sec, 94.—Every prospectus of the company and every notice inviting persons to subscribe for shares in the company shall specify the date and names of the parties to any contract entered into by the company or the promoters, directors or trustees thereof, whether subject to adoption by the directors of the company or otherwise; and any prospectus or notice specifying the same shall be deemed fraudulent on the part of the promoters, directors and officers of the company knowingly issuing the same as regards any person taking shares in the company on the faith of such prospectus unless he shall have had notice of such contract.

Borrowing Powers.—Sec. 85.—In case a by-law authorizing the same is sanctioned by a vote of not less than two-thirds in value of the shareholders then present in person or represented by proxy at a special general meeting duly called for considering the by-law, the directors may borrow money upon the credit of the company and issue the bonds, debentures or other securities for any sums borrowed at such prices as may be deemed expedient or necessary, but no such debentures or bonds shall be for a less sum than one hundred dollars, and the directors may, under the like sanction, hypothecate or pledge the real or personal property of the company to secure any sums borrowed for the company, provided that the amount borrowed shall not at any time be greater than seventy-five per cent. of the actual paid up stock of the company. This limitation does not apply to the commercial paper discounted by the company.

### Tariff of Fees.

	When the proposed capital stock of the company is \$10,000 or less the fee	
	\$25,000 the fee to be	
	\$50,000 the fee to be	
	\$100,000 the fee to be	30.00
	\$200,000 the fee to be	40.00
6.	When the proposed capital stock of the company is \$200,000 and less than  When the proposed capital stock of the company is \$200,000 and less than	60.00
7.	When the proposed capital stock of the company is to be \$300,000 and less than \$500,000, the fee to be.  When the proposed capital stock of the company is to be \$300,000 and less	80.00
8.	When the proposed capital stock of the company is \$500,000 and less than \$1,000,000 the fee to be	100.00
8.	For every \$500,000 in excess of \$1,000,000 an additional fee of	25.00

## SCHEDULE. FORM A.

## Section 5, Sub-Section 4.

Memorandum of Association of the Company, a company for which incorporation by letters patent is sought under the provisions of the New Brunswick Joint Stock Companies Letters Patent Act and a petition for which incorporation accompanies the memorandum agreeably to the Act.

1st. The proposed corporate name of the company is "The Company."

2nd. The object for which the incorporation of the company is sought is (here state the object of the company) with such other things as are incident thereto.

3rd. The office or principal place of business is to be at in the County of

4th. The nominal capital of the company is (here state the total capital) to be divided into (here state the number of shares) shares of (here state the amount of each share) dollars each.

5th. The names of the provisional directors of the company are:

of of	in the County of in the County of	Farmer,
of	in the County of	Merchant, Banker.

We, the several persons whose names are subscribed, are desirous of being formed into a company in pursuance of this memorandum of association, and the petition herewith presented, under the New Brunswick Joint Stock Companies Letters Patent Act, and we hereby respectively agree to take the number of shares in the capital of the company set forth opposite our names:

Address.	OCCUPATION.	No. of Shares
	1 17	
	Address.	Address. Occupation.

## MANI TOBA.

Under the provisions of the Consolidated Statutes of Manitoba (1880-1), p. 218.

Purposes.—Sec. 226.—The Lieutenant-Governor may grant a charter to any number of persons, not less than five, who shall petition therefor and same may be created a body corporate and politic for any of the purposes or objects to which the legislative authority of the Legislature of Manitoba extends, except the construction and working of railways and the business of insurance and the buying and selling of land. The capital stock of a company incorporated under the Act can not at any time exceed \$500,000.

Notice..—Sec. 226.—A month's notice of intention to apply, to be given in Manitoba Gazette. The notice should give information similar to that required under Sec. 4, of thr Dominion Act. See page 500.

Petition.—Sec. 226.—Within a month after the last publication the applicants may petition for the issue of Letters Patent:

(1) Such petition must state the facts required to be set forth in the notice, and must further state the amount of stock taken by such applicant, and also the amount, if any, paid in upon the stock of each applicant;

(2) The petition shall also state whether the amount is paid in cash or transfer of property or how otherwise;

(3) In case the petition is not signed by all the shareholders whose names are proposed to be inserted in the letters patent it shall be accompanied by a momorandum of association, signed by all the parties whose names are to be inserted, or by their attorneys duly authorized in writing, and such memorandum shall contain the particulars required by the next preceding sub-section.

There is no requirement as to subscription of stock or the payment of a percentage of the stock at the time of the application for incorporation.

Directors.—Sec. 243.—The board of directors shall not be less than three nor more than nine directors.

Borrowing Powers. - Sec. 250. - Similar to Ontario Joint Stock Company, pages 508-9.

Calls.—Sec. 255.—Not less than ten per cent. upon the allotted stock of the company shall, by means of one or more calls, be called in and made payable within one year from the incorporation of the company; the residue when and as the by-laws of the company shall direct.

### Tariff of Fees.

\$500,000 and less than \$500,000	\$150.00
\$200,000 and less than \$500,000 \$100,000 and less than \$200,000	
\$50,000 and less than \$100,000.	75.00
Less than \$50,000.	50.00
Less than \$50,000.	30.00

## NORTHWEST TERRITORIES.

Under the Provisions of "The Companies' Ordinance," Revised Ordinances of the N.W.T., 1888, Chapter 30.

Purposes.—Sec. 3—A charter of incorporation may be granted by the Lieutenant-Governor to any number of persons, not less than three, for any of the purposes or objects to which the legislative authority of the Legislative Assembly of the Territories extends.

Notice to be Given.—Sec. 4.—The applicants must advertise by notice published at least once in the *Official Gazette* of the Territories, and in three consecutive weekly issues of any newspaper published at or nearest the place which is to be the chief place of business of the company, their intention to apply for the same:—

- (1) Proposed corporate name of the company.
- (2) The object of the incorporation.
- (3) Place which is to be its chief place of business.
- (4) Proposed amount of its Capital Stock.

(5) The number of shares and amount of each share.

(6) Names in full and address and calling of each applicant with special mention of the names of not less than three nor more than nine of their number who are to be the first directors of the company, the majority of whom shall be residents of Canada.

Petition.—Sec. 5.—Within two months after the last publication of such notice the applicants may petition the Lieutenant-Governor for the issue of such Letters Patent.

## Contents of Petition.—Sec. 6.—The petition shall set forth:—

- (1) The facts contained in the notice.
- (2) The amount of stock taken by each applicant and the amount paid in upon the stock of each applicant, as also the manner in which the same has been paid in, and is held for the company.
- Sec. 7.—The aggregate of the stock so taken shall be at least the one-half of the total amount of the proposed Capital stock of the company.
- Sec. 8.—The aggregate paid in on the aggregate stock so taken shall be at least ten per cent. and shall be paid in to the credit of the company or trustees therefor, and shall be standing at such credit in Canada, unless the object of the company is one requiring that it should own real estate, in which case such aggregate may be taken as paid in if it is bona fide invested in real estate suitable to such object which is held by trustees for the company and is of the required value, over and above all incumbrances thereon.

General Powers of Company.—Sec. 30.—Are similar to those under Sec. 24 of the Dominion Act. See page 500.

Number of Directors. -Sec. 34.-Not more than nine and not less than three.

Qualification. - Sec. 36. - Same as in the Dominion Act. See page 501.

Borrowing, &c. - Sec. 44. - Same as in the Dominion Act. See page 501.

Calls. - Sec. 45. - May be made as the directors think fit.

### Tariff of Fees.

Sec. 113.—	
(1 When the Capital Stock of the company is \$400,000 and upwards the fee to be	\$200.00
(2) When the Capital Stock of the company is \$200.000 or upwards, and under \$400,000	150.00
(3) When the capital stock of the company is \$100.000 and upwards, and under \$200,000	100.00
(4) When the capital stock of the company is \$50,000 and upwards, and under \$100,000	50.00
(5) When the capital stock of the company is \$40,000 and upwards, and under \$50,000	40.00
(6) When the Capital Stock of the company is over \$10,000, and under \$40,000	30.00
(7) When the Capital Stock of the company is \$10,000 or under	20.00

## BRITISH COLUMBIA.

Prior to 26th April, 1890, the incorporation of joint stock companies was regulated by chapter 21 of the Consolidated Acts (1888), of British Columbia, but by the "Companies Act, 1890," 53 Vic., chap. 6, the stockholders of corporations formed under the provisions of the latter Act are to be subject to the conditions and liabilities of the Act of 1890 only. The Act of 1888 has not been repealed, and as incorporation under the Act of 1890 does not appear to be obligatory, it is apprehended a charter may still be obtained under the provisions of the Act of 1888. There is no doubt, at all events, that the provisions of the Act in respect to foreign corporations being admitted to do business in the Province are still in force.

Under the provisions of the "Companies' Act, 1890," 53 Vic., cap. 6:-

**Purposes.**—Sec. 2—Corporations for any lawful purpose may be formed according to the provisions of the Act, if the purpose comes within any of the classes of subjects in respect of which the Legislature of the Province has the power of legislation; and any such corporation, the members and stockholders thereof, shall be subject to the conditions and liabilities in the Act imposed, and to none others, anything contained in any law to the contrary notwithstanding.

Mode of Incorporation.—Sec. 3.—Any three or more persons who may desire to form a company under the Act may make, sign and acknowledge before some person competent to take the acknowledgement of deeds, a memorandum of association in duplicate, in which shall be stated the corporate name of the company, with the addition of the words "limited liability," the object for which the company shall be formed, the amount of its capital stock, and into how many shares (which must each be for the same amount) divided, the time of its existence (not to exceed fifty years), the number of shares of which the stock shall consist, the number of trustees, and their names, who shall manage the concerns of the company for the first three months, and the name of the city, town or electoral district in which the principal place of business of the company is to be located.

Fowers of Corporations.—Sec. 5.—When the memorandum of association referred to in section 3 shall have been filed with the Registrar of Joint Stock Companies, the same shall be the constitution of and binding upon the company, and the Registrar of Joint Stock Companies shall issue, under his hand and seal, a certificate of incorporation, stating that the company so applying for incorporation is incorporated as a company under this Act, and thereupon the persons who have signed and acknowledged the memorandum of association, and their successors shall be, for the term mentioned in the memorandum of association, a body politic and corporate, in fact and in name, by the name stated in the memorandum of association, of which the trustees mentioned in the memorandum of association, who are to manage the concerns of the company for the first three months, are to be trustees for the first three months, and shall, by their corporate name, have succession for the period jimited, and shall have power:—

- (a) To issue shares, limited to the number stated in their memorandum of association.
  - (b) To sue and be sued in any court.
  - (c) To make and use a common seal, and alter the same at pleasure.
- (d) To purchase, hold, sell and convey such real and personal estate as the purposes of the corporation shall require.
- (e) To appoint such officers, agents and servants as the business of the corporation shall require; to define the powers, prescribe the duties, and fix the compensation (if any) of such officers, agents and servants from time to time, as occasion may justify.
- (f) To require of such officers, agents and servants such security as may be thought proper for the fulfilment of their duties, and to remove them at will, except that no trustee shall be removed from office unless by a vote of two-thirds of the

whole number of trustees, upon a written request signed by holders of two-thirds of the capital stock of the company actually subscribed.

(g) To make by-laws, not inconsistent with this Act, for the organization of the company, the management of its property, the regulation of its affairs, the transfer of its stock, and for carrying on all kinds of business within the objects and purposes of the company.

Liability of Shareholders.—Sec. 6.—No shareholder in any such company shall be individually liable for the debts or liabilities of the company; but the liability of each shareholder shall be limited to the calls and assessments to be legally levied upon the shares held by him.

Additional Powers. —Sec. 8.—All companies incorporated or registered under his Act shall have, in addition to the powers conferred on them by section 5, the ollowing powers, namely:—

(a) The power, subject to the provisions of this Act, to borrow money for the purpose of carry out the objects of their respective incorporations, but the total amount of money so borrowed, together with all other debts of the corporation, shall not at any time exceed the amount of its capital stock.

(b) The power, subject to the provisions of this Act, to execute mortgages of their real and personal property, to issue debentures secured by mortgages or otherwise; to sign bills, notes, contracts and other evidences of, or securities for, money borrowed, or to be borrowed, by them for the purpose aforesaid, and to pledge debentures as security for temporary loans.

These powers shall not be exercised except with the consent of the shareholders representing two-thirds in value of capital stock of the company actually paid in.

Corporation not to issue Bills, Notes, &c., for circulation as Money.—Sec. 9.—No corporation incorporated or registered under this Act shall, by any implication or construction, be deemed to possess the power of issuing bills, notes or other evidences of debt, for circulation as money, or to enable a corporation by any device, to carry on the business of banking or insurance; but nothing in this section shall be construed into preventing a corporation from issuing bills, notes or other evidences of debt for its obligation.

Corporation may make certain stipulations.—Sec. 10.—It shall be lawful for a company incorporated or registered under this Act to stipulate in any or all of its contracts, mortgages, bills, notes or other evidences of debt, that the property of the company only shall be responsible for the obligation, and that the uncalled up stock or assessments shall not be applied thereto to any extent, and in any such case the creditor or other person entitled to the benefit of any such contract or obligation, shall be deemed to have waived the liability of the individual stockholders to assessment.

Number of Trustees.—Sec. 11.—The corporate powers of the corporation shall be exercised by a board of not less than three trustees, who shall be stockholders n the company and residents of the Province.

Assessments.—Sec. 29.—The trustees of any corporation incorporated under this Act shall have power to levy and collect, for the purpose of paying the proper and legal expenses of such corporation and the obligations thereof, assessments upon the capital stock thereof (the aggregate amount of which, however, is not to exceed the amount of the capital stock), in the manner and form and to the extent hereinafter provided.

Total Amount of Assessment.—Sec. 30.—The total amount of assessment levied upon each share shall not exceed in the aggregate the value at which it was issued.

Limit of Assessment.—Sec. 31 -- No one assessment, except as hereinafter provided, shall exceed 10 per cent. of the amount of the capital stock of the company named in the memorandum of association actually subscribed, and no assess-

ment shall be levied while any portion exceeding twenty-five per cent. of any previous assessment shall remain unpaid or uncollected, except in cases (a) where all the powers vested in the company by this Act for the purpose of collecting such previous assessments shall have been exhausted; or (b) where the collection of a previous assessment upon one or more stockholders shall have been restrained by injunction or otherwise.

(1) The trustees of any company incorporated or registered under this Act may, with the consent of its shareholders representing at least two-thirds in value of the capital stock of the company actually paid in, levy an assessment not exceeding twenty-five per cent. of the amount of capital stock of the company actually subscribed but not previously called up at the time of such consent being given, and any assessment so levied shall be subject, except as to amount, to all the provisions of this Act relating to the levying and collecting of assessments.

Concurrence of Board to Levy.—Sec. 32.—No assessment shall be levied except by order of the board of trustees, concurred in by a majority of said board, and entered upon the records of the corporation, and notice thereof may be, in a manner, prescribed by the by-laws of the company.

Sec. 46.—Companies organized under the Companies' Act, as incorporated in 1888, may become incorporated under this Act.

Sec. 47.--Companies incorporated under any Act of the Province or late Colonies may receive from Registrar a certificate or registration under this Act.

## Schedule of Fees, under this Act.

Filling certificate	\$20.00
Publication in B. C. Gazette	5.00
Every search. :	.50

As already stated (page 517) the Companies' Act of 1878, in the Consolidated Acts of 1888, chapter 21, appears to be still in force, and, for the purpose of reference, a brief abstract is given:—

Sec. 2.—The Imperial Act, "The Companies' Act, 1862," has, as far as practicable, and save as altered and modified by Provincial Statutes, the force of law in the Province.

**Purposes.**—Sec.12.—Corporations for any lawful purposes may be formed if the purpose comes within the class of subjects in respect of which the Legislature of the Province has the power of legislation.

Mode of Incorporation.—Sec. 13.—Similar to Sec. 3 of the "Companies' Act of 1890." (See page 517.)

Powers of Corporations. - Sec. 16. - Similar to Sec. 5 of the "Companies' Act of 1890." (See page 517.")

Borrowing Powers.—Sec 17.—Similar to Sec. 8 of the "Companies' Act of 1890." (See page 518.)

Number of Trustees.—Sec. 21.—Similar to Sec. 11 of the "Companies' Act of 1890." (See page 518.)

Debts not to Exceed Assets.—Sec 26.—If the debts of the corporation exceed the amount of the capital stock paid in, the trustees shall, in their individual and private capacity, be liable, jointly and severally, for the same to the corporation.

**Assessments.**—Sec. 37.—The trustees have power to levy and collect, for the purpose of paying the proper and legal expenses of the corporation, assessments upon the capital stock thereof.

Total Assessments. -- Sec. 38. -- The total amount of assessments levied upon each share shall not exceed in the aggregate the par or face value of each share issued.

Limit of Assessments.—Sec. 39.—No one assessment shall exceed 5 per cent of the stated amount of the capital stock of the corporation named in the articles of incorporation.

## Table of Fees Payable under the Foregoing Sections.

Filing certificate	\$20.00
Publication in the B. C. Gazette	5.00
Every search	

## FOREIGN COMPANIES.

Sec. 65.—Any company having seven or more members incorporated in any foreign state may register itself and the members thereof in British Columbia as a company formed on the principal of having no limit placed on the liability of its members, subject to the proviso: That no company shall be so registered unless an assent to its being so registered has been given by three-fourths in number and value of its shareholders at some general meeting summoned for that purpose, nor until a copy of the resolution giving the assent, together with the memorandum of association and a copy of the Act or charter of incorporation, or of the articles of association or deed of settlement, shall have been deposited with the Registrar of Joint Stock Companies of B. C.

Sec. 66.—The memorandum of association shall have the corporate seal of the company affixed thereto, and shall contain the following things:—

(1) The name of the company, with the addition of the word "foreign" at the end thereof, which word shall thenceforth form part of such name.

(2) The name of the foreign state in which the company was incorporated, and the place in such foreign state in which the head office is situated.

(3) The objects for which the company has been established.

(4) The amount of the capital of the company, and the number of shares into which it is divided and the amount of each share.

(5) The name, address and addition of each shareholder, and the number of shares held by him.

Sec. 72.—Any company or association which has been, or shall hereafter be, incorporated in any foreign state or country for the purpose of carrying on any business that has for its object the acquisition of gain, and permitted by its charter and Act of incorporation and articles of association to operate in B. C. may register itself and the members thereof under this Act by depositing for registration with the Registrar of Joint Stock Companies of this Province a copy of its Act, certificate and charter of incorporation and articles of association, certified as being a true copy of the same, under the hand of the officer of such foreign country with whom the same is registered and deposited, and having his official seal (if any) attached thereto, and also the written petition of the president and secretary of the said company, signed by them as such, and having attached thereto the corporate seal of the said company,

and acknowledged by such president and secretary before a notary public of such foreign country, praying for registration of the said company under this Act; and thereupon the said Registrar shall issue his certificate of registration, and thenceforth the said foreign company shall be known in this Province by its corporate name, with the addition thereto of the word "foreign."

Sec. 74.—Any such foreign company may sue and be sued in its corporate name, and, if authorized so to do by its Act, charter, certificate of incorporation, or memorandum of association, may acquire and hold lands in British Columbia by gift, purchase, or as mortgagees or otherwise, as fully and freely as private individuals, and may sell, lease, mortgage or otherwise alienate the same, and may locate, procure, hold, buy, sell, and operate mineral claims pursuant to the provisions of the "Mineral Act" or any amendments thereto that may hereafter be made, and may carry on the business of milling, smelting, reducing and working its ores, or of obtaining from ores all that they may contain by means of any process, and of purchasing ores for that purpose, and generally have all the rights, powers and privileges of a company incorporated under the laws of the Province of British Columbia, not inconsistent with its Act, charter, certificate of incorporation, or memorandum of association.

Sec. 79.—Every foreign mining company thus registered shall take out annually a miner's license in the following form; but a company thus registered, its members or shareholders, shall not be entitled to take out a free miner's certificate, as provided by the "Mineral Act," for the purposes of the company:—

### MINER'S LICENSE.

### Not Transferable.

This is to certify that the as a foreign mining company r gistered under Part IV. of the "Companies Act,"

Sec. 80.—The fees payable under this part of this Act to the Consolidated Revenue Fund of the Province shall be as follows:—

For registering copy of Act, certificate or charter of incorpora- tion, and articles of association, and issuing certificate	Φ
For registering company's office and name and all	\$50
agent or manager	01
For every miner's license.	5

# THE MINERAL ACT (Consol. Stat., 1888, Cap. 82.)

Sec. 111 makes provision for the formation of mining partnerships, where no articles of co-partnership exist, but such mining partnerships, unless otherwise agreed upon, are deemed to be yearly partnerships.

Sec. 121—Any mining company, composed of two or more free miners, may limit the liability of its members upon complying with the requirements following, that is to say:

Upon filing with the Gold Commissioner or Mining Recorder of the district a declaratory statement, containing the name of the company, the location and size of the claim, and the particular interest of each member of the company; and also placing upon a conspicuous part of the claim, in large letters, the name of the company, followed by the word "registered." After such conditions shall have been complied with, no member of such company shall be liable for any indebtedness accruing thereafter beyond an amount proportioned to his interest in the company.

### PROVINCE OF QUEBEC.

### ERRATA

Since the sheets of the Manual went to press, the Hon, the Provincial Secretary has advised the following amendments to the terral of fees for incorporation under the Companies Act of the Province of Quebec:—

On letters patent incorporating joint stock companies, when the capital stock is \$500,000 or more, the fee will be	\$200	00	
When the proposed capital stock is \$200,000 or more, but under \$500,000			
When the proposed capital stock is \$100,000.or more, but under \$200,000			
When the proposed capital stock is under \$100,000	100	-	

On applications for supplementary letters patent, other than those for increasing capital stock, the fee will be one-half of the amount payable on the original letters patent.

# A CLASSIFIED REFERENCE

FOR THE

# Canadian Mineral Operator.

Arranged according to Professions and Industries.

Accountants and Auditors:	PAG
Hanson Bros., Montreal	
Stevenson, A. W., Montreal.	. xx
Air Compressors, Steam and Air Rock Drills:	. xxi
Beckett Engine Co. Hamilton Ort	
Beckett Engine Co., Hamilton, Ont. Buchanan, R. H. & Co., Montreal, Que. Canadian Rand Drill Co., Sherbrooks, One	. x
Canadian Rand Drill Co. Sharbrook	. xv
Ingersoll Rock Drill Co., Montreal, Que	ige fron
Jenckes Machine Co., Sherbrooke. Outs  Machinery Supply Association, Montreal  Yellow p.	ide cover
Machinery Supply Association, Montreal Yellow p. Matheson, I. & Co., New Glasgow, N. S.	. lxiv
Robb Engineering Co. A. L.	vii
Truro Foundry and Machine Co. Truss N. C.	. v
Williams, A. R., Toronto.	vi
Amalgamators:	. xxi
Beckett Engine C. II II	
Beckett Engine Co., Hamilton, Ont  Mechanical Gold Extractor Co., New York	xx
Matheson & Co. New Glasses	lviii
Matheson & Co., New Glasgow Truro Foundry and Machine Co., Truro, N. S.	vii
Assayers and Analytical Chemists:	vi
Comptent Ol v av	
Donald, I. T. M A Montreel O.	xxvi
Emmens, Dr. Stephen, Youngwood, Pa Ledoux & Co., New York	xxix
Ledoux & Co., New York. Olcott, Eben E., New York	xxii
Olcott, Eben E., New York. Orford Copper Co., New York	xxxvi
Orford Copper Co., New York Richardson, C. Gordon, F.G.S. Toyonto	xxvi
Richardson, C. Gordon, F.G.S., Toronto.	XXII
1018	xxii
Assayers' and Chemists' Supply:	
Lyman & Sons, Montreal	
Bags for Phosphates, Asbestos and Ores:	xxiii
Canada Jute Company Montreel	
Canada Jute Company, Montreal. Dick Ridout & Co., Toronto, Ont.	xviii
Battery Screens:	xix
Austen Bros. Halifay, N.S.	
Austen Bros., Halifax, N.S. Beckett Engine Co., Hamilton, Ont. Matheson & Co., New Glasgow, N.S.	ix
Matheson & Co. New Classer N. C.	XX
Truro Foundry and Machinery Co., Truro	vii
, , , , , , , , , , , , , , , , , , , ,	Vį

Belting and Mill Supplies :	PAGE
Austen Bros, Halifax	ix
Canadian Rubber Co., Montreal and Toronto.	xlvii
Frothingham & Workman, Montreal	xvii
Fuller, H. H., & Co., Halifax	iii
Reddaway, F., & Co, Montreal	yront
Robin & Sadler, Montreal	lxiii
Sclater & Co., Montreal. Williams, A. R., Toronto	xxix
	xxi
Blasting Apparatus and Explosives:	
Hamilton Powder Co., Montreal Ottawa Powder Co., Buckingham Sclater & Co., Montreal	xi xii
Boiler Feeders:	XXIX
Garth & Co., Montreal Yellow page	. 1 1
Goubert Manufacturing Co., New York Williams, A. R., Toronto	lxi
	XXI
Coal Cutters, Coal Elevators, Coal Drills and Colliery Supplies:	
Austen Bros., Halifax	ix
ingerson Rock Drill Co. of Canada, Montreal Outside hack	CATION
Jeffrey Manufacturing Co., Columbus, Ohio	1 <sub>v</sub>
Jenckes Machine Co., Sherbrooke. Yellow page Sullivan Machinery Co., Chicago.	
Williams, A. R., Toronto	lxvi xxi
Charcoal Pig Iron:	
Canada Iron Furnace Co., Ltd., Montreal	v
Diamond Prospecting Drills:	
Ingersoll Rock Drill Co. of Canada, Montreal	cover
Jenckes Machine Co., Sherbrooke	page
Sullivan Machinery Co., Chicago	lxvi
Dredges and Steam Shovels:	XXI
M. Beatty & Sons, Welland, Ont	
Drill Steel:	XII
Austen Bros., Halifax, N.S	
Cooper, James, Montreal	ix xxxii
Frothingham & Workman, Montreal Fuller, H. H., & Co., Halifax	xvii
M. I. Samuel Reniamin & Co. Toronto	iii
M. L. Samuel, Benjamin & Co., Toronto Park Bros. & Co., Montreal and Toronto	xiv
Rice, Lewis & Son, Toronto	xiv
Stairs, Son & Morrow, Halifax	vii
Williams, A. R., Toronto	XXI
Electric Light, Rock Drills, Hoists, Motors and Electric Mining Supplied	
Jeffrey Manufacturing Co., Columbus Ohio. Royal Electric Co., Montreal. Robb Engineering Co., Amherst, N.S.	lx xiii
Williams A. R., Toronto	v xxi
Mining Tools:	
Austen Bros., Halifax, N.S	ix
D. 11 - C - 11 0 C - D - 1 I-1 - 1 O	xvii

Frothingham & Workman, Montreal.  Page Fuller H. H. & Co., Halifay, N.S., XVIII
Fuller H. H. & Co., Halifax, N.S. xvii Garth & Co., Montreal iii
Garth & Co., Montreal iii  Macdonald & Co., Ltd, Halifax N.S. Back yellow page
Macdonald & Co., Ltd, Halifax, N.S.  Machinery Supply Co., Montreal
Machinery Supply Co., Montreal v  M. L. Samuel, Benjamin & Co., Toronto. lxiv
Rice Lewis & Sons Toronto xiv
Stairs Son & Morrow, Halifay N.S.
Williams A. R., Toronto
Engines and Boilers, &c. :
Beatty & Sons M., Welland, Ont
Buchanan, R. H. & Co. Montreel xx
Canadian Rand Drill Co., Sherbrooke, Que
Carriere Lainé & Co., Levis, Que. Front yellow page Howell, W. W. & Co., Halifax, N.S. xxiv
Howell, W. W. & Co., Halifax, N.S. xxiv Ingersoll Rock Drill Co. of Canada, Montreal Back yellow page
lenckes Machine Co. Sherbrooks Co. Back cover
Jenckes Machine Co., Sherbrooke, Que Back cover Machinery Supply Co., Montreal Front yellow page
Matheson & Co. Now Classon N. G. Livi
Robb Engineering Co., Amherst, N.S
Sullivan Machinery Co., Chicago, Ill. v  Truro Foundry and Machine Co., Truro, N.S. lxvi Webster Camp & Lane Machine Co., Akron Obje
Webster Camp & Lane Machine Co., Truro, N.S vi
Webster Camp & Lane Machine Co., Akron, Ohio. vi Williams A. R., Toronto Ixv
Fire and Steam Hose, Engine Packings, Rubber Goods:
Austen Bros., Halifax, N.S. Canadian Rubber Co., Montreal and Toronto.
Fuller H. H. & Co., Halifay N.S. xlvii
Gutta Percha and Rubber Manf. Co. Tambér
Sclater Wm. & Co., Montreal
Reddaway & Co. F., Montreal xxix Robin & Sadler, Montreal xv
1.00
a mancial and investment Agents, Dealers in Mines &c.
Hanson Brothers, Montreal
Harris, O. M., Montreal xxii Irwin, Hopper & Co., Montreal xxxi
Irwin, Hopper & Co., Montreal
Ledyard, T. D., Toronto, Ont
Stevenson A. W., Montreal lxvii Gold Mills: xxii
Austen Bros., Halifax, N. S
Beckett Engine Co., Hamilton, Ont. ix Matheson & Co., New Glasgow, N.S. xx
Mechanical Gold Extractor Co. No. V. Vii
Truro Foundry and Machine Co. Trusco
Hoisting Engines, Wire Rope Tramways, Derricks, &c.:
Beatty, M. & Sons, Welland Opt
Beatty, M. & Sons, Welland, Ont  Beckett Engine Co., Hamilton, Ont  Buchanan, R. H. & Co. Montreel
Buchanan, R. H. & Co., Montreal xx Carriere, Laine & Co., Levis, One xvi
Carriere, Laine & Co., Levis, Que
Cooper James, Montreal xxiv Frothingham & Workman, Montreal xxxii
Frothingham & Workman, Montreal xxxii Harris, O. M., Montreal, Oue xvii
Harris, O. M., Montreal, Que xvii Howell, W. W. & Co., Halifax, N.S. xxxi
Howell, W. W. & Co., Halifax, N.S Back yellow page Ingersoll Rock Drill Co., Montreal Outside back cover
Outside back cover


	T>
Jenckes Machine Co., Sherbrooke Que. Front you Lidgerwood Manufacturing Co., New York Front you Machinery Supply Co., Montreal Matheson & Co., New Glasgow Sullivan Machinery Co., Chicago, Ill. Truro Foundry & Machine Co.	llow page lxiv vii lvi
Webster, Camp & Lane Machine Co., Akron, Ohio Williams, A. R., Toronto, Ont	1
Iron and Steel Pipes:	
Austen Bros., Halifax Carriere, Laine & Co., Levis Davidson, M. T., New York Frothingham & Workman, Montreal Fuller, H. H. & Co., Halifax Ingersoll kock Drill Co., Montreal Jenckes Machine Co., Sherbrooke Macdonald & Co., Ltd., Halifax M. L. Samuel, Benjamin & Co., Toronto Rice, Lewis & Co., Toronto Robb Engineering Co., Amherst, N.S. Stairs, Son & Morrow, Halifax Williams, A. R., Toronto	xxiv llow page xvii iii aek cover llow page v xiv xiv v v v
Lathes, Planers, Drills and Machinists' Supplies:	· · XXI
Beckett Engine Co., Hamilton.  Buchanan, R. H. & Co., Montreal.  Butterfield & Co., Rock Island, Que Carriere, Laine & Co., Levis, Que. Garth & Co., Montreal.  Jenckes Machine Co., Sherbrooke.  Macdonald & Co., Ltd, Halifax.  Machinery Supply Co., Montreal.  Matheson, I. & Co., New Glasgow, N.S  Robb Engineering Co., Amherst, N.S  Truro Foundry & Machine Co., Truro, N.S	xvi lxvii xxiv xxiv page llow page x v lxiv vii
Land Companies (Mineral):	. 1
Canada Company, Ltd, Toronto	. lxii
Mica, (Crude, Cut and Dressed):	
Lake Girard Mica Mining System, Ottawa. Richard Baker, Sons & Co., London, Eng	. xxx lxiii
Mining and Consulting Engineers, Metallurgists, &c:	
Boyd, Lucius J., Halifax. Constant, Chas. L., New York Emmens, Dr. Stephen H., Youngwood, Pa. Hardman, John E., Oldham, N. S. Ledoux, & Co., New York. Olcott, Eben E., New York. Orford Copper Co., New York.	xxvi xxii xxix xxxvi xxvi
Randolph, John C. F., New York Scheele, Dr. Walter, New York	<ul> <li>xxii</li> </ul>
Woodhouse, Alfred, Halifax, N. S.  Mine Gas Expert and Engineer:	. Ixiii
Shaw, T., M.E., Philadelphia, Pa	
Mine Harness:	
Wright & Co., Ottawa  Oils, Candles, Pit, Tub and Axle Grease, &c:	. xix
Austin Bros., Halifax, N. S	ix
Austin Bros., Halifax, N. S Frothingham & Workman, Montreal, Que	xvii

Fuller H. H. S. C. H. V.	Pagi
Fuller, H. H. & Co., Halifax, N.S	- 11
Stairs, Son & Morrow, Halifax, N.S. Williams, A. R., Toronto, Ont.	· ii
Williams, A. R., Toronto, Ont  Ore Breakers, Crushers, &c:	· XX
Beckett Engine Co., Hamilton, Ont Buchanan, R. H. & Co, Montreal, Oue	
Austin Bros Halifay	*****
Carrière, Laine & Co. Land	i.
Harris, O. M. Montreel O.	vvvin
Howell, W W & Co H. W.	******
Ingersoll Rock Drill C. M	lance Anna
Jenckes Machine Co., Sherbrooke, Que	ick cover
Macdonald & Co., Ltd., Halifax. Front Yeld Machinery Supply Co., Montreal.	ow page
Matheson & Co. No	1
Kobb Enginessin - C	
Truro Foundry and Machine Co., Truro, N. S. Webster Camp and Lane Machine Co., Akron, Ohio. Williams, A. R., Toronto	v
Webster Camp and Lang Made	
Williams, A. R., Toronto.  Rubber Boots, Rubber Coats I aggings and TV	1xv
Rubber Boots, Rubber Coats, Leggings and Waterproof Wear:	xxi
Canadian Rubber Co., Montreel and T.	
Canadian Rubber Co., Montreal and Toronto	xlvii
Steam Jet Pumps:	it cover
Garth & Co., Montreal	
Garth & Co., Montreal	rv page
Austen Bros., Halifax, N.S. Cooper, James, Montreal, Oue	1
Frothingham & Workman M.	ix
Fuller, H. H. & Co. Holifer, N. G.	xvii
Gartshore John I Toront O	iii
M. L. Samuel Reniamin e C	xxix
Park Bros. & Co., Montreal and Toronto Rice, Lewis & Son, Toronto, Ont.	xiv
Rice, Lewis & Son, Toronto, Ont. Stairs, Son & Morrow, Halifax	XXV
Stairs, Son & Morrow, Halifax Williams, A. R., Toronto.	viii
Williams, A. R., Toronto.  Sampling and Testing Works for One 2	xxi
	AAI
Constant, Chas. L., New York Ledoux & Co., New York	
Ledoux & Co., New York Orford Copper Co., New York	XXVI
Orford Copper Co., New York  Steam Pumps:	XXXVI
	MAA11
Austen Bros., Halifax Beatty, M., & Son, Welland.	
Beatty, M., & Son, Welland. Beckett Engine Co., Hamilton	1x
Buchanan R H & Co M	xii
Carriere Laine & Co. I	xx xvi
Davidson M T Now V 1	
Garth & Co. Montreel Back vellous	page
Harris, O. M., Montreal	harre
Howell W W 9. C-	******
Ingersoll Rock Drill Co., Montreal	page
Jeanesville Iron Works, Jeanesville, Pa Outside back of Jenekes Machine Co., Sherbrooke, One	over
Machinery Supply Co. Manta 1 Communication Front vellow	11X
Macdonald & Co. Ltd. LI-1:c.	lxiv
Matheson & Co Nam Cl	V
Northey Manufacturing C. T.	vii
Robb Engineering Co., Amherst, N.S.  Truro Foundry and Machine Co., Truro, N.S.	iv
Truro Foundry and Machine Co., Truro, N.S.	v
	vi

	PAGE
Webster, Camp & Lane Machine Co., Akron, Ohio	1xv
Shovels, Picks and General Mining Hardware:	
Austen Bros., Halifax	xvi
Fuller, H. H. & Co., Halifax Macdonald & Co., Ltd, Halifax M. L. Samuel, Benjamin & Co., Toronto Rice, Lewis & Sons, Toronto Stairs, Son, & Morrow, Halifax	ii
Spiral Rivetted Pipe for Hydraulic and other Mining:	vii
M. T. Davidson, New York Back y	ellow page
Stone Channellers:	1 0
Beckett Engine Co., Hamilton Beatty, M. & Sons, Welland, Ont Ingersoll Rock Drill Co., Montreal Jenckes Machine Co., Sherbrooke, Que Sullivan Machinery Co., Chicago Williams, A. R., Toronto	back cover ellow page
Ventilators (for Collieries, Mines and Buildings):	XX
Austen Bros., Halifax	ix
Beckett Engine Co., Hamilton, Ont. Buchanan, R. H. & Co., Montreal, Que Garth & Co., Montreal.	xvi
Ingersoll Rock Drill Co., Sherbrooke, Que	ellow page
Sullivan Machinery Co., Chicago.  Webster, Camp & Lane Machine Co., Akron.	lxv
Williams, A. Ř., Toronto	xx
Wire Rope, Wire Screens, Buddles, &c.:	1 0
Austen Bros., Halifax	ix
Beckett Engine Co., Hamilton	xx
Cooper, James, Montreal Dominion Wire Rope Co., Montreal	xxxii
Frothingham & Workman, Montreal	xvii
Fuller, H. H., & Co., Halifax Harris, O. M., Montreal	iii
Macdonald & Co., Halifax	v
Machinery Supply Co., Montreal	lxiv
M. L. Samuel, Benjamin & Co., Toronto	xiv
Stairs, Son & Morrow, Halifax	xiv
Webster, Camp & Lane Machine Co., Akron, Ohio	lxv
Water Wheels (for Gold and Silver Mills), Motors, &c. :	
Pelton Water Wheel Co., San Francisco and New York	lvii
Wood Working Machinery:	
Beckett Engine Co., Hamilton, Ont	xxiv
Garth & Co., Montreal	ellow page
Williams, A. R., Toronto, Ont	IXIV

# THE PELTON WATER WHEEL

Gives the Highest Efficiency of any Wheel in the World. Over 3,000 in actual Use.



Affords the most simple and reliable power for all mining and manufacturing machinery. Adapted to heads running from 30 up to 2,000 or more feet. From 20 to 30 per cent. better results guaranteed than can be produced from any other Wheel

### ELECTRIC POWER TRANSMISSION.

The advantages the Pelton Wheel affords in the ways of a uniform and reliable power, close regulation and the facility of adaptation to varying conditions of speed and pressure, have brought it into special prominence and extensive use for this class of work. Applications should state amount and head of water power required, and for what purpose, with approximate length of pipe line. SEND FOR CATALOGUE.

# PELTON WATER WHEEL CO.

121-123 Main St., San Francisco, Cal., U.S.A., 143 LIBERTY STREET, NEW YORK.



### THE PELTON WATER MOTOR

embraces the smaller size wheels inclosed in iron embraces the smaller size wheels inclosed in iron cases all ready for pipe connections. This is presented as a machine thoroughly scientific in principle, of admirable mechanical design, and possessing in the same degree the wonderful energy and power of the Pelton Wheels, which has given them a reputation for economy and high efficiency that commands the trade in all parts of the world.

The Pelton Motor will be found so superior to all others as regards strength, durability, economy

The PELTON MOTOR will be found so superior to all others as regards strength, durability, economy of water, in fact in all that constitutes a high class water motor, as to admit of no comparison. Made in sizes varying from the fraction of one up to 100 h.p., and are warranted to develop a classic series. in sizes varying from the fraction of one up to 100 h.p., and are warranted to develop a given power with one-half the water required by any other. They are especially adapted to running electric lights as well as any other class of machinery with in the limit of their capacity. Delivery is made from

New York or San Francisco as may afford the most favorable freight rates. Write for Circular, address as above.

## GOLD MINING IN CANADA,

has not been a record of success. The cost of treatment under prevailing methods has been too high, and the percentage of gold extracted too low, in many cases, to admit of profitable working; the initial excessive cost of a plant has also discouraged many operators, but this is all changed now, with the introduction of the Crawford Mill. Ores from some twenty Canadian Mines have already been treated by this mill with the surprising result of an average saving of over 90 per cent. Read the following:—

E. W. Barnes, Manager of "The Bull Dog" mine, Rat Portage, writes Oct. 28th: "We take pleasure in saying the Crawford Mill has successfully treated the ores from our property known in this district as "The Bull Dog," saving within sixty cents of its assay value. We have ordered two of the 12 inch mills, thus confirming our belief in their merits; would further state, we personally saw most of the tests made by the mill here, and the results have been in every case, entirely satisfactory.

J. H. Webster, owner of the "El Divir" mine, Rat Portage, Ontario, writes Oct. 22nd: "I am very glad to say that the test of the Crawford nill made here during this month, upon the gold mining ores of this vicinity has been highly satisfactory. I have given personal attention to several of them, taking charge of the run upon the ore from the "El Divir" mine, and am more than pleased with the mechanical construction and ease of operation, aside from the almost perfect yield given by the mill. As confirming what I think of the Extractor, I have ordered one of the large mills for prompt delivery and use at the "El Divir" mine, and will be happy to add more of them as I can make room.

Wm. Young, Director, Lake of the Woods Reduction Works Co., writes Oct. 24th: "During the past two weeks I have paid special close attention to the operations of the "Crawford Mill" whilst a series of tests were being made on Lake of the Woods gold ores. Mr. Strickland, the gentleman in charge of the reachine, was kindly permitted by the directors of the Lake of the Woods Reduction Works Co., to set up and operate his mill at their works, and tests were made on ores from a number of mines in quantities of from half a ton upwards. The results were highly satisfactory, and fully equal to what is claimed by the inventors can be accomplished with the mill. Assays made from the headings and tailings show that from ninety-one to ninety-eight and one-half per cent. of the values were saved. This mill, notwithstanding its simplicity, combines in itself a Pulverizer, Grinder, Amalgamator, Settler and Cleaner-up, and is apparently far in advance of any other known process for saving the float or flour gold of which there is a valuable percentage in all Lake of the Woods ores. The simple and perfect principle for saving the fine gold is the "Genius" of the machine, as everything going through the mill is ground to an impalpable fineness. As all of the mines which have yet been discovered in the Lake of the Woods district, are chiefly composed of sulphuret ores, it is about safe to say that with the "Crawford Mill" all of the ores in the district of which we know are free milling.

The Crawford Mill works more cheaply and saves from 20 to 50 per cent. more gold than the ordinary Stamp Mill, while it also successfully treats at about \$1.00 per ton, many refractory ores otherwise impossible to treat save by costly chemical processes. Complete working plant at 589 Hudson Street, New York, where samples of ore will be treated free of expense. Descriptive pamphlet mailed on request.


### THE MECHANICAL GOLD EXTRACTOR COMPANY,

W. O. Ross, Secretary, 47 Broadway, New York City.

Arrangements can be made for the treatment of ore samples in Canada, by making application to A. W. Carscallen, Marmora, Ont., Agent for Canada. George Macduff, Waverley, N.S., Local Agent for N.S.

# The Jeanesville Iron Works of Jeanesville, Luzerne Co., Pa.

Mine Pumps, Duplex and Single, Simple and Compound. Also Special Pumps of Write for Specifications and Prices. all kinds for any service.



COMPOUND CONDENSING DUPLEX OUTSIDE PACKED PLUNCER MINE PUMP, as built for the Cumberland Railway and Coal Co. and now at work in their Springhill Mines, N.S.



# JEFFREY COAL MINING MACHINES,

DRILLS, MOTOR CARS,

OPERATED by ELECTRIC or AIR POWER.

Electric Motors, Dynamos, Lighting,

THE JEFFREY MANUFACTURING CO. COLUMBUS, OHIO.

CHICAGO.

NEW YORK.





# ELEVATORS and Conveyors


FOR HAULING

COAL, ORES, Etc., Etc.





# GOUBERT In its latest construction is the result of the best engineering experience in the utilization of exhaust steam.



# FEED WATER

It is the only heater in the market meeting the requirements of

HIGH PRESSURE, FREE EXHAUST, HIGH EFFICIENCY, GREAT DURABILITY.

Brass Tubes free to expand. Pressure being inside, Tubes will never collapse. Heats the water to the highest point.

No chance for back pressure.

The only Heater adapted to Condensing Engines.

Made in all sizes from 50 to 5,000 Horse-Power.

THE GOUBERT MFG. CO.

32 Courtlandt St., New York.

A. HOLDEN & CO., Montreal. Agents for Canada.

# TO OBTAIN DRY STEAM

This is the only apparatus that automatically separates water from steam, and secures the maximum of Economy, Efficiency and Safety.

# ABSOLUTELY DRY STEAM

Through any length of pipe.

A valuable feature in mining operations where dry steam is often required at a long distance from the boiler.

# GOUBERT

SOLE MANUFACTURERS

32 Courtlandt St., New York.

MONTREAL

Agents for Canada.



# LICENSES.

-TO-

# PROSPECT OR WORK MINERALS

On any of their Lands and Reservations, covering nearly a

# QUARTER OF A MILLION ACRES

In Eastern Ontario and principally within the belts containing.

IRON, PHOSPHATE, GOLD, GALENA, PLUMBAGO, MIGA, MARBLES, BUILDING STONE,

AND OTHER VALUABLE MINERALS ARE ISSUED BY

# THE CANADA CO.

For list of lands and terms apply to the office of the Company, 204 King Street East, Toronto: or to ANDREW BELL, P.L.S., Almonte, Ont., the Company's Mining Inspector.



# ALFRED WOODHOUSE AND LUCIUS J. BOYD, MINING AND CONSULTING ENGINEERS.

All matters relating to Miners Machinery, Reports, Plans, and Laying out of work. Special Reports given on Gold Properties. Specifications for all classes of machinery. Estimates and Assays made on every description of Mineral.

Cable Address: Winze, London; Winze Halifax. P.O. Box 525.

Telegram Address: FORNAJO, LONDON.


# RICHARD BAKER, SON & CO.

Specialists and Agents for the Sale and Purchase of

# Mica and Rare Mineral Products, Rock Crystals, etc., etc.

Thirty years experience as sworn Brokers in East India, Colonial and American Raw Produce under the title of Richard Baker & Co.

6 and 7 CROSS LANE, EASTCHEAP, LONDON, E. C.



### CLAYTON

Air Compressors

FOR ALL PURPOSES AND PRESSURES.


Send for Catalogue No. 7.

CLAYT 'N AIR COMPRESSOR WORKS.

43 Day Street, New York.

# Machinery Supply Company

MINING AND QUARRYING.




PUMPS, HOISTS, DERRICKS, VENTILATING MAC-HINES, CRUSHERS, LATHES, PLANERS DRILLS, ETC.

W. S. GARDNER, Manager, 644 Craig Street, Montreal.

# MINING MACHINERY

FOR PROSPECTING AND SMALL MINES.



PORTABLE HOISTS. COMBINED PORTABLE HOISTS and BOILERS, HORSE-POWER HOISTS, OR DEEP MINES.

Hoisting Engines


-with-CONICAL DRUMS

REELS for FLAT ROPE.

GEARED

Hoisting Engines

Band Friction Drums.



AKRON CORLISS ENGINES.

CORNISH PUMPING PLANTS.

CAGES, CARS,

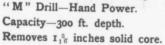
SKIPS, BUCKETS,


WIRE ROPE.

WEBSTER, CAMP & LANE MACHINE COMPANY, ENGINEERS AND BUILDERS,

AKRON, OHIO, U.S.A.







"N" Drill—Steam Power.
Capacity—2,000 ft. depth.
Removes r<sub>3</sub> inches solid core.

# DIAMOND DRILLS

----- FOR -----

# Prospecting Mineral Lands.

The Sullivan Diamond Drill is the simplest, most accurate and most economical prospecting drill for any kind of formation, hard or soft, in deep or shallow holes.

The Diamond Drill brings to the surface a **solid core** of rock and mineral to any depth, showing with **perfect accuracy** the nature, quality and extent of the ore-bearing strata, and with great **saving in time and expense** over any other method.

Complete stock of all sizes, driven by hand or horse power, steam, compressed air or electricity.

FOR SALE BY

### SULLIVAN MACHINERY CO.

Successors to DIAMOND PROSPECTING CO.

15 & 17 N. Clinton Street, CHICAGO, ILL., U.S.A.

MANUFACTURERS AND DEALERR IN

Sullivan Diamond Prospecting Drills, Channelling Machines, Rock Drills, Hoists and other Quarrying Machinery—Hoisting and Hauling Engines, Cages, Tipples, and other Coal Mining Machinery—Contractors for Prospecting Mineral Lands with the Diamond Drill.

# T. D. LEDYARD, Dealer in Mines, Etc.,

57 COLBORNE STREET, TORONTO.

SPECIALTIES:

Bessemer Iron Ores Partioularly Low in Phosphorus.

ASBESTOS.



Machine Nut Tap.



Hand Nut Tap.



Collet.



Set of Hand Taps



All sizes to 1½ in. diameter.



Blacksmith Stock and Dies.

# BUTTERFIELD & CO.

Stocks and Dies, Solid Die Plates, Reece's New Screw Plates, Taps and Dies for all uses, Young's Axle Cutter and Tools for Engineers' and Steam Fitters' use.

ROCK ISLAND, QUEBEC, and DERBY LANE, VERMONT.

### THE

# Canadian Mining Review

ESTABLISHED 1882.

# The Official Organ of the

Mining Society of Nova Scotia,

# The General Mining Association

(Of the Province of Quebec,)
and the

Asbestos Club.

Subscription per Annum, - - - \$3.00

Subscription in Great Britain and Europe, - \$3.50


ADVERTISING RATES ON APPLICATION.


ADDRESS, AT OFFICES:

VICTORIA CHAMBERS, OTTAWA, ONT.

# W. W. HOWELL & CO.

HALIFAX, N.S.







MANUFACTURE

# HOISTING ENGINES

And Engines of all Kinds,

---SUITABLE FOR---

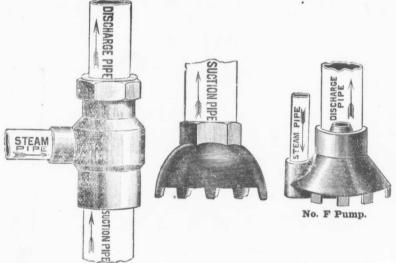
The Gold Miner, the Colliery, the Contractor and the Quarryman.

AF Give us a call, or write to us before placing your order elsewhere.

Dominion: Metal: Works.

VAN DUZEN'S PATENT

# STEAM JET PUMP.



No. L Pump and Strainer.

This Pump can pump Hot or Cold, Sandy or Impure Water or Liquids.

Classified uses tor

Railroads, Mines, Quarries, Gas Works, Tanneries, Paper Mills, Chemical Works, Woollen and Cotton Mills, Soap, Oil and Candle Works, Brick and Tile Works, Breweries, Distilleries, etc.,

Sugar Works, Refineries, etc., Creameries and
Cheese Factories, on Steamboats, Irrigating and Draining, Road Engines
and Threshing Machines,
Public and Private Institutions.


AT SEND FOR ILLUSTRATED CATALOGUES. TO

GARTH & CO., 536 to 542 Craig Street, MONTREAL.

AGENTS AND MANAGERS FOR THE DOMINION.

# DAVIDSON STEAM PUMPS

AN EXCELLENT MINING PUMP. UNEQUALLED BY ANY IN THE WORLD.



M. T. DAVIDSON,

MANUFACTURER, 43-53 KEAP STREET. BROOKLYN, N.Y.

LIBERTY STREET, NEW YORK. 50 OLIVER STREET, BOSTON.

# SPIRAL RIVETED WATER PIPE.

3 to 24 Inches Diameter. 2 to 24 Feet Lengths.



Hydraulic Mining, Irrigating, Water Works, Ranch and Railroad Water Supply.

ABENDROTH & ROOT MANUFACTURING CO.

28 CLIFF STREET, NEW YORK.

AN COMPRESSORS

COAL MINING MACHINES STEAM HOISTS AS