

#### THE DAILY COURIER, BRANTFORD, CANADA

### TAKE NOTICE THAT

1. The Municipal Council of the Corporation of the City of Brantford tiends to construct Concrete Walks upon the streets and within the limits reinalter mentioned as Local Improvements and intends to specially assess the whole of the cost thereof (except the cost of the street intersections, which said cost is not included in the estimated cost hereinafter mentioned) upon the lands abutting directly upon said works

Good eyesight is indis-

pensible for all practical

purposes, and to pre-

serve it the eyes should

Those who realize its

value and the delicate

structure of the organs

on which it depends,

don't experiment with

druggists, jewelers, and

dealers in all wares.

There is as • much skill

required in fitting glasses

to the eves as there is in

prescribing medicine for

the body Brantford

people have had experi-

ence enough with drug

store opticians, and have

found them dear experi-

ence; the only place to get real benefit and

satisfaction is from one

who makes these organs

Injury is often done

wearing wrong glasses that no skill or treatment

can restore. The proof

is the large number of

sufferers now crowding

our blind institutions.

Hundreds of times we

have heard people say

with tears in their eyes,

"I am sorry I did not

come to you at first."

The lesson is for those

who read this message.

You can profit from their

experience by going

straight to the only place

where real benefit and

perfect satisfaction can

be obtained.

his special duty.

have the best of care.

2. The estimated cost of the said works is set opposite the same and nnum 5 cents. and the estimated special rate per foot frontage is also set opposite said works respectively. The special assessment is to be paid in twenty equal annual instalments which is the estimated life-time of the said

works. 3. The Municipal Council of the Corporation of the City of Brantford intends to construct Sanitary Sewers \$158; estimated rate per foot frontage ver annum 5 cents. upon the streets and within the limits hereinafter mentioned as Local Improvements and intends to speci- from Murray to Rawdon, a feet in width; estimated cost \$652; estimated ally assess a part of the cost upon the lands abutting directly upon the ate per foot frontage per annum 5,

said works. ents. No. 789-Emilie street, south side. 4. The estimated cost of the said works is the amount respectively set rom Mohawk to Webling, 4 feet, in opposite the same and the proportion width; estimated cost \$306; estimated thereof which the ratepayers and the ate per foot frontage per annum 5 Corporation respectively are to pay is also set opposite the said works resents

pectively and the estimated special rate per foot frontage is five cents per annum. The special assessment er foot frontage per annum 5 cents. is to be paid in forty equal annual instalments which is the estimated life-time of the said works.

5. The Municipal Council of the Corporation of the City of Brantford num 5 cents intends to construct Storm Sewers upon the streets and within the limits hereinafter mentioned as Local Improvements and intends to specially assess a part of the cost thereof upon the lands abutting directly upon the said works respectively. 6. The estimated cost of the said works is set opposite the same and thereof which the the proportion ratepayers and the Corporation res-

pectively are to pay is also set op-posite the said works and the estimated special rate per foot frontage is eight cents per annum. The special assessment is to be paid in twenty equal annual instakments which is the estimated life-time of the said works. 7. The Municipal Council of the

Corporation of the City of Brantford. intends to construct concrete pave-ments upon the streets and within the limits hereinafter mentioned as Local Improvements and intends to specially assess a part of the cost upon the lands abutting directly upon the said works.  $\begin{array}{c} cost $137; estimated rate per foot\\ rontage per annum 5 cents.\\ No. 797-Hilton street, west side, tis; estimated cost $2,318; ratepayers the said works.\end{array}$ 

8. The estimated cost of the said, works is set opposite the same and the proportion thereof which the ratepayers and the Corporation are to pay is also set opposite the same and the estimated special rate per foot frontage is also set opposite the The special assessment is to same. be paid in fifteen equal annual instalments which is the estimated lifetime of the said works.

9. The Municipal Council of the **Ring** intends to construct concrete curbs upon the streets and within the limits bergingter within No. 800-Marthoro street curbs \$713; estimated cost per foot frontmention-

side, from Dalhousie to Wellington, Avenue, 4 feet in width; estimated 4 feet in width; estimated cost \$316; cost \$245; estimated rate per fort estimated rate per foot frontage per annum 5 cents. No. 815-Wellington street, north annum. 3.5 cents. No. 783-Charlotte street, west side, from King to Market, 6 feet in Palmerston avenue, south side, ide, from Nelson to Chatham, 4 feet width; estimated cost \$790; estimated Chestnut avenue, to Brant Avenue. in width; estimated cost \$158; esti- rate per foot frontage per annum estimated cost \$217; estimated rate

mated rate per foot frontage per an- 7.5 cents. No. 816-Wellington street south cents. um 5 cents. No. 784-Chatham street souse side, from Alfred to Park Avenue. ide, from Rawdon to Stanley, 4 feet a feet in width; estimated cost \$198; Bruce to G. T. Ry, estimated cost in width; estimated cost \$334; esti- estimated rate per foot frontage per \$79; estimate rate per foot frontage nated rate per foot frontage per an- innum 5 cents. No. 817-Wellington street, north um 5 cents.

No. 785-Church street, south side, side, from Alfred to Park Avenue, 5 Bruce to G. T. Ry; estimated cost. rom Brant Avenue to William, 4 feet in width; estimated cost \$223; \$72; estimated rate per foot frontage feet in width; estimated cost \$140; estimated rate per foot frontage per per annum 4 cents.

stimated rate per foot frontage per innum 6.25 cents No. 818-William street, east side, No. 786-Clarence street east side from Church to West, 4 feet in width from Grey to North side G. T. R. estimated cost \$166; estimated rate per foot frontage per annum 5 cents. property, 4 feet in width; estimated cost \$198; estimated rate per foot

SANITARY SEWERS rontage per annum 5 cents. Brunswick street- From Gilkison No 787-Drummond street, west to Grant: estimated cost \$2,270; rateside, from Colborne to Northumberpayers' Share \$1,093; city's share \$277. land, 4 feet in width; estimated go t Bond Street-From young to Usher; estimated cost \$792; ratepayer's share \$626; city's share \$166. No. 788-Elgin street, south side. Burwell street-From St. Paul's av-

enue to Morrell; estimated cost \$2,-

No. 790-Grant street, west id: rom Oxford to Brant, 4 feet in width stimated cost \$316; estimated rate

No. 701-Grey street, south sid :. from Park Avenue to Brock, 4 feet in width; estimated cost \$634; esti-mated rate per foot frontage per an-St. George street-From St. P

STORM SEWERS.

am 5 cents. No. 792-Hart street, north side, \$1,800; ratepayers' share \$835; city's from Waterloo to end of street, 4 feet share \$965. from Waterloo to end of street, 4 teel in width; estimated cost \$102; esti-mated rate per foot frontage per an-num 5 cents. No. 793-Hart street, south sid: from Waterloo to end of street, from Waterloo to end of street, estimated rate per foot frontage per estimated rate per foot frontage per estimated rate per foot frontage per estimated rate per foot frontage per

estimated rate per foot frontage per ratepayers' share \$2,080; city's share annum 5 cents. \$420.

No 794-Henrietta street, norch side, from William to Pearl, 4 fest Young street— From Niagara to Bond; estimated cost \$628; ratepayers in width; estimated cost \$292; esti- share \$462; city's share \$166. mated rate per foot frontage per an-No. 795-Henry Avenue, south avenue to Port; estimated cost \$2,295 ium 685 cents. side, from Brunswick to. Easterly ratepayers' share \$1,975; city's share

side, from Murray to Rawdon, 4 feet Nelson street-Market to George estimated cost \$1,426; ratepayers in width; estimated cost \$634; esti-Department of Public Works. Ottawa. April 16, 1913. Newspapers will- not be paid dertisement if they insert it with the from the Donartment - 3872 sess the whole of the cost (except, mated rate per foot frontage per an- share \$979 city's share \$447; estimated rate per foot frontage per annum No. 801-Morrell street, east side. 16.2 cents. rity from the Departm from West Mill street to Burwell, 4 ., Chatham street-From Market t feet in width; estimated cost \$1,148; George; estimated cost \$1,426; rateestimated rate per foot frontage par payers' share \$532; city' share \$894 Lestimated rate per foot frontage pe annum, 16.2 cents "Sheridan street-From Market to CEALED TENDERS addresses the estimated special rate per foot width; estimated cost \$316; estimated George; estimated cost \$1,426; ratefrontage is, also set opposite the rate per foot frontage per annum 5 payers' share \$532; city's share \$894: estimated cost per foot frontage per No. 803-Nelson street south side: annum, 16.2 cents. from Park Avenue to Alfred. 4 fget Marlboro street-Market to George; in width; estimated cost \$198; estimated rate per foot frontage per an share \$532; city's share \$894; estimatd rate per foot frontage per annum No. 804-Nelson street, south side. 16.2 cents. rom Murray to Peel, 4 feet in width: Grey street-Market to George; es timated cost \$1,426; ratepayers' share. estimated cost \$198; estimated, rateper foot frontage per annum 5 cents., \$5,12; city's share \$804; estimated rate No. 805-Northumberland street, per foot frontage per annum, 16.2 outh side, from Rawdon to Glebe cents. Park avenue- From Colborne to Lot, 4 feet in width; estimated cost ] \$149; estimated rate per foot front. Dalhousie street; estimated cost \$1;ige per annum 5 cents. No. 806-Northumberland street, share \$816; estimated rate per foot Minfster north side, from Rawdon to Glebe frontage per annum, 11.4 cents. Concrete Pavement Without Curb Lot, 4 feet in width; estimated cost Sheridan street-From Clarence to Park avenue; estimated cost \$2.906; ratepayers' share \$1,522; city's share No. 807-Ontario street, east side, from Strathcona Avenue to 120 feet \$1,384; estimated rate per foot front-

Park avenue, west side, from Nel son to Sheridan; estimated cost \$185 estimate rate per foot frontage per

" SATURDAY, MAY 3, 1913

per foot frontage per annum, 3.5

Ransom street, east side, from per annum, 4 cents,

Ransom, street, west side, from

Strength comes from well digested and thoroughly assimilated food Hood's Sarsaparilla tones the digestive food. Hood'r Sarsaparilla tones the digestive organs, and thus builds up the strength. If you are getting

"run down," begin taking Hood's at once. It gives nerve, mental and digestive strength.

ende to Morrell; estimated cost \$2; ende to Morrell; estimated cost \$2; share \$366. Centre Street— From Bridge to West; estimated cost \$500; ratepayer's chore \$206; city's share \$200; city's share \$200; construction of a Wharf and Dredging at the city of Belleville. County of Hastings. Control \$200; city's share \$200; city's sha

share \$206; city's share \$204. Main street—From Terrace Hill to Ross; estimated cost \$732; ratepayers' share \$532; city's share \$200. Morrell Street—From Burwell St. to Dufferin Avenue; estimated cost \$1,600; ratepayers' share \$718; city's

to Dufferin Avenue; estimated cost \$1,600; ratepayers' share \$718; čity's share \$882. Oak street—Oxford to Brunswick. estimated cost \$2,640; ratepayers' share \$1,900; city's share \$650. St. George street—From St. Pau's avenue to North Park; estimated cost \$1,800; ratepayers' share \$835; city's share \$965. St. Faul's avenue— From Dundas St. Paul's avenue—From Dundas

By order. R. C. DESROCHERS.

Ottawa. April 21. 1913. Department of Public Works. Newspapers will not be paid for this advertisement if they insert it without authority from the Department. 40376.



side, from Brunswick to. Easterly ity Dyke, 4 feet in width; estimated cost \$404; estimated rate per four rontage per annum 5 cents. No. 795-Hilton street, west side. rontage per annum 5 cents. No. 797-Hilton street, west side. rontage per annum 5 cents. No. 797-Hilton street, west side. rontage per annum 5 cents. No. 798-Lyons Avenue, west side. rontage per annum 5 cents. No. 798-Lyons Avenue, west side. rontage per annum 5 cents. No. 798-Lyons Avenue, west side. rontage per foot frontage per annum 5 cents. No. 798-Lyons Avenue, west side. rontage per annum 5 cents. No. 798-Lyons Avenue, west side. No. 790-McLure street, east side. No. 790-McLure street, safet side. No. 800-Marlhoro street, south side, from Murray to Rawdon, 4 feet side, from Murray to Rawdon, 4 feet side, from Murray to Rawdon, 4 feet side from Murray to Rawdon

woman." He said Clayton, alytical chemist, in whose were found documents des plan of compaign for bur buildings in London. brains at the disposal of for carrying out crimes an ing what their own paper as a "reign of terror in From the comfortable Paris, Mr. Bodkin Sam, M tabel Pankhurst had sent every week to the suffrage either commending what had ed during the preckding week citing to further acts of mill IS FAVORA

-No. 51

" Press Despa

N, May 5.-Grea

taken in the police of

ngs against the suffrage held on charges of co

inder the Malicious Damage

perty Act, which were res

Bow street to-day. Seven o

soners, "General" Mrs. Flor mond, Miss Harriet Rebec

Miss Agnes-Lente, Miss Ra

rett, Miss Beatrice Saunde

Annie Kenney and the chem

ton, had been held in cust

their last appearance and t

joined in the prisoners' encl

ney Drey, the printer, who l released on bail. Archibald Bodkin, 'the pr.

ounsei for the treasury.

he case described the law piracy and said the defend

been constantly meeting He referred to "General" Mr mond as "a violent and unso

day by Miss Laura Lennos

Dr. Colquhoun, Deputy M Education was in the city lay and accompanied by Mr rewster, M.P.P., and M isited the O.I.B. ground ion to extending the play was asked if the departm give an additional two hun fifty feet of same to be an e to the tennis grounds at t and the other 150 feet to b

Neatest Eye Glasses From the Factory to Your Face, Guaranteed by Reliable Specialist. Compare Before Buying.

lew Curve Lens

## **Brantford Optical Institute** 8 South Market Street

WARNING

DON'T EXPERIMENT WITH WATCH.

MAKERS AND DRUG STORES

Our reputation is well known. We are not here to day and away to-morrow. We own our own property, we grind our own glasses, and give you better service, better quality, and lower prices than any dealer in town can afford to do. Hundreds of Brantford's reliable citizens testify to these facts. A written guarantee is furnished with every pair of lenses for five years, and perfect satisfaction guaranteed in every case by the most reliable and only exclusive specialist in Brantford.



Don't be Deceived by Glaring Advertisements.

**Better Safe Than Sorry**!

# **COME HERE!**

For years we've held first place in the matter of suit styles, as well as for suit comfort and suit values. The newest fabrics for suits are quick to find their way here, and we sell them with every bit of extravagance taken out of the price.

Order your suit now for 24th May. Men come here for Shirts, Hosiery, Underwear, Ties, Collars, Waterproof Coats, and everything that is necessary for men's and boys' wear.

## Spring Stock now Complete

### Give Us a Look!



The Cameo is the revival of a style that was very fashionable vears ago There is something indescrib-

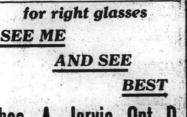
Is Very Popular at the

**Present Time** 

ably dainty about a ring of this" See what we have to offer in this line. You'll fin1 them.

priced very moderately at \$3.00 to \$6.00





has. A. Jarvis, Opt. D. Optometrical Expert Colborne St., Y.M.C.A. Bldg.



& Co. 23 Melinda St. Toronto -SPECIALISTS IN-COBALT MINING STOCKS, Etc. Direct private wire to New York and all branches.

Write for our weekly mining STOCKS CARRIED ON MARGIN

Local Improvements ds "to" specially asas num 5 cents. the cost of street intersections which cost is not included in the estimated cost hereinafter mentioned) upon the

lands directly abutting upon the said works. . 10. The estimated cost of the said annum 5 cents. No. 802-Murray street, east side works (exclusive of street intersecfrom Sheridan to Grey, 4 feet, in

ame. The special assessment is to cents. be paid in fifteen equal annual instal-

ments which is the estimated lifeime of the said works. 11. Persons desiring to petition mated rate p against undertaking any of the works num 5 cents. above mentioned must do so on or before the 30th day of May, 1913.

Dated this 30th, day of April, 1913. H. F. LEONARD, City Clerk.

CONCRETE WALKS No. 773-Abigail Avenue, east sic from present walk to 991/2 feet northerly, 4 feet wide; estimated cost \$60 estimated rate per foot frontage per

No. 774-Brock street, west side. from Park Avenue to Canal; 4 feet \$149; estimated rate per foot front? ige per annum 5 cents., in width; estimated cost \$390; estinated rate per foot frontage per an-

No 775-Brock street, east side northerly, 4 feet in width; estimated cost \$72; estimated rate per foot from Sheridan to Grey, 4 feet in width: estimated cost \$317; estimated rate per foot frontage per annum, cents.

No. 776-Brock street, west side. cost \$72; estimated, rate per font cents. frontage per annum 5 cents. Ches rom Sheridan to Grey, 4 feet 17 width; estimated cost \$317; estima-No. 809-Park Avenue, east side, Dufferin avenue to 335 feet northerly ted rate per foot frontage per annum cents.

estimated cost \$198; estimated rate per foot frontage per annum, 3.5 per foot frontage per annum 6.45 cents. No. 777-Brock street, east, from Alice to Curtist 4 feet in width; estimated cost \$125; estimated rate per foot frontage per annum 5 cents. cents. from Waterloo to Palace, 5 feet in estimated rate per foot frontage per No. 778-Bruce street south side, width; estimated cost \$338; estimated annum, 3.5 cents. from Murray to Rawdon, 4 feet in

width; estimated cost \$643; estimated rate per foot frontage per annum rate per foot frontage per annum 5 5.25 cents. No. 779-Burwell street, south side

tracks, 4 feet in width; estimated cost from St. Paul Avenue to Morrell ; 4 feet in width; estimated cost \$733. \$147; estimated rate per foot front. to Brock: estimated cost \$116; estiage per annum 5 cents. estimated rate per foot frontage per No. 812-Ransom street, west side. nnum 5<sup>2</sup> cents.

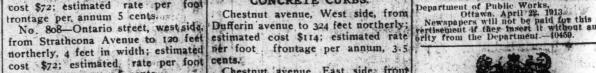
from Bruce to G. T. R. Railway No. 780-Bruce street, south side. from Clarence to G. T. R. Railway tracks, 4 feet in width; estimates cost \$119; estimated rate per for property, 4 feet in width; estimated cost \$384; estimated rate per foot frontage per annum 5 cents.

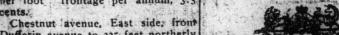
contage per annum 5 cents. No. 781-Campbell street, north side, from Cayuga to Strathcong cost Sor; estimated rate per side, from Brock to Murray, 4 feet in Avenue, 4 feet in width; estimated width; estimated cost \$217; estimated cost \$260; estimated rate per foot

rate per foot frontage per annum 5 frontage per annum 5 cents. 782-Charlotte street, west side, from Cayuga to Strathconal per annum, 3.5 cents.

in straking a best wire

age per annum, 8.4 cents. R. C. DESROCHERS. CONCRETE CURBS.





from Arthur to Mary, 5 feet in width; estimated cost \$118; estimated rate synopsis

Chestnut avenue, east side, Paln .. No. 810-Pearl street, east side, erston avenue, 126 feet southerly, \$44: Church street, south side, from

\$91; estimated rate per foot frontage

frontage per annum, 4 cents, Park avenue, east side, from Nelso street to Sheridan; estimated cost

**Big Deal** is Mo Mr. Alex Howarth

**Colborne** Stree

An important real estat

was effected last week,

Mr. Alex. Howarth

involving Colborne street

the Merrill block of buildi

Block.

cluding McPhails' con house and others. A big p paid. Mr. Frank Merrill, ly of Brantford, was the Mr. Howarth proposes to big expenditure on the new erty, fixing it up with excel

quipped stores on the or and apartment flats

A Repor

Will Be Submitted **Ontario** Legislati Committee.

TORONTO, May 5 .- A ort will be submitted to nittee on Privileges and hich meets again in the F uildings to-morrow morning nan Howard Ferguson, M renville, is this afternoon g he 104 pages of typewritten ntaining the evidence tak wo days' sitting of the con "It will all depend on wh Pursued by the Governme W. Rowell, leader of the n, to-day, "as to what cour ued by us. A minority repo ubmitted, but what that wi

ias not yet been decided." Will it contain the letter ttee refused to perm ce?" he was asked.

That has not been deci-oudfoot may feel himsel any course left open unfain tactics o ee and the inconsider at meted out to him in the affair. 1 Mr. Prou to-night as to what ided Mr. Rowell.

Brant avenue to William; estimated No. 811-Ransom street, east side. cost \$86; estimated rate per, foot from Bruce to G. T. R. Railway frontage per annum, 3.5 cents . Dalhousie street, north side, Murray num, 3.5 cents. Hilton street, East side, from Bru street to G. T. Ry., estimated cost

per annum, 4 cents. Hilton street, West side, from No. 813-Tecumseh streets east Bruce street to G. T. Ry., estimated