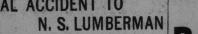
MC2289

POOR DOCUMENT



<text><text><text><text><text><text><text><text><text> Il undoubtedly be the record sea-that respect, so that the demand the enormous traffic earnings of the lead-the enormous traffic earnings of the lead- The more lines of productions will continue of the least ing analysis operating high expression of the second moment work under very favorable will be in the second in the second work under very favorable will be in the second in the second in the second interse of the sec anadian Pacific system was HALIFAX, M From Manchester ex S S Manchester Trader:-12 pkgs linoleum, Amland Bros; 3 bris, 10 cases oil, B of N S; 8 tros alum, 4 bris copperas, Copland & Co; 85 bdis steel Josiah Fowler & Co; 6 casks earthenware, Initon & Sinclair Co; 158 roles wire netting, T McAvity & Son; 19 bales doro cloth, Co; 48 pkgs earthenware, F S Thorne & Co; 49 pkgs earthenware, F S Thorne & Co; 20 bdls steel tack sheets, order T W W. For Fredericton-4 rolls floorcloth, Lemont N E. TSMOUTH, N. H., March 10-Sid, schr John, Liverpool, N S, for New York. DUCESTER, Mass, March 10-Sid, schr Kitchener, Barbadoes for St John. LADELPHIA, March 10-Ard, schr Ab-Stathes St. John. <section-header><section-header><section-header><text><text><text><text><text><text><text><text><text><text><text><text><text><text><text><text><text><text><text><text><text><text><text><text><text><text><text><text><text><text><text><text> **BACHE & CO'S LETTER** For Fredericton-4 rolls floorcloth, Lemont & Sons. Also cargo for the west. From Barbados ex schr H H Kitchener, 231 purs, 42 trcs, 30 brls molasses, L S Crosby. CAPPE BREETON For Fredericton-4 rolls fit & Sons. Also cargo for the west.




The recent sale at my store

has not depleted my stock of

You will still find we are

JAMES ANDERSON,

17 Charlotte Street




aneyway of orth

the house now occupied by the said " Whittaker, thence running in an ear direction twenty in ine fee, running along the line of as it now stands twenty nue or until it strikes the corner of a bar back house, thence running in a north erly direction along the said back wa the said barn or back house until it s. the said side line of land occupied by said Jacob Noyes, thence to the plac beganing together with all and singula buildings, fences and improvements the land the rights and appurtanences to the lands belonging or appertaining, and th version and reversions remainder and mainders rents, issues and profits th and all the estate might title dower dower property claim and demand what-ver both at law and in equity of the said alendants in to or out of the said lands and remises and every part thereof" Also "a ot of land comprising portions of the City was numbered saity one (61) sixty two (62) ad eighty five (85) in the plan of the north-satern part of the City of Saidt John on le in the Common Clerk's Office of the aid City, the Said lot beginning at the outhwest angle of land conveyed by Ar-nur C Fairweather and wife to Annie Suth-rland by Indenture duly registered Libro page 383 &c. of records in and for the ity and County" of Saint John, the said conterpending at a distance of thrity four (34) thur O Fairweather and where to Anne Suth-erland by Indenture duly registered Libro 8, page 32 &c. of records in and for the City and County of Saint John, the said former being at a distance of thirty four (34) feet nine (9) inches north of the line of Julon Street and sixty two (C2) feet eight (8) inches east of the line of a portion of he said lot (61) sixty one now held by the July of Saint John as a street going therea

(8) inches east of the line of a portion of the said lot (61) sixty one now held by the City of Saint John as a street going thence eastwardly along the southern line of the said Sutherland lot and -a prolongation thereof a distance of twenty two (22) feet to the northwest corner of a lot of land now owned by Lydla Dobson, thence southeast-wardly along the line of the last named property sixteen (16) feet seven (7) inches to an angle of the said line, thence south-wardly at right angles to Union Street twenty five (25) feet eight (8) inches to the line of Union Street thence westwardly along the said line of Union Street twenty mine (29) feet eight (8) inches, thence north-wardly at heat angles to Union Street twenty along the said line of the portion of lot sixty one taken for street purpuses, thence westward to a point on last named line twenty six' (26) feet four (4) inches east of the southeastern line of Brus-sels Street, thence northeastwardly by the last named line twenty six (26) feet four (4) inches to the southeastern line of Brus-sels Street, thence northeastwardly by the last named line twenty six (26) feet four (4) inches to the western angle of the aforesaid Sutherland lot, thence turning to the right at an angle of eighty nine (8) degrees from the line of Brussels Street twenty nine (29) feet, together with all and singular the buildings fences and improvements thereon and the reversion and reversions remainder and remainders rents issues and profits thereof and all the estate right tille property cialm and demand whatever both at law and remainders rents issues and profits thereof and all the estate right tille property cialm and demand whatever both at law and remainders rents issues and profits the said lands and premises and every part thereof."

terms of sale and other par to the plaintiff's solicitor St.

poly to the plants of March A. D. 1906. Dated this ninth day of March A. D. 1906. CHARLES F. SANFORD, Referee in Equit, A. C. FAIRWEATHER, J Plaintiff's Solicitor T. T. LANTALUM, Auctionee



ASSETS. . . \$25,000,000 MCLEAN & SWEENY, Agents, 42Princess Street.

